
DESCRIPTION OF MASTER PLAN LAND AND WATER CLASSIFICATIONS




HIGH DENSITY RECREATION

- --Lands intended to be developed or are currently developed for intensive recreational activities for the visiting public including day use areas and/or campgrounds.
- --These could include areas for commercial concessions (marinas, comprehensive resorts, etc.), and quasi-public development.
- --No new future public requests for shoreline use permits will be granted based upon guidance received to keep private/community use separated from commercial use activities.



- --Lands with minimal development or infrastructure that support passive public recreational use (e.g. primitive camping, fishing, hunting, trails, wildlife viewing, etc.).
- --Low Density Recreation lands may contain Limited Development Areas within the context of the Dardanelle Shoreline Management Plan (SMP) (Note: Distribution of shoreline areas to Limited Development status requires revision of the Dardanelle SMP).



FUTURE/INACTIVE RECREATION AREAS

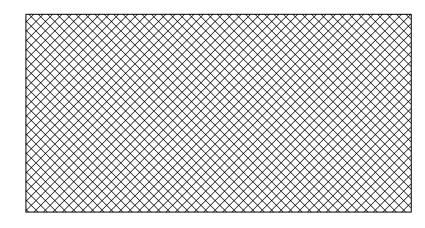
--Lands intended for recreation, but which were never developed or have been closed.

WILDLIFE MANAGEMENT AREA

--Lands designated for stewardship of fish and wildlife resources.


ENVIRONMENTAL SENSITIVE AREA

- --Areas where scientific, ecological, cultural or aesthetic features have been identified.
- --These areas must be considered by management to ensure they are not adversely impacted.
- --Typically, limited or no development of public use is allowed on these lands, however public use which does not adversely impact these lands (fishing, hunting, wildlife viewing, photography, etc) is allowed.
- --No agricultural, grazing, or mowing for residential/commercial uses are permitted on these lands unless necessary for a specific resource management benefit, such as prairie restoration.
- --There are public utilities (i.e. power lines, roads, etc.) that may be found in ESA land classifications; this can be taken into account under the "limited development for public use" in ESA.
- --Future right-of-ways for public utilities in ESA will be considered and reviewed on a case by case basis.




PROJECT OPERATIONS

--Lands required for the dam, spillway, switchyard, levees, dikes, offices, maintenance facilities, and other areas that are used solely for the operation of the project.



RESTRICTED (WATER)

--Water areas restricted for project operations, safety, and security purposes.



FISH AND WILDLIFE SANCTUARY (WATER)

--Annual or seasonal restrictions on areas to protect fish and wildlife species during periods of migrations, resting, feeding, nesting, and/or spawning.

OPEN RECREATION (WATER)

--Those waters available for year-round or seasonal water-based recreational use.

DESCRIPTION OF CURRENT SHORELINE MANAGEMENT PLAN SHORELINE ALLOCATIONS

LIMITED DEVELOPMENT AREAS (LDA)

- --Limited Development Areas are those areas in which private facilities and/or activities may be allowed consistent with Title 36 327.30.
- --Modification of vegetation by individuals may be allowed only following the issuance of a permit in accordance with Title 36 327.30.
- --Potential low and high water conditions and underwater topography should be carefully evaluated before shoreline is allocated as Limited Development Area.

PUBLIC RECREATION AREAS/PARK BUFFER AREAS

--Public Recreation Areas are those areas designated for commercial concessionaire facilities, Federal, state or other similar public use. No private shoreline use facilities and/or activities will be permitted within or near designated or developed public recreation areas. The term "near" depends on the terrain, road system, and other local conditions, so actual distances must be established on a case by case basis in each project Shoreline Management Plan. No modification of land forms or vegetation by private individuals or groups of individuals is permitted in public recreation areas.

PROTECTED- NATURAL (Not represented with a color on map)

- --Protected Shoreline Areas are those areas designated to maintain or restore aesthetic, fish and wildlife, cultural, or other environmental values.
- --Shoreline may also be so designated to prevent development in areas that are subject to excessive siltation, erosion, rapid dewatering, or exposure to high wind, wave, or current action and/or in areas in which development would interfere with navigation.
- --No Shoreline Use Permits for floating or fixed recreation facilities will be allowed in protected areas.
- --Some modification of vegetation by private individuals, such as clearing a narrow meandering path to the water, or limited mowing, may be allowed only following the issuance of a permit if the resource manager determines that the activity will not adversely impact the environment or physical characteristics for which the area was designated as protected. In making this determination the effect on water quality will also be considered.
- --This shoreline area was designated to allow for natural areas interspersed among limited development areas. Areas designated natural are also protected because of land management practices for large tracts of land. Vegetative modification permits can be issued in this allocation.

PROTECTED-SCENIC

--After consideration of the effects on the environmental and physical characteristics of an area, it was determined that these specific reaches of the shoreline necessitated protection from disturbance to preserve their unique aesthetic quality. No vegetation modification, excluding a six feet wide meandering pathway is allowed in these aesthetically rich and ecologically important areas. Activities requiring a real estate instrument or regulatory permit must be reviewed, and approved only if the aesthetic qualities will not be degredated by the requested activity.

PROTECTED- NAVIGATION CHANNEL

--This shoreline area has been so designated to protect the navigation channel and associated bank stabilization structures from obstructions. Vegetation modification is allowed after consideration of the effects on the environmental and physical characteristics of the area.

PROHIBITED AREAS

- --Prohibited Access Areas are those in which public access is not allowed or is restricted for health, safety or security reasons. These could include hazardous areas near dams, spillways, hydro-electric power stations, work areas, water intake structures, etc.
- -- No shoreline use permits will be issued in Prohibited Access Area.