Sent: Monday, August 26, 2013 10:04 AM To: CESWL-TR Master Plan SWL

Subject: [EXTERNAL] Table Rock Lake Revised Master Plan Comment

Attachments: 201308261013.pdf

Please find attached my completed comment sheet



Please use this form to provide your comments on the draft revised Table Rock Lake Master Plan and the draft Environmental Assessment (EA) and potential impacts of the alternatives. The Draft Master Plan and EA may be found on the web at http://www.swl.usace.army.mil/Missions/Planning/TableRockMasterPlanUpdate.aspx. Feel free to take an extra form and send it back later to USACE at the addresses below.

Comments must be submitted by August 30, 2013.

Please	PRINT.									
Your Addre	US	P	riva	acy	/ A	ct	5	US	C 5	52 (b)
E-mai	ı									
	e circle t eferred									
1	2	3	4	5	6	7	8	9	10	
Strong Disap	T. (1) T. (1)								trongly pprove	
										support Draft Alternative 2-D
										docks, and continuation of vegetation permits.
Further	, I am am	concerne	ed about t	he probat	ole negativ	e impac	t on prop	erty value,	resale of pr	operty and development of my vacant lots.
							-			
Other	Comme	nts								
						207				
				-						

Comments may be submitted via mail, email, or fax with attention to: Dana Coburn, Chief, Environmental Branch, Planning and Environmental, USACE, Little Rock District, P.O. Box 867, Little Rock, AR 72203. Fax: (501) 324-5605, Email: <u>M4TRMP@usace.army.mil</u>, Website:

http://www.swl.usace.army.mil/Missions/Planning/TableRockMasterPlanUpdate.aspx

Sent: To: Monday, August 26, 2013 8:45 AM CESWL-TR Master Plan SWL

Subject:

[EXTERNAL] Proposed Table Rock Lake Master Plan Revision

For the past 39 years we have enjoyed Table Rock Lake--the first 21 years for family vacations and the last 18 as property owners. Through the years we have seen the water quality deteriorate with algae growth and turbidity. In the early years one could clearly see 5-6 feet down--today just a fraction of that.

We strongly support Alternate 3 to specifically include a vegetative buffer (one that would allow lake adjacent property owners to keep vegetation to 2-3 feet high and remove cedars and scrub bushes and noxious weeds), and no new hi-density recreation areas.

We also support Alternative 1.

We are strongly against Alternative 4 and Alternative 2(base case) as these Plans change the zoning in our area (US Privacy Act 5 USC 552 (b)

US Privacy Act 5 USC 552 (b)

to high recreation density. To site three specific reasons: First is that access to the area around docks 41 and 42 is by using our privately maintained property and road. Second is that there are un-leased slip spaces in the docks that are often rented to nightly rental customers who don't have the vested interest of adjacent property owners and often leave trash. Third, is that if additional docks (even beyond the two already there) are allowed the parking area would have to be expanded. Parking lot gravel wash due to water runoff following rains already clouds the water and wave action under the walkways keeps the water turbid.

We recognize that the US Privacy Act 5 USC 552 (b) would like to expand the recreational density area as the current area is overly congested. We don't want our cove to be the same. We suspect that if the proposed area were to be leased to another operator that the Port of Kimberling operator would also object to the high-density recreation.

Yours truly,

Sent: Monday, August 26, 2013 2:06 AM

To: CESWL-TR Master Plan SWL

Subject: [EXTERNAL US Privacy Act 5 USC 552 (b) it is important that our shoreline be re-

classified as low density recreation

Dana Coburn, Chief, Environmental Branch,

Planning and Environmental, USACE, Little Rock District, P.O. Box 867, Little Rock, AR 72203.

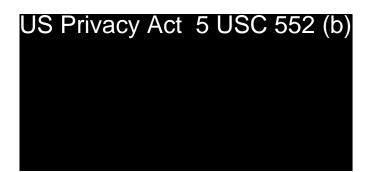
Fax: (501) 324-5605,

Email: M4TRMP@usace.army.mil

Dana,

My name is US Privacy Act 5 USC 552 (b) and my family and I visit Shell Knob quite a few times throughout the year to camp and relax. Our Cove is an awesome place, we are away from the traffic of the main bay, and to get up in the morning and drink coffee and look out over the peacefulness of our cove and watch wildlife is so enjoyable. Our children love to be able to swim without watching for boats to come zooming by. We all have hectic jobs and enjoy this little piece of heaven. Please consider re-classifying our shoreline as low density recreation. We love the lake just as much as anyone else, and we have so many family and friends come down to visit and enjoy our cove.

Thank you for your time.



Sent: Tuesday, August 27, 2013 11:22 PM
To: CESWL-TR Master Plan SWL

Subject: [EXTERNAL] Table Rock Lake, Missouri Corp Masterplan

The decision to redesign the master plan of Table Rock Lake.....

As a property/home owner I feel the master plan needs to stay the same. The lake has developed beautifully. Over the past 10 yrs there has been more flooding that has caused erosion, more mosquitoes and some loss of vegetation. Table Rock is a developing lake and it needs to continue to develop at the same rate it has been. There is no need to halt the areas around Table Rock from developing. The land and environment is already protected well with the current corp regulations.

Why? That is a huge question. Why would the corp want to stop the area's development? The response I hear is to protect the environment and erosion factors. I laugh.... every spring were flooded, then back at normal pool for the summer, and below pool for the winter. Vegetation in swamps may be able to handle that, however this is the Ozarks, not just Missouri, the Ozarks. The land is full of rock. As long as the rock is hit with a wave, the dirt will wash away.

Please take the property owners thoughts into consideration when making this decision.

Sincerely

Thank You

Sent:

Tuesday, August 27, 2013 6:32 PM

To:

CESWL-TR Master Plan SWL

Subject:

[EXTERNAL] Lake Management Plan

I am in favor of alternate #1 of No Action. I own property in the

Sent:

Tuesday, August 27, 2013 6:30 PM

To:

CESWL-TR Master Plan SWL

Subject: Attachments: [EXTERNAL] Table Rock Lake Master Plan Revision

Written Comments Form 20130802.docx

Please find attached comments to the revised Master Plan.



Please use this form to provide your comments on the draft revised Table Rock Lake Master Plan and the draft Environmental Assessment (EA) and potential impacts of the alternatives. The Draft Master Plan and EA may be found on the web at http://www.swl.usace.army.mil/Missions/Planning/TableRockMasterPlanUpdate.aspx. Feel free to take an extra form and send it back later to USACE at the addresses below.

Comments must be submitted by August 30, 2013.

P	ease	PR	INT.
---	------	----	------

Strongly

Disapprove

Your N Addre	lam ss:	SF	Priva	acy	Ac	t 5	US	SC :	552 (b)	
E-mail	:									
							ır opinic ed Use":			
1	2	3	4	5	6	7	8	9	10	

What are the most important factors that affect your opinion?

After visiting the Beaver Arkansas/Table Rock for many years, we recently purchased a cabin on the White River/Table Rock Lake south of Beaver Town. Our decision to make our retirement home at this location was based on the beauty of the area, the flora and fauna, the fishing and outdoor activities. Knowing that the lake was managed by the Corps gave us confidence that the lake and the surrounding shoreline would continue to be managed with the upmost regard for the preservation of the environment and esthetics of the area. I strongly believe that Alternative 2 "Balanced Use" is the Alternative that best achieves this goal.

Strongly

Approve

Other Comments

As I am sure you are aware, SWEPCO has plans to construct a 345KV high voltage transmission line that, if granted the proper permits, will cross the lake approximately one (1) mile south of the Beaver Bridge in an area of steep terrain. This construction and crossing of the river will entail the clear cutting of a 150' wide swath of forest and the installation of 150' tall towers. Vegetation along the line will be controlled through the regular application of herbicides. The line is designed for the addition of additional power in the future, which will entail additional disturbance of the land.

All of us in this area of Northwest Arkansas are vehemently opposed to this project as it will forever change the character of not only Table Rock Lake but the entire surrounding area as well. I believe that the SWEPCO project is in direct conflict with the Goals and Objectives outlined in the Draft Master Plan and EA. The construction of the SWEPCO project is in total conflict with the continued preservation of the environment and water quality and esthetics of the lake.

I respectfully ask that the Corps continues its excellent stewardship of Table Rock Lake by denying SWEPCO permission to cross Table Rock Lake or any of the Corps lakes at any location.

Comments may be submitted via mail, email, or fax with attention to: Dana Coburn, Chief, Environmental Branch, Planning and Environmental, USACE, Little Rock District, P.O. Box 867, Little Rock, AR 72203. Fax: (501) 324-5605, Email: M4TRMP@usace.army.mil, Website:

http://www.swl.usace.army.mil/Missions/Planning/TableRockMasterPlanUpdate.aspx

Sent:

Tuesday, August 27, 2013 5:50 PM CESWL-TR Master Plan SWL

To:

Cc:

US Privacy Act 5 USC 552 (b)

Subject:

[EXTERNAL] comments on Revised master plan

Attachments: 201308271747.pdf



Please use this form to provide your comments on the draft revised Table Rock Lake Master Plan and the draft Environmental Assessment (EA) and potential impacts of the alternatives. The Draft Master Plan and EA may be found on the web at http://www.swl.usace.army,mil/Missions/Planning/TableRockMasterPlanUpdate.aspx. Feel free to take an extra form and send it back later to USACE at the addresses below.

Comments must be submitted by August 30, 2013.

Your Na Address	Privacy	Act 5	USC 552 (b)	
E-mail:				
	umber that best repre			
1 2 3	4 5 6	7 8 9	9 10	
Strongly Disapprove			Strongly Approve	
What are the most	t important factors tha	at affect your opini	nion?	
Other Comments Art C Alexandre Alexandre Alexandre Arthur	reate Pla everyl the tron that ment of l ps showell vely appeat l Ital Ca	to 2 D only 50' buffe Came The came The winting ho wat some real est we	y. The Corps should not be Corps should not hibit the use and - 1me and -1me and -1me of property	l nagement magement roning ruest

Comments may be submitted via mail, email, or fax with attention to: Dana Coburn, Chief, Environmental Branch, Planning and Environmental, USACE, Little Rock District, P.O. Box 867, Little Rock, AR 72203. Fax: (501) 324-5605, Email: M4TRMP@usace.army.mil, Website:

http://www.swl.usace.army.mil/Missions/Planning/TableRockMasterPlanUpdate.aspx

Sent: Tuesday, August 27, 2013 5:24 PM
To: CESWL-TR Master Plan SWL

Subject: [EXTERNAL] Comments regarding master plan options
Attachments: Table Rock Lake Revised Master Plan Reply 08-27-13.docx

Please use this form to provide your comments on the draft revised Table Rock Lake Master Plan and the draft

Environmental Assessment (EA) and potential impacts of the alternatives. The Draft Master Plan and EA may be found

on the web at

http://www.swl.usace.army.mil/Missions/Planning/TableRockMasterPlanUpdate.aspx. Feel free to take

an extra form and send it back later to USACE at the addresses below.

Comments must be submitted by August 30, 2013.

Please PRINT.

Your US Privacy Act 5 USC 552 (b)
Addre E-mail

Please circle the number that best represents your opinion of the Preferred Alternative – Alternative 2 "Balanced Use":

12345678910

Strongly Strongly

Disapprove Approve

What are the most important factors that affect your opinion?

Kimberling City area is already one the busiest locations on the lake. Bringing in more high density boat docks and business to this area will have a negative impact on safety and quality of life for current area dock and homeowners. Excessively rough water will be created along with potentially dangerous situations due to the dramatic increase in local boat traffic.

Other Comments:

"Alternative 2d – No Vegetative Management Area" is my choice from the plans proposed. I currently have a gentle walk down slope to the water's edge with mowing permits in place. Allowing vegetation (weeds, brush, leaves, etc.) to grow up and occupy USACE property that is currently being mowed does nothing to enhance the scenic views from boaters on the lake or for personal property owners. It does nothing to further protect USACE owned property from erosion, as grass currently occupies these areas. The only thing that would change by

allowing a 50 foot vegetation area along the shore line is current taxpayers and homeowners such as me would be required to walk through brush and weeds to reach the water with no positive impact for anything or anyone.

The only people who win with the "balanced use" alternative are the commercial dock owners.

Comments may be submitted via mail, email, or fax with attention to: Dana Coburn, Chief, Environmental Branch,

Planning and Environmental, USACE, Little Rock District, P.O. Box 867, Little Rock, AR 72203. **Fax:** (501) 324-5605,

Email: M4TRMP@usace.amy.mil , Website:

http://www.swl.usace.army.mil/Missions/Planning/TableRockMasterPlanUpdate.aspx Written comments must be postmarked, e-mailed, faxed, or otherwise **submitted by August 30**, **2013**.

Sent: Tuesday, August 27, 2013 4:02 PM

To: CESWL-TR Master Plan SWL

Subject: [EXTERNAL] Table Rock Lake/White River Revised Master Plan and Environmental

Assessment

Attachments: PJB Final Written Comments Form 20130802.docx

Attached please find my comments made about the Table Rock Lake/White River Revised Master Plan and Environmental Assessment.

Thank you for your time,



Please use this form to provide your comments on the draft revised Table Rock Lake Master Plan and the draft Environmental Assessment (EA) and potential impacts of the alternatives. The Draft Master Plan and EA may be found on the web at http://www.swl.usace.army.mil/Missions/Planning/TableRockMasterPlanUpdate.aspx. Feel free to take an extra form and send it back later to USACE at the addresses below.

Comments must be submitted by August 30, 2013.

P	lease	PR	INT.
---	-------	----	------

Your Nan Address:	Privacy Act	5 USC 552 (b)	
E-mail: _			

Please circle the number that best represents your opinion of the Preferred Alternative – Alternative 2 "Balanced Use":

1 2 3 4 5 6 7 8 9 --10--

Strongly Strongly
Disapprove Approve

What are the most important factors that affect your opinion

Our property is on the tail waters of the White River, south of the Beaver Bridge, at the head waters of Table Rock Lake. We are on SWEPCO's preferred proposed Routes 33/109 and received a certified letter from them. They want to clear cut a path of at least 150' wide straight down to the river and across for a 345kv power line, with the option to double that power. The towers will be 160' tall. They will maintain it with hazardous pesticides. We are on very karst terrain, with springs and caves. On the shore line it is very sandy, held together by our shoreline trees and bamboo. During our heavy rains and floods, this could be devastating to the river/lake, with runoff and erosion.

Other Comments

This is such a beautiful location on the White River/Table Rock Lake. We enjoy mornings out in our kayaks just paddling up and down in awe of the nature. It's a favorite spot for local fishermen and fishing guides bringing visitors to our area. The fishing is excellent, anything from White Bass, Walleye, Rainbow Trout, Brown Trout and Large-mouth bass. I'm very worried about the effects of the herbicides on the fish, turtles and endangered mussels, not to mention the aquatic plants. It's a great place to watch the Bald Eagles soar, along with herons, hawks, buzzards, Canadian Geese and ducks. The bats come out in the late afternoon. We worry about the effects that the power lines will have on these large birds and bats that call this valley their home. This valley is also home to many deer, wild turkeys, rabbits, beavers, many small birds and an occasional bear. SWEPCO will take down much of their habitat. The path that they want to cut includes hundred year old oak trees, a pine forest, persimmon trees, maples, dogwoods and cedars. This power line will be such a blight on this area. Please DO NOT allow SWEPCO to cross this environmentally sensitive area. We will do whatever it takes to keep our river/lake beautiful for future generations.



Comments may be submitted via mail, email, or fax with attention to: Dana Coburn, Chief, Environmental Branch, Planning and Environmental, USACE, Little Rock District, P.O. Box 867, Little Rock, AR 72203. Fax: (501) 324-5605, Email: M4TRMP@usace.army.mil, Website:

http://www.swl.usace.army.mil/Missions/Planning/TableRockMasterPlanUpdate.aspx

Sent: To: Tuesday, August 27, 2013 4:02 PM CESWL-TR Master Plan SWL

Subject:

[EXTERNAL]



I believe that the CORP SHOULD NOT (a) create a 50' ft buffer or vegetative management area around the lake, (b) take any action that would prohibit the use and development of existing boat dock or "red-line" zoning, (c) take any action that would negatively affect real estate values of properties around the lake.

Thank you taking our opinions into consideration when making your final decisions. I am sure that you have put yourselves in the position of the home owners that this will affect. So thank for that as well.



Sent: Tuesday, August 27, 2013 3:57 PM

To: CESWL-TR Master Plan SWL

Subject: [EXTERNAL] Comments on Table Rock Master Plan & Assessment

Attachments: Army Corp of Engineers letter.pdf

Thank you.



Please use this form to provide your comments on the draft revised Table Rock Lake Master Plan and the draft Environmental Assessment (EA) and potential impacts of the alternatives. The Draft Master Plan and EA may be found on the web at http://www.swl.usace.army.mil/Missions/Planning/TableRockMasterPlanUpdate.aspx. Feel free to take an extra form and send it back later to USACE at the addresses below.

Comments must be submitted by August 30, 2013.

S Privacy Act 5 USC 552 (b)

Addr	ess											\ -	4	
E-ma	il:													
Pleas the P	e circle referre	the nu	ımber t native	hat be – Alter	st repre native 2	sents ye "Balan	our opi	nion of e":	i				_	
1	2	3	4	5	6	7	8	9	10					
Stron									Strongly	,				
	prove								Approve		//	~ 11	/.	
What	are th	e most	Import	ant fac	tors tha	t affect	your o	pinion	7/10	(Dec	utite	el la	Re	
15	In	0 11	Whe	1	sepy	le	COVI	ne	10 C	UCC	erga.	HOL	ne,	
3	7/2	7	3.4.	an	21	150	7/1	1.	Jana	due	010	OUC	Iceke	_
7	IL.T	PY	na	770	500	23	4 11	347	007	FIA	50	Bist	To s	
/			ANI	\	12/1		100	1		/-	4	1		
Other	Comm	ients (- 17 V	<i>ا د</i>	are	100	10	XC.	704	7/10	1 DE	0010	7	
16	XIS	247	1/6	6	201	10	CK	OK	11,00	NOI	100	04//	11/6	
-			1	77 -				17	7	1				
1	By.	10	MY	LO	ME	307	71	6	17/2	De	LFFE	R A	NS/O	R
-100	101	6/	500	200	7	PRI	2,747 1	2///	CHI	- Vice	OS	Olar	1	
	P		1,:		//			7		7		405	-	
	F	20	CIN	V5	-2	ON	ME	>	1000	220	63	A		
	1	47	AC	70	PHI	0	B	101	1) 7	7	DUR	MA	77725	=
				1-6/	111							VA	206	2 0
		-												

Comments may be submitted via mail, email, or fax with attention to: Dana Coburn, Chief, Environmental Branch, Planning and Environmental, USACE, Little Rock District, P.O. Box 867, Little Rock, AR 72203. Fax: (501) 324-5605, Email: M4TRMP@usace.army.mil, Website:

http://www.swl.usace.army.mil/Missions/Planning/TableRockMasterPlanUpdate.aspx
Written comments must be postmarked, e-mailed, faxed, or otherwise submitted by August 30, 2013.

Sent: To: Subject: Attachments: Tuesday, August 27, 2013 3:53 PM CESWL-TR Master Plan SWL [EXTERNAL] ATTN: Dana Coburn TableRockLake.Assessment.email.pdf

Dana,

Thank you for taking the time to view our opinions and concerns.

With highest regards,





Please use this form to provide your comments on the draft revised Table Rock Lake Master Plan and the draft Environmental Assessment (EA) and potential impacts of the alternatives. The Draft Master Plan and EA may be found on the web at http://www.swl.usace.army.mil/Missions/Planning/TableRockMasterPlanUpdate.aspx. Feel free to take an extra form and send it back later to USACE at the addresses below.

Comments must be submitted by August 30, 2013.

	Your Na US Privacy Act 5 USC 552 (b)
	E-mail:
	Please circle the number that best represents your opinion of the Preferred Alternative – Alternative 2 "Balanced Use":
_	1 2 3 4 5 6 7 8 9 10
	Strongly Disapprove Strongly Approve
	What are the most important factors that affect your opinion? I teel Copps Regulations Are Alnerdy more than truly affected
	Other Comments We in the Table Rock LAKE Community
	well As and the good the Andy Congs does
	Country And Age of Oven negalation and it is
-	Proportion to whit was All strive Con.
_	US Privacy Act 5 USC 552 (b)
-	(21 yours in Branson)
-	
_	
_	

Comments may be submitted via mail, email, or fax with attention to: Dana Coburn, Chief, Environmental Branch, Planning and Environmental, USACE, Little Rock District, P.O. Box 867, Little Rock, AR 72203. Fax: (501) 324-5605, Email: M4TRMP@usace.army.mil, Website:

http://www.swl.usace.army.mil/Missions/Planning/TableRockMasterPlanUpdate.aspx

Sent: To: Subject:

Attachments:

Tuesday, August 27, 2013 3:35 PM CESWL-TR Master Plan SWL [EXTERNAL] Table ock Master Plan

Scan_Doc0005.pdf

Thanks,



Please use this form to provide your comments on the draft revised Table Rock Lake Master Plan and the draft Environmental Assessment (EA) and potential impacts of the alternatives. The Draft Master Plan and EA may be found on the web at http://www.swl.usace.army.mil/Missions/Planning/TableRockMasterPlanUpdate.aspx. Feel free to take an extra form and send it back later to USACE at the addresses below.

Please Your Addre E-ma	e Pf Na ess	S	Pr	SVI	СУ	A	ct	5	USC	55	52 (b)	
							our opin		F				
1	2	3	4	5	6	7	(8)	9	10				
Stron Disap	gly prove								Strongly Approve				
What	are the	E most	import	ant fact	tors tha	t affec	t your o	pinior S	+UTOR	r 1			
Othe	r Comn	nents	PLA	n Z	D	0 N	ly 8						
									- 421141.Quarter 421011711.ff				

Comments may be submitted via mail, email, or fax with attention to: Dana Coburn, Chief, Environmental Branch, Planning and Environmental, USACE, Little Rock District, P.O. Box 867, Little Rock, AR 72203. Fax: (501) 324-5605, Email: M4TRMP@usace.army.mil, Website:

http://www.swl.usace.army.mil/Missions/Planning/TableRockMasterPlanUpdate.aspx
Written comments must be postmarked, e-mailed, faxed, or otherwise submitted by August 30, 2013.

Sent:

Tuesday, August 27, 2013 3:31 PM

To:

CESWL-TR Master Plan SWL

Subject: Attachments: [EXTERNAL] Table Rock Lake Revised Master Plan

SKMBT_C35313082715170.pdf

Please see attached.



Please use this form to provide your comments on the draft revised Table Rock Lake Master Plan and the draft Environmental Assessment (EA) and potential impacts of the alternatives. The Draft Master Plan and EA may be found on the web at http://www.swl.usace.army.mil/Missions/Planning/TableRockMasterPlanUpdate.aspx. Feel free to take an extra form and send it back later to USACE at the addresses below.

Comments must be submitted by August 30. 2013.

Please PRINT.

Your Na Address	S	Pi	riv	ac	;y	A	ct	5	US	SC	5	52	(b
E-mail:		וושפו נו	iat Des	c repres	sents yo	our opii	non or						
the Preferred 2	Altern 3	ative – 4	Alterr 5	ative 2 6	"Balan 7	ced Use 8	e": 9	10					
Strongly Disapprove								trongly					
What are the	most in	mporta 50	int fact	tors tha	t affect	your o	pinion?	Co	ypa	e o	ake	<u>dn</u>	ot
		_											
Other Comme	nts			Pl	an		<u> </u>)					
Corps		40	ul.	d. 1	LO	ETO	2/4	e, a	NIA	ac	tre	DV)	
True	PA		101	FU	the .	11	XIO,	40	low	cco	DN	Cul	- 6/
Max	<u> </u>	001	(2	CM	in	g :							
Corps	V	MI	ul	d	10	X 1	al	Cerc	ini	4 Ci	ct	1001	
that	LUI		al	di	C13	eli	10	H	ect	10	al	lst	atto
100000	V. (1			10	FILL	- L.	ake						_

Comments may be submitted via mail, email, or fax with attention to: Dana Coburn, Chief, Environmental Branch, Planning and Environmental, USACE, Little Rock District, P.O. Box 867, Little Rock, AR 72203. Fax: (501) 324-5605, Email: M4TRMP@usace.army.mil, Website:

http://www.swl.usace.army.mil/Missions/Planning/TableRockMasterPlanUpdate.aspx

Sent: To: Tuesday, August 27, 2013 2:42 PM CESWL-TR Master Plan SWL

Subject:

[EXTERNAL] Table Rock alternatives

Dear Ms. Coburn

I am enailing you my opinion because I am afraid my form may not reach you before August 30th.

I have voted for Number 1 which is no action because all the other alternatives represent one viewpoint or one constituency. The so called balanced plan decreases the low density areas and increases the environmently sensitive areas and includes nothing for future development of recreation areas for the public when the Corps knows more people will be wanting to use the lake's recreational facilities. How is this a plan when use of the lake is expected to grow? Further the 50 foot buffer area is a one-size-fits-all solution which applies only to private landowners. A developer can buy up a swath of shore front property, erect condos and clearcut. I thought the Corps did not want TableRock to look like Lake of the Ozarks. I know I don't.

US Privacy Act 5 USC 552 (b)

1

Sent: To: Subject: Tuesday, August 27, 2013 1:51 PM CESWL-TR Master Plan SWL [EXTERNAL] Re: Tablerock Master Plan

I feel there are enough restrictions already placed on lake property owners. We chose to live on the lake so we could SEE the lake from our homes and front porches. Tablerock is beautiful. Please do not add any more restrictions to land owners.

Sent: Tuesday, August 27, 2013 1:49 PM
To: CESWL-TR Master Plan SWL

Subject: [EXTERNAL] MP alternative vote and comments.

Army Corps of Engineers - Little Rock

I would like to voice my opposition to the proposed 50' vegetative management. Being in and around Table Rock Lake for almost 20 years, I disagree with erosion being limited by this management. In recent boating adventures on the lake, I see no significant erosion in areas that are mowed to the water's edge. I actually see more erosion around dense wooded areas where the only thing holding the soil is tree roots. It is also my belief that leaving the lake at flooded levels for extended periods of time causes more erosion than most other causes (I do realize that this is a flood control lake). The other detriment to the management are the ticks, chiggers, snakes etc that thrive when there is no vegetation management. My family enjoys playing along the shoreline. I do not live on the water's edge so there is really no advantage or disadvantage to me.

I am all for growth if the corps can handle it, but not when such things as dock development is given to private companies such as Port of Kimberling which then turns them into a monopoly and allows them to take advantage of their power.

My vote is for Alternative 1 - no action. And I am against the 50' Vegetative Management.


Sent: Tuesday, August 27, 2013 1:34 PM
To: CESWL-TR Master Plan SWL

Subject: [EXTERNAL] Attention Dana Coburn, master plan comments

Attachments: signed comments to corp 8.27.13.pdf

Attached is mine and my families comments that have been inserted on the form, requested for comments. I sent hard copy via us mail.

Thank you





Please use this form to provide your comments on the draft revised Table Rock Lake Master Plan and the draft Environmental Assessment (EA) and potential impacts of the alternatives. The Draft Master Plan and EA may be found on the web at http://www.swl.usace.army.mil/Missions/Planning/TableRockMasterPlanUpdate.aspx. Feel free to take an extra form and send it back later to USACE at the addresses below.

Comments must be submitted by August 30, 2013.

Your Na Address

rivacy Act 5 USC 552 (b)

Solve August 30, 2013.

US Privacy Act 5 USC 552 (b)

E-mail:

Please circle the number that best represents your opinion of the Preferred Alternative - Alternative 2 "Balanced Use":

2

3

10

Strongly Disapprove Strongly Approve

What are the most important factors that affect your opinion? vegetation buffer is our main concern. The video says up front, this is not to address Regional water quality, Shore line management, nor water level management, Yet the basis of some of the conclusions water quality is one of the factors given for the vegetation buffer. I find it interesting that per the video the public was concerned about, water quality, safety and recreation. Hard pressed to find anyone that would not agree. From my conversations with Congressman Long's office the focus groups didn't have the vegetation buffer presented until the end and the proposal as presented was not supported by the groups.

Other Comments

To apply the vegetation buffer yard at the 915 elevation makes no sense due to the fact the lake shore line varies to greatly in topgraphy. The 50 ft could be a relatively small area on a steep bank vs many feet on a long point. What is the purpose? the plan was not supposed to address water quality then buffer is used as a reason for the buffer. You can't have it both ways. The area where I have home is prone to be hammered with debris after flooding events, not just trees limbs etc, old tires, trash that looks like it comes from a land fill. If the shore is allowed to grow into brush it makes it nearly impossible to clean up the trash. We have hauled loads of trash off the shore trying to help keep the lake clean, each year we over seed the slopes to keep erosion to a minimum. By maintaining the shore line with grass to act as a filter to protect silt from intruding. In my particaluar case, small children play on the gravel bar/grassy areas near the lake, if this area is allowed to grow up, snakes will pose a risk to small children grass trimmed neatly will be a far side better at achieving the desired goals that everyone wishs, clean, safe water for recreational uses, just as the video says. One more issue that distrubs me greatly about the video. The lady that says we don't want to be another lake of the Ozarks, I don't either, however I feel that her speech attempt to infer that we we don't do this, we will be another Lake of the Ozarks. Even though claims that she lives in the area, she must be ignorant of the existing rules of the Corp of Engineers. The current mortorium on the docks seems a bit much too, as it has hurt local business that make their living building and replacing old worn out docks on the lake. A policy was in place previously and it worked, use it and stop penalizing those that wish to improve or replace the docks. I urge the plan to allow property owners to take care of the shore line in a fashion that allows those areas to be taken care of, addressing the problems previously outlined above. No funding, makes me wonder why the effort without knowing where the money would come from, maybe Congressman Long will know.

Comments may be submitted via mail, email, or fax with attention to: Dana Coburn, Chief, Environmental Branch, Planning and Environmental, USACE, Little Rock District, P.O. Box 867, Little Rock, AR 72203. Fax: (501) 324-5605, Email: M4TRMP@usace.army.mil , Website:

http://www.swl.usace.army.mil/Missions/Planning/TableRockMasterPlanUpdate.aspx

Sent:

Tuesday, August 27, 2013 12:30 PM

To:

CESWL-TR Master Plan SWL

Subject:

[EXTERNAL] Comments on the Master Plan for Table Rock Lake

Attachments:

20130827121454746.pdf

Please see my enclosed response to the Master Plan and Environmental Assessment for Table Rock Lake, as requested. Thank you for allowing my input.

US Privacy Act 5 USC 552 (b)

Note:

The information contained in this message may be privileged and confidential and protected from disclosure. If the reader of this message is not the intended recipient, or an employee or agent responsible for delivering this message to the intended recipient, you are hereby notified that any dissemination, distribution or copying of this communication is strictly prohibited. If you have received this communication in error, please notify us immediately by replying to the message and deleting it from your computer.



Please use this form to provide your comments on the draft revised Table Rock Lake Master Plan and the draft Environmental Assessment (EA) and potential impacts of the alternatives. The Draft Master Plan and EA may be found on the web at http://www.swl.usace.army.mil/Missions/Planning/TableRockMasterPlanUpdate.aspx. Feel free to take an extra form and send it back later to USACE at the addresses below.

Comments must be submitted by August 30, 2013.

Your Na US Privacy Act 5 USC 552 (b)

the Prefe		Alternat 3 4		ternativ 5 6	e 2 "Bala 7	nced U	se": 9		10				
Strongly Disappro	ve							Stro App	ngly rove				
BOAT ?	DAM	Apre +	Per	SENAL	. SAFE	ty of	CUST	tura	dock	Mune	& wit	h AW	ROSTON
ine av c	reco 2 rea	NOT	Suit	ed fo	the the	tra	Frie	en.	7	> 4101	1 (14. 2	103004.1	-//
Other Co	mmer	nts 🗣) (Au	2C	or	3	is be	Her					
										0.5 — — — — — — — — — — — — — — — — — — —			

	,	·			42								
		· · · · · · · · · · · · · · · · · · ·								F 40 - 100 C - 14			

Comments may be submitted via mail, email, or fax with attention to: Dana Coburn, Chief, Environmental Branch, Planning and Environmental, USACE, Little Rock District, P.O. Box 867, Little Rock, AR 72203. Fax: (501) 324-5605, Email: <u>M4TRMP@usace.army.mil</u>, Website:

http://www.swl.usace.army.mil/Missions/Planning/TableRockMasterPlanUpdate.aspx

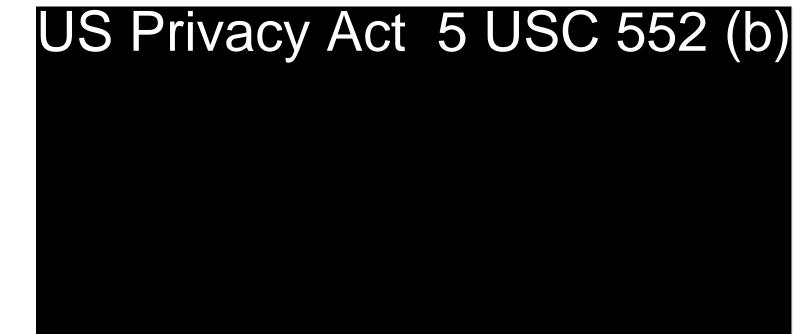
Sent: Tuesday, August 27, 2013 12:13 PM

To: CESWL-TR Master Plan SWL

Subject: [EXTERNAL] Table Rock Lake Revised Master Plan

Attachments: Scan.pdf

Please see attached.





Please use this form to provide your comments on the draft revised Table Rock Lake Master Plan and the draft Environmental Assessment (EA) and potential impacts of the alternatives. The Draft Master Plan and EA may be found on the web at http://www.swl.usace.army.mil/Missions/Planning/TableRockMasterPlanUpdate.aspx. Feel free to take an extra form and send it back later to USACE at the addresses below.

Comments must be submitted by August 30, 2013.

Your	Nam	JS	PI	riva	асу	Α	ct	5	US	SC 552 (b)	
Your Nan Address: E-mail: k Please circle the number that best represents your opinion of the Preferred Alternative - Alternative 2 "Balanced Use": 1 2 3 4 5 6 7 8 9 10 Strongly Strongly Strongly Disapprove Approve What are the most important factors that affect your opinion? Other Comments I chief to the proposed SNEPCO 345 kV transmission Line eccessing Prayer Lake, the White River or Table Rock Lake.											
1	2	3	4	5	6	7	8	9	10		
	T										
What	are the	e most	import	ant fact	ors that	affect	your o	pinion	?		
Other Line	Comm	cssin	I ob	ject	te the	- Pro +h	e Wh	d Site R	NEPCO	345 kV transmission Table Rock Lake.	

				-							

Comments may be submitted via mail, email, or fax with attention to: Dana Coburn, Chief, Environmental Branch, Planning and Environmental, USACE, Little Rock District, P.O. Box 867, Little Rock, AR 72203. Fax: (501) 324-5605, Email: M4TRMP@usace.army.mil, Website:

http://www.swl.usace.army.mil/Missions/Planning/TableRockMasterPlanUpdate.aspx

Sent:

Tuesday, August 27, 2013 12:08 PM

To:

CESWL-TR Master Plan SWL

Subject:

[EXTERNAL] SWEPCO's proposed high voltage power lines in NW Arkansas

Please do not allow SWEPCO to go across Core property. These lines are not needed, they are not wanted and they will cause much destruction of water - including Beaver Lake and the White River. The construction process, the removal of trees and other flora, the spraying of poisons all would be detrimental not to mention the eyesore across our beautiful landscape.

Tuesday, August 27, 2013 11:48 AM Sent:

CESWL-TR Master Plan SWL To:

[EXTERNAL] US Privacy Act 5 USC 552 (b) Response to environmental assessment Subject:

corp response.pur Attachments:

Dana,

This is my response to the master plan revision.

Y

Comments must be submitted by August 30, 2013.



Please use this form to provide your comments on the draft revised Table Rock Lake Master Plan and the draft Environmental Assessment (EA) and potential impacts of the alternatives. The Draft Master Plan and EA may be found on the web at http://www.swl.usace.army.mil/Missions/Planning/TableRockMasterPlanUpdate.aspx. Feel free to take an extra form and send it back later to USACE at the addresses below.

Pleas	e PRINT.	U.S	SP	riv	acv	/ A	ct	5	JSC	552	(b)		
Addr	ess:			110	acy					002		8 1	
E-ma	il:				y:.							2	
	Please circle the number that best represents your opinion of the Preferred Alternative – Alternative 2 "Balanced Use":												
1	2	3	4	5	6	7	8	9	10				
Strongly Disapprove								Strongly Approve					
Wha	What are the most important factors that affect your opinion?												
Other Comments													
I Am for Plan 2-D only													
The corp should not create a so' buffer or													
Vegetative area around the lake													
The Corp should not take any action that would prohibit the use + development of existing boat dick													
	The		01.0	3hi	· d	nat	tai	ke a	nu ac	tion the	+ would		
Regatively affect real estate values of properties													
Resident Services	J-1						LV		***************************************				

Comments may be submitted via mail, email, or fax with attention to: Dana Coburn, Chief, Environmental Branch, Planning and Environmental, USACE, Little Rock District, P.O. Box 867, Little Rock, AR 72203. Fax: (501) 324-5605, Email: <u>M4TRMP@usace.army.mil</u>, Website:

http://www.swl.usace.army.mil/Missions/Planning/TableRockMasterPlanUpdate.aspx

Sent: To: Subject: Tuesday, August 27, 2013 10:28 AM CESWL-TR Master Plan SWL [EXTERNAL] Don't destroy TRL

Dear Ms. Coburn:

We live across from Fisher Creek fronting Table Rock Lake on and have for the past 25 years. We've raised a family here, and have greatly enjoyed living in such a beautiful area.

One of the most appealing aspects of life here has been the relatively quiet surround, and the ability to live with nature and the environment.

Things have changed though, over the past few years, and if the proposed designation of High Density Recreation Use goes forward, we strongly feel they will change even more dramatically for the worse.

There already exists increased boat traffic (with attendant noise and boat wake). The boat wakes at busy times frequently lead to expensive damage on existing permitted docks as a result of the near constant motion of the water.

Late night high volume music from a local entertainment establishment just off Fisher Creek now occurs every Friday and Saturday night <x-apple-data-detectors://4> , (with the addition of Sunday evenings on long Holiday weekends) and can be disturbing to pets and those of us who must awaken early to go to work. Very frequent fishing tournaments with insanely early start times and loudspeaker directions to participants have also had an impact on our community and lives.

All those things would, however, pale in comparison to the changes wrought by a HIGH DENSITY RECREATION USE classification.

The possibility of high density high rise housing coupled with more dock space and additional boat launch ramp facilities has the potential to devastate our little community. Unfortunately, many of the people this designation would likely attract (by the very nature of high impact tourist related activity) wouldn't care much about protecting the environment. Our family has been walking the shoreline picking up trash and debris for the past several years. The recent volume of trash has sadly increased significantly. We can only imagine the result high density recreational use would have on the area.

We are 100% opposed to this change, and respectfully ask re-consideration of this designation. We strongly feel this change would be totally incompatible with the City, and citizens of Kimberling City.

Low density recreational use would have much less impact on both citizens and the environment as a whole. Thank you for your consideration.

Most sincerely yours

Sent:

Tuesday, August 27, 2013 9:33 AM CESWL-TR Master Plan SWL

To: Subject:

[EXTERNAL] Master Plan Comments

Following your comment card format:

US Privacy Act 5 USC 552 (b)

Strongly Disapprove of Alternative 2 "Balanced Use"

Factors affecting my opinion: Turning Table Rock Lake into a wilderness & the new High Density Designation for all of BassPro/Johnie Morris/ et. al. property around the lake.

Other Comments: Alternative 2 - "Balanced Plan" wants a 50 foot barrier around the lake which would ruin an already beautiful lakeshore. Then you want to allow BassPro/Johnie Morris the opportunity to take already existing Vegetative Areas & turn them into Commercial activities???? Specifically, BassPro/ Johnie Morris's "Stonecroft Property" located at the back of Clevenger Cove which is already extremely crowded with docks & a launch ramp. This makes no sense to even consider this property as anything but a Vegetative Management area.

Based on the above, my preference is: Alternate 2c - No New High Density

Thanks for the opportunity to comment.

Sent: Tuesday, August 27, 2013 8:58 AM
To: CESWL-TR Master Plan SWL
Subject: [EXTERNAL] Table Rock Master Plan

First of all I want you to know how proud I am to be a resident of Table Rock Lake and to have the management of the Corps of Engineers. I have seen the situations at other lakes--- and do not find them to be as well managed as we have here. I also understand the need for change but would like to suggest that change in blanket forms causes much consternation by the residents as well as not always being the best way.

I have owned residences at Table Rock since 1983 and have been at my present location since 1989. I would offer that the 50 foot vegetation management to not be fair in that many areas are bluffs,, national forest, or lands that are not inhabited. Those should have different restrictions that those in a "housing" development should be treated more similar to those lands around resorts.

When shoreline areas are not maintained we always see an increase in the destruction of private property by rodents in particular and other animals as well. I have a friend nearby that is in a similar area and had racoons inhabit and destroy parts of their boat's interior over the winter. They were one of three individuals who had this unfortunate circumstance last winter. We a large increase in feces form the animals on our dock as well as an increase in mice trapped in our garages and houses. These always increase during the times that the land is not manicured as well as the rest of the year.

I also have young grandchildren that I fear having unkept weeds as we see rats, numerous snakes and increases in other animals who increase their habitat in those areas. Rabies, tick fever, and other diseases as concerns that mostly are avoided by having the vegetative permit to maintain those areas as well as having a better visual sighting of these animals when maintained.

There are also reports that manicured areas do not have an increase in erosion but instead have an improvement over uncontrolled weeds as erosive impediments. The gentle slope in our particular area also decreases the runoff as opposed to steeper areas of the lake-- a perfect example being across the lake where a waterfall develops when we have a rains of any significance.

I realize that Option # 1 is really an option that I would prefer but also recognize that if any change is necessary it may not be the one that will work. I would opt for Option # 2D. This would give the Corps that help that it may require and me the vegetative permit that I feel that I am best served by. I would also be amendable to a permanent grandfathering of existing vegetative permits as I realize that this is not the best option for some people, reflecting the wishes of people who have declined to get them thus far. Again blanket suggestions probably don't work for everyone and this would be a way to please the most people and start the changes that the Corps desires.

Sincerely,



Sent: To: Tuesday, August 27, 2013 9:06 AM CESWL-TR Master Plan SWL [EXTERNAL] Tablerock master plan

Subject: Attachments:

master plan.docx

From:

Swl.usace.army.mil/Missions/Planning/TableRockMasterPlanUpdate.aspx.

Although the master plan is not a shoreline mgmt. plan, changing it as presented will eventually encourage more shoreline development. This inevitably leads to visual and sound pollution, and the loss of natural vegetation buffer zones around the lake waters.

Continued expansion begets more docks and boat traffic. The boat traffic raises noise, gas and oil spillage incidents, litter and wave erosion. Additionally, more resorts will lead to accidental chemical run off and sewage spills. Forgive me if I do not trust qualifiers that the Corps will address other concerns at other times. I do not trust the current permitting and exception waiver processes, (see comments below). This master plan seems to me like mission creep. Little bites at a time until we will end up like Lake of the Ozarks.

A stated purpose for the dam and lake is power generation. You do a great job of that. Thank you.

Another stated purpose for Tablerock is to control flooding. This has been more than a bit unsuccessful in recent years. Permitting Branson Landing to build in an obvious flood plain was a mistake. Opening the gates to repeatedly flood downstream homes and property so the Landing can avoid flooding is a clear statement of how commercial interests outweigh public and individual safety. And a big failure of that stated goal.

Recreation is another purpose. In my opinion, there are adequate opportunities for water recreation throughout the state. We do not need more here. Permitting of the Bass Pro night airplane boat tourney fiasco is another example of moneyed interests trumping regulation and public/resident interests.

As a quasi-governmental/military institution, the Corps has an obligation not only to commercial interests/developers, but more importantly to the American people who reside here and throughout the country. Lake of the Ozarks is a prime example of gradually permitted short sighted decisions. Please keep our resources as clean and beautiful as they are today. Our children deserve it.

Sent:

Tuesday, August 27, 2013 8:26 AM

To:

CESWL-TR Master Plan SWL

Subject:

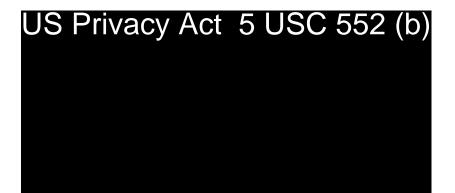
[EXTERNAL] Master Plan Revision Email Address

To whom it may concern:

As a Table Rock Lake home owner I strongly disapprove of the proposed 50 foot vegetation management area. I do not see any language in the proposal that allows homeowners and dock owners safe and easy access to the lake. While I support making changes that would preserve our water quality that make sense; I believe that this proposal would create unsafe conditions very close to many existing homes while creating an unsafe environment for children and older adults to access the Lake for recreation. If the preferred alternate 2 is adopted, in my opinion it should be: 2d—No Vegetative Management Area.

hank you for your consideration.

Sincerely,



Sent:

Wednesday, August 28, 2013 11:04 PM

To:

CESWL-TR Master Plan SWL

Subject:

[EXTERNAL] Master Plan Revision Email Address - Comment

Thank you for your dedication to making Table Rock Lake a better place! I am a life long resident of southwest Missouri and have treasured TRL for most of my years. I was fortunate to have parents that believed in taking us outdoors, including fishing and recreating on TRL. I am now fortunate enough to take my kids to TRL, in fact we own a cabin and dock with my We have followed the revision process parents and enjoy the lake on a weekly basis. dutifully, knowing that it could cause changes to our family get away. It wasn't until the first week of August that I heard of the proposed changes that WILL effect my location on TRL, I'm referring to the Vegetative Management buffer zone. I currently have a permit that allows me to manage the property to the water line. It has been kept up for years (I am told) and I hope to keep that going. My understanding is that the 50ft buffer is being proposed to improve water quality but my question is, will that 50ft buffer zone really make In my limited research it seems that TRL was put on a watch list by DNR around 10yrs ago but that TRL's water quality has greatly improved since that report due to water shed(?) improvements up stream. Our maintained portion of the land is grassy, all the way to the water, unless it is low then the that last section is pea rock. I don't see many areas like ours on the lake, granted I don't make it up into the "big" waters of Kimberling City or beyond at all. I guess I wonder how restricting the maintenance of this area on such a limited part of TRL will make much of an impact and with the improvement of TRL's water quality over the last few years is this regulation even needed. I understand that it might be at sometime in the future but maybe not now.

Some of my immediate concerns about the buffer are safety issues. As we are in the James River area we tend to receive A LOT of debris when the waters rise. This debris is everything from trees, limbs, tree trunks that are 3ft in diameter, tractor tires, chairs, glass and plastic bottles and etc, in fact I have heard some people say its like the Galena land fill got swept up & away by the water. I am concerned that if the buffer zone is adopted it will create a trash/debris zone that will cause more harm than good. It will also give snakes, rats and other vermin a place to live which will pose great harm to my kids. Other concerns are with the beauty of our location and what the sight of over grown weeds and bushes will look like.

Again, I do thank the Corp for helping to keep TRL a beautiful place but I feel the 50ft buffer zone goes to far if it will in fact limit my ability to manage the land as I currently do. I know there is a "true balance" of the sides in there somewhere, the majority of the owners I have spoken with don't want to see the shoreline littered with docks, want a clean body of water but they also want to maintain their locations as they have been. Maybe it should be matter of grandfathering in existing locations and limiting maintenance areas for new developments while still having the ability to revoke a permit for sites that are not being properly maintained (I know this is already done). Good luck and I know this process isn't easy.

Respectfully,

Sent:

Wednesday, August 28, 2013 6:23 PM

CESWL-TR Master Plan SWL

Subject:

[EXTERNAL] Resident response to proposed plan

I wanted top comment on the proposed master plan for Table Rock Lake. I reviewed the charts and plan and like to make a recommendation. I have been visiting Table Rock Lake for over 30 years. I currently own land and visit the Lake for recreational purposes at least five time in a year. I hope to retire to the area in the future.

The following items are important to me:

Retain the 50 foot vegetation buffer around the Lake.

Restrict the number of docks and development around the Lake in order to preserve the Natural Beauty of the Ozark Mountain.

Control the evasive vegetation and continue to allow natural prairies and woods to grow with normal wood thinning or burning to maintain a health and safe woodland.

Continue to keep the existing parks and marines in tip top shape for tourist, recreation, wildlife and future generation. (safe water, sewage, bathrooms, restaurants, etc.)

Have sufficient bathroom facilities around the lake for boater access (not including marinas).

Allow dry boat storage to eliminate the need for more water boat docks in the marines.

Any future subdivision development need to have greater wildlife easements (that run continuance) and lake front lots need to be 3 acres or greater in order to keep the appearance of slow growth and natural setting vs. Lake of the Ozark affect of house crammed next to each other.

Control the maximum size (length) of a speed boats in order to keep a safe water boating environment.

Never allow boat racing events on the Lake.

Keep Erosion control in place and help keep the water clean and clear.

In review the plans I would recommend Option 3 which is the conservative plan. My second choice would be Option 2 with a 50 foot vegetation buffer.

Sincerely,

4

Sent: Wednesday, August 28, 2013 10:20 PM

To: CESWL-TR Master Plan SWL

Subject: [EXTERNAL] Proposed Development

Hello,

I'd like to comment on the new infrastructure being constructed near the US Privacy Act 5 USC 552 (b) I live in the area and am concerned about increased noise and traffic. Having worked at numerous marinas, I can attest to the sheer amount of activity that goes on there. I don't know the details, but if they offer rental boats, it can be quite dangerous. Inexperienced boaters in a highly populated residential area won't be good for anyone. There are many many children who swim at adjacent docks and ski/tube/wakeboard in the surrounding coves. I understand the economies dependence on tourism, but we don't need to sacrifice individual safety for financial gain. Perhaps in reworking the proposal, we could find a happy medium that would be beneficial for all involved parties. Thank you for your consideration.

Best wishes,

Sent: Wednesday, August 28, 2013 10:02 PM

To: CESWL-TR Master Plan SWL

Subject: [EXTERNAL] comments on master plan proposed changes

We do not want any changes.

US Privacy Act 5 USC 552 (b)

Sent:

Wednesday, August 28, 2013 9:09 PM

To:

Cc:

US Privacy Act 5 USC 552 (b)

Subject:

[EXTERNAL] Table Rock Lake Master Plan Comments

US Army Corp of Engineers - Master Plan Response 08-28-13.pdf Attachments:

To whom it may concern:

Please find attached our comments regarding the proposed Master Plan for Table Rock Lake.

Thanks

Table Rock Lake Revised Master Plan and Environmental Assessment



Please use this form to provide your comments on the draft revised Table Rock Lake Master Plan and the draft Environmental Assessment (EA) and potential impacts of the alternatives. The Draft Master Plan and EA may be found on the web at http://www.swl.usace.army.mil/Missions/Planning/TableRockMasterPlanUpdate.aspx. Feel free to take an extra form and send it back later to USACE at the addresses below.

				ter to USACE y August 30		ddress	es below				
	PRINT.			,							
Your ! Addre	Na ess	S F	Priv	acy	A	ct	5 l	JSC	C 552	2 (b)	
E-mai	l:										
				best repre ternative 2							
1	2	3	4 5	5 6	7	8	9	10			
Strong Disapp								trongly approve			
What	are the	most im	portant	factors tha	nt affect	your	opinion?	OTTE	propuel ch	anges the	preside
for -	the vic	w and	1 acres	s to the	- 1-ke	-+	he plan	will !	change the	f. 3 W	دمسط
anc	yative	impa	ut o-	را مراه	verton	coef	die t	o there	charges. W	le support	24.
									we respe		
									the maste		For scure
the v	illese	of C	oncy To	land A	fter n	nuch	thony	4+ con	sideration	we cho	sethis arco
	a We	could :	se e th	a lake &	ourde	ock-	from 4	the house	. It was	S Unique	, we under-
5+00C											mium for
TWIS									1 & receive		
			- 1								ed as such
Since	the d	enlopm	ient of	the lat	ca & f	-11-	exect	of to be	able to c	entine to	his practice
Non ri	s the	Corp.	sceles	a new	muste	plan	the .	toward a	itturative i	s effectiv	ely changing
the rul	ics af	for scu	rerald	ceww \$	ultim	fely	well in	mout th	e velve o	four pr	waste & vice
that w	re obj	romad e	under	cristing	roles.	74.	s we	strongly	urge you	to rue	water the
recom	endat	ام مدن	f #2	- Sulla	- fo	- CK	م المناد	roperties	to be gre	ndfathere	Jinto the
Post p	ractio	23 0	- epp-	JUL 20	J. We	are	not .	sking fo	er a chan	se or spe	en l consider
Weare	reque	thing is	1 1	his over	to be	trent	w as	it has fa	- the port	50+ year	s. Wa
000000	tower of	he con	N. S. and S. 10 - 15 "	100	W 24 Lak	DC V	VD-4 -C4	C CUSTON O	TUPTUM.	I has a K. Ma	4.7

Comments may be submitted via mail, email, or fax with attention to: Dana Coburn, Chief, Environmental Branch, Planning and Environmental, USACE, Little Rock District, P.O. Box 867, Little Rock, AR 72203. Fax: (501) 324-5605, Email: M4TRMP@usace.army.mil, Website:

http://www.swl.usace.army.mil/Missions/Planning/TableRockMasterPlanUpdate.aspx

Written comments must be postmarked, e-mailed, faxed, or otherwise submitted by August 30, 2013.

Sent:

Wednesday, August 28, 2013 8:18 PM

To: Subject: CESWL-TR Master Plan SWL [EXTERNAL] attn: Dana Coburn

As residents of US Privacy Act 5 USC 552 (b) we would be most comfortable using version 2d of the revised master plan for Table Rock Lake.

We would also suggest limiting motor boat engine size to no more than 250

horse power per boat to help prevent unnecessary shoreline erosion. We think this will also help prevent T R L from becoming another Lake of The Ozarks.

Sent:

Wednesday, August 28, 2013 7:54 PM

To: Subject: CESWL-TR Master Plan SWL
[EXTERNAL] Revised Master Plan

To whom it may concern:

This is my second attempt, computer issue.

My concern with the Alternative 2 is the removal of the 50' shoreline vegetative permit. My concern is by allowing the undergrowth we remove the fire buffer which I feel is important to protect our homes.

In my case the 50' overlay would reduce my buffer to about 50' in total, which I am not comfortable with.

A good example of this is being witnessed in the western states as we discuss this very issue.

The lack of creating buffer zones and controlled burns create the fuel for fires which cost loss of property and millions of taxpayer dollars to fight them.

My son who works in Washington DC for the US Forestry Department made note of the states which manage their forests by doing controlled burns and clear underbrush don't have the fires like we see in the West.

Missouri is among the states that do control burns and I don't recall any non-control fires in this state.

I really think the Corps of Engineers should rethink this issue.

Thank you for your consideration in this matter.

Sent: Wednesday, Au

Wednesday, August 28, 2013 7:36 PM

To: Subject: CESWL-TR Master Plan SWL [EXTERNAL] Revised Master Plan

To Whom it may concern:

My concern about Alternative 2 is the 50' vegetative Classification. In my case this with remove the 200' buffer we now have. The reason this buffer is important to me is because of fire.

Sent: Wednesday, August 28, 2013 7:29 PM

To: CESWL-TR Master Plan SWL

Cc: US Privacy Act 5 USC 552 (b)

Subject: [EXTERNAL] Table Rock Master Plan Comments

8/28/2013

To: Corpse of Engineers

US Privacy Act 5 USC 552 (b)

Ref: Master Plan Proposal

My wife and I just purchased a lake cabin on Table Rock Lake. We did so understanding that the Corpse of Engineers would work to keep the lake clean and safe. Our concern is the vegetation clearance limitations being put forth now and in most of the choices given. Our Cabin was build 34 years ago within 30 feet of the lake. This was the main reason we purchased the property. Our concerns are keeping the vegetation and trees from overtaking our home as it has the past few years.

We would support any proposal given that would allow us to keep our immediate vicinity clear of trees, shrubs etc. that pose a danger due to fire and animal encroachment. I believe the first alternative fits this description of allowing us to maintain a clean and safe home environment. If your 2d has allowances for homes that have been build within 50 feet we would be in favor of that also.

We know that this is a tough decision and no two folks will agree but I believe we all want to keep Table Rock lake as clean, safe and enjoyable as it is today.

Thanks for your allowing our input into your decision.

Sincerely,

Sent: Wednesday, August 28, 2013 6:50 PM

To: CESWL-TR Master Plan SWL

Subject: [EXTERNAL] Stillwaters on Table Rock

We've been taking our family to Stillwaters ever since 1991. Our boys were 5 and 3 that year, and they have wonderful memories of Stillwaters. They have both said many times that they can't wait to take their families there (when they get them).

Stillwaters has a perfect location, but things could be improved. More boat slips are needed for the many customers who bring boats. Each morning I am there, I get up and walk around the perimeter of the property. Allowing a nature trail along the shore would be a wonderful addition.

I believe Stillwaters has the health and welfare of Table Rock and the environment first and foremost in their hearts and minds, but there are things that can be done to improve the resort for everyone concerned.

I hope you will listen to their ideas and give them the consideration they deserve. They love that lake as much as we do.

Thanks for listening.

Sent:

Wednesday, August 28, 2013 6:41 PM

To: Subject: CESWL-TR Master Plan SWL [EXTERNAL] Table Rock

We need to leave well enough alone. The problems the change far out weigh the benifits! Alternative 1!!!

Sent:

Wednesday, August 28, 2013 5:58 PM

To:

CESWL-TR Master Plan SWL

Subject:

[EXTERNAL] tablerockmasterplanupdate

I filled out a form at a meeting not knowing all the implications to the new update. This email supersedes anything that I previously filled out. I live at US Privacy Act 5 USC 552 (b)

My phone is US Privacy Act 5 USC 552 (b)

I strongly disagree with Alternative 2 "Balanced Use" I am in favor of Alternative2d. I didn't realize my view of the lake probably would not exist anymore. My property values would decrease. I am in favor of planting grasses, it is just the trees, I would like to not let them mature. I do care about water quality. I think that can be obtained with 25 feet of native grasses and still have our view. I would like there

Sincerely, US Privacy Act 5 USC 552 (b)

Sent: Wednesday, August 28, 2013 5:52 PM

To: CESWL-TR Master Plan SWL

Subject: [EXTERNAL] tablerockmasterplanupdate

I filled out a form at a meeting not knowing all the implications to the new update. This e-mail supersedes anything that I previously filled out. I live at US Privacy Act 5 USC 552 (b)

SPINICALLY ACT SUSCEST

My phone is US Privacy Act 5 USC 552 (b)

I strongly disagree with Alternative 2 "Balanced Use" I am in favor of Alternative2d. I didn't realize my view of the lake probably would not exist anymore. My property values would decrease. I am in favor of planting grasses, it is just the trees, I would like to not let them mature. I do care about water quality. I think that can be obtained with 25 feet of native grasses and still have our view. I would like to have a say.

Sincerely, US Privacy Act 5 USC 552 (b)

Sent: Wednesday, August 28, 2013 5:47 PM

To: CESWL-TR Master Plan SWL

Subject: [EXTERNAL] High density zone

Hi Dana,

I heard about the recent proposal to zone high density recreation zones near the USERWay Act 5 USC 552 (b) I have to say that while I would greatly support any positive income toward the city I grew up in, I feel that the personal cost in this situation is just too high.

To let you know more about me, I grew up right on the lake and can't tell you how nice it was to go down to a relatively quiet spot on the lake to unwind. While I've since moved out of state, one thing that I will always look forward to when I come and visit is to relax at the lake.

Not only would this proposed new development take away a big part of the appeal of the area, it would also cause numerous problems in terms of vehicular traffic, noise pollution, and increased water bound accidents with the increased boat traffic that this would bring.

I remember the two lane roads that surround that area, it simply wouldn't be able to handle such a large increase in traffic. This would come as a great detriment to the local community for simple things like visiting the grocery store or post office. The noise level would certainly become an issue as well. I'm sure you are more than aware at how easily noise carries across water at night when it's calm.

In this case, I feel an easy solution is to change the zone to a lower density area. This way you get the best of both worlds: a great chance for additional income for the city, while at the same time keeping the stress level of the surrounding infrastructure (the roads), noise and boat accidents to a minimum.

I appreciate your time.

Respectfully yours, US Privacy Act 5 USC 552 (b)

Wednesday, August 28, 2013 5:18 PM CESWL-TR Master Plan SWL Sent:

To:

[EXTERNAL] Tablerock Lake master Plan Master Plan.pdf Subject:

Attachments:

Table Rock Lake Revised Master Plan and Environmental Assessment



Please use this form to provide your comments on the draft revised Table Rock Lake Master Plan and the draft Environmental Assessment (EA) and potential impacts of the alternatives. The Draft Master Plan and EA may be found on the web at http://www.swl.usace.army.mil/Missions/Planning/TableRockMasterPlanUpdate.aspx. Feel free to take an extra form and send it back later to USACE at the addresses below.

Comments must be submitted by August 30, 2013.

Please PRINT.
Your Na US Privacy Act 5 USC 552 (b)
Address
E-mail:
Please circle the number that best represents your opinion of the Preferred Alternative – Alternative 2 "Balanced Use":
1 2 3 4 5 7 8 9 10
Strongly Disapprove Strongly Approve
What are the most important factors that affect your opinion?
THE NATURAL APPEAL OF LAKE
Other Comments
DANG WONT DNY CHONES AN 12
- 1011 / WILL ALL CITALISE / 1/11/19
THUOR OF ALTERIXATIVE #
- LEED CAUCHAMENT AUT OF 1+
THEF SOURN MEAT OUT OF 17

Comments may be submitted via mail, email, or fax with attention to: Dana Coburn, Chief, Environmental Branch, Planning and Environmental, USACE, Little Rock District, P.O. Box 867, Little Rock, AR 72203. Fax: (501) 324-5605, Email: MATRMP@usace.army.mil, Website:

http://www.swl.usace.army.mil/Missions/Planning/TableRockMasterPlanUpdate.aspx

Written comments must be postmarked, e-mailed, faxed, or otherwise submitted by August 30, 2013.

Sent: Wednesday, August 28, 2013 4:41 PM

To: CESWL-TR Master Plan SWL

Subject: [EXTERNAL] Master Plan Revision Email Address

Attachments: New Microsoft Word Document.docx

Please see my comments attached. I was not able to edit your .pdf file so changed it to a Word Doc.

Thanks for reviewing my input.

Table Rock Lake Revised Master Plan and Environmental Assessment

Please use this form to provide your comments on the draft revised Table Rock Lake Master Plan and the draft Environmental Assessment (EA) and potential impacts of the alternatives. The Draft Master Plan and EA may be found on the web at

http://www.swl.usace.army.mil/Missions/Planning/TableRockMasterPlanUpdate.aspx. Feel free to take an extra form and send it back later to USACE at the addresses below.

Comments must be submitted by August 30, 2013.

Please PRINT.

Your Na US Privacy Act 5 USC 552 (b)

E-mail:

Please circle the number that best represents your opinion of the Preferred Alternative – Alternative 2 "Balanced Use": 1 2 3 4 5 6 7 8 9 10

What are the most important factors that affect your opinion?

Other Comments: I live on the shore of Table Rock Lake and do not want to see additional commercial growth. My preference is to maintain the current practices of limiting new docks and no clearing/mowing of Corp land without a permit. I am one of the group who do NOT want to see this become another Lake of the Ozarks.

Comments may be submitted via mail, email, or fax with attention to: Dana Coburn, Chief, Environmental Branch,

Planning and Environmental, USACE, Little Rock District, P.O. Box 867, Little Rock, AR 72203. Fax: (501) 324-5605,

Email: M4TRMP@usace.amy.mil , Website:

http://www.swl.usace.army.mil/Missions/Planning/TableRockMasterPlanUpdate.aspx
Written comments must be postmarked, e-mailed, faxed, or otherwise **submitted by August 30**,
2013.

Sent: Wednesday, August 28, 2013 4:30 PM

To: CESWL-TR Master Plan SWL

Subject: [EXTERNAL] New Table Rock Lake Master Plan

Attn: Dana Coburn, Chief, Environmental Branch

Corps of Engineers

Dear Dana:

I have concerns about the new Master Plan for Table Rock Lake. I have a home on Indian Point that I would like to retire to. When we bought the home it had a mowing permit. I got the permit changed to our ownership and have been very careful to work with the Corps to mow according to the rules and instructions.

I'm concerned about the fifty-foot buffer around the lake. Fifty feet of weeds, snakes and underbrush will negatively affect the value of my home and make accessibility to the lake impossible. No one wants to wade through ticks, chiggers, weeds and snakes to reach the shoreline. Also, it will be unsightly. This change in the rules will devalue my home and make it more difficult to sell.

Also, I am a member of a permitted community dock. I don't want to wade through fifty feet of weeds, etc., in order to reach my dock and use my boat.

I favor Alternative #1, No Change. I don't think it is fair to people who have made a substantial investment and who obey your rules to have the rules change.

Sent:

Wednesday, August 28, 2013 4:24 PM

To:

Cc:

CFSWI -TR Master Plan SWI US Privacy Act 5 USC 552 (b)

Subject:

[EXTERNA US Privacy Act 5 USC 552 (b) -- Comment Table Rock Lake Master Plan

Attachments:

stillwatersresortcomment.pdf

Please see the attached comment from (US Privacy Act 5 USC 552 (b)

If you have questions, please call US Privacy Act 5 USC 552 (b) or US Privacy Act 5 USC 552 (b)

1



TABLE ROCK LAKE REVISED MASTER PLAN AND ENVIRONMENT ASSESSMENT PUBLIC COMMENT (SUBMITTED AUGUST 28, 2013)

Name:

Still Waters Resort

Address:

21 Stillwater Trail

Branson, Missouri 65616

Phone:

417-338-2323

Resort Email:

info@stillwatersresort.com

Alternative 2 "Balanced Use" Opinion - See Written Explanation

Reviewing Alternative Two (as proposed as preferred) Still Waters asked several questions of the Corps of Engineers at the Public Meeting, August 14, 2013 at Dewey Shore Visitors Center. We learned that (a) the Corps suggested that the Northshore Lease Area where the Still Waters Marina is currently located be designated a high-density recreation area since the resort limited lease program needs to take into account the requests of our existing registered guests and visiting public at a destination resort; and (b) that the area north of Heidler's Laz-E-Daz subdivision was proposed changed from low-density recreation to environmentally sensitive. We were informed that the Corps was not aware that this area was owned by Still Waters Resort since 1982, zoned commercial and is the future expansion area for Still Waters Resort.

Based on the information we received from the Corps of Engineers, we feel we would have to strongly disapprove. Alternative 2 "Balanced Use" as proposed since (a) the low density recreation area classification is too limited to serve our registered guests and visiting public as we expand; and (b) the area proposed to change from low-density recreation to environmentally sensitive will seriously impair any future growth of Still Waters Resort.

Still Waters would strongly approve Alternative 2 "Balanced Use" with the following changes:

(please see attached drawing)


- (1) Expand the proposed high-density recreation area on the Northshore Lease Area of Still Waters Resort (Docks D and E Still Waters Marina) to the entire current lease area including the area that was approved for two additional 20 slip docks;
- Change the Southshore Lease Area (Docks A, B, C) from low-density recreation to high-density recreation and expand the high-density recreation area from the Still Waters Southshore Lease Area (Docks A, B, C) northwest along the shoreline heading north to a point just south of the first residential dock. We would then propose to expand our leased area to create a safer environment for our employees and registered guests as well as avoid any possible personal injury and congestion in the Northshore Area as Still Waters Resort grows;
- (3) The proposed environmentally sensitive area north of Heidler's Laz-E-Daz Subdivision, we would propose be classified as "high density recreation" for the portion that is adjacent to the property zoned commercial currently owned since 1982 and planned for future expansion by Still Waters Resort;

Other Comments:

- (1) Still Waters Resort supports the efforts of the Corps of Engineers to recognize that destination resorts like Still Waters on Table Rock Lake have challenges under current rules to satisfy registered nightly rental guests. The limitations on shoreline classification as well as the limits under the current Marina Buffer creates a negative impression by the visiting boating public who are confused by the rules imposed on resort limited leaseholders. Still Waters is a host interested in serving our registered guests needs.
- Our inferest in high density recreation stems primarily from the fact that there are limitations currently on our ability to serve our registered nightly rental guests. The typical Table Rock Lake visitor is evolving and our registered nightly rental guests have commented that they would like to see at Still Waters Resort (a) parking lot improvements; (b) expanded beach areas; (c) additional free amenities (if rest rooms at the Still Waters Marina; (e) hiking trails along the shoreline; (f) courtesy docks; (g) additional nightly rental slips within view and walking distance of their rentals and (h) boat ramp improvements. These are items that have or would have been denied under a low-density recreation designation in a marina buffer zone. Still Waters Resort has an obligation to our employees, our community and our county to fulfill the needs of our registered nightly rental guests.

Still Waters Resort also recognizes that public marinas cater to the general public and that the proposed changes might be viewed negatively by those business owners. To clarify our intentions, Still Waters Resort only wants to cater to the needs of our registered nightly rental guests. The vast majority of our customers vacation 1-2 times a year spending thousands of taxable dollars in our community. The Still Waters Resort business model primarily introduces families to Branson, the Czark Mountains and casual boating on Table Rock Lake. Once a former guest buys a vacation home or becomes a year round boater these former registered nightly rental guests become the long-taxable customers of a public marina.

Our registered nightly rental guest consistently state a preference to bring their families and boats to Table Rock Lake and want to be able to do all their water activities from one location. The registered nightly rental guest trailers an expensive boat, wants to be able to launch and park their boat in a nightly rental slip in full view of the rental unit they are staying in with a launch ramp and adequate heat trailer accommodations. Still Waters Resort sees this situation all year long with registered rightly rental guests. For example, a registered nightly rental guest staying in the South Shore a commodation want a South Shore Lease Area boat slip (Docks A-C).



Wednesday, August 28, 2013 4:22 PM Sent:

CESWL-TR Master Plan SWL To:

[EXTERNAL] FW: Table Rock Lake master Plan 20130828160631.pdf Subject:

Attachments:

Please see attached letter



August 28, 2013

Dana Coburn, Chief Environmental Branch USACE- Little Rock District P.O. Box 867 Little Rock, AR 72203

Re: Table Rock Lake Master Plan

Via email: M4TRMP@usac.army.mil

Dear Chief Coburn:

On behalf of Sunset Cove, Ltd. the developer of the Sunset Cove Condominium and Estate Lot Project on Table Rock Lake, please be advised that we are in general support of the proposed revised draft Master Plan for Table Rock Lake.

The Sunset Cove Condominium Owners Association (Sunset Cove COA) submitted a comment on the above stated Master Plan which was dated August 23, 2013. Sunset Cove, Ltd. supports the comments made by the Sunset Cove COA. In particular, we are highly concerned about lake access and the ability for the present and future residents of Sunset Cove to receive permission from the Corps to construct an additional 20 slip community dock.

As you are well aware, Sunset Cove, Ltd. has always supported the Corps' philosophy regarding limited boat docks along the shoreline of Table Rock Lake. Our company has spent hundreds of thousands of dollars and

hundreds of man hours in developing a high and dry boat facility for the residents of Sunset Cove. With the downturn in the economy over the last five years which resulted in our inability to sell our existing lots and the inability of many of the purchasers of undeveloped lots to construct homes on the lots, we have been forced to close down the high and dry facility and convert our courtesy dock to a permanent dock. Therefore, it is critical that the Sunset Cove COA be able to obtain Corps permission to construct an additional 20 slip community dock.

Sunset Cove, Ltd. strongly supports the Corps' intent on insuring that the water quality on Table Rock Lake is strictly protected. If the water quality of the lake is not satisfactory, if not excellent, everyone loses.

Thank you for allowing us to comment on the revised Master Plan for Table Rock Lake and thank you for your efforts in making Table Rock Lake one of the most outstanding lakes in the United States.

Sinchrely

Sent:

Wednesday, August 28, 2013 2:52 PM

To:

CESWL-TR Master Plan SWL

Subject:

[EXTERNAL] Table Rock Lake Management Plan

Memo: Corp of engineers

Re: Lake management proposal

We own a home on had lapsed. We have renewed it twice, being careful to follow corps instructions. We don't have it mowed weekly, but we prefer alternate #1 proposal. We object to the other proposals, especially the stipulation that requires a 50-foot buffer from the shore. We already have a terrible problem with chiggers, ticks and varmints when the grass gets too high. 50-feet of that would be a nightmare, keeping us from ever being able to walk down to the shore. We feel that a 50-ft. Buffer would negatively impact the value of our home and make it difficult to ever sell.

Thank you for your consideration.

Sent: To: Wednesday, August 28, 2013 2:42 PM CESWL-TR Master Plan SWL [EXTERNAL] Regarding SWEPCO

Subject:

To whom it may concern

I was told that writing to the Corp of Engineers would help in the halting of this obscene plan by SWEPCO to put up 150 ft. transmission lines through 50 miles of our beloved and treasured Ozark Mountains.

Their plan would have a huge environmental effect and forever change the natural beauty here in the Natural State. We live across from one of the proposed three routes still being considered that runs along Keels Creek, one of the cleanest pieces of water that flows into the Kings River. Their talk of a 150ft clearcut swath over 50 miles of untouched terrain and use of herbicides to continually control this swath would be the death of Keels Creek. The people in Carroll County are united in the fight against SWEPCO. We oppose all routes. All routes would be an economic and environmental disaster for our community.



Sent: To: Wednesday, August 28, 2013 2:29 PM

CESWL-TR Master Plan SWL

Subject:

[EXTERNAL] master plan for table rock lake

I want alternative !

Sent: Wednesday, August 28, 2013 2:29 PM

To: CESWL-TR Master Plan SWL

Subject: [EXTERNAL] Reply and Comments on Proposed Masterplan Alternatives

Attachments: 8.28.13 Master Plan Comments.pdf



Please use this form to provide your comments on the draft revised Table Rock Lake Master Plan and the draft Environmental Assessment (EA) and potential impacts of the alternatives. The Draft Master Plan and EA may be found on the web at http://www.swl.usace.army.mil/Missions/Planning/TableRockMasterPlanUpdate.aspx. Feel free to take an extra form and send it back later to USACE at the addresses below.

Comments must be submitted by August 30, 2013.

US Privacy Act 5 USC 552 (b)
Your Nam Address: US Privacy ACT 5 USC 552 (D
E-mail: _t
Please circle the number that best represents your opinion of the Preferred Alternative – Alternative 2 "Balanced Use":
1 2 3 4 5 6 7 8 9 10
Strongly
Disapprove
What are the most important factors that affect your opinion? (OR) Official And Shokeline
Management to use Common some in Regulating ADDitions to
DOERS And STIPS - CHINESS WIN DOUBLE MENTS And Lake FRONTS
Need To Have More LOW Density Designations
Other Comments Need to Have Make Zoning For Additional
WAY - SEEK Additional Development
Need to Consider Another Alterative Between
#2 And #4
Need More Development UP James River ARM
Mix Some Alterative 2 d to 4
Some where in between
US Privacy Act 5 USC 552 (b)

Comments may be submitted via mail, email, or fax with attention to: Dana Coburn, Chief, Environmental Branch, Planning and Environmental, USACE, Little Rock District, P.O. Box 867, Little Rock, AR 72203. Fax: (501) 324-5605, Email: M4TRMP@usace.army.mil , Website:

http://www.swl.usace.army.mil/Missions/Planning/TableRockMasterPlanUpdate.aspx

Sent:

Wednesday, August 28, 2013 1:56 PM

To: Subject: CESWL-TR Master Plan SWL [EXTERNAL] Dana Coburn

Attachments:

Core3.PDF

Please forward to Dana Coburn. Thanks!



You've received a fax from us!

To: Dana Coburn, Chief Environmental Branch Fax Number: 501-324-5605 Planning - Environmental, USIACE
From US Privacy Act 5 USC 552 (b) Our Fax Number: 417.334.1898
Date: 8 28 13
Number of Pages (including this page):
If you've encounter any errors receiving this full transmission, please call 417.334.1892. Thank you.
NOTES:



Please use this form to provide your comments on the draft revised Table Rock Lake Master Plan and the draft Environmental Assessment (EA) and potential impacts of the alternatives. The Draft Master Plan and EA may be found on the web at http://www.swl.usace.army.mil/Missions/Planning/TableRockMasterPlanUpdate.aspx. Feel free to take an extra form and send it back later to USACE at the addresses below. Comments must be submitted by August 30, 2013.

Please PRINT.
Your Name/Organization: Server Act 5 USC 552 (b)
Address: 500, W. MAIN ST., STE 101A
LIS US Privately Act 5 USC
E-mail EGerkenand Associates - com Phone: (417) 334. 1892
Please circle the number that best represents your opinion of the Preferred Alternative – Alternative 2 "Balanced Use":
1 2 3 4 5 6 7 8 9 10
Strongly Strongly Disapprove Approve
What are the most important factors that affect your opinion? I support 2-D only. The Corps should not creat a 50' buffer around the lake. The Corps should not take any action to prohibit use of and development of existing host docks or red line zoning. The Corps should not take any actions which is isolal negatively affect real estate values of properties around the lake
Other Comments Thank You,
US Privacy Act 5 USC 552 (b)

Comments may be submitted via mail, email, or fax with attention to: Dana Coburn, Chief, Environmental Branch, Planning and Environmental, USACE, Little Rock District, P.O. Box 867, Little Rock, AR 72203. Fax: (501) 324-5605, Email: M4TRMP@usace.army.mil, Website:

http://www.swl.usace.army.mil/Missions/Planning/TableRockMasterPlanUpdate.aspx



Please use this form to provide your comments on the draft revised Table Rock Lake Master Plan and the draft Environmental Assessment (EA) and potential impacts of the alternatives. The Draft Master Plan and EA may be found on the web at http://www.swl.usace.army.mil/Missions/Planning/TableRockMasterPlanUpdate.aspx. Feel free to take an extra form and send it back later to USACE at the addresses below.

Comments must be submitted by August 30, 2013.

Please PRINT.

Yo	ur Na	me/	Orgai	nization		US Privacy	Act 5 US	C 552 (b)	Gerk	en & A	Assoc	iates	
Ad	dress	50	0 W.	Main,			,						
				n, MO	6561	6							
E-n	nail:	US Priv	acy Act 5 US	@Gerk	enand	Associ	ates.	com Ph	one:	417.3	334.1	892	
Ple	ase ci	rcle	the n	umber t	hat be	st repre	sents y	our op	inion (of			
the	Prete	erre	Alte	rnative	– Alter	native 2	"Balar	nced Us	e":				
$\binom{1}{2}$	2		3	4	5	6	7	8	9	10)		
	ongly appro	ve				in.				Strong			
Wh	at are	the	mos	t import	ant fac	ctors tha	t affect	t vour	ninio	n? T s	ממתנו	rt 2-D only.	
The	Cor	ps	shou	ld not	crea	te a 5	0' but	ffer a	roun	d the	1ake	. The Corps should not	take
											***********	g boat docks or red lir	
												would negatively	
aff	ect i	real	est	ate va	lues	of pro	perti	es ar	ound	the 1	ake		
	er Co					US Pr							
						-							
-													
												The state of the s	
-													

Comments may be submitted via mail, email, or fax with attention to: Dana Coburn, Chief, Environmental Branch, Planning and Environmental, USACE, Little Rock District, P.O. Box 867, Little Rock, AR 72203. Fax: (501) 324-5605, Email: M4TRMP@usace.army.mil, Website:

http://www.swl.usace.army.mil/Missions/Planning/TableRockMasterPlanUpdate.aspx

Sent: Wednesday, August 28, 2013 1:46 PM

To: CESWL-TR Master Plan SWL

Subject: [EXTERNAL] Table Rock Lake Master Plan Comment Form

Attachments: TRLMP_USPNVacy Act \$ USC 552 (b) .pdf

Thank you for the opportunity to submit my comments.

(See attached file: TRLMP_LauraDarden.pdf)



Please use this form to provide your comments on the draft revised Table Rock Lake Master Plan and the draft Environmental Assessment (EA) and potential impacts of the alternatives. The Draft Master Plan and EA may be found on the web at http://www.swl.usace.army.mil/Missions/Planning/TableRockMasterPlanUpdate.aspx. Feel free to take an extra form and send it back later to USACE at the addresses below.

Comments must be submitted by August 30, 2013.

Please PRINT.

US Privacy Act 5 USC 552 (b)
E-mail:
Please circle the number that best represents your opinion of the Preferred Alternative – Alternative 2 "Balanced Use":
1 2 3 4 5 6 7 8 9 10
Strongly Strongly Disapprove Approve
What are the most important factors that affect your opinion?
Other Comments I support 2-D only.
the Corps should not create a fifty foot bliffer or vegetative management area around the lake:
the Corp should not take any action that prohibit the use and development of exciting boat dock or red-line Zoning.
The Copy Should not take any action that would high fively affect real estate values of properties ground the lake.

Comments may be submitted via mail, email, or fax with attention to: Dana Coburn, Chief, Environmental Branch, Planning and Environmental, USACE, Little Rock District, P.O. Box 867, Little Rock, AR 72203. Fax: (501) 324-5605, Email: M4TRMP@usace.army.mil, Website:

http://www.swl.usace.army.mil/Missions/Planning/TableRockMasterPlanUpdate.aspx
Written comments must be postmarked, e-mailed, faxed, or otherwise submitted by August 30, 2013.

Sent: Wednesday, August 28, 2013 1:43 PM

To: CESWL-TR Master Plan SWL

Subject: [EXTERNAL] Table Rock Lake Plan Comments

Attachments: TLR_Plan_comments.pdf

Please find my completed comment form attached.



Please use this form to provide your comments on the draft revised Table Rock Lake Master Plan and the draft Environmental Assessment (EA) and potential impacts of the alternatives. The Draft Master Plan and EA may be found on the web at http://www.swl.usace.army.mil/Missions/Planning/TableRockMasterPlanUpdate.aspx. Feel free to take an extra form and send it back later to USACE at the addresses below.

Comments must be submitted by August 30, 2013.	
Please PRINT.	
Your Naddres US Privacy Act 5 USC 552 (b) E-mail: Please circle the number that best represents your opinion of	
the Preferred Alternative – Alternative 2 "Balanced Use":	
(1) 2 3 4 5 6 7 8 9 10	
Strongly Strongly Disapprove Approve	
What are the most important factors that affect your opinion?	
The availability of real estate around the lake with	
good lake views and reasonable lake access.	

Other Comments	
F support 2-D only. The Corps should NOT create	EVA-007-04-0
a 50 toot buffer or vegetative management avea	•
ground the lake. The corps should not take any	
of existing boot dock or red-line toning the	
Should had lake and all the coming the corps	Marindrahi un
at the base cold to the work water Registrety.	*************
take. The estate values of properties ground the	
	in material states and

Comments may be submitted via mail, email, or fax with attention to: Dana Coburn, Chief, Environmental Branch, Planning and Environmental, USACE, Little Rock District, P.O. Box 867, Little Rock, AR 72203. Fax: (501) 324-5605, Email: M4TRMP@usace.army.mil, Website:

http://www.swl.usace.army.mil/Missions/Planning/TableRockMasterPlanUpdate.aspx
Written comments must be postmarked, e-mailed, faxed, or otherwise submitted by August 30, 2013.

Wednesday, August 28, 2013 1:30 PM Sent: To:

CESWL-TR Master Plan SWL

[EXTERNAL] Tablerock Lake Master Plan Subject:

Dear Dana Coburn,

I am both concerned and confused about the additional 25 foot easement. We only have an 80 foot lot in the back of US Privacy Act 5 USC 552 (b) We built our home 30 foot deep because of the city 25 foot take and the CORPS 25 foot take line. If they increase the CORPS take line to 50 feet our house will only be 5 foot wide that we will own. Does this mean we will lose our house. We retired down here because we loved the area. You can not see our house from the lake nor can we see the lake because of the dense vegetation between our house and the lake. We have not cut any trees or vegetation but have planted more we like the privacy. Please help us understand if this means we are going to loose our home.

Thank you for any help you might provide

Sent:

Wednesday, August 28, 2013 1:15 PM

To: Subject: CESWL-TR Master Plan SWL [EXTERNAL] Dana Coburn

Attachments:

Core.PDF

Please forward this to Dana Coburn. Thanks!



You've received a fax from us!

To: Dana Coburn, Mief Environmental Branch Fax Number: 501-324-5605 Planning + Environmental, USIACE
From: US Privacy Act 5 USC 552 (b) Our Fax Number: 417.334.1898
Date: 8 28 13
Number of Pages (including this page):
If you've encounter any errors receiving this full transmission, please call 417.334.1892. Thank you.
NOTES:



Please use this form to provide your comments on the draft revised Table Rock Lake Master Plan and the draft Environmental Assessment (EA) and potential impacts of the alternatives. The Draft Master Plan and EA may be found on the web at http://www.swl.usace.army.mil/Missions/Planning/TableRockMasterPlanUpdate.aspx. Feel free to take an extra form and send it back later to USACE at the addresses below.

Comments must be submitted by August 30, 2013.

Please PRIN	1.	Ī	US Priva	acy Act 5 l	USC 55	2 (b) [
Your Name	/Organ			,			Cor	Yen + Associates
Address:			2000	+ - Cto	ICIV		UCI	1133011911.3
3	Richins			SUILO	1011-	+ 1		
E-mail:	y Act 5 USC 55	\mathbb{C}	Vana	2010	01000	MA.		1112 537 00001
L-IIIaii.		co CLEY	renai	IC HZXXI	1 COTO 20	Phon	ie: _	417-527-8234
Dioneo sirel	a +h =				2012/04	200	59 6	_
Please circl	e the n	umber t	nat bes	st represer	nts you	r opini	on of	f
the Preferr	ea Aite	rnative ·	– Alteri	native 2 "E	Balance	d Use	" :	
1)2	3	4	5	6	7	8	9	10
Strongly								Standard
Disapprove	į.							Strongly
A-1,5-1								Approve
What are th	ne most	import	ant fac	tors that a	affect y	our op	inion	? I support 2-D only. The Corps
Should	not c	ice ate	a <	so' buff	er ar	and	the	IGKE THE COLOS Should not take
any act	ion t	o and	ribit	use of	and	delle	1(DI	but of existing boat don't or red-
line 70	ning.							is actions which would negetively
altent	real	OSTATO	OVI	elijes af	000	nort	100	accided the 1010
				mas or	his	par	11.1	mana the late.
Other Comr	nents							
			-					

Comments may be submitted via mail, email, or fax with attention to: Dana Coburn, Chief, Environmental Branch, Planning and Environmental, USACE, Little Rock District, P.O. Box 867, Little Rock, AR 72203. Fax: (501) 324-5605, Email: M47RMP@usace.army.mil, Website:

http://www.swl.usace.army.mil/Missions/Planning/TableRockMasterPlanUpdate.aspx

Sent:

Wednesday, August 28, 2013 1:11 PM

To:

CESWL-TR Master Plan SWL

Subject:

[EXTERNAL] Table Rock Lake Master Plan Revision

Sirs;

I recently reviewed the proposed plan by the COE to possibly change the land use rules on Table Rock Lake.

The Corps proposal (plan 2) to restrict mowing along the bank, I feel, would significantly negatively impact and restrict the ability of local entities to use and maintain their facilities along the lake shore. Additionally, there are noted human health hazards associated with the increased vegetative habitat for ticks, chiggers, and mosquitoes which carry known, potentially lethal diseases.

There are still many unanswered questions regarding the COE's approach to no mowing variances. Policies stemming from this ruling should be applied uniformly. A review of proposed master plan maps show selective areas centered around commercial businesses but little concern for the property devaluations this policy would have on private holdings.

From its establishment by the Continental Congress, the Corps of Engineers' political mission has been flood control and navigation. In keeping with this mission, the Corps has created many lakes throughout the US and encouraged & promoted recreational use of these lakes by the general public.

It is reasonable to limit lakeshore development to keep a pristine lakeshore environment. However, the historical development of Table Rock Lake and associated Branson tourism do not reflect a public interest in managing Table Rock using the same guidelines as are in place at Stockton, Pomme de Terre, or Truman Lakes. Limiting property maintenance will do little to add to the appearance or mAnagement of the shore line and create significant physical and monetary liabilities for property owners and other users of the lake.

As a public entity representing the public's interests, please consider local input in your land management decisions. I would strongly support your policy choice #1 electing to stay with the current status quo.

Respectfully;

Sent:

Wednesday, August 28, 2013 12:53 PM

To: Subject: CESWL-TR Master Plan SWL

[EXTERNAL] Swepco's Proposed Transmission Lines Across USACE properties

Chief Coburn,

Since it is impossible for Swepco to enter with it's proposed high voltage transmission lines into Carroll County from Benton County without crossing US Corps of Engineers' property and since the USACE is not subject to eminent domain as prescribed by Swepco in their plans I would like to respectfully request that you deny them access across any and all properties managed by the USACE, thereby negating all proposed routes in the Ozark area.

Thank you for your time.

Sent: Wednesday, August 28, 2013 12:54 PM

To: CESWL-TR Master Plan SWL US Privacy Act 5 USC 552 (b)

Subject: [EXTERNAL] Table Rock Lake Master Plan Revision
Attachments: Table Rock Lake Master Plan Revision Comments.pdf

Please see the attached form for our comments. We are opposed to Alternate 2.

Table Rock Lake Master Plan Revision and Environmental Assessment



Please use this form to respond to the following three questions that will be asked in this workshop. You may also use this form to provide additional comments about how you would like to see the Table Rock Lake Master Plan revised or on the issues that should be studied before a decision is made on Master Plan revisions. Feel free to take an extra form and send it back later to USACE at the addresses below.

Your Nar US Privacy Act 5 USC 552 (b) Address:
E-mail:]
How would you like to see Table Rock Lake in 20 years? Alternate 2d implemented with the expected results. Similar condition and state that it is currently
What about Table Rock Lake is most important to you? Aesthotics from Controlled limited dack permits, quality of the Locator, quality of the fishing and recreational facilities
What is one thing that could be done to improve the lake? Additional policing of "Mowake" zones. Improved notification of expected very high lake levels.
Additional comments on the Master Plan Revision or about issues that should be studied: We are opposed to Alternate 2 in particular the Vegetative Management Area requirement. Alternate 2d seems an acceptable path forward. In our specific case, after 45 years in it's current state with no signs of issues or deterioration of the environment, altering the vegetative management is not required for environmental or aesthetic seasons and in fact unnecessarily alters lake
Usage and property values. We do not use sesticides of herbicides hand owner's head unencumbered lake access. Comments may be submitted via mail, email, fax with attention to Dana Coburn, Chief, Environmental Branch, Planning and Environmental, USACE, Little Rock District, P.O. Box 867, Little Rock, AR 72203, Fax: (501) 324-5605, Email: MATRMP@usace.army.mil , Website: http://www.swl.usace.army.mil/parks/tablerock/trmasterplan.htm . Written comments must be postmarked, e-mailed, faxed, or otherwise submitted by December 14, 2012.

Sent: Wednesday, August 28, 2013 12:43 PM

To: CESWL-TR Master Plan SWL

Subject: [EXTERNAL] Table Rock Revised Master Plan Comments

Attachments: Draft_MP_comments.pdf

TO: Dana Coburn
Chief, Environmental Branch
Planning and Environmental
USACE
Little Rock District

Please find attached my comments relative to the Table Rock Lake Revised Master Plan and Environmental Assessment.



Please use this form to provide your comments on the draft revised Table Rock Lake Master Plan and the draft Environmental Assessment (EA) and potential impacts of the alternatives. The Draft Master Plan and EA may be found on the web at http://www.swl.usace.army.mil/Missions/Planning/TableRockMasterPlanUpdate.aspx. Feel free to take an extra form and send it back later to USACE at the addresses below.

Comments must be submitted by August 30, 2013.

Please PRINT.

US Privacy Act 5 USC 552 (b)
E-mail: _
Please circle the number that best represents your opinion of the Preferred Alternative Alternative 2 "Balanced Use":
1 2 3 4 5 6 7 8 3 10
Strongly Disapprove Strongly Approve
What are the most important factors that affect your opinion?
Alternative 2 does not control enough the potential for increased boat trappic and boat size that
would adversely impact recreation and safety. I prefer Alternative 3. Based on the
last chart in the Master Plan Revision summary, Alternative 3 has the most benificial impacts
with no adverse impacts of any of the alternatives
Other Comments [I preper Alternative 3]
Boat traffic has increased significantly in the past 10 years on Table Rock Lake. More recently,
the size and speed of the boats has grown. While large house boats are not a threat, the
large speed boats have avery detrimental impact on safety of the boating public.
We all know what the regult of no management is - Lake of the Dranks. Do Not
let Table Rock Lake become another Lake of the Dyanks. Keep the development
down and the large speed boats off the lake.
Keep the 50 ft vege tative Management area to maintain the pristive views of the
Shoreline from the water.

Comments may be submitted via mail, email, or fax with attention to: Dana Coburn, Chief, Environmental Branch, Planning and Environmental, USACE, Little Rock District, P.O. Box 867, Little Rock, AR 72203. Fax: (501) 324-5605, Email: M4TRMP@usace.army.mil, Website:

http://www.swl.usace.army.mil/Missions/Planning/TableRockMasterPlanUpdate.aspx

Sent: Wednesday, August 28, 2013 12:29 PM

To: CESWL-TR Master Plan SWL

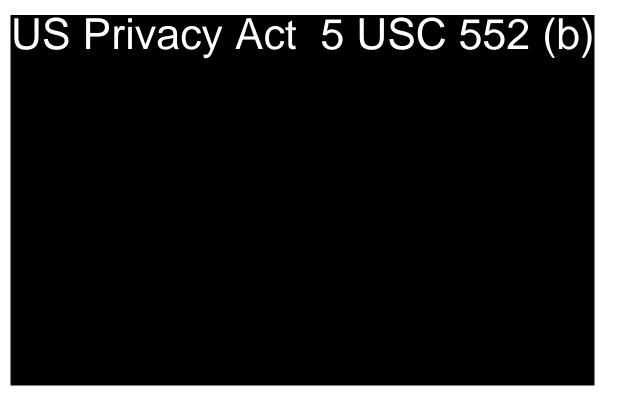
Subject: [EXTERNAL] Table Rock Lake Revised Master Plan and Environmental Assessment

Attachments: TABLE ROCK LAKE MASTER PLAN ASSESSMENT PDF

Good afternoon Dana,

I have attached the Table Rock Lake Revised Master Plan and Environmental Assessment form provided to me by our local Corps of Engineers officer on Table Rock Lake. I am a REALTOR® in the Tri-Lakes area and sell real estate to people on and around Table Rock Lake. I believe that to move forward with Alternative 2 would do a disservice to the property owners and our community. If anything I would support Alternative 2D only. Table Rock Lake is a vital part of our economy. The Corps should not create a 50' buffer or vegetative management area around the lake or take any actions that would prohibit the use and development of existing boat dock or red line zoning. The Corps should not take any action that would negatively affect real estate values of properties around the lake.

I appreciate your consideration.





Please use this form to provide your comments on the draft revised Table Rock Lake Master Plan and the draft Environmental Assessment (EA) and potential impacts of the alternatives. The Draft Master Plan and EA may be found on the web at http://www.swl.usace.army.mil/Missions/Planning/TableRockMasterPlanUpdate.aspx. Feel free to take an extra form and send it back later to USACE at the addresses below. Comments must be submitted by August 30, 2013.

Pleas	e PRINT	:										
Your Addr	Nam ess:	JS	Pr	iva	асу	Α	ct	5	US	SC 55	52 (b)	
E-ma	Je											
Pleas the P	e circie referre	the nu d Alter	mber ti native -	hat bes - Alterr	t repres	ents yo "Balan	our opir ced Use	nion of e":				_
1	2	3	4	5	6	7	8	9	10			
Stron Disap	gly prove								trongl pprov	•		
What	are the	e most	importa	ant fact	ors that	t affect	your o	ninion?	7	Support	200	only. Th
aro	und	the 1	not ake.	The	carps	sho	wid)	ter o	er l	regetative	fron thank	gement as
1000	WOIT	THE	use	una	deve	chan	nent	01	PVIC	ting how	+ Nach n	n nol F
										Caperties		,
10	C Sh	auld	they	doa	nyth	ing	that	wala	no	gativery	affect t	the local
				4004	<i>y.</i>							

Comments may be submitted via mail, email, or fax with attention to: Dana Coburn, Chief, Environmental Branch, Planning and Environmental, USACE, Little Rock District, P.O. Box 867, Little Rock, AR 72203. Fax: (501) 324-5605, Email: M4TRMP@usace.army.mil, Website:

http://www.swl.usace.army.mil/Missions/Planning/TableRockMasterPlanUpdate.aspx

Sent:

Wednesday, August 28, 2013 12:17 PM

To: Subject: CESWL-TR Master Plan SWL [EXTERNAL] Revised Master Plan

Attachments:

Revised Master Plan.pdf

Please see the attachment.

Thanks.



Please use this form to provide your comments on the draft revised Table Rock Lake Master Plan and the draft Environmental Assessment (EA) and potential impacts of the alternatives. The Draft Master Plan and EA may be found on the web at http://www.swl.usace.army.mil/Missions/Planning/TableRockMasterPlanUpdate.aspx. Feel free to take an extra form and send it back later to USACE at the addresses below.

Comments must be submitted by August 30, 2013.

Please PRINT.

Your Na US Privacy Act 5 USC 552 (b) Address
E-mail:
Please circle the number that best represents your opinion of the Preferred Alternative – Alternative 2 "Balanced Use":
2 3 4 5 6 7 8 9 10
Strongly
<u>Disapprove</u> Approve
What are the most important factors that affect your opinion?
Other Comments
" I SUPPORT 2-D ONLY. THE CORPS SHOULD NOT CREATE A 50' BUFFER OR VEGETATIVE MANAGEMENT AREA AROUND THE LAK
THE CORPS SHOULD NOT TAKE ANY ACTION THAT WOULD PROHIBIT THE USE AND DEVELOPMENT OF EXISTING BOAT DOCK OR
RED-LINING ZONING. THE CORPS SHOULD NOT TAKE ANY ACTION THAT WOULD NEGATIVELY AFFECT REAL ESTATE VALUES
OF PROPERTIES AROUND THE LAKE."

Comments may be submitted via mail, email, or fax with attention to: Dana Coburn, Chief, Environmental Branch, Planning and Environmental, USACE, Little Rock District, P.O. Box 867, Little Rock, AR 72203. Fax: (501) 324-5605, Email: MATRMP@usace.army.mil, Website:

http://www.swl.usace.army.mil/Missions/Planning/TableRockMasterPlanUpdate.aspx

Sent:

Wednesday, August 28, 2013 12:16 PM

To:

CESWL-TR Master Plan SWL

Subject:

[EXTERNAL] Table Rock Lake Master Plan Attachement

Attachments:

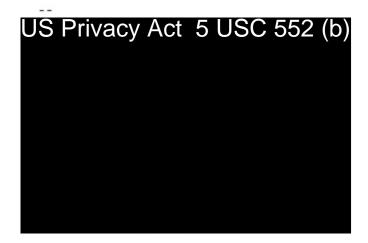
Table Rock Lake Assessment.pdf

Hi Dana,

Attached is my input on the Table Rock Lake Revised Master Plan. Even though I am a REALTOR specializing in Lake Properties, I completed this as a Lake Front owner.

I hope that the individual person's input is heard and can make a difference on the decisions made. I do not wish to see this lake be dominated by commercial usage only.

Thank You,





Please use this form to provide your comments on the draft revised Table Rock Lake Master Plan and the draft Environmental Assessment (EA) and potential impacts of the alternatives. The Draft Master Plan and EA may be found on the web at http://www.swl.usace.army.mil/Missions/Planning/TableRockMasterPlanUpdate.aspx. Feel free to take an extra form and send it back later to USACE at the addresses below.

Comments must be submitted by August 30, 2013.

E-m												
Plea the	se circle Preferre	the nu	umber th native –	at bes	t repres	sents yo "Balan	our opir	nion .".	of	X		
1 Stro	2 ngly pprove	3	4	5	6	7	8	9	Strongly	Plan"2	<i>D</i> ,	
Wha	t are th	rp.c	importa of Eng	nt fact	fect	rould	not	C	Approve on? reate a tate Vale	50 for	Buffer all la	which
Othe	er Comm	ents	20	15	M	Bes	t 0	pti				
									l la l U	/h /		
									US Privacy	Act 5 USC	552 (b)	

Email: M4TRMP@usace.army.mil , Website:

http://www.swl.usace.army.mil/Missions/Planning/TableRockMasterPlanUpdate.aspx

Sent:

Wednesday, August 28, 2013 12:09 PM

To: Subject: CESWL-TR Master Plan SWL

Attachments:

[EXTERNAL] Table Rock Lake Revised Master Plan Survey

tablerock.pdf

US Privacy Act 5 USC 552 (b)



Please use this form to provide your comments on the draft revised Table Rock Lake Master Plan and the draft Environmental Assessment (EA) and potential impacts of the alternatives. The Draft Master Plan and EA may be found on the web at http://www.swl.usace.army.mil/Missions/Planning/TableRockMasterPlanUpdate.aspx. Feel free to take an extra form and send it back later to USACE at the addresses below.

Comments must be submitted by August 30, 2013.

Please Pl	15	P	riv	121	CV	Δ	Ct	5	115		552	
Your Na Address			11 V	u	\mathbf{C}	/ \		O				- (
E-mail:												
Please circle the Preferre	e the nur	nuer t	nat pest	repre	sents yo	our opii	nion of					
1) 2	3	4	- Altern	ative 2 6	"Balan 7	ced Use	e": 9	10				
Strongly								trongly				
Disapprove								pprove				
What are th	e most i	nport	ant facto	ors tha	t affect	your o	pinion?					
Other Comm	nents	T	Sur	NOOY-		7-1) (intu				
				4.		-7_1		They				
the	Corp	2	Show	ld	nut	0	reat	e	1 50	Buff	er or	
Vegati	tive	7	nana	acu	nei		AVPA	0.70	Dund	The	10/10	
The C	0105	Sh	Dild	ho	1 4	ako	Ada	\Delta \land	Im 4	1000	mild.	
manhalat	Jac		110	/ LIA	1	n. A	out	- uu	11. 1	May M	auga .	[
promisi	INE		1190	MIV	HI W.	uero	Omi	P Of	very 1	19 DOA	v abu	
ir rea t	ine	20 r	ung		The	Cov	DS	Shrul	d ho	r tale	E any	
achin	that	W	ould	h	Sal	belin	at	Fort	real i	state	Waln	e e
WIT	ma		The			all	U.		, , ,		7000	

Comments may be submitted via mail, email, or fax with attention to: Dana Coburn, Chief, Environmental Branch, Planning and Environmental, USACE, Little Rock District, P.O. Box 867, Little Rock, AR 72203. Fax: (501) 324-5605, Email: M4TRMP@usace.army.mil, Website:

http://www.swl.usace.army.mil/Missions/Planning/TableRockMasterPlanUpdate.aspx

Sent: Wednesday, August 28, 2013 11:49 AM

To: CESWL-TR Master Plan SWL

Subject: [EXTERNAL] Land Management Proposal for Table Rock Lake

Alternative two seems to be terrible overkill in management of lake property. It seems to Corp has forgotten that the lake belongs to the people, not the corp, Table Rock has many wonderful uses; flood control; water supply; and recreation. There is nothing in this proposal that enhances the quality of the lake. Conversely it reduces the use of the water front to land owners.

Please just remember. The Corp should work FOR the people; not AGAINST the people. This alternative #2 is very much against the people.

Thank you for your consideration.

US Privacy Act 5 USC 552 (b)

I have had the opportunity to enjoy Table Rock for over 45 years. Please don't take away that enjoyment.

Sent:

Wednesday, August 28, 2013 11:27 AM

To:

CESWL-TR Master Plan SWL

Subject:

[EXTERNAL] Table Rock Lake Revised Master Plan & Environmental Assessment form

Attachments:

Table Rock Lake Revised Master Plan Assesment - MW.pdf

Dana,

My Table Rock Lake Revised Master Plan & Environmental Assessment form with comments is attached.





Please use this form to provide your comments on the draft revised Table Rock Lake Master Plan and the draft Environmental Assessment (EA) and potential impacts of the alternatives. The Draft Master Plan and EA may be found on the web at http://www.swl.usace.army.mil/Missions/Planning/TableRockMasterPlanUpdate.aspx. Feel free to take an extra form and send it back later to USACE at the addresses below.

Comments must be submitted by August 30, 2013.

Please PRINT

Your Nam Address:	SP	riva	acy	Act	t 5	US	$C 552 (b)_{-}$	
E-mail:								
Please circle th the Preferred A						of		
1 2 3	3 4	5	6	7 8	9	10		
Strongly Disapprove						Strongly Approve		
should no area are	t creating the und the use a ld not s around	te a 5	The relopm	ffer o Corps ent of	should exist	not ta	pport 2-D ONLY. The Core management Ke any action that would took or red-line Zoning. negatively affect real e	Th

Comments may be submitted via mail, email, or fax with attention to: Dana Coburn, Chief, Environmental Branch, Planning and Environmental, USACE, Little Rock District, P.O. Box 867, Little Rock, AR 72203. Fax: (501) 324-5605, Email: M4TRMP@usace.army.mil, Website:

http://www.swl.usace.army.mil/Missions/Planning/TableRockMasterPlanUpdate.aspx
Written comments must be postmarked, e-mailed, faxed, or otherwise submitted by August 30, 2013.

Sent:

Wednesday, August 28, 2013 11:03 AM

To:

CESWL-TR Master Plan SWL

Subject:

[EXTERNAL] Table Rock Lake Assessment

Attachments:

SKMBT_C25313082809560.pdf

Please find my Table Rock Lake Assessment attached.....Thanks,

US Privacy Act 5 USC 552 (b)



Please use this form to provide your comments on the draft revised Table Rock Lake Master Plan and the draft Environmental Assessment (EA) and potential impacts of the alternatives. The Draft Master Plan and EA may be found on the web at http://www.swl.usace.army.mil/Missions/Planning/TableRockMasterPlanUpdate.aspx. Feel free to take an extra form and send it back later to USACE at the addresses below.

Comments must be submitted by August 30, 2013.

Please Pour Your I Addre	S	Pi	iv	ac	У	Ac	t	5	JS	C	55	2	(k
E-mail													
Please													
the Preferr	ed Alter	native ·	– Altern	ative 2	"Balan	ced Use	e":						
1 2	3	4	5	6	7	8	9	10					
Strongly Disapprove								Strongly Approve					
What are th	ne most	import	ant fact	ors tha	t affect	your of	oinior	1?					
***************************************			1 1	1-000	1 \	ed /	1		/	Α	-, }		
			LA	OIYEL	WIV	La M	SIRE	ENATIV	k d	-00	NLY_		
Other Comn	nents	I	AGE	EF)	DITH	ALT	ERN	ATIVE	2-0	DNL	1	##U000	
													-
P10.000													
					-						Annual Village		
							-						
							- Additional		The second second second				

Comments may be submitted via mail, email, or fax with attention to: Dana Coburn, Chief, Environmental Branch, Planning and Environmental, USACE, Little Rock District, P.O. Box 867, Little Rock, AR 72203. Fax: (501) 324-5605, Email: M4TRMP@usace.army.mil, Website:

http://www.swl.usace.army.mil/Missions/Planning/TableRockMasterPlanUpdate.aspx

Sent:

Wednesday, August 28, 2013 11:00 AM

To:

CESWL-TR Master Plan SWL

Subject:

[EXTERNAL] Table Rock Lake Revised Master Plan and Environmental Assessment

Attachments:

COE Table Rock Lake survey.jpg

Here is my answer to your question about the future of the Lake. I Strongly Disapprove of Alternative 2. Form is attached.



Please use this form to provide your comments on the draft revised Table Rock Lake Master Plan and the draft Environmental Assessment (EA) and potential impacts of the alternatives. The Draft Master Plan and EA may be found on the web at http://www.swl.usace.army.mil/Missions/Planning/TableRockMasterPlanUpdate.aspx. Feel free to take an extra form and send it back later to USACE at the addresses below.

Comments must be submitted by August 30, 2013.

Please PRINT.

US Privacy Act 5 USC 552 (kg Addres))
E-mail:	
Please circle the number that best represents your opinion of the Preferred Alternative – Alternative 2 "Balanced Use":	
1 2 3 4 5 6 7 8 9 10	
Strongly Strongly Disapprove Approve	
What are the most important factors that affect your opinion?	
IT WOULD IMPACT LAND DUNERS CISE OF THE	
LAKE AND WOULD REDUCE PROPERTY VALUES.	
12 13 THE CITTZBUS LOKE, LOT THE	
GOVERNMENTS.	
Other Comments / SUPPORT 2-0 CNLT. THE CORPS SHOW	120
NOT CREATE A SO' BUFFER OR VEGETATIVE	-
MANAGEMENT AREA AROUND THE LAKE THE COR	05
SHOCKED NOT TAKE ANY ACTION THAT WOULD PROF	UBIT
THE USE AND DEVELOPMENT OF EXISTING BORT	
OR RED-LINE ZONING. THE CORPS SHOWED ASUT	
TAKE ANY ACTION THAT WOOLD NEGATIVELY HE	2
REAL ESTATE VALUES OF PROPERTIES AROYNO THE	
INKE.	

Comments may be submitted via mail, email, or fax with attention to: Dana Coburn, Chief, Environmental Branch, Planning and Environmental, USACE, Little Rock District, P.O. Box 867, Little Rock, AR 72203. Fax: (501) 324-5605, Email: M4TRMP@usace.army.mil, Website:

http://www.swl.usace.army.mil/Missions/Planning/TableRockMasterPlanUpdate.aspx

Sent: Wednesday, August 28, 2013 10:42 AM

To: CESWL-TR Master Plan SWL

Subject: [EXTERNAL] Table Rock Shoreline Management

US Privacy Act 5 USC 552 (b)

It is said that you Gov.. people can not leave us alone.

You have to come up with some thing always to impose on us some sort of additional rules invading in our FREEDOM'S etc.

In every State you destroy everything you touch.

Even thou I've been here almost 30ty years in the Table rock area, you do always try to change things

so that you can have more restrictions or ways of giving us tax payers more restrictions and higher cost's

giving less, more rules with the more cost's.

Also doing a very poor job controlling the water way level's and destroying fish spanning and recreation.

I have farm ground in 4 States and in every one, it's the same. The rivers go up and down some times as much as 12 to 15 ft.

in one season. Like the Missouri River in ND. Down to river main stream channel and than in less than 3 months, it's flood stage.

My youngest daughter work for the Army Corp. in Omaha, NB. as a chemist in the late 80ty's while going to Graduate School after her Environmental Law Degree.

SHE QUIT BECAUSE OF ALL THE ABUSE AND WASITE AND DICTATORS.

You people forget that you started with funding from the tax payer and still mostly are. And because you are under the US Army Corp. Of Engineers you are more as dictators'.

You certainly do very little to help the people that pay your salaries'.

You Torment them with your powers.