

Bull Shoals Lake Master Plan Revision Scoping Report



December 2014



Bull Shoals Lake Master Plan Revision **Scoping Report**

December 2014

Prepared for:
US Army Corps of Engineers
Little Rock District
P.O. Box 867
Little Rock, AR 72203

Prepared by:

CDM Smith 14432 SE Eastgate Way, Suite 100 Bellevue, WA 98007

Table of Contents

Section 1 Introduction	1-1
1.1 Overview	1-1
1.2 Purpose and Need for Master Plan Revision	1-1
1.3 Project Area	1-2
1.4 Purpose of this Report	1-3
Section 2 Scoping Process	2-1
2.1 Overview	2-1
2.2 Agency Scoping Workshop	2-2
2.2.1 Agency Scoping Workshop Discussion	2-2
2.3 Public Scoping	2-4
2.3.1 Notification Database	2-4
2.3.2 Public Notification Activities	2-4
2.3.2.1 Direct Mail Notification	2-5
2.3.2.2 E-mail Notification	2-5
2.3.2.3 Newspaper Advertisements	2-5
2.3.2.4 Project Website	2-7
2.3.2.5 Social Media	2-7
2.3.2.6 Other Notification Activities	2-7
2.3.2.7 Website Statistics	2-7
2.3.3 Public Scoping Workshops	2-8
2.3.3.1 Public Scoping Workshop Format	2-10
2.3.3.2 Public Scoping Workshop Materials	2-11
2.4 Comments Received	2-12
Section 3 Summary of Scoping Comments	3-1
3.1 Introduction	3-1
3.2 Summary of Comments	3-1
3.3 Comments Related to Question 1: How Would You Like to See Bull Shoals Lake in 20 Years?	3-4
3.4 Comments Related to Question 2: What About Bull Shoals Lake is Most Important to You?	3-5
3.5 Comments Related to Question 3: What about Bull Shoals Lake is Least Important to You?	3-6
3.6 Comments Related to Question 4: What Changes, if Any, Would You Like to See at the Lake?	3-6
3.7 Additional Comments	3-7
3.8 Comments Related to Resource Categories and Potential Impacts	3-9

3.9 Agency Commen	ts	3-9		
Section 4 Next Steps: MP Revision Process				
4.1 Next Steps		4-1		
4.2 Comments Relate	ed to Question 1	4-1		
4.3 Comments Relate	ed to Questions 2 and 3	4-1		
4.4 Comments Relate	ed to Question 4	4-1		
List of Figure	S			
Figure 2-1. Distribution	of Postcard Notification by Zip Code	2-6		
Figure 2-2 Attendance at the Mountain Home Workshop				
Figure 2-3 Attendance at the Theodosia Workshop				
Figure 2-4. Open House	Format at the Flippin Workshop	2-10		
Figure 2-5 Interactive N	Nap in use at the Harrison Workshop	2-11		
List of Tables				
Table 3-1. Summary of	Comments Received	3-2		
Table 3-2. Summary of Comments by Resource Category				
Appendices				
Appendix A Appendix B Appendix C Appendix D Appendix E Appendix F Appendix G Appendix H	Agencies and Organizations Notified of Scoping Agency Notification Notification Materials Scoping Workshop Materials Scoping Workshop Exhibit Boards Public Scoping Comments Agency Scoping Comments Media Coverage			

Acronyms

ADA Americans with Disabilities Act

CEQ Council on Environmental Quality

CFR Code of Federal Regulations

EA Environmental Assessment

EIS Environmental Impact Statement

EP Engineer Pamphlet

ER Engineer Regulation

MP Master Plan

NEPA National Environmental Policy Act

NRRS National Recreation Reservation Service

OMP Operational Management Plan

P.L. Public Law

SMP Shoreline Management Plan

URL uniform resource locator

USACE United States Army Corps of Engineers

Section 1

Introduction

1.1 Overview

The United States Army Corps of Engineers (USACE) Little Rock District is proposing to revise the Bull Shoals Lake Master Plan. The Master Plan (MP) guides the management of the government-owned and leased lands around the shoreline of the lake. The MP affects future management of natural resources and recreational opportunities to ensure the sustainability of Bull Shoals Lake.

The MP revision will set the stage for a later update of the Shoreline Management Plan (SMP), which is how the vision of the MP is implemented. The MP is the guidance document that describes how the resources of the lake will be managed in the future and provides the vision for how the lake should look in the future. The MP does not address the details of how and where shoreline use permits may be issued. After the MP is revised and when funding becomes available, the Operational Management Plan (OMP) and SMP for the lake would be revised to be consistent with the goals identified in the MP.

The current Bull Shoals Lake MP was developed nearly 40 years ago, and original estimates of future population and land use do not align with current demographics. For example, the current MP estimated that the lake would see approximately 11.23 million visitors annually by the year 2000; however, current visitation for recreational activities was only 2.6 million visitors annually in 2012. The MP revision will classify the government lands around the lake based on environmental and socioeconomic considerations, public input, and an evaluation of past, present, and forecasted trends.

USACE Engineer Regulation (ER) and Engineer Pamphlet (EP) 1130-2-550 with Change 7 and Change 5, respectively, dated January 30, 2013, establish guidance for developing MPs and OMPs for USACE Civil Works projects. MPs are required for fee-owned lands, in addition to civil works projects, for which USACE has administrative responsibility for management of natural and manmade resources. The primary goals of an MP are to "prescribe an overall land use management plan, resource objectives, and associated design and management concepts" (EP 1130-2-550). MPs are reviewed every 5 years, and minor changes are made through supplements. An MP that has been excessively supplemented, is out-of-date, or does not serve its intended purpose due to changes in the project should be revised.

USACE will be preparing an environmental assessment (EA) in compliance with the National Environmental Policy Act (NEPA) of 1969 (as amended), the Council on Environmental Quality (CEQ) guidelines (40 Code of Federal Regulations [CFR] Parts 1500-1508), and ER 200-2-2 Procedures for Implementing NEPA. The EA will evaluate the potential environmental effects of the MP revisions. However, an environmental impact statement (EIS) would be prepared if significant environmental effects are identified during preparation of the EA as a result of the MP revisions.

1.2 Purpose and Need for Master Plan Revision

The purpose of the project is to review and revise the Bull Shoals Lake MP. The last revision took place in 1975. Updating the MP is now required for the following reasons:

- Most of the approved plans in the previous update have been implemented.
- The existing plan format and mapping technology is outdated and not compliant with current Master Plan format and technology requirements.
- Current USACE policies/regulations, budget processes, business line performance measures, and priorities are not reflected.
- Customer uses have remained similar, but trends, facility, and service demands have shifted in the past 40 years (e.g., an increase in visitation and tourism).
- Demands on fixed resources challenge the existing master plan.
- Shoreline development resulting in environmental and management issues have continued to increase, causing sustainability concerns.
- Partners and stakeholders are engaged with the USACE and seek to increase and sustain benefits provided by the lake.
- To provide an alternative recreational and natural resource experience for visitors to the White River watershed projects.
- To ensure project lands and water are not adversely impacted, the State of Arkansas has designated Bull Shoals Lake as Extraordinary Resource Water.

1.3 Project Area

The Bull Shoals Lake is located within Southern Missouri (Taney and Ozark counties) and Northern Arkansas (Boone, Marion, and Baxter counties) on the White River and was authorized by the Flood Control Act of June 28, 1938. Bull Shoals Lake was authorized for five missions: flood risk management, generation of hydroelectric power, recreational opportunities, fish and wildlife, and storage to provide water supply (municipal and industrial water supply). Bull Shoals also provides water for "minimum flows" as directed by law (Section 132 of the Fiscal Year 2006 Energy and Water Resources Development Act, Public Law [P.L.] 109-103). The project area encompasses about 104,640 acres of land and water, with 957 miles of boundary line.

The lake provides many recreational opportunities, along with fish and wildlife habitat. With its clear, deep waters, Bull Shoals Lake is especially popular for fishing and scuba diving. There are 24 public use areas around Bull Shoals Lake. There are nine parks on the lake presently operated by USACE. Four parks (Woodard, Lowery, Spring Creek, and Dam Site parks) are temporarily closed and have been reduced to lake access only. One State Park (Bull Shoals-White River State Park) is located on Bull Shoals Lake and the White River and is operated by the Arkansas Department of Parks and Tourism. Three parks (Bull Shoals, Ozark Isle, and Pontiac) are operated by commercial concessionaires. One park (Point Return) is operated by the City of Bull Shoals, Arkansas. One park (Shadow Rock) is operated by the City of Forsyth, Missouri. Two parks (Highway K and Kissee Mills) are operated by Taney County, Missouri. One park (Lead Hill City Park) is operated by the City of Lead Hill. One park (Shoal Creek) is operated by the City of Protem. One park (Danuser City Park) is operated by the City of Bull Shoals. USACE lands around the lake also provide for other popular recreational activities, including hiking, hunting, swimming, and picnicking.

During high water events and flood periods, Bull Shoals Lake is operated in conjunction with other lakes in the White River Basin to reduce flood damage along the White and lower Mississippi Rivers. The dam also generates hydropower electricity.

1.4 Purpose of this Report

The following report summarizes the public participation process for, and the public comments resulting from, the Bull Shoals Lake MP Revision public scoping workshops and comment period. "Scoping" is the process of determining the scope, focus, and content of a NEPA document. Scoping workshops are a useful tool to obtain information from the public and governmental agencies. For a planning process such as the MP revision, the scoping process was also used as an opportunity to get input from the public and agencies about the vision for the MP update and the issues that the MP should address where possible.

Section 2

Scoping Process

2.1 Overview

In accordance with NEPA and ER 200-2-2, USACE initiated the environmental compliance and review process for the Bull Shoals Lake MP revision project. An EA will be prepared to identify potential direct, indirect, and cumulative impacts related to implementation of the MP.

As part of the initial phase of the environmental process, an agency scoping workshop was held on August 21, 2014, and five public scoping workshops were hosted on August 22, 23, 25, 26, and 27, 2014 to gather public comments on the MP revision process and issues that should be examined as part of the environmental analysis. The workshops also provided the public an opportunity to ask questions and get more information about the current MP and the revision process. The process of determining the scope, focus, and content of a NEPA document is known as "scoping." Scoping is a useful tool to obtain information from the public and governmental agencies.

In particular, the scoping process was used as an opportunity to get input from the public and agencies about the vision for the MP update and the issues that the MP should address. Workshop attendees were provided a comment card that asked for responses to specific questions in addition to providing general comments about the plan and the environmental review. The specific questions included:

- How would you like to see Bull Shoals Lake in 20 years?
- What about Bull Shoals Lake is most important to you?
- What about Bull Shoals Lake is least important to you?
- What changes, if any, would you like to see at the lake?

USACE published notice of the scoping workshops through an email blast, a direct mail postcard, press releases, display ads in several regional and local papers, and announcements on the Bull Shoals Lake Master Plan webpage and the Little Rock District Facebook page. The postcard notice and email blast were sent to landowners adjacent to USACE-owned lands around the lake, White River Border Lake fishing permits purchased in Missouri, dock permit holders, marina and resort owners, dock builders, and those with reservations to camp at Bull Shoals Lake campgrounds. Postcards were sent to those for whom only a postal address was available; all others received the email blast. Flyers were posted on bulletin boards at campgrounds and recreational facilities throughout the lake. Agency coordination letters were sent to potentially interested agencies.

The comment period was originally posted from August 11 to September 30, 2014, and it was extended an additional 8 days until October 8, 2014. The comment period was extended because the email system collecting comments from the public failed during the first few days of the comment period. The extension was announced on October 1, 2014, on the USACE webpage, Facebook, and through a press release.

2.2 Agency Scoping Workshop

Agencies were invited to participate in the scoping process and to provide input on the vision for the Bull Shoals Lake MP and on issues that should be addressed through the environmental assessment. A letter was sent to agency contacts providing notification of the upcoming agency scoping workshop and links to the project website where more information could be found. Forty-seven formal agency notification letters were sent on August 5, 2014, to 35 agencies (Appendix B).

One agency scoping workshop was held as follows:

Time: Thursday, August 21, 2014, 2:00 P.M to 4:00 P.M.

Location: Mountain Home Project Office

324 W. 7th Street

Mountain Home, Arkansas 72653

Attendees: 14, representing the following 10 agencies and jurisdictions (sign-in sheet included in Appendix E)

- Arkansas Department of Health
- Arkansas Department of Parks and Tourism
- Arkansas Game and Fish Commission
- Arkansas Geological Survey
- Arkansas National Resources Commission
- Arkansas State Parks
- Missouri Department of Conservation
- Ozark County
- Southwestern Power Administration
- Unites States Fish and Wildlife Service

The agency workshop included a short video and presentation by USACE that provided an overview of the master planning process. This was followed by a question and answer session with responses and dialog led by the USACE staff present. Attendees were then asked to participate in a workshop format designed to elicit input on the visioning questions listed in Section 2.1. Participants completed responses to the questions and then identified their top priorities on a series of Post-it® notes. The Post-it® notes were then grouped by question on large flip charts at separate stations located around the room. USACE staff reviewed the concerns and ideas on the Post-it® notes and reported back to the group with a summary of the trends and common themes.

2.2.1 Agency Scoping Workshop Discussion

The meeting and Post-it® notes of priorities collected at the agency scoping workshop represent the views of the individuals who attended the workshop rather than official agency comments. Therefore, the summary presented here is not broken down by agency. Official agency comments were received at a later

date on agency letterhead. Official agency comments and input are discussed and summarized in Section 3.8.

The agency responses to the questions identified the following top priorities (the total number of comments on each question may exceed the number of participants because individuals may have identified more than one issue):

Question 1 – How would you like to see Bull Shoals Lake in 20 years?

- Preserving the lake with pristine water quality (3)
- Increased flexibility in hydropower operations (1)
- More alternative energy production (1)
- No additional high density recreation areas (1)
- Fluid, proactive response to climate change (1)

Question 2 – What about Bull Shoals Lake is most important to you?

- Protection of water quality for water supply (4)
- Outdoor recreation and educational opportunities (4)
- Conservation of environment (4)
- Transmission and pipeline regulation (1)
- Regulate oil and gas (3)
- Prepare for water supply request (1)
- Restrict casinos (1)
- Regulate wind turbines (1)
- Preserve operational flexibility for hydropower operations (1)

Question 3: What is the least important to you?

- Fireworks on the lake (1)
- Power pool (1)

Question 4 – What changes, if any, would you like to see at the lake?

- Non-motorized boat zones (2)
- Reduce high density recreation acres (1)

A complete list of the issues as identified through the "Post-it®" note exercise is found in Appendix G. The workshop format included a discussion of some of the items written on the Post-its® and resulted in clarification of the issues identified. The bullets listed above reflect that discussion while the list in Appendix G contains the original Post-it® notations.

The agency scoping workshop notes are included in Appendix G. The topics addressed in the question and answer session of the workshop included:

- Other changes under the MP such as authorized uses or lease agreements
- Consideration of identifying future locations for water intakes as part of the MP
- Climate change and its potential impacts on the lake
- Clarification on uses and resources allowed to be classified in the MP
- Effects associated with new minimum flow operations

2.3 Public Scoping

Public scoping is an important element in the process of determining the focus and content of a NEPA document. Scoping helps to identify the range of actions, alternatives, environmental effects, and mitigation measures to be analyzed in depth and helps eliminate from detailed study those issues that are not pertinent to the final decision. Scoping is an effective way to bring together and address the concerns of the public, agencies, and other interested parties.

Notification of the scoping comment period and workshops was completed via several forms of media as described further in this section. Five public scoping workshops were held as described in Section 2.3.3.

2.3.1 Notification Database

USACE maintains a database of stakeholder groups interested in activities around Bull Shoals Lake, which includes resort and marina owners. Other databases maintained by USACE include shoreline use permit holders, boat slip owners, and dock builders. In addition, USACE developed a list of adjacent property owners based on the databases maintained by the county assessors of the surrounding counties. USACE also compiled a list of parties who had made campground reservations through the National Recreation Reservation Service (NRRS) for camping trips at Bull Shoals Lake during the 2012 through mid-2014 seasons. Finally, USACE obtained the database of White River Border Lake fishing permits sold in Missouri between 2012 and 2014. These combined databases included 3,816 email addresses and 23,755 postal addresses.

2.3.2 Public Notification Activities

Strategies to engage the public to participate in the MP visioning and environmental review processes and to encourage people to attend scoping workshops included (1) making it easy to participate, (2) providing easy-to-understand information that helps people provide informed scoping comments, (3) providing multiple ways to obtain information and provide comments, and (4) ensuring that stakeholders are aware of the planning process and understand how public input will be used.

Invitations to the scoping workshops were mailed directly to people on the project mailing list, and e-blast invitations were sent to persons and organizations where email addresses were available. Newspaper display ads were placed in five local and regional papers. Additionally, a project web page was developed to provide project information and pertinent information about the scoping workshops. The Little Rock District Facebook page was also used to distribute project information before, during, and after the scoping workshops.

Each notification medium was assigned a unique short uniform resource locator (URL) to direct recipients to the project website for more information. This allowed USACE to track how people heard about the workshops and the master planning process and evaluate the effectiveness of various notification methods for future projects.

2.3.2.1 Direct Mail Notification

On August 7, 2014, 23,755 postcards were mailed to adjacent property owners, private boat slip owners, stakeholders, persons who purchased White River Border Lake fishing permits in Missouri, and those listed on the NRRS reservation list without email addresses. The distribution of postcard recipients is illustrated in **Figure 2-1** by zip code. Of these, 2,143 were classified as invalid addresses.

The postcard notification included information on the MP revision process, the five public scoping workshops locations and dates, how to provide comments, the comment period closing date, and the project web address. The direct mail postcard is included in Appendix C. The postcard resulted in 401 visits to the project website during the comment period.

2.3.2.2 E-mail Notification

An invitation e-mail blast was sent on August 13, 2014, to approximately 3,816 email addresses. These emails were sent to adjacent property owners, private boat slip owners, boat dock builders, stakeholders, and those listed on the NRRS reservation list for whom email addresses were available. Of the total emails sent, approximately 261 were returned as undeliverable. The information in the email blast was the same as the information on the postcard notification. The email blast resulted in 491 visits to the project website during the comment period.

2.3.2.3 Newspaper Advertisements

To invite the public to the scoping workshops and notify people about the comment period, display advertisements were placed in regional and local newspapers around Bull Shoals Lake. Newspaper display ad placement was coordinated through the Arkansas Press Services, Inc., which works with all of the local and regional papers. Display ads ran for one day each. The display ads included the same information as was included on the direct mail postcards, and copies of the published ads are included in Appendix C. Newspaper display ads and the first press release resulted in 238 visits to the project website during the comment period.

Newspaper display ads ran in the following papers and dates:

- Baxter Bulletin on August 6
- Harrison Daily Times on August 6
- Mountaineer Echo on August 7
- Ozark County Times on August 6
- Taney County Times August 6

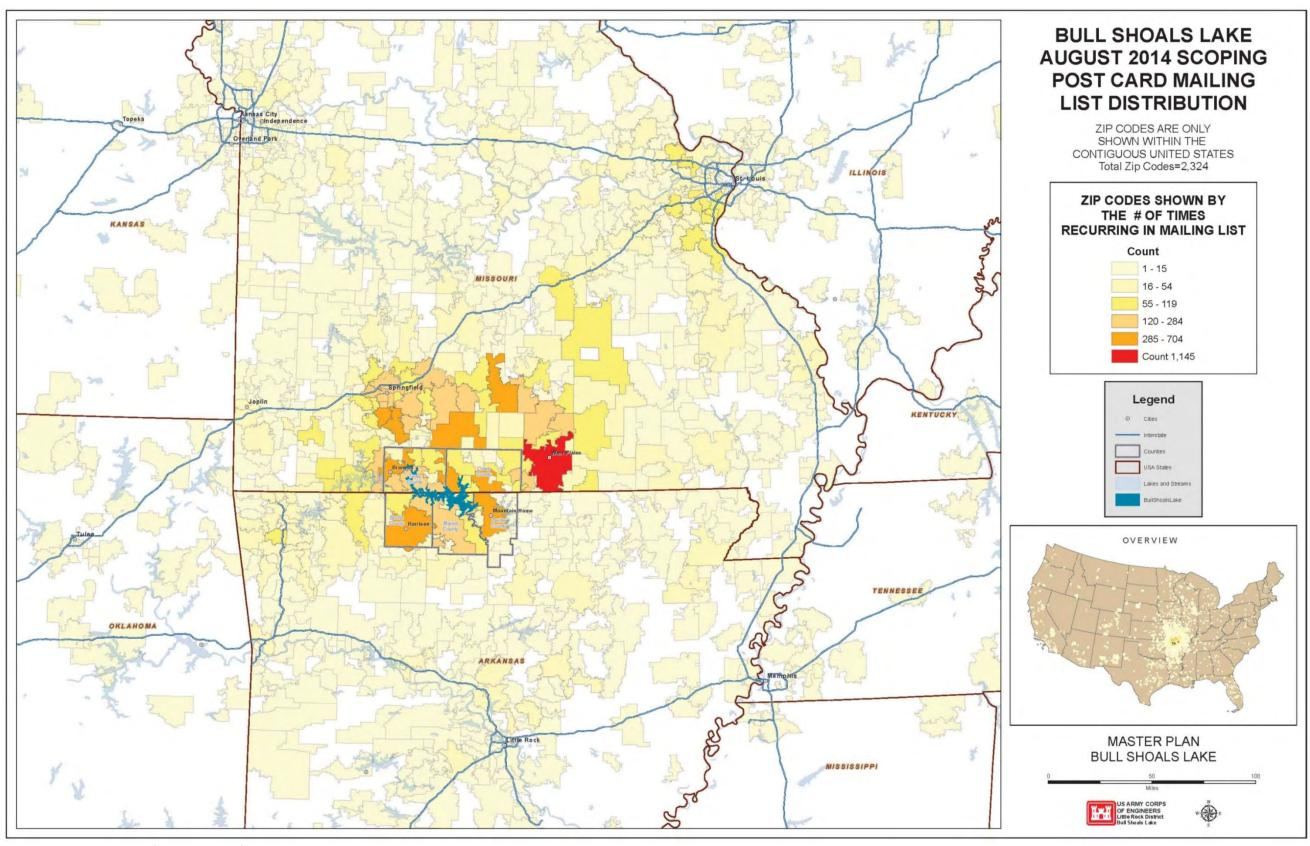


Figure 2-1. Distribution of Postcard Notification by Zip Code

Bull Shoals Lake Scoping Report

2.3.2.4 Project Website

A project website, http://www.swl.usace.army.mil/Missions/Planning/BullShoalsLakeMasterPlan
Revision.aspx, was developed for the MP revision project. The site included information about Bull Shoals Lake, the MP revision process, and the scoping process. Information on the scoping process included the dates and locations of the workshops, how to submit comments, who to contact for more information, and notification of the extension of the comment period. Between August 11 and October 8, 2014, 3,552 people visited the project website.

2.3.2.5 Social Media

The Little Rock District Facebook page was used to distribute project information. Facebook posts included information similar to that found on the project website: information about Bull Shoals Lake, the MP revision process, and the scoping process. Information on the scoping process included the dates and locations of the workshops, how to submit comments, who to contact for more information, and notification of the extension of the comment period. Two posts about the project were targeted to 20- to 60-year-olds as well as the five counties that border the lake. The first post reached 14,967 users in the target demographic, and the second post reached 14,392 users. Social media posts resulted in 982 visits to the project website during the comment period.

In addition, during the week of the workshops, the Facebook page was updated with daily status reports, photos, and information from the workshops.

2.3.2.6 Other Notification Activities

In order to maximize the coverage of the outreach effort for the scoping workshops, a media release was sent to local media outlets using the Southwestern Division, Little Rock District, Mountain Home Media distribution list on August 6, 2014. Copies of the press releases are in Appendix C, and copies of the media coverage are in Appendix H. This first press release was picked up by The Fishing Wire, Dredging Today, Ozark County Times, Taney County Times, Douglas County Herald, and KOLR 10 (Appendix H). Some of these news outlets also reported on the public meetings.

A follow-up press release was sent on September 11, 2014, reminding the public that there was still time to provide comments during the scoping period. The second press release was run by The Outdoor Wire, The Fishing Wire, Branson Tri-Lakes News, Ozark County Times, and the Democrat Gazette.

A third press release was sent out regarding extension of the comment period on October 1, 2014. This final press release was run by Ozarks First.

A You Tube page was also created for the project, which included the 8-minute video about the MP revision project, the process, and the possible land classifications. The You Tube video had 1,175 views during the scoping comment period.

Finally, it was reported that several marina owners passed out comment cards at their entrance gates during the public comment period.

2.3.2.7 Website Statistics

Each type of media notification (e.g., display ads, postcard, email, Facebook page, etc.) provided a different URL or specific web addresses to the project website. This was done in order to gather information on how people found out about and accessed the project website. The following is a list of the number of people

who accessed the website organized by the media notification web address used. In total, the specific project web addresses were used 3,552 times.

First news release and newspaper display ads: 238

Email blast: 491

Postcard notification: 401

Social media (Facebook): 982

Agency letter: 4

Comment cards and poster boards used in the workshops: 94

Second news release and project update: 58

USACE Little Rock District homepage/search engines (Google, Bing): 1,284

2.3.3 Public Scoping Workshops

USACE hosted five public workshops to gather input from the public about the MP Revision and the scope of the environmental analyses to be conducted. Workshops were scheduled in compliance with NEPA guidelines, and locations were selected to reflect equitable geographic coverage. The locations were all within the project area in all five counties adjacent to the lake and were Americans with Disabilities Act (ADA) compliant. The scoping workshops were held in the middle of the public comment period. To provide the greatest opportunity for community participation, workshops were held in both Missouri and Arkansas on different days of the week, with four workshops in the evenings on weekdays and one workshop on a Saturday morning/afternoon.

A total of 776 people signed in at the five public workshops (**Figure 2-2** and **Figure 2-3**). Approximately 88 comment cards were returned at the public workshops, and 3 people spoke to the court reporters that were available to take oral comments. An additional 285 comment submittals were received via letters, email, and mailed comment cards by the close of the public comment period.

Workshop 1: Mountain Home

Friday, August 22, 2014 5:00 to 8:00 p.m. Arkansas State University 1600 S. College St.

Mountain Home, Arkansas *Attendees:* 155 signed in

Comments: 11 comment cards or letters were submitted at the workshop

Workshop 2: Harrison

Saturday, August 23, 2014 10:00 a.m. to 2:00 p.m. North Arkansas Community College 303 N. Main Harrison, Arkansas

Attendees: 76 signed in

Comments: 3 comment cards or letters were submitted at the workshop

Workshop 3: Theodosia

Monday, August 25, 2014 5:00 to 8:00 p.m. Lutie School 5802 U.S. HWY 160

Theodosia, Missouri

Attendees: 267 signed in

Comments: 36 comment cards or letters were submitted at the workshop

Workshop 4: Forsyth

Tuesday, August 26, 2014 5:00 to 8:00 p.m. Forsyth Public School 178 Panther Rd. Forsyth, Missouri

Attendees: 134 signed in

Comments: 17 comment cards or letters were submitted at the workshop

Workshop 5: Flippin

Wednesday, August 27, 2014 5:00 to 8:00 p.m. Flippin Middle School 308 North 1st St. Flippin, Arkansas

Attendees: 144 signed in

Comments: 21 comment cards or letters were submitted at the workshop



Figure 2-2 Attendance at the Mountain Home Workshop



Figure 2-3 Attendance at the Theodosia Workshop

2.3.3.1 Public Scoping Workshop Format

The purpose of the public scoping workshops was to conduct NEPA scoping and to initiate public involvement in the revision of the Bull Shoals Lake MP. The public scoping workshops were an open house format (**Figure 2-4**). A short video on Bull Shoals Lake, the MP revision process, and possible land classification categories ran continuously during the workshop. During the workshops, participants had the opportunity to view project display boards, which highlighted the MP revision process, and ask questions or raise concerns directly to project team members stationed around the room. A computer was set up during the workshops with a link to an interactive map of the lake and the current land classifications to facilitate responses to questions about the lake and MP revision (**Figure 2-5**).

Written comments were collected at each workshop in the form of the comment cards and also were accepted by mail, fax, and e-mail after the workshops until the close of the comment period on October 8, 2014.



Figure 2-4. Open House Format at the Flippin Workshop

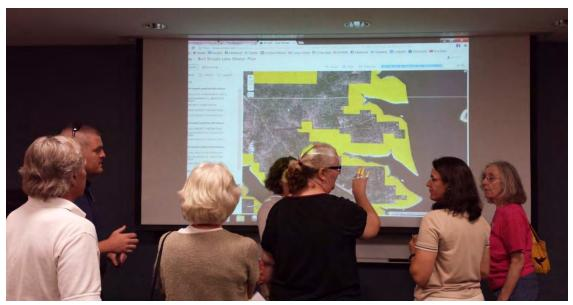


Figure 2-5 Interactive Map in use at the Harrison Workshop

2.3.3.2 Public Scoping Workshop Materials

Each scoping workshop attendee was offered a one-page fact sheet (Appendix D) and the comment card (Appendix D). The fact sheet provided a brief overview of the purpose and need for the MP revision, information about Bull Shoals Lake, the proposed schedule for the environmental review and MP revision process, and the different land classification categories to be used in the revised MP. The comment card included information on how to comment and allowed attendees to either submit written comments at the scoping workshop or to mail them in after the scoping workshop. The comment card was designed as a self-mailer so that individuals could easily mail comments to USACE if they needed more time to develop their comments after attending the public scoping workshops.

Several display boards were developed and used during the public workshops. The boards provided information on the MP revision process and provided a backdrop for one-on-one question and answers with USACE staff. The boards included:

- How to Comment
- Bull Shoals Lake Master Plan Environmental Assessment, which included the four workshop questions
- Why Revise the Master Plan?
- Issues Potentially Evaluated in the Environmental Assessment
- Master Plan (showing the relationship between the MP and other planning documents)
- Bull Shoals Lake Master Plan Revision Timeline

The exhibit boards are included in Appendix E.

2.4 Comments Received

The public scoping comment period was from August 11, 2014 to October 8, 2014, which provided a 59-day comment period. The end date of the comment period was changed from September 30 to October 8 to allow people who may have commented during the first few days to resubmit their comments because of a problem with the email system that occurred during the first few days. All interested people were provided opportunities to submit written comments at the five scoping workshops as well as via email, fax, or mail. The comment cards distributed at the public scoping workshops were designed to facilitate return of written comments either at the public workshop or via mail later during the public comment period. Email comments could be sent to a project specific email address, which was included on the project website as well as on all of the notice materials distributed. Many workshop participants took multiple comment cards to distribute to friends and family who were not able to attend a workshop in person.

In total, approximately 376 comment submittals (letters, emails, comment cards, or oral comments) from members of the public and 7 comment submittals from agencies were received by the end of the comment period. Copies of all of the public comments submitted during the comment period are included in Appendix F. Copies of agency submittals are included in Appendix G.

Section 3

Summary of Scoping Comments

3.1 Introduction

USACE accepted comments on the Bull Shoals Lake MP Revision throughout the entire scoping period from August 11 through October 8, 2014. Agencies, community groups, members of the public, elected officials, and other interested parties submitted 383 letters, e-mails, comment cards, and faxes during this period. The summary table (**Table 3-1**) provides a tally of the topics discussed in the comments.

It should be noted that the combined numbers of comments listed in the following subsections and the summary table will be greater than the total number of comment submissions because most people discussed multiple topics in their submission. Topics covered in the comments included general comments about the plan and the environmental review as well as answers to the following questions:

- How would you like to see Bull Shoals Lake in 20 years?
- What about Bull Shoals Lake is most important to you?
- What is least important to you?
- What changes, if any, would you like to see at the lake?

This section contains a summary of comments received during the scoping period. The actual comments may be found in Appendices F and G.

3.2 Summary of Comments

All comments were reviewed and categorized. The full text of each comment is included in Appendices F (public comments) and G (agency comments).

Table 3-1 provides a summary of the comments received during the scoping comment period. While this table does not include every comment received, it provides a general summary of the topics most frequently submitted during the comment period. A more detailed overview of comments follows in Sections 3.3 through 3.9. A number of comments were not related to the plan or the environmental review, and these are included in the summary of additional comments in Section 3.7. The full text of all written comments submitted by members of the public or stakeholder organizations is provided in Appendix F. Agency comments are included in Appendix G as well as a transcription of the results of the Post-it® note exercise.

Table 3-1. Summary of Comments Received

Table 3-3	1. Summary of Comments Received	
How would you like to see Bull Shoals Lake in 20 years?	A Lake With No Changes (Same as Today/Preserved) (44) Clean Water/Water Quality (13) Natural Shoreline/Environment (11) Limited Growth/Controlled Development (9) Not Like Lake of the Ozarks (6) Additional Public Boat Launches (6) More Restaurants/Services on Lake (5) No Additional Restrictions (4) More Boats (4) No New Commercial Development (3) Limited Boat Size/Speed/Noise (3) No Additional Private Boat Docks (3) More Access Routes to Lake (3) Economic Growth and Development (3) Recreational Uses (3) No Large Developments (2)	 Prohibit Development on Proposed Commercial Zoned Areas (2) Removal of Barriers Restricting Lake Access (2) Improved Campgrounds (1) Limited Expansion of Recreational Areas/Facilities (1) Re-opening of Closed Campgrounds (2) Continued Dock and Waterfront Management/Control (1) Individual Ownership Development (1) No Invasive Species (1) Non-Gravel Boat Ramps (1) Limits on Fishing Tournaments (1) Controls for Invasive Species (1) Water Usage Plans (1) Used for Low-Density Recreation (1) Limited Government Control (1)
What about Bull Shoals Lake is most important to you?	 Clean Water/Water Quality (31) Preserving Wilderness (16) Quiet/Peacefulness (16) The Lake Itself (9) Natural Shoreline/Environment (9) Limited/No Development (9) Fishing (9) Limited/No New Docks (7) Recreation (7) Family Friendly (6) Access to the Lake (5) Lake Views (5) Limited Number of Boats (5) Little Traffic (4) 	 Dock and Access Rights (4) Fish/Wildlife Habitat (4) Recreational Opportunities (2) Flood Control (2) Drinking Water (2) New Access Restrictions (2) Controlled Access (1) Fish Stocking (1) Minimum Flow (1) Power Generation (1) Property/Development Rights (1) Removal of Dead Trees (1) Boating (1)
What is least important to you?	 Further Development (10) Commercial Development (7) Minimum Flow (2) New Public Access Points (2) Hunting (2) Power Generation (1) Housing (1) Limitations on Improvements to Dock and Access (1) 	 Maintenance of Public Access Areas (1) Debris in the Lake (1) Shoreline Development (1) Power Boats (1) Additional Restrictions (1) The Water Tower (1)

What changes, if any, would you like to see at the lake?

- Improved Lake Level Management (13)
- Improve/Increase Launch Areas (10)
- No Major Changes (10)
- Economic Growth/More Job Opportunities (8)
- Better Maintenance/Improved Lake Access (7)
- More Low Density Zoning (7)
- Improved Dock Management (6)
- Ease Private Dock and Access Restrictions (6)
- Music Creek Park
 Unchanged/Environmentally Sensitive (5)
- Better Maintenance/Improvements at Campgrounds (5)
- Limit Development (5)
- More Private Boat Docks (5)
- All Septic Tanks be Brought to Code (5)
- Wildlife and Habitat Protection/Management (4)
- No Additional Access/Zone Changes to Narrow Areas (4)
- Decrease in High Density Recreation Zoning
 (4)
- Increase Environmentally Sensitive Designated Areas (4)
- Removal of Dead Trees (4)
- Additional/Reopen Campsites (3)
- Minimize/Eliminate Invasive Species (3)
- Improve Water Quality/Ensure Clean Water (3)
- Restriction of Additional Docks (3)
- Opportunities/Development (3)
- Increase No-Wake Zones (3)
- Full Hookups at Recreation Areas (3)
- More Marinas (3)
- Longer Operating Hours of USACE Recreation Areas (2)
- Better Enforcement of Private and Commercial Rules/Regulations (2)
- Improved Protection of Fish Spawning (2)
- More/Improved Hiking Trails (2)
- Designated Swimming Areas (2)
- Drinking Water Supply Storage (2)
- Maintain Low Density Recreation (2)
- No Water Supply Intakes (2)

- Additional Ferry/Bridge (2)
- More Docks (2)
- More Public Docks (2)
- Store/Restaurant at Campgrounds (1)
- Protect USACE-Controlled Lands (1)
- Less Property Restrictions (1)
- Decrease Fishing Tournaments (1)
- Increase No-Wake Zone Signage/Buoys (1)
- Better Protection of Fish Spawning (1)
- More Variety Fish Stocking (1)
- Additional Amenities/Facilities at Recreational Areas/Boat Launch (1)
- Informational Website (1)
- Clearer Lake Maps (1)
- Electronic Water Level Updates (1)
- Horse Trails Along Lake (1)
- Improved Roadway Access (1)
- More Boat Storage on Lake (1)
- Maintain Existing Park Access (1)
- More Coordination Between USACE and Public (1)
- Refined Buffer Zones (1)
- Agricultural Leasing of Lands (1)
- More Patrol/Safety (1)
- No Manmade Ponds or Feed Plots for Deer
 (1)
- No Resort Assistance (1)
- No Additional Public Boat Launches (1)
- No Additional Commercial Docks (1)
- More Wilderness Campgrounds/Hiking Trails

 (1)
- Increase Foot Trail Length Limit (1)
- No Additional Boat Slips (1)
- Approved Septic Systems for New Development (1)
- Water Trails for Canoe/Kayaks (1)
- Music Creek Low-Density Recreation (1)
- Restaurant Access from Water (1)
- More AAV Permits (1)
- Prohibit Additional Slips (1)
- Improvements to Existing Resorts (1)
- ATV Trail to Docks (1)
- No New USACE Recreation Areas (1)

Additional Comments

- Fish and Wildlife and Habitat Protection/Management (2)
- Pollution Control (2)
- Undeveloped Land Designated as Environmentally Sensitive (2)
- Show Available Dock Permits (2)
- Improved Management of Dock Agreements
 No Additional Restrictions (1)
- Classify Big Creek Arm as Environmentally Sensitive (1)
- Keep Campgrounds (1)
- Clean Water (1)
- Pollution from Boats (1)

- Objective Approval of Dock Permits (1)
- Include Other Lakes (1)
- Trout Mortality (1)
- Clearer Dock Permit Requirements (1)
- Specific Updates to the Current MP (1)
- Protect Tumbling Creek Cavesnail Habitat (2) Improve Evaluation of Park Effectiveness (1)
 - Additional Lodging (1)

 - Additional Parking to Access Docks (1)
 - Addition of Other Fish Species (1)
 - Better Notification of Changes (1)
 - Leasing Campsites at Beaver Creek Marina (1)

3.3 Comments Related to Question 1: How Would You Like to See Bull Shoals Lake in 20 Years?

The most frequent response to Question 1 was that people want to see no changes to Bull Shoals Lake over the next 20 years (**Table 3-1**). Many indicated a desire for the lake to be the same as it is today, emphasizing their desire for a natural shoreline with limited growth and development and the wilderness quality that the lake currently presents to visitors. A total of 44 respondents indicated a desire for no changes to Bull Shoals Lake. In addition, 11 respondents indicated a desire to preserve the lake's shoreline, and 9 respondents indicated a desire for limited growth and controlled development.

In addition to no change, 13 respondents indicated they would like to see the water quality of Bull Shoals Lake at least as good as it is today. Water quality-based comments also included interest in enforcement of regulations regarding sewage and septic systems.

Six respondents indicated they do not want to see Bull Shoals Lake become more similar to Lake of the Ozarks in 20 years. Most indicated that this correlates to a desire for clean water, limited development, preservation of wildlife and habitat, and a family-friendly atmosphere.

There were six respondents who indicated they would like to see additional public boat launches around the lake in the future. In most cases, these comments were based on the perceived lack of available public boat launches. Additionally, some respondents indicated a desire to see more restaurants, services, and boats on the lake.

Comments related to no changes to the lake in the future included requests for no additional restrictions as part of the MP update and associated plans, specifically with regards to property and dock improvements, including access to docks, no new commercial development, no large developments around the lake, limited expansion of recreational areas and facilities, no additional private boat docks, and limits on the size and speed of boats allowed on the lake. Some respondents also had no desire to see development on existing commercial zoned areas and for the lake to be used primarily for low-density recreation.

There were a few comments related to future development and recreational activities on the lake, which included requests for development and economic growth in the towns around the lake, which are made up predominately of retirees, to attract and maintain a younger population. Other related comments included a preference for an increase in the number of restaurants and other services on the lake, increase in recreational uses on the lake, removal of barriers restricting lake access, more access routes to the lake, and improvements to or reopening of campgrounds.

Other issues only raised once included continued dock and waterfront management, a desire for individual ownership development only, a desire for no invasive species and better controls on invasive species, a desire for non-gravel boat ramps, limits on fishing tournaments, and development of water usage plans if such plans are not already in place.

3.4 Comments Related to Question 2: What About Bull Shoals Lake is Most Important to You?

The top response to what is most important about the lake was clean water and maintaining the current water quality of the lake (**Table 3-1**). Many responses commented on how clean the water was at the lake, which makes it enjoyable for swimming and other recreational activities. These responses indicated that maintaining the current water quality of the lake was of most importance. Responses regarding water quality included comments about the need for enforcement of strict sewage and septic system regulations as well as monitoring run-off water and controlling the quality of water entering the lake from surrounding communities. While issues, such as controlling the water entering the lake and regulations regarding septic systems, may not be directly addressed by the MP, these responses indicate the importance of this topic to lake constituents.

Preserving the wilderness quality and the quiet and peacefulness of the lake were the second most important characteristics of the lake to respondents, with 16 responses each. Many respondents indicated that limited or no new development of the lake should occur in the future in order to preserve the wilderness and tranquility of the lake. This is also related to the third most important feature (nine responses each), which identified the lake itself, the natural shoreline and/or the natural environment, and the limited development, as the most important. A few responses specifically identified fish and wildlife habitat as an important aspect of the lake.

Aspects related to recreation also had a number of responses that specifically identified fishing, recreation, or the family-friendly atmosphere of the lake as the most important. The importance and preservation of the family-friendly atmosphere of the lake was a recurring comment. Other related comments included the importance of access to the lake and views of the lake. Many of the respondents specifically indicated that maintenance of existing access and creation of additional access to the lake and docks was important because some access routes are overgrown with vegetation or are too steep or narrow for seniors or children to use.

A number of responses indicated that the limited number of docks on the lake is an important part of the lake experience and that no new docks should be allowed. Some of these responses were related to the importance of the tranquility/quietness and limited development of the lake. Comments related to the limited number of docks on the lake included limiting the number of boats on the lake as an important aspect. Others identified the limited amount of traffic as another important aspect of the lake.

A few responses identified the ability to build docks and lake access as being an important aspect about the lake. Responses specifically mentioned a desire to maintain and/or create access to the lake from private property beyond the established limits on access length and the desire to extend or build new private docks.

Other issues only raised once or twice as an important aspect of the lake included recreational opportunities, flood control, drinking water, restrictions or stricter control on new access, fish stocking, maintenance of minimum flows, generation of power from the lake, property rights, the removal of dead trees, and boating.

3.5 Comments Related to Question 3: What about Bull Shoals Lake is Least Important to You?

The most frequent responses to what is least important about the lake were further development followed by commercial development (**Table 3-1**). Most of these responses were from people who desired no changes to Bull Shoals Lake over the next 20 years. Other responses identified as least important also included maintaining minimum flows, new public access points, hunting, power generation, shoreline development, additional restrictions/limitations, debris in the lake, power boats, and the water tower. Compared to the other questions, this question received fewer responses.

3.6 Comments Related to Question 4: What Changes, if Any, Would You Like to See at the Lake?

Responses to this question covered the widest variety of topics, with many respondents expressing opposite views from other respondents. The most common response to Question 4 was related to improved lake level management (13 responses). Some respondents identified that fluctuations in lake levels have damaging effects on trees and vegetation along the shoreline and impede recreational activities. Additionally, many were concerned that extremely low lake levels affect the use of docks and boat ramps. Several respondents indicated a desire for a consistent water level in the future. Respondents had different opinions regarding the optimal minimum water elevation, with some requesting an elevation set at 659 feet and others requesting the elevation be kept at 655 feet.

Two topics were the second most frequent with 10 responses each. One of these topics was related to improving existing boat launch areas and/or increasing the number of boat launches. Some respondents commented that paving gravel boat ramps would be a desirable change. Some of the comments on improving boat launches were also related to lake levels, which may impede the use of boat ramps. The second topic was the request for no major changes to the lake or zoning. Many with this request also indicated a desire for the lake to be the same as it is today in response to the first question.

Many respondents expressed that economic growth that would create job opportunities or additional limited development is needed in order for the area to thrive (eight responses).

Many respondents specifically requested better maintenance of existing lake access trails and roads and/or improved access to the lake and docks because some access routes are overgrown with vegetation or too steep or narrow for seniors or children to use (seven responses).

Many respondents requested that more of the area around the lake be changed to a Low Density land classification in the MP revision (seven responses). Other comments related to limiting development or

land classification changes included limiting future development, leaving Music Creek Park unchanged and designated as Environmentally Sensitive, no additional access or zone changes along narrow areas of land, decreasing the amount of land proposed for High Density Recreation, and increasing the area designated as Environmentally Sensitive.

Several comments were received related to docks and dock management, which included requests for improved management of docks calling for equal enforcement of USACE guidelines, easing of private dock and access restrictions, increasing the allowable number of private docks, and restricting additional docks.

Other top responses identifying changes they would like to see at the lake included better maintenance of or improvements to campgrounds, requests that all septic tanks be brought to code, additional wildlife and habitat protection and/or stricter management, permission to remove dead trees on private property and/or removal of dead trees on public land, development of more campsites and/or the reopening of closed campsites, control or elimination of invasive species, improvements to water quality; creation of opportunities for development, an increase in areas on the lake designated as no-wake zones, full hookups at recreation areas, and the creation of more marinas.

Many comments were in opposition to each other. For example, many respondents expressed a desire to limit development and keep the lake unchanged while others would like to see more opportunities for economic activity and development. However, the overarching tenor of the comments was that the existing conditions should be maintained.

3.7 Additional Comments

Most respondents used this space on the comment form to convey additional suggestions for improvements to Bull Shoals Lake. Comments contained in letters or emails that did not directly relate to Questions 1, 2, 3, or 4 are also summarized in this section. Many commenters answered Question 4 with their primary idea for improving the lake and then added additional suggestions in the additional comment space at the end of the comment card. There were also a wide variety of additional comments with no more than two responses regarding the same topic.

Some of the topics that had two responses included protection of fish and wildlife habitat or improved management, improvements to pollution control, designation of undeveloped land as Environmentally Sensitive, protection of Tumbling Creek cavesnail habitat, and improved management of dock permits/agreements.

There were also a number of comments regarding specific areas around the lake. The number of times a comment was raised by a different respondent is noted in parenthesis.

- Change designation of Music Creek Park to Environmentally Sensitive (5)
- Change designation of Music Creek Park to Wildlife Management Area or Low Density Recreation (3)
- Change designation of Big Music/Little Music/Dry Music Creek Park to Environmentally Sensitive (1)
- Classify riparian corridor lands along the Big Creek Arm of Bull Shoals as Environmentally Sensitive to protect (1)

- USACE lands on the west side of Big Creek from approximately the mouth of Hampton Hollow downstream to a point about 1,200 feet downstream of the Highway U bridge over Big Creek should be designated as critical habitat for the Tumbling Creek Cavesnail. (1)
- Install 50 amp service option at all campsites and another air conditioned, four-stall family bathroom on the lower road at Beaver Creek Marina. (1)
- Expand and improve boat launch area at Buck Creek Park. (1)
- Buck Creek dock agreement appears to be more stringent than Lakewoods Resort's dock agreement.
 (1)
- Property owners located on MC 163 just before Jones Point S29 T21N R16W, Marion County request
 a change in zoning to retain dock approved cove and right to a path. (1)
- Keep 10 acres of land located at latitude 36°29'30.24" N longitude 92°35'+9.38" W as Low Density and then zoned for private boat docks when SMP is revised. (4)
- The undeveloped commercial (red) locations that are marked on lake map should be re-zoned to prohibit development. (1)
- Add parking, public docks, port-a-potties, and picnic tables with shade at boat launch areas and at primitive lake access points, specifically the boat launch at Jimmy Creek, off MC 8050 and the launch area at Yokum Bend. (1)
- Improve roads to lake access points in Marion County. (1)
- Change the designation for the peninsula that juts out into the water opposite Bull Shoals boat dock from high-density use to natural undeveloped land. (1)
- Re-open the old CCC road that must be used to access USACE land at the end of the peninsula that juts out into the water opposite Bull Shoals boat dock to the public. (1)
- Revise land use designation of 138 acres of USACE land fronting properties located at 1448 Sanders
 Rd., Kissee Mills, MO 65680 and 351 Collier Rd., Kissee Mills, MO 65680 from Limited Use to
 Environmentally Sensitive. (1)
- No additional access or no zone changes between markers 33 and 35 and between 37 and 38. (1)
- No additional access or no zone changes between markers 33 to 39 and above to Powersite Dam with specific focus between markers 33 and 35 and between 37 and 38. (3)
- Build a bridge between the Town of Bull Shoals and Ozark Isle. (1)
- The land area bordering Big Creek in the vicinity of Bear Creek Hollow has significant environmental concerns, which should be studied thoroughly. (1)
- More restrictive zoning on the Big Creek arm near the Big Creek Resort. (1)
- Enlarge docks at the cove and increase parking near Lost Mine Residential Airpark. (1)

- Open zone 283 for dock access. (1)
- Maintain a stable lake level above mile marker 34 during the fish spawning season. (1)
- Improve the boat ramp and add a courtesy dock in the Woodard area at the end of Moore Bend Road, Cedar Creek, Missouri. (2)
- Redevelop the boat ramp and/or add a boat dock at Jimmie's Creek. (1)
- No changes to the upper Missouri arm above marker 33. (1)

3.8 Comments Related to Resource Categories and Potential Impacts

Comments were divided into resource categories to allow an overview of potential impacts that should be evaluated during the NEPA evaluation of the proposed Master Plan revision. These categories and the number of comments received for each topic are listed in Table 3-2, below. It is important to note that many comments were related to multiple resource categories while other comments were not specifically related to changes in the Master Plan. Therefore, the total number of comments in the table does not reflect the total number of comments received.

Table 3-2. Summary of Comments by Resource Category

Table 3-2. Summary of Comments by Resource Category				
es	■ Land Use (115)	Noise (19)		
Categories	Project Operations (82)	Traffic and Transportation (9)		
	 Biological Resources (61) 	 Fiscal and Economic (11) 		
ြိ	Water Quality (60)	Aesthetics (5)		
Resource	Recreation (56)	Energy Resources (2)		
108	 Parklands and Community Facilities (48) 	Safety and Security (1)		
Re	Hydrology (21)			

3.9 Agency Comments

Seven agencies submitted comments during the scoping period. These submissions are in addition to the comments received during the priorities exercise as noted on the Post-it® notes at the workshop and are the official agency comments. The priorities exercise as noted on the Post-it® notes and the official agency letters and emails are included in Appendix G. Agencies that commented during the comment period included:

- U.S. Department of Energy, Southwestern Power Administration
- U.S. Environmental Protection Agency, Region 7
- U.S. Fish and Wildlife Service (2 different letters)
- Arkansas Department of Parks and Tourism
- Arkansas Game and Fish Commission
- Arkansas Natural Heritage Commission
- Arkansas Natural Resource Commission

In addition, the Arkansas Department of Finance and Administration, which acts as the state clearinghouse for the Arkansas Project Notification and Review System, distributed the notice to state agencies. As part of that process, the Arkansas Natural Resource Commission indicated that it supported the project but did not have any comments, and the Arkansas State Highway and Transportation Department indicated that it did not have any comments.

Most of the topics raised by the agencies that provided comments were also covered in the comments discussed in the previous sections. Additionally, agency comments are included in the totals in **Table 3-1**. Agency comments not covered in previous sections, as well as comments regarding specific areas of the lake, are summarized in this section. The full text of the agency comments is available in Appendix G. Comments not covered in earlier sections or regarding specific areas of the lake include:

- Comply with Clean Water Act Section 404(b)(1)
- Protection of threatened and endangered species and habitat through best management practices
- Assessment of the potential for adverse effects to Tumbling Creek cavesnail and its designated critical habitat
- Tourism and recreational opportunities as priorities
- Improvement of outdoor recreational facilities
- Updates to the MP should not negatively affect hydroelectric power operations at the lake
- Concerns regarding limits to fishing opportunities
- Creation of shallow water fish habitat areas near shore

There were also a number of comments not related to the MP revision regarding general lake operations, which are summarized below.

- Consideration of major rehabilitation of hydroelectric units
- Continued notification to developers and landowners regarding water level fluctuations
- Protection of species and habitats of state conservation concern
- Identification of potential partnership opportunities with the Arkansas Natural Heritage Commission

Section 4

Next Steps: MP Revision Process

The purpose of scoping is to provide an opportunity for agencies and the public to comment on the purpose and need, the range of alternatives proposed for analysis, and to help the project proponent identify issues that should be evaluated in the NEPA document. USACE also used the public scoping process as an opportunity to gain feedback from the public regarding the scope of the MP revision.

4.1 Next Steps

The four questions were designed to help USACE elicit input not only on elements of the NEPA process but also on topics of interest to the public and agencies that may be revised or updated in the new MP. USACE will continue to work closely with agencies and stakeholder groups to address issues identified through scoping as the draft MP is developed and evaluated. An EA will be prepared to evaluate potential impacts from changes in the MP. However, an EIS would be prepared if significant environmental effects are identified during preparation of the EA as a result of the MP revisions. Both the draft MP and the EA will be made available for review and comment. It is anticipated that this public review would occur in the summer of 2015.

Individual responses to comments provided during scoping are not developed; rather, the draft MP revision that will be provided for review and comment will address comments received in a global manner. Where consistent with the purpose of an MP and where possible under the planning mechanisms available for an MP, USACE will incorporate the feedback and suggestions provided through the scoping comments.

4.2 Comments Related to Question 1

Question 1 "How would you like to see Bull Shoals Lake in 20 years?" provides direction to USACE on the MP vision and on issues of concern to lake users and stakeholders that should be evaluated through the NEPA process. Issues related to water quality, development, and protection of the natural shoreline ranked highly among the concerns raised in response to this question. These resource categories will be addressed in the draft MP revision, and potential impacts to these resource categories will be evaluated in the NEPA document.

4.3 Comments Related to Questions 2 and 3

Question 2 "What about Bull Shoals Lake is most important to you?" and Question 3 "What is least important to you?" invited respondents to prioritize issues, features, or qualities of the lake experience that were important. This question provides insight both into issues that should be addressed in the MP revision and that should be evaluated in the NEPA document. Top concerns were related to water quality, preservation of wilderness/natural environment, and noise (preserve quietness). The top concern related to what was least important was further development.

4.4 Comments Related to Question 4

Question 4 "What changes, if any, would you like to see at the lake?" helps USACE identify the top priorities for action, whether through the MP revision or other means. Responses to this question included

a wide variety of issues with no more than two responses regarding the same topic such as protection of fish and wildlife habitat or improved management and improvements to pollution control. Therefore, there is not a single high priority issue identified by commenters. Not all of the items identified in the responses to this question may be addressed through the mechanism of the MP. Some issues may be better addressed through a subsequent update of the SMP, which is planned to occur as funding becomes available. Other issues may be undertaken through other initiatives. For example, managing aging septic systems that may impact lake water quality is beyond the direct control of USACE, but it may be possible that sufficient public interest in this topic could lead to innovative partnerships between USACE, local governments, and stakeholder groups that could lead to new funding sources and solutions at local, regional, and national levels.

Appendices

Appendix A Agencies and Organizations Notified of Scoping

Appendix B Agency Notification
Appendix C Notification Materials

Newspaper Display Ads Direct Mail Postcard

Email Blast
Press Releases
Facebook Page
Bulletin Board Flyer
Workshop Materials

Appendix D Scoping Workshop Materials

Scoping Fact Sheet Comment Card

PowerPoint Presentation (agency meeting only)

Appendix E Scoping Workshop Exhibit Boards

Appendix F Public Scoping Comments
Appendix G Agency Scoping Comments

Agency Scoping Workshop Notes, Priorities Exercise Results

Agency Comments

Appendix H Media Coverage

Appendix A

Agencies and Organizations Notified of Scoping

Agencies

- Arkansas Department of Environmental Quality
- Arkansas Department of Finance and Administration, State Clearinghouse
- Arkansas Department of Health
- Arkansas Department of Parks and Tourism
- Arkansas Forestry Commission
- Arkansas Game and Fish Commission
- Arkansas Highway Commission
- Arkansas Historic Preservation Program
- Arkansas Natural Heritage Commission
- Arkansas Natural Resources Commission
- Arkansas Waterways Commission
- Baxter County
- Boone County
- Caddo Nation
- Clay County
- Federal Emergency Management Agency, Region VI
- Fulton County
- Izard County
- Marion County
- Missouri Department of Conservation
 - o Southwest Regional Fisheries
- Missouri Department of Natural Resources
 - Main Office
 - State Historic Preservation Office
 - Southwest Regional Office
- Missouri Department of Transportation
 - Southwest Office

- o Southeast Office
- Missouri State Emergency Management Agency
- Missouri Stream Team Watershed Coalition
- National Park Service, Midwest Region
- Osage Nation
- Ozark County
- Quapaw Tribe of Oklahoma
- Southwestern Power Administration
- Southwestern Power Resources Association
- Taney County
- US Department of Agriculture, Natural Resources Conservation Service
- US Department of the Interior, Office of Environmental Policy and Compliance
- US Environmental Protection Agency
- US Fish and Wildlife, Arkansas Ecological Services Field Office
- US Fish and Wildlife, Missouri Ecological Services Field Office
- US Forest Service, Ava/Cassville/Willow Springs
- US Geological Survey
- White River Valley Historical Society

Organizations

Resorts

- Batty's Resort
- Big Creek Resort
- Biltmore Resort
- Black Oak Resort
- Blue Waters Resort
- Bull Shoals Lake Resort
- Cedar Creek Cove Resort

- Chit-Chat-Chaw Resort
- Coon Creek Resort
- Captain Jacks Resort
- Deer Run Guest Houses and Cabins
- Edgewater Resort
- Fin N' Feather Resort
- Fish Un Time Resort

- Hidden Bay Resort
- Holiday Shores Resort
- Howard Creek Resort
- Indian Point Resort
- Lake Time Resort
- Lakewoods Resort
- L-BO Bend Resort
- Lone Pine Resort
- Noland Point Resort
- North Shore Resort
- Oak Ridge Resort
- Persimmon Point Resort
- Pinder's Resort
- Red Arrow Resort
- Ridgecrest Resort
- Ridgewood Resort
- Sister Creek Resort
- Spring Creek Resort
- Tall Timbers Resort
- Thunder Bay Resort
- Trimble Creek Lodge
- Tucker Hollow Lodge
- Turkey Creek Ranch
- Twin Forks Resort
- Waterfront Resort

- Wing & Fin Resort
- Wood's Landing Resort

Marinas

- Beaver Creek Boat Dock
- Branson Highway K Marina
- Buck Creek Boat Dock
- Bull Shoals Landing Inc.
- Highway 125 Boat Dock
- Lakeview Cove Marina
- Oakland Boat Dock
- Pontiac Boat Dock
- Sugarloaf Harbor Marina
- Theodosia Marina-Resort
- Tucker Hollow Boat Dock

Appendix B Agency Notification



DEPARTMENT OF THE ARMY

LITTLE ROCK DISTRICT CORPS OF ENGINEERS
POST OFFICE BOX 867
LITTLE ROCK, ARKANSAS 72203-0867

August 5, 2014

Planning and Environmental Division Environmental Branch

«FIRSTNAME» «LASTNAME» «TITLE» «AGENCY» «ADDRESS» «CITY», «STATE» «ZIP»

Dear «SALUTATION» «LASTNAME»:

The Army Corps of Engineers (Corps), Little Rock District, is revising the Bull Shoals Lake Master Plan, which was last updated in 1975. Pursuant to the National Environmental Policy Act (NEPA) of 1969 (P.L. 91-190) an Environmental Assessment (EA) of potential impacts of the draft plan will also be prepared. Your agency is invited to attend an agency scoping meeting to provide comments and input to assist the Corps with development of the Master Plan and the preparation of an EA under NEPA.

The Master Plan guides the management of government-owned and leased lands around the lake. Decisions about land use classifications in the Master Plan may affect future management of natural resources and recreational opportunities. Input from the agencies and the general public will help define the needed revisions to the draft plan, which is scheduled for public review in the summer of 2015.

The purpose of the update is to bring the Master Plan into compliance with current Corps policies and regulations, identify usage trends and customer needs, and balance shoreline uses with natural resource management. Updates to the plan are expected to review current management practices of the lake and to take advantage of current technologies. Your agency has been identified by the Corps as one that may have an interest in this project. The land classifications established through the Master Plan may have important implications for surrounding residential communities, businesses, parks, and natural areas. As a result, the Corps is requesting your input and agency's expertise to assist in the development of an updated Master Plan and the preparation of an Environmental Assessment as required by NEPA and Engineer Regulation ER 200-2-2 "Procedures for Implementing NEPA".

The agency scoping meeting will be held on the following date and location:

• Thursday, August 21 from 2pm to 4pm at the Corps Project Office located at 324 West 7th Street, Mountain Home, AR 72653 Phone #: 870-425-2700

The planning process will include an analysis of potential effects on the natural and social environment, including fish and wildlife, recreational opportunities, economics, land use, cultural and historic resources, aesthetics, and public health and safety. The Corps is involving agencies and the public in the planning process for both the Master Plan update and the NEPA analysis.

If you are unable to attend this meeting, you may also attend one of several public scoping meetings regarding the master plan update. Information on the scheduled public meetings is at: http://go.usa.gov/5JTz.

In addition to participation in the scoping meeting, your agency may also submit comments via mail, email, or fax with attention to: Dana Coburn, Chief, Environmental Branch, Planning and Environmental, USACE, Little Rock District, P.O. Box 867, Little Rock, AR 72203, Fax: (501) 324-5605, Email: CESWL-BSMasterPlan@usace.army.mil, Website: http://go.usa.gov/5JTz. Written comments must be postmarked, e-mailed, faxed, or otherwise submitted by September 30, 2014. If we do not hear from you within this time period, we will assume your agency has no comments at this time.

If you have any questions regarding this invitation please contact Dana Coburn, Chief, Environmental Branch, Planning and Environmental at (501) 324-5601 or via email at dana.o.coburn@usace.army.mil.

Sincerely,

Dana Coburn, Chief, Environmental Branch Planning and Environmental USACE, Little Rock District

Appendix C Notification Materials

Newspaper Display Ads Direct Mail Postcard Email Blast Press Releases Facebook Page Bulletin Board Flyer

both are vying for ward 2, Position 2 in the small town. The deadline to file for mayor

municipal office is Aug. 15 Candidates who have filed so far include:

Baxter County

sition 1

Briarcliff

» Eugene Hubka, mayor » Collette K. Olomon, Ward 2, Position 2

Big Flat » Sharon Fernimen, Po-

> Ward 3, Position 2 **Mountain Home**

Ward 1, Position 2

Ward 2, Position 2

Ward 3, Position 1

» William J.

» Brenda M.

Position 1

» Bob Devecki, mayor » Brian Plumlee, clerk

Lakeview Position I » Dennis A. Behling,

» Kenneth R. Barton,

Svehla,

Newell,

» James Reeves, mayor » Charles H. Birmes, » James M. Prescott, mayor » Ann E. Manley, Ward 2,

Norfork

» Eric Stover, Ward 1, Position 2 » Paul Beavers, Ward 3,

Position 1 » Frankie Baker, Ward 3, Position 1

» Betty Baker, Ward 3, Position 2 Salesville

» Tim D. Mayfield, may-

» Bill Stahlman, mayor » Marty Nickels, Ward 2, Position 1

» Phil Friese, Ward 2, Position 2

» Anna Harper, Ward 3,

Position 2 Flippin

» Jerald Marberry, may-» Danna J. Hunt, mayor

Summit » Tobey Norberg, mayor

» Heith Hogan, mayor

rity First Bank East branch. Mountain Home Lions Club, noon El

Narconon free assessments or referrals, (800) 431-1754.

LOCAL BRIEF

Norfork High School registration dates

NORFORK - Registration for Norfork High School 10th graders will be at from 9-11 a.m. today. New students will register from 9-11 a.m. Thursday.

For more information, call the school district at

- From submitted report

STATE BRIEFS

Woman charged in son's death

DANVILLE (AP) — An Arkansas woman has been charged in her 10-monthold son's death after investigators say she and her husband took him into a rugged part of the Ouachita Mountains while having drug-induced hallucinations

Twenty-one-year-old Brooke Sueann Floyd was charged Tuesday with manslaughter. She posted bail on a previous child endangerment charge and remains free. She's due in court Thursday.

Her son, Harper, and husband Brian were found dead last week after a four-day search in an area about 80 miles west of Little Rock. Yell County Sheriff Bill Gilkey says Harper died of "exposure and abandonment.'

An affidavit says Floyd initially told investigators she and her husband were being chased, but later told a sheriff's captain the couple had fed off each other's hallucinations.

Her lawyer says she's not guilty.

Police dog escapes pen, bites 2 neighbors

LITTLE ROCK (AP) -Police in Little Rock say a police dog managed to escape his pen at a home in Saline County and bite two

US Army Corps

of Engineers

neighbors.

Sgt. Cassandra Davis says the dog apparently jumped a 6-foot-tall privacy fence on Monday and crossed the street where he bit the neighbors.

The condition of the two victims was not released – but Davis says at least one was hospitalized.

Davis says the dog bite is being treated as a vicious dog bite and the dog will not be allowed to leave his home for 10 days.

Davis says the dog is a Dutch Shepherd and has been with the Little Rock department for about three years.

Van Buren loses rural development status for loans

VAN BUREN (AP) -- A western Arkansas city has lost its rural development status for home loans.

The Southwest Times Record reports families looking to build homes under rural development loans will have to search for property outside of Van Buren city limits.

According to Karen Phillips with a western Arkansas development council, the city had been at risk of being cut from the program because of its population of 23,000.

Phillips says she thought the city could still meet the program's requirements after a federal farm bill was signed into

law in February.

It raised the population number for loan eligibility up to 35,000.

But Phillips says another stipulation in the law makes the city ineligible because areas have to be "rural in character" to qualify.

Pine Bluff man held in Texas triple slaying

PINE BLUFF (AP) - Police say a 21-year-old from Arkansas has been arrested in connection with a triple slaying in Texas.

The Arkansas Democrat-Gazette reports police say Justin Smith of Pine Bluff has been arrested on a charge of capital murder of multiple persons and is being held in the Dallas County jail on a \$1 million bond.

Smith is a student at the University of Arkansas at Pine Bluff, where he is studying agriculture.

Dallas police say Smith admitted killing three people Saturday during an argument at a house where drugs are sold.

They say Smith also shot another person in the head, but she survived. Smith's family issued a

written statement expressing condolences to the victims' families. Online jail records don't show an attorney for

USDA says Arkansas

Bull Shoals Lake Master Plan Revision

Attend A Public Scoping Workshop

Please drop in at any time during the following scheduled times:

Friday, August 22, 2014 | 5 pm - 8 pm

Arkansas State Sheid Center | 1600 S. College St., Mountain Home, AR

Saturday, August 23, 2014 | 10 am - 2 pm

North Arkansas Community College | 303 N. Main, Harrison, AR

Monday, August 25, 2014 | 5 pm - 8 pm

Lutie School | 5802 U.S. HWY 160, Theodosia, MO

Tuesday, August 26, 2014 | 5 pm - 8 pm

Forsyth Public School Cafeteria | 178 Panther Rd., Forsyth, MO

Wednesday, August 27, 2014 | 5 pm - 8 pm

Flippin Middle School Cafeteria | 308 North 1st St., Flippin, AR

All facilities are accessible to persons with disabilities

The Army Corps of Engineers, Little Rock District, plans to update the Bull Shoals Lake Master Plan. The Master Plan guides

the classification and management of lands around the lake edge and may affect future recreational opportunities and natural

resource management. Pursuant to the National Environmental Policy Act (NEPA) an Environmental Assessment of potential

impacts of the draft plan will also be prepared.

For current information and to submit comments, please visit: http://go.usa.gov/5Jqx

Attend one of the five public workshops to learn the details of the master planning process and provide your input to the

master plan vision for future land use and management along the shorelines of Bull Shoals Lake. An informational video will be

shown continuously throughout each workshop and staff will be available to answer questions

Your input will help define the Bull Shoals Lake Master Plan Update scheduled for public review in the summer 2015,

Comments should be submitted by September 30 to:

Dana Coburn, Chief, Environmental Branch, USACE, Little Rock District

P.O. Box 867, Little Rock, AR 72203 | Fax: (501) 324-5605 | Email: CESWL-BSMasterPlan@usace.army.mil

Smith.

farmers markets grow to 97

LITTLE ROCK (AP) -Records from the U.S. Department of Agriculture show the number of farmers markets in Arkansas has more than tripled over the past decade.

The Arkansas Democrat-Gazette reports the number of farmers markets has swelled from 28 in 2004 to 97 in 2014.

Five markets were added this year.

That makes Arkansas' growth the sixth-highest in the country.

Zachary Taylor with the state's agriculture department says relaxed regulations and a desire for local food have expanded established markets and created new ones.

A 2011 law allowed individuals to sell homemade products without oversight from the state's health department.

It allows leftover products to become a new



source of revenue at farmers markets.

Taylor says the law

opened a way for farmers to sell jellies year-round from leftover fruit.



MARK'S ALL Seasons. Mowing, bush and hedge trimming, tree pruning, backhoe, bushhog clearing. (870)491-5526 or (870)656-5897.

General Employment

ACADEMIC ADVISOR - PART-TIME ASUMH seeks qualified applicants

for a part-time Academic Advisor. A bachelor's degree and one year of relevant experience is required. Hourly rate of pay is \$10.00. Application deadline is August 13th. For more information and instructions on how to apply visit www.asumh.edu. EOE/AA

A.I.D. Temporary Services, Inc is accepting applications for: Part Time Medical Receptionist, Insurance Clerks, Experienced Purchasing /Data Clerk (Flippin area), Mig Welders, Industrial Painters, Fabricators, Exp. Body shop, Assemblers, Housekeepers 1st shift, Fiberglass Positions for 1st & 2nd shifts, and General Laborers. Apply to 1219-5 Commerce Dr. Most Positions Temp to Hire! No Fee to You!

Medical office assistance. Computer experience with Excel Non-smoker. Send resume to: fax (870) 425-0796 or mail P.O. Box 1716. Mountain Home, AR 72654

Medical, Healthcare

Phiebotomist Medical office looking for

a Phlebotomist. Experience with some receptionist duties, plus computer/data entry. Email resume to employmentMH@gmail.com

Farmers Market

4X5 ROUND bales good hay, \$25 bale, 870-421-2046 or 870-404-

Furniture

BUNK BED frame with ladder, box springs, twin size. \$300. (708)308-7695 ask for Rob.

OAK TABLE and 6 chairs with 24" leaf \$250 OBO (870)425-4497

SOFA AND love-seat, sidetrack moss bought new in February, \$700 OBO. (870)425-4497

Garage Sales

DOWNSIZING, WATCH for sale Friday, Saturday, Mitchell Gardens, 1011 Old Military Road, Antiques, retro, furniture, houseware,

NEIGHBORHOOD GARAGE sale, 3 families. Thursday, Friday, Saturday 8-?, 201 North, left on CR 25 to CR 39. Something for everyone. Don't miss iff

THURSDAY, FRIDAY, Saturday, at 3005 E. 1st Street, Indian Creek. Hours 7:30-11:00 AM No early sales. List of items https://dl.dropboxusercontent.com/u/41543064/MSale. doc Fishing, boating, tools, lawn, ladder, art

SHLA YOUR STUFF IN CLASSIFICHS 504-8000

HUSQVARNA/VIKING Designer I sewing machine, excellent condition, \$1,000 OBO. (870)431-8294

Musical instruments

ROCKWOOD DRUM set, 6 piece with seat, like new, \$300. (708)308-7695 ask for Rob

MALE POODLE pups, 8 weeks old, purebred, no papers, \$350. (417)543-3757.

Sporting Goods, Guns

ALL KINDS OF FISHING TACKLE WANTED, Lures, Rods, Reels, Tackle boxes. Fish and game mounts. Knives. 421-3406. 404-5781

BROWNING GUN safe, large capacity, \$800. (870)405-8887.

Condominiums for Sale

1500 SQ, ft. 3 bedroom, 2-1/2 bath townhouse, swimming pool, back yard, plenty of cabinets, \$55,000. Cherokee Village. (870)404-9145.

Homes for Sale

3 BEDROOM, 2 bath brick, garage, fenced vard, now available, \$90,000 or possible lease purchase. 1414 Benton. 870=404-5398.

3 BEDROOM, 2 bath home, approximately 3 acres, in-ground pool, great location, 5 minutes from Walmart. (870)321-3263.



UPDATED 3/2 home, 3 car garage, small outbuilding, approximately 2300 sq. ft., on 4.32 acres, close to Lab. \$284,900. (870)421-3879.

Homes for Rent

CLEAN 2 bedroom, 1 bath mobile in quiet park. \$350 month, \$200 deposit. No pets, no HUD. (870)321-1461.

Boats & Motors

2 JON boats, 20 ft x 48 inch, with one traffer and 28 hp. Mariner, needs carb, \$1000 OBO. (870)424-3496

2 YAMAHA Waverunners, no trailer, excellent condition, \$6,000. (870)431-8294.

Motorcycles, ATV

ANTIQUE 1979 Honda CX500, excellent condition, \$2,499 or trade for small car. (870)405-3357.

HVs, Campers

1992 30' JAYCO Designer Series travel trailer, as is, \$4,500 OBO. (870)492-2444.

Trucks

2003 F150 Ford pickup, 4.6 V8, fully loaded, king cab, short bed, 4 new tires, 160,000 miles, excellent condition, \$7,900. (870)425-1001

Moundain Home 9-6

MU Extension, Taney County SBTDC partner with Ozark chamber to provide on-site small business counseling

University of Missouri Extension and the Taney County Small Business Technology Development Center (SBTDC) have partnered with the Ozark Chamber and the Carl G. Hefner Enterprise Center to provide free one-on-one counseling to local businesses and aspiring entrepreneurs in Ozark.

MU Extension Business Development Specialist Chrystal Irons began offering free business counseling services on Wednesday, July 23 and then the third Wednesday \mathbf{of} each month from 9 a.m. to 4 p.m., at the Carl G. Hefner Enterprise Center, 1471 W South Street.

Appointments for counseling business should be made by contacting Karen Roberts with the Ozark Chamber of Commerce at 417-581-6139, or by email at: info@OzarkChamber.com

The free, one-on-one business counseling services from MU Extension and SBTDC are being offered to local businessles in an effort to support business growth and development.

"I provide service in multiple counties. But

this new opportunity will allow me to be more accessible to local Ozark businesses that cannot make the trip to my office in Forsyth during business hours," said Irons. "Our goal is to attract business clients and increase the frequency of on-site counseling as more businesses are aware of the services provided by MU Extension and the Missouri SBTDC."

Dori Grinder, executive director of the Ozark Chamber of Commerce, has been working with lrons to make this opporturuty available.

We are proud to partner with MU Extension and the SBTDC to bring this type of personal business counseling to the residents and businesses of Ozark. This free service is appropriate for existing businesses, and also those who are looking to start a new business in town. I hope business owners and aspiring entrepreneurs will take advantage of this opportunity to learn what it takes to make their business a success." said Grinder.

The Ozark Chamber of Commerce manages the Carl G. Hefner Enterprise Center, which is a business incubator. This new endeavor is a business support center that accelerates the successful development of new and growing companies. Working together with the Ozark Chamber of Commerce, the mission of the Carl G. Hefner Enterprise Center is to create jobs and stimulate local economic growth by

developing and strengthening entrepreneurial success through the cultivation of local enterprises that generate a positive impact in our community.

University of Missouri Extension and the Missouri Small Business Development Centers work with small businesses to provide individualworkshops and online

resource that help existing businesses grow and prosper and new businesses get started successfully. Business development specialists use their expertise to help Missouri businesses with critical business development issues. Guidance addressing topics such as management, marketing ized counseling, training and strategic planning is available. They also can

capitalization information for new and existing businesses. All counseling is confidential; most services are available at no charge (subsidized by our funding partners like the Small Business Administration).

For more information go online to http://extension missouri edu-



Bull Shoals Lake Master Plan Revision

US Army Corps of Engineers of Little Rock District

Attend A Public Scoping Workshop

Please drop in at any time during the following scheduled times:

Friday, August 22, 2014 | 5 pm - 8 pm

Arkansas State Sheid Center | 1600 S. College St., Mountain Home, AR

Saturday, August 23, 2014 | 10 am - 2 pm North Arkansas Community College | 303 N. Main, Harrison, AR

> Monday, August 25, 2014 | 5 pm - 8 pm Lutie School | 5802 U.S. HWY 160, Theodosia, MO

Tuesday, August 26, 2014 | 5 pm - 8 pm Forsyth Public School Cafeteria | 178 Panther Rd., Forsyth, MO

Wednesday, August 27, 2014 | 5 pm - 8 pm Flippin Middle School Cafeteria | 308 North 1st St., Flippin, AR

All facilities are accessible to persons with disabilities

The Army Corps of Engineers, Little Rock District, plans to update the Bull Shoals Lake Master Plan. The Master Plan guides the classification and management of lands around the lake edge and may affect future recreational opportunities and natural resource management. Pursuant to the National Environmental Policy Act (NEPA) an Environmental Assessment of potential impacts of the draft plan will also be prepared.

For current information and to submit comments, please visit: http://go.usa.gov/5Jqx

Attend one of the five public workshops to learn the details of the master planning process and provide your input to the master plan vision for future land use and management along the shorelines of Bull Shoals Lake. An informational video will be shown continuously throughout each workshop and staff will be available to answer questions.

Your input will help define the Bull Shoals Lake Master Plan Update scheduled for public review in the summer 2015. Comments should be submitted by September 30 to:

Dana Coburn, Chief, Environmental Branch, USACE, Little Rock District P.O. Box 867, Little Rock, AR 72203 | Fax: (501) 324-5605 | Email: CESWL-BSMasterPlan@usace.army.mil

Two teens injured in scooter skid

Two 17-year-old Taney County residents were injured Wednesday, July 30 at 8 a.m. northeast of Indian Point.

A 2004 Honda scooter driven by Douglas S. Little of Branson and passenger Faith A. Mcafee of Taneyville received minor injuries when the driver lost control on the wet roadway going around a curve, the scooter rolled onto its side and slid off the road, the Missouri State Highway Patrol said.

Both were treated at the Silver Dollar City First Aid Station.


Road rage leaves one with injuries

An apparent road rage incident caused a two vehicle crash on Hwy. 86 in Ridgedale Friday, August 1, at 8:59 p.m., the Missouri State Highway Patrol said.

A 1990 Ford F250 driven by Keith J. Booth, 20, of 'Harrison, Ark., was apparently upset with Jessy F. Breinling, 22, driving a 1998 GMC Jimmy, when he passed the GMC and slammed on the brakes in front of the vehicle. The GMC struck the Ford in the rear. the patrol report said.

A passenger in the Booth vehicle, Erica Egan, 18, of Parthenon, Ark., received minor injuries and was taken to Cox Medical Center Branson.

Both drivers and the passenger were wearing safetv devices.





Free food, bounce houses, sno-cones Free backpack & supplies for Pre-4th Grade*

Forsyth School Parking Lot Sponsored by: First Baptist Forsyth

*student must be in attendance to receive backpack & supplies

For sighte Tancy Country Times 8-6

---- men and a poor inclined; thay making with hivarche Crownover. They lived in Wichita, Kansas, and in the Kansas City area for several years until moving home to Ozark County in 1983 to help care for Nina's parents, the late L.M. and Argie Wilbanks. They settled near the Wilbanks home, on land just over the Arkansas line that Nina's great-grandfather had homesteaded in 1874. Bernis worked for the Marion County, Arkansas, Road Department until he retired in 2012 at age 73. Nina has been a longtime correspondent for the Ozark County Times.

Beginner square dance lessons start Aug. 20 in Mountain Home

The Twirling Funtimers Square Dance Club will present beginner square and round dance sessions starting at 6 p.m. Wednesday, Aug. 20, at the Van Matre Senior Center in Mountain Home, Arkansas. The first two sessions, Aug. 20 and 27, are free to all. Drawings will be held to select winners of up to 10

additional free sessions.

Families, singles and couples are all welcome. Continuing beginner sessions are \$3 per adult and \$1 per child. Special families rates are negotiable.

Craig or Karen Grothaus at 870-

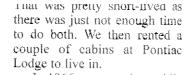
Country gospel awards show is this week in West Plains

The International Country Gospel Music Association's annual convention and awards show will return to the West Plains Civic Center Auditorium Thursday-Saturday, Aug. 7-9. The musical event is free and open to the public. However, free tickets are needed for the evening concerts and may be picked up at the Civic Center box office, West Plains Music, the Channel 38 TV studios and

Landmark Bank.


Musical showcase performances will be from 10 a.m. to 4:30 p.m., with a break for lunch from noon to 1:30 p.m. Evening concerts begin at 6 p.m. The highlight of the week, the 58th Annual Gold Cross Awards Show, will be held at 6 p.m. Saturday evening.

For additional information call Dan Duncan at 417-372-



In 1966 we moved a mobile home into the park (where the gray storage building now sits by Just Jackie's restaurant). It was very convenient, just a short walk down the hill to work. The bad thing was, it was accessible to the public. During the summer months, my brother Dan and I would sleep at the dock in the lounge area of the original office. Fishermen would come in at all hours of the night and wake us up for gas or a pack of cigarettes - or just for fun.

Jimmy Buffett always says he has a great summer For more information call job. Well, let me tell you, no one had a better summer job than Dan and I had back in the late '60s. Everyone wanted to be a beach bum. With Jan & Dean and the Beach Boys knocking out No. 1 hits left and right such as "Help Me Rhonda," "I Get Around," "Good Vibrations," "Surf City," "Little Old Lady From Pasadena" and "Dead Man's



Old office of boat dock with lounge area on left side. The photo Bubble Masters spearfishing tournament weigh-in.

Curve," who wouldn't want to be a beach bum? We ran around all day in cut-offs, barefooted, and half the time without a shirt. Our biggest worry was who was going to get the best tan. And, of course, we were always comparing our hair to see whose had turned more bleach blond from the sun. Our first summer at the dock I was 14, and Dan was 16.

Scuba diving was a big thing in those days, as it still is today. The Bubble Masters were around in the late '60s, and they were a big presence during the holiday weekends with their spearfishing tournaments. They would have their tournament on Saturday, clean the fish afterward and have a big fish fry that night. Dan and I both learned to dive from members of the club.

learned!



THANK Y

I write this on Monday before the have turned tomorrow's outcom Lord and whether I win or lose I


First of all I'd like to thank my w. has done. I'd also like to thank it for his support over the past 6 n

A big thank you to everyone whi me and to those who let me put: property. I cannot put into words support and encouragement has

Most of all I thank God for allow experience.

Paid for by Committee to Elect Turner Ozark County (Kenny Thomas, Treasurer







Bull Shoals Lake Master Plan Revision

Attend A Public Scoping Workshop

Please drop in at any time during the following scheduled times:

Friday, August 22, 2014 | 5 pm - 8 pm Arkansas State Sheid Center | 1600 S. College St., Mountain Home, AR

Saturday, August 23, 2014 | 10 am - 2 pm North Arkansas Community College | 303 N. Main, Harrison, AR

> Monday, August 25, 2014 | 5 pm - 8 pm Lutie School | 5802 U.S. HWY 160, Theodosia, MO

Tuesday, August 26, 2014 | 5 pm - 8 pm Forsyth Public School Cafeteria | 178 Panther Rd., Forsyth, MO

Wednesday, August 27, 2014 | 5 pm - 8 pm Flippin Middle School Cafeteria | 308 North 1st St., Flippin, AR

All facilities are accessible to persons with disabilities

The Army Corps of Engineers, Little Rock District, plans to update the Bull Shoals Lake Master Plan. The Master Plan guides the classification and management of lands around the lake edge and may affect future recreational opportunities and natural resource management. Pursuant to the National Environmental Policy Act (NEPA) an Environmental Assessment of potential impacts of the draft plan will also be prepared.

For current information and to submit comments, please visit: http://go.usa.gov/5jqx

Attend one of the five public workshops to learn the details of the master planning process and provide your input to the master plan vision for future land use and management along the shorelines of Bull Shoals Lake. An informational video will be shown continuously throughout each workshop and staff will be available to answer questions.

Your input will help define the Bull Shoals Lake Master Plan Update scheduled for public review in the summer 2015.

Comments should be submitted by September 30 to:

Dana Coburn, Chief, Environmental Branch, USACE, Little Rock District

P.O. Box 867, Little Rock, AR 72203 | Fax: (501) 324-5605 | Email: CESWL-BSMasterPlan@usace.army.mil

SPECIAL STA

LOCATION: From West Plains, SW 160 to C approx. 2 miles to Hwy. YY (left) 3 miles to Cf to auction. Bakersfield, Mo. CR 562 approx. 1

Padded couch; padded chairs; rocking cl lamps; shelving; cookware; household items set w/6 chairs; 3-pc. iron patio set; comput file cabinet & chair; 27" RCA color TV; Little hand-made German smoker; canning suppli ing equip.; cook & do-it-yourself books; 1918 leafs, matching hutch; 1948 refrigerator, wor Glo Warm ventiess wall heaters; lots of hous

CAR - TRACTOR -

1995 Mitsubishi Eclipse RS Sport, auto, ai runs & looks good; 8N Ford tractor, good rut 36" drag-type tiller w/5-HP motor; Centurion new: Airco 160 AC/DC wire welder w/access transmission jack; 2-ton folding engine hoist oxygen & acetylene torch w/tanks & cart; sm. creepers; 3x4 bolt bin, full; vise w/stand; h wheelbarrow; 20-ton bender w/dies; compact gal. lead roller & cutter; volt & amp. meters; off-road head lamps; fog lamps; halogen light stretcher; post drivers; post puller; wire & 1 sev. elec. motors; 4-ton Porta Power; hoses MOWERS: Like-new Craftsman GT 5000, 54' hydra, trans.; White 16-HP riding mower; Wiz parts; Sears front-tine tiller; yard cart dum made trailer; lots of shop items not mention NOTE: DeCamp have sold home 47 years of furniture & shop items!

don & julie d

See this auction at: www.westplainsdailyquill.net/auctions

Billy Sexton 417-256-2559 - Will Jet www.sextonauctio

Granesville Ozark County Times 8-6

Corp., which processes ticket transactions for airlines and more - lator said Monday he will investithan 9,400 travel agencies, includ-ing websites such as Expedia and Orbitz.

The formula for rising fares seems simple, but it eluded the on insurance. airlines for years: Match the supply of seats to passenger demand.

> NEW YORK

McDonald's says meat scandal hurting sales

McDonald's said Monday that a scandal over a meat supplier in China is hurting sales in the region and its global sales forecast for 2014 is "at risk."

The world's biggest hamburger chain said in a regulatory filing that there's been "significant negative impact" in China, Japan and other affected markets. These regions make up about 10 percent of McDonald's Corp.'s revenue.

The updated guidance comes after a Chinese TV report last month showed workers at one of McDonald's meat suppliers in Shanghai using expired meat.

> NEW YORK

GM subpoenaed over subprime auto loans

GM Finance says it has received a subpoena from the U.S. Department of Justice for documents related to subprime auto loans.

. The affiliate of General Motors Co. said in a filing Monday with the government that the Justice Department requested documents related to the origination and securitization of subprime auto Ioan contracts since 2007.

GM Finance said the Justice Department is considering a civil lawsuit for potential violations of the Financial Institutions Reform, Recovery and Enforcement Act, a federal law that was passed following the sayings and loan crisis In the 1980s.

PORTLAND, Ore.

Corps agrees to monitor dam pollution

For the first time in its history, the U.S. Army Corps of Engineers will have to disclose the amount of pollutants its dams are sending into waterways in a groundbreaking legal settlement that could have broad implications for the Corps' hundreds of dams nationwide.

The Corps announced in a settlement Monday that it will immediately notify the conservation group that filed the lawsuit of any oil spills among its eight dams on the Columbia and Snake rivers in Oregon and Washington.

The Corps also will apply to the Environmental Protection Agency for pollution permits, something the Corps has never done for the dams on the Columbia and Snake rivers.

The settlement filed in U.S. year-old consolidated lawsuit by for aircraft, industrial machinery the conservation group Columbia Riverkeeper, which said the Corps violated the Clean Water Act with unmonitored, unpermitted oil discharges from the eight hydroelectric dams.

> LONDON

HSBC warns on global risks as profits drop

HSBC, one of the world's largest banks, warned Monday that fragile growth in the global economy and rising geopolitical tensions will keep it from taking on greater investment risks.

In its earnings update, HSBC said its net income fell 5.4 percent to \$9.46 billion in the first half of

New York's top financial regugate whether the nation's largest overseer of subprime mortgages, Ocwen Einancial Corp., overcharged struggling homeowners

In a letter Monday, New York

Benjamin Lawsky said Ocwen cre-

ated complex business arrange-

ments apparently to funnel as

much as \$65 million to Altisource

Portfolio Solutions S.A., a publicly

traded company led by former

Ocwen executives and partially

owned by Ocwen's executive

gations is a product called force-

placed insurance, which servicers

like Ocwen force struggling mort-

gage borrowers to buy if they

don't maintain voluntary home-

borrow \$192B in 3Q

has raised by \$22 billion its esti-

mate of what it needs to borrow in

the third quarter to keep the gov-

Treasury said Monday that it

expects to borrow \$192 billion in

the July-September period, up

from an estimate of \$170 billion

announced in April. The borrowing

increase is mainly due to the gov-

ernment taking in less in revenue

borrow \$187 billion in the fourth

surplus of \$71 billion in June, put-

ting it on course to record the low-

est annual deficit since 2008. The

June surplus followed a \$130 bit-

Linkedin to pay \$6M

Professional networking serv-

ice Linkedin has agreed to pay

nearly \$6 million in unpaid wages

and damages to 359 current and

former employees, the Labor

The U.S. Department of Labor

Department said on Monday.

said an investigation found

Linkedin Corp. in violation of over-

time and record-keeping rules

that are part of the federal Fair

Labor Standards Act. It said the

violations occurred at company

branches in California, Illinois,

employees get paid 1.5 times their

regular hourly rates for hours they

Federal law requires that hourly

Nebraska and New York.

in unpaid wages

Treasury also said it expects to

The government ran a budget

than previously expected.

quarter of the year.

lion deficit in May.

> NEW YORK

The U.S. Treasury Department

At the root of New York's alle-

chairman, William Erbey.

owners' insurance.

➤ WASHINGTON

ernment operating.

Gov't expects to

Superintendent

Financial

members and others. Housel filed the lawsuit in May in Jasper County Circuit Court. but it was moved last month to U.S. District Court's Western Missouri District. It names as defendants Home Depot USA, property owner HD Development of Maryland, Inc., and store designer Casco Diversified Corp., The Joplin Globe reported.

store's walls. All but 10

of the 73 tilt-up panels

ripped the roof off of the

building, including some

fell after the tornado

that fell inward and

killed Housel's family

Home Depot USA, which is based in Atlanta, and HD Development denied all of the allegations, calling the EF-5 tornado that killed 161 people and destroyed thousands of buildings an "act of God." Because of that, imposition of liability on the defendants is prohibited, the company's attornevs said.

Casco also denies all allegations, saying the plaintiff is barred by Missouri's 10-year law

at 165 mph, plus or minus 20 mph, according to a National Institute of Standards and Technology study.

About 30 people who made it to the training room near the store's northeast corner survived because the panels fell outward, the NIST study concluded.

After the storm, engineers criticized the tilt-up wall method used to construct the store, saying such buildings are prone to collapse in high winds if the roof fails.

In response to a Kansas City Star story a month after the tornado. the Tilt-Up Concrete Association formed a committee to examine the incident and challenge claims that the building was improperly constructed.

That probe found that the building was actually overbuilt when it was constructed in 2001 under the 1996 BOCA Basic Building Code, which said the building should be able to withstand wind loads of 70 mph. Instead, it was designed to handle 90 mph winds.

Bull Shoals police chief to resign

BULL SHOALS (AP) — An Arkansas police chief has agreed to resign and never serve in law enforcement again in exchange for federal prosecutors dropping a charge against him.

The Baxter Bulletin reports that Bull Shoals Police Chief Daniel Sutterfield took the deal on Monday. Federal prosecutors have dropped an excessive force charge stemming from a July 2013 arrest.

A federal jury in Harrison found Sutterfield not guilty of conspiracy and filing a false report in July. The jury was deadlocked on the excessive force charge. A retrial had been set for August in Fayetteville. He faced up to 10 years in prison.

MORNADO SEASON IS HERE Be Prepared with

Tornado Storm Shelters

Steel Safe Rooms, Dooms-Day Bunkers

& Above/Below Ground Shelters

Call 870-997-1053

\$3,49900 \$4,19900

6 Person (4x8x6) __12 Person (8x6x6) _ 16 Person (10x6x6) \$4.69900

New accepting grants from the Choclaw Nation Storm Shalter Program Designed for Easy Entry | Handicap Accessible | 10 Year Warranty

Do you want to save \$\$\$ on your Medicare costs?

Medicare Saving Programs can help save you money.

The programs can pay some, or all, of your Medicare premiums.

And, they may pay your Medicare deductible and coinsurance, too.

How much they pay depends on your monthly income and resources.

Even if you think you might not qualify, you should still apply. Because you just might!

Medicare Savings Programs have been around for several years, and they have helped many people save lots of money. Call now, for more information:

1-866-801-3435 or 1-800-224-6330





When school is out parents need a safe place for their kids to go.

The At-Risk After School Meals Programs in Arkansas provide a safe, structured, supervised and adult supported environment. The programs that serve nutritional meals or snacks draw children and teenagers into constructive activities that are safe and educational.

Learn how you can provide a program like this in your community by calling (501) 682-8869.



USDA is an equal opportunity provider and employer.



US Army Corps of Engineers® Little Rock District

Bull Shoals Lake Master Plan Revision

Attend A Public Scoping Workshop

Please drop in at any time during the following scheduled times:

Friday, August 22, 2014 | 5 pm - 8 pm

Arkansas State Sheid Center | 1600 S. College St., Mountain Home, AR

Saturday, August 23, 2014 | 10 am - 2 pm North Arkansas Community College | 303 N. Main, Harrison, AR

Monday, August 25, 2014 | 5 pm - 8 pm Lutie School | 5802 U.S. HWY 160, Theodosia, MO

Tuesday, August 26, 2014 | 5 pm - 8 pm Forsyth Public School Cafeteria | 178 Panther Rd., Forsyth, MO

Wednesday, August 27, 2014 | 5 pm - 8 pm Flippin Middle School Cafeteria | 308 North 1st St., Flippin, AR

All facilities are accessible to persons with disabilities

The Army Corps of Engineers, Little Rock District, plans to update the Bull Shoals Lake Master Plan, The Master Plan guides the classification and management of lands around the lake edge and may affect future recreational opportunities and natural resource management. Pursuant to the National Environmental Policy Act (NEPA) an Environmental Assessment of potential impacts of the draft plan will also be prepared.

For current information and to submit comments, please visit: http://go.usa.gov/5Jqx

Attend one of the five public workshops to learn the details of the master planning process and provide your input to the master plan vision for future land use and management along the shorelines of Bull Shoals Lake. An informational video will be shown continuously throughout each workshop and staff will be available to answer questions. Your input will help define the Bull Shoals Lake Master Plan Update scheduled for public review in the summer 2015.

Comments should be submitted by September 30 to:

Dana Coburn, Chief, Environmental Branch, USACE, Little Rock District P.O. Box 867, Little Rock, AR 72203 | Fax: (501) 324-5605 | Email: CESWL-BSMasterPlan@usace.army.mil

Harrison 5-6

expectation of economic growth. Orders for machinery rose 2.9 percent. Iron and steel mills had a 1.7 percent increase in démand, while orders for computers and electronic products were up 2.9

work beyond 40 per week. ➤ WASHINGTON US factory orders rise

1.1 percent in June Orders to U.S. factories District Court in Portland ends the increased in June, led by demand

> and computers and electronics. Orders rose a seasonally adjusted 1.1 percent compared to the previous month, the Commerce Department reported Tuesday. Factory orders had fallen 0.6 percent in May after three

> straight months of gains. An 8.4 percent jump in demand for commercial aircraft fueled the latest gains. But there were additional increases outside this volatile category that point to businesses investing with the

the-year. The bank, which earns a percent.

Legal Notices

The present of the pr

ABA MARKET

DE THE CONSTRUCTION OF

MANUAL STREET, STREET,

MITTER S.

(a) (b) a man and the control of the

Marion County Old Dillard Settlement Senior Center August 11-15

Dauly Meen and he designed by the second of the second of

Marion County fair book available now

TORREST OF THE PARTY OF THE PAR

WEIGHTEN CLERK Demonst Property III

Table 1 to 5 to 1 form that the form the first the first

to one could be store colony from colony and THE RESIDENCE AND DESCRIPTION OF THE PARTY O





Bull Shoals Lake Master Plan Revision

Attend A Public Scoping Workshop

Please drop in at any time during the following school and hims-

Friday, August 22, 2014 / 5 pm - Firm Security State Many Centur / 1600 S. College St., Majorgeo Hame, A6

Smartley, August 23, 2015 | 10 sec - 2 pm North Actuality Community Cortage 1 (62) N. Main, Harrison, A.R.

Monday, August 25, 2014) 5 pm - 4 pm. Limit School | 5802 N.E. WWY 180, Theodoxia, M.O.

tuesday, August 26, 2014 | 5 pm - 8 pm Ferryth Public School Cafellena / E28 Parther Rd., Forneth, MCI

Wednesday, August 27, 2014 | 1 pm - 8 pm Hipport Michille Scrool Cafetonia | Mill North Let St., Vilpose, All

AND THE RESIDENCE OF THE PARTY.

For exercise information and to pulsary community, phone while kep-//ge was gree/high

For carried between the course of the course parties of the course parties of the course of the cour

Comments or would be under that to hapterwise this comments of the comments of

MILIAMIO

Bull Shoals Lake Master Plan Revision



ATTEND A PUBLIC SCOPING MEETING

Please drop in at any time during the following scheduled times:

August 22, 2014 5:00 – 8:00 p.m. Arkansas State Sheid Center 1600 S. College St. Mountain Home, AR August 23, 2014 10:00 a.m. – 2:00 p.m. North Arkansas Community College 303 N. Main Harrison, AR August 25, 2014 5:00 – 8:00 p.m. Lutie School 5802 US HWY 160 Theodosia, MO August 26, 2014 5:00 – 8:00 p.m. Forsyth Public School Cafeteria 178 Panther Rd. Forsyth, MO August 27, 2014 5:00 – 8:00 p.m. Flippin Middle School Cafeteria 308 N. 1st St. Flippin, AR

_____All facilities accessible to persons with disabilities_____

The Army Corps of Engineers, Little Rock District, plans to revise the Bull Shoals Lake Master Plan. The Master Plan guides the classification and management of public lands around the lake and influence future recreational opportunities and natural resource management. Pursuant to the National Environmental Policy Act (NEPA), an Environmental Assessment of potential impacts of the draft plan will also be prepared.

We want to hear from you! Please attend the public scoping workshops or visit: http://go.usa.gov/5JcW

for current information or to submit comments.

Attend one of the five public scoping open houses to learn the details of the master planning process and provide your input to the master plan vision for future land use and management along the shoreline of Bull Shoals Lake. Your input will help define the Bull Shoals Lake Master Plan Update scheduled for public review in 2015.

BUILDING STRONG



Join us for an open house on the

Bull Shoals Lake Master Plan Revision

Friday, August 22, 2014
Arkansas State Sheid Center
1600 S. College St, Mountain Home
Saturday, August 23, 2014
North Arkansas Community College
303 N. Main, Harrison
Monday, August 25, 2014
Lutie School
5802 US HWY 160, Theodosia
Tuesday, August 26, 2014
Forsyth Public School Cafeteria
178 Panther Rd, Forsyth
Wednesday, August 27, 2014
Flippin Middle School Cafeteria
308 N. 1st St, Flippin

E-Mail Blast

Subject: BULL SHOALS LAKE MASTER PLAN REVISION (UNCLASSIFIED)

Classification: UNCLASSIFIED

Caveats: NONE

BULL SHOALS LAKE MASTER PLAN REVISION

The Army Corps of Engineers, Little Rock District, plans to revise the Bull Shoals Lake Master Plan. The Master Plan guides the classification and management of government-owned or leased lands around the lake and may affect future recreational opportunities and natural resource management.

Pursuant to the National Environmental Policy Act (NEPA) an Environmental Assessment of potential impacts of the draft plan will also be prepared.

We want to hear from you!

Please attend a meeting or visit http://go.usa.gov/5JcC for current information.

PUBLIC SCOPING WORKSHOPS

Friday, August 22, 2014

5:00 p.m. to 8:00 p.m.

Arkansas State University Sheid Center 1600 S. College St. Mountain Home, AR

Saturday, August 23, 2014

10:00 a.m. to 2:00 p.m.

North Arkansas Community College Center Campus 303 N. Main Harrison, AR

Monday, August 25, 2014

5:00 to 8:00 p.m.

Lutie School Cafeteria 5802 U.S. HWY 160 Theodosia, MO

Tuesday, August 26, 2014

5:00 to 8:00 p.m.

Forsyth Public School Cafeteria 178 Panther Rd. Forsyth, MO

Wednesday, August 27, 2014

5:00 to 8:00 p.m.

Flippin Middle School Cafeteria 308 North 1st St. Flippin, AR

-----All facilities accessible to persons with disabilities-----

Attend one of the five public scoping workshops to learn the details of the master planning process and provide your input to the master plan vision for future land use and management along the shorelines of Bull Shoals Lake.

Comments may be submitted via mail, email, or fax with attention to: Dana Coburn, Chief, Environmental Branch, Planning and Environmental, USACE, Little Rock District, P.O. Box 867, Little Rock, AR 72203. Fax: (501) 324-5605, Email: CESWL-bsmasterPlan@usace.army.mil

Written comments must be postmarked, e-mailed, faxed, or otherwise submitted by September 30, 2014.

Download our free App & connect with us on social media http://about.me/usacelittlerock



NEWS RELEASE

U.S. ARMY CORPS OF ENGINEERS

BUILDING STRONG®

Release No: 57-14 Release: Immediately Aug. 6, 2012

Contact: Jay Townsend, 501-324-5551 Randall.townsend@usace.army.mil

CORPS TO HOST WORKSHOPS FOR BULL SHOALS MASTER PLAN REVISIONS

MOUNTAIN HOME, Ark. -- The Army Corps of Engineers is hosting Bull Shoals Lake Master Plan scoping workshops Aug. 22-27 to share information about the revision process and to collect public comments concerning potential development and land use management around the lake. Anyone interested in the future development of Bull Shoals Lake is invited to drop in anytime during the workshops.

The master plan guides all use and development of the lake's public lands and waters for environmental and recreation related purposes.

Scoping Workshop Schedule:

- Aug. 22 Mountain Home, Ark., from 5 p.m. to 8 p.m. at the Arkansas State Sheid
 Center, 1600 S. College Street
- Aug. 23 Harrison, Ark., from 10 a.m. to 2 p.m. at North Arkansas Community College,
 Center Campus, 303 North Main
- Aug. 25 Theodosia, Mo., from 5 p.m. to 8 p.m. at Lutie School, 5802 U.S. Highway 160
- Aug. 26 Forsyth, Mo., From 5 p.m. to 8 p.m. at Forsyth Public School Cafeteria, 178
 Panther Road
- Aug. 27 Flippin, Ark., from 5 p.m. to 8 p.m. at Flippin Middle School Cafeteria, 308
 North First Street

--MORE--

CORPS TO HOST WORKSHOPS...

2.

Workshop attendees can view a short video on the master plan revision process that explains the multiple land classifications around the lake and the difference between a master plan and a shoreline management plan. The video will be playing continuously throughout each workshop. Afterwards, participants can interact with Corps representatives and provide input concerning the master plan revision.

The Corps encourages public input at the workshops or written comments during the public comment period. The comment period is Aug. 11 through Sept. 30. Comments can be mailed to: Army Corps of Engineers, Little Rock District, ATTN: Dana Coburn, P.O. Box 867, Little Rock, Ark., 72203. Or email your comments to CESWL-BSMasterPlan@usace.army.mil.

More information is available on the Internet at http://go.usa.gov/5Jqx.



NEWS RELEASE

U.S. ARMY CORPS OF ENGINEERS

BUILDING STRONG®

Release No: 72-14 Release: Immediately September, 11, 2014 Contact: Jay Townsend, 501-324-5551 randall.townsend@usace.army.mil

Bull Shoals Master Plan revision is underway

LITTLE ROCK, Ark. – The Army Corps of Engineers Little Rock District continues to seek public input until Sept. 30 about the Bull Shoals Lake Master Plan revision. Comments can be submitted via email, fax or regular mail. Mailed comments must be post marked no later than Sept. 30 to be included in the master plan scoping report.

Emailed to ceswl-bsmasterplan@usace.army.mil or faxed to 501-324-5605. They can also be mailed to Dana Coburn, Chief, Environmental Branch, Planning and Environmental, USACE, Little Rock District, P.O. Box 867, Little Rock, AR 72203.

The comment period follows a series of five public scoping workshops the Corps hosted Aug. 22 through 27 in communities around Bull Shoals Lake to collect comments and present details on the lake's master plan revision process. More than 776 lake users and adjacent landowners attended.

"The scoping report captures all the public comments received during the scoping process," Project Manager Tony Porter said. "The report also provides an analysis of the comments and we'll use this information to draft the new master plan."

A master plan is the guidance document that describes how the resources of the lake will be managed in the future and provides the vision for how the lake should look in the future.

-MORE-

Master plan revision is underway...

2.

The current Bull Shoals Lake Master Plan was developed more than 30 years ago and is

outdated. The master plan revision will classify public lands around the lake based on

environmental and socioeconomic considerations, public input, and an evaluation of past,

present, and future trends.

"At the heart of the draft master plan are the land and water classifications for Bull

Shoals Lake. These classifications could affect future recreational opportunities and natural

resource management," Acting Deputy Chief of Operations Dana Coburn said. "A question the

team members have been asking as they go through this process is, 'should areas stay in the

current classification or should they be changed to another classification?"

Classifications of public land and water around the lake could include:

Project operations - Includes land around Bull Shoals Dam.

High density recreation - Examples are Lakeview Park, other campgrounds, marinas and large

scale commercial operations.

Environmentally sensitive areas - Examples are areas around the lake aimed to preserve the

scenic, historical, archeological, scientific, or ecological value.

Low density recreation - These areas are designed for general hunting and fishing access and

are the only areas where private boat docks and mowing permits might be allowed through the

shoreline management plan.

-MORE-

Master plan revision is underway...

3.

Wildlife management - These areas are managed specifically for wildlife and fisheries habitat.

An example is Jones Point Wildlife Management Area.

Vegetative management - These areas are where vegetative management activities can occur

such as timber management.

Future/inactive recreation areas - Many campgrounds have been closed around the lake; some

were never developed.

New Water Surface Classifications

Restricted Areas could restrict boats near water intake structures.

Designated No-Wake Areas could be designated near Corps swim beaches.

Fish and Wildlife Sanctuary Areas could be areas that are considered 'sanctuary' to fish and

wildlife species.

Open Recreation Areas are the rest of the lake.

The planning process will include an analysis of potential effects on the natural and social

environment, including fish and wildlife, recreation opportunities, economics, land use, cultural

and historical resources, aesthetics, and public health and safety.

Once all public comments have been collected and the scoping report is made available to

the public, the Corps will begin planning focus group meetings with stakeholders, partners,

concessionaires and local interest groups.

-MORE-

Master plan revision is underway...

3.

"We'll hold focus group meetings to see if the draft master plan captures the comments and opinions of the public, partners and stakeholders in conjunction with the missions, guidelines

and regulations of the Corps," Porter said.

The draft master plan should be complete by the summer of 2015.

"Once the draft documents are complete, we'll hold public workshops around the lake

again to let the public provide input," said Coburn. "We had tremendous interest from the public

when we started this process and we hope that will continue throughout the process.

The first Bull Shoals Master Plan was published in 1951 after the lake was impounded

and was revised in 1975. The master plan is considered a working document that can be

supplemented to fit the project's needs and public access demands.

The master plan does not address the details of how and where shoreline use permits may

be issued, however, it does set the stage for implementation of the shoreline management

program.

After the master plan is revised, the operational management plan and shoreline

management plan will be revised to be consistent with the goals identified in the master plan.

More information about the Bull Shoals Master Plan Revision project visit:

http://go.usa.gov/ynYk. Little Rock District news and recreation information can be found at

www.about.me/usacelittlerock.

--30--



NEWS RELEASE

U.S. ARMY CORPS OF ENGINEERS

BUILDING STRONG®

Release No: 80-14 Release: Immediately

Oct. 1, 2014

Contact: Jay Townsend, 501-324-5551 Randall.townsend@usace.army.mil

CORPS TO EXTEND COMMENT PERIOD FOR BULL SHOALS MASTER PLAN **REVISIONS THROUGH OCT. 8**

MOUNTAIN HOME, Ark. -- The Army Corps of Engineers is extending the comment period for public input concerning the Bull Shoals Lake Master Plan through Oct. 8.

Because of a computer glitch, comments emailed Aug. 11-12 to CESWL-BSMasterPlan@usace.army.mil cannot be retrieved.

"We are unsure how many comments were emailed to us on Aug. 11 and 12 but we want to ensure that everyone who commented is heard," Project Manager Dana Coburn said. "We are asking individuals who emailed their comments to us on those two days to please send us their comments again. This only affects people who emailed the Corps on Aug. 11 and 12."

Comments can be mailed to: Army Corps of Engineers, Little Rock District, ATTN: Dana Coburn, P.O. Box 867, Little Rock, Ark., 72203. Or email your comments to CESWL-BSMasterPlan@usace.army.mil.

More information is available on the Internet at http://go.usa.gov/vKfB.





Your feedback will help shape the vision for Bull Shoals Lake in the future.



How would you like to see Bull Shoals Lake in 20 years?

SWL USACE ARMY MIL | BY LITTLE ROCK DISTRICT

14,976 people reached

✓ See Results

10

Like Comment - Share

Privacy Act of 1974, 5 U.S.C. § 552a(b) and 41 others like Top Comments + this.

⇔ 6 shares



Write a comment.



Little Rock District, U.S. Army Corps of Engineers These are all great comments. Please make sure you fill out a comment card. You may also use this form to provide additional comments about how you would like to see the Bull Shoals Lake Master Plan revised or on the issues that should be studied before a decision is made on Master Plan revisions. Comment cards are here: http://go.usa.gov/5JcF



Little Rock District > Missions > Planning > Bull Shoals Lake Master Plan Revision

The official public website of the Little Rock District, U.S....

SWLUSACE ARMY MIL | BY LITTLE ROCK DISTRICT

Like Reply - Remove Preview - Commented on by Jay Townsend [?] - August 21 at 12:40pm

I want you to stop shutting down the long-established campgrounds that allow convenient public access to the lake. No reason for it.

Like Reply 4 - August 19 at 9:54pm

vacy Act of 1974, 5 U.S.C. § 552a(b) Without you involved

Like - Reply 2 - August 19 at 6:26pm Privacy Act of 1974, 5 U.S.C. § 552a(b)

Like - Reply 1 1 - August 21 at 12:51am

Privacy Act of 1974, 5 U.S.C. § 552a(b) er leave it alone its fine the way it is

Like - Reply 1 - August 20 at 9:23am



BULL SHOALS LAKE MASTER PLAN REVISION

ATTEND A PUBLIC SCOPING WORKSHOP

______Please drop in at any time during the following scheduled times______

Friday, August 22
5 pm – 8 pm

Arkansas State University
Sheid Center
1600 S. College St.
Mountain Home, AR

Saturday, August 23 10 am – 2 pm

North Arkansas Community College Center Campus 303 N. Main Harrison, AR

Monday, August 25

5 pm – 8 pmLutie School
Cafeteria
5802 U.S. HWY 160
Theodosia, MO

Tuesday, August 26 5 pm – 8 pm

Forsyth Public School Cafeteria 178 Panther Rd. Forsyth, MO Wednesday, August 27
5 pm – 8 pm

Flippin Middle School Cafeteria 308 North 1st St. Flippin, AR

_____All facilities are accessible to persons with disabilities_____

The Army Corps of Engineers, Little Rock District, plans to update the Bull Shoals Lake Master Plan. The Master Plan guides the classification and management of lands around the lake edge and may affect future recreational opportunities and natural resource management. Pursuant to the National Environmental Policy Act (NEPA) an Environmental Assessment of potential impacts of the draft plan will also be prepared.

For current information and to submit comments, please visit: http://go.usa.gov/5Jqx

Attend one of the five workshops to learn the details of the master planning process and provide your input to the master plan vision for future land use and management along the shorelines of Bull Shoals Lake. An informational video will be shown continuously throughout each workshop; following which, staff will be available to answer questions. Your input will help define the Bull Shoals Lake Master Plan Update scheduled for public review in the summer of 2015.

Comments should be submitted by September 30 to:
Dana Coburn, Chief, Environmental Branch,
USACE, Little Rock District, P.O. Box 867, Little Rock, AR 72203
Fax: (501) 324-5605, Email: CESWL-BSMasterPlan@usace.army.mil

Appendix D Scoping Workshop Materials

Scoping Fact Sheet Comment Card PowerPoint Presentation (agency meeting only)

Bull Shoals Lake Master Plan Revision

The Army Corps of Engineers, Little Rock District, is revising the Bull Shoals Lake Master plan. The master plan guides the management of the government-owned and leased lands around the lake. The Master plan affects future management of natural resources and recreational opportunities to ensure the sustainability of Bull Shoals Lake.

The master plan revision will set the stage for a later update of the Shoreline Management Plan.

This is your opportunity to let the Corps know how you would like the lake to be managed for the future.

The planning process will include an analysis of potential effects on the natural and social environment, including fish and wildlife, recreational opportunities, economics, land use, cultural and historic resources, aesthetics, and public health and safety.



About Bull Shoals Lake

The Bull Shoals Lake project on the White River is located within Southern Missouri (Taney and Ozark counties) and Northern Arkansas (Boone, Marion, and Baxter counties) and was authorized by the Flood Control Act of June 28, 1938. The lake is about 104,640 acres of land and water with 957 miles of boundary line. The lake provides many recreational opportunities, along with fish and wildlife habitat.

For More Information Visit Our Website at:

http://www.swl.usace.army.mil/ Missions/Planning/BullShoalsLake MasterPlanRevision.aspx

During high water events and flood periods, Bull Shoals Lake is operated in conjunction with other lakes in the White River Basin to prevent flood damage along the White and lower Mississippi Rivers. The dam also generates hydropower electricity.

What is a master plan?

A master plan is the guidance document that describes how the resources of the lake will be managed in the future and provides the vision for how the lake should look in the future. The master plan does not address the details of how and where shoreline use permits may be issued, however, it does set the stage for implementation of the shoreline management program. After the master plan is revised, the operational management plan and shoreline management plan would be revised to be consistent with the goals identified in the master plan.

Development of the revised master plan will include consideration of:

- Regional and ecosystem needs
- Public interests and desires

The Bull Shoals Lake Master Plan Update main objectives are:

- Conserve the resources of the lake within the current policies and guidelines of the Corps of Engineers
- Accommodate current and projected use patterns with maximum efficiency
- Identify and protect cultural and natural resources
- Attract maximum participation by the general public and local government



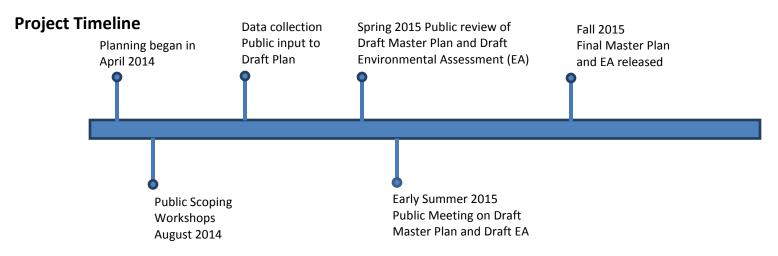
Why Update the Bull Shoals Lake Master Plan?

The current Bull Shoals Lake Master Plan was developed more than 30 years ago and is outdated. The master plan revision will classify the government lands around the lake based on environmental and socioeconomic considerations, public input, and an evaluation of past, present, and forecasted trends.

Lands may be classified into one of these categories:

- Project Operations: lands required for the dam, spillway, offices, and other areas used solely for the operation of the reservoir.
- **High Density Recreation**: lands acquired and designated for use as parks or other areas for intensive recreational activities by the visiting public. New private floating facilities would not be allowed in these areas.
- **Environmentally Sensitive Areas**: lands designated for areas where scientific, ecological, cultural, or aesthetic features have been identified. These areas are managed to protect environmental resources.
- **Multiple Resource Management Lands**: This classification allows for the designation of a predominant use with the understanding that other compatible uses may also occur on these lands; these additional uses may include:
 - Low Density Recreation: lands classified for use for activities such as hiking trails, primitive camping, limited lake access points, and other similar activities by the visiting public. New private floating facilities may be permitted in these areas in accordance with the shoreline management plan.
 - Wildlife Management: lands allocated as habitat for fish and wildlife, and are generally open for hunting and fishing.
 - Future/Inactive Recreation Areas: Lands intended for recreation, but which were never developed or have been closed.
 - Vegetative Management: Lands designated for stewardship of forest, prairie, and other native vegetative cover.
- Water Surface: For those projects that administer a surface water zoning program, this will be included in the Master plan revision process.
 - **Restricted:** Water areas restricted for project operations, safety, and security purposes.
 - **Designated No-Wake**: To protect environmentally sensitive shoreline areas, recreational water access areas from disturbance, and for public safety.
 - **Fish and Wildlife Sanctuary**: Annual or seasonal restrictions on areas to protect fish and wildlife species during periods of migrations, resting, feeding, nesting, and/or spawning.
 - Open Recreation: Those waters available for year round or seasonal water-based recreational use.

These land and water classifications are established in the master plan and will guide future updates to the operation management plan and shoreline management plan, which implements the master plan.



Bull Shoals Lake Master Plan Revision and Environmental Assessment



Please use this form to respond to the following three questions that will be asked in this workshop. You may also use this form to provide additional comments about how you would like to see the Bull Shoals Lake Master Plan revised or on the issues that should be studied before a decision is made on Master Plan revisions.

Feel free to take an extra form and send it back by September 30, 2014, to USACE at the addresses below.

Your Name/Organization:							
Address:						_	
						_	
E-mail:			Phone:			_	
How would yo	ou like to see Bu	ıll Shoals Lak	ke in 20 years	?			
What about B	Bull Shoals Lake	is most impo	ortant to you?	What is the	least important to you?		
-							
What changes	s, if any, would	you like to se	ee at the lake	?			
					at should be studied:		
						_	
	•		• •		ttention to: Dana Coburn, Ch .O. Box 867, Little Rock, AR		
	Fax: (501	l) 324-5605, Em	ail: <u>CESWL-BSM</u>	asterPlan@usace	e.army.mil		
		Websit	e: http://go.usa.	gov/5hGF			
Written c	comments must be	postmarked, e-ı	mailed, faxed, or	otherwise subm	itted by September 30, 201	4.	
Age	18 – 29	30 – 40	41 – 50	51 – 64	65 and older		
(optional)							

	Postage Required
Dana Coburn, Chief	
Environmental Branch, Planning and Environmental	
Little Rock District, U.S. Army Corps of Engineers	
P.O. Box 867	
Little Rock, AR 72203	

Tape ends before mailing

Bull Shoals Lake Master Plan Update





Master Plan Update Vision Statement

"Conserve the natural, cultural, and community resources in a sustainable manner to provide benefits for future generations."





Bull Shoals Lake Operation

- Flood Risk Management
- Hydroelectric Power
- Water Supply
- Fish and Wildlife
- Recreation



Overview

- 821 miles of shoreline (top of conservation pool)
- 56,388 acres of public land surrounds lake
- 22 developed parks, 12 managed by USACE
- 9 Corps campgrounds with 400 campsites
- 6 swim beaches
- 12 public marinas
- Numerous adjacent resorts
 - Resorts, Cabins & Cottages
 - Many struggling financially



Tourism and Economy

- The region draws tourists from throughout the Midwest and around the country
 - Approximately 2.6 million visitors annually
 - \$92.4 Million in visitor spending within 30 miles of Bull Shoals Lake
 - \$40.2 Million in sales within 30 miles of Bull Shoals Lake



What is a Master Plan?

- A guidance document that
 - describes how the resources of the lake will be managed, and
 - provides a vision for how the lake should look in the future



Why Update?

- Current master plan was developed in 1975
- Visitation and resource demands are greater than predicted
- Bull Shoals Lake is now a national tourist destination
- Recreational services continue to grow
- To align with current Corps policies/regulations
- Use of new technology and maps for greater accuracy and efficiency
- Respond to changing land usage
- Balance resources with partner and stakeholder interests
- Proactively prepare for resource demands from off-lake influences
- Sustainably manage the lake's resources for future generations

The Master Plan...

- Plans for visitors
- Manages natural resources
- Designates Land Uses



Land Classification

- Project Operations
- High Density Recreation
- Environmentally Sensitive Areas
- Multiple Resource Management Lands
- Water Surface



Land Classification

- Multiple Resource Management Lands may include:
 - Low Density Recreation
 - Wildlife Management
 - Future/Inactive Recreation Areas
 - Vegetative Management





Land Classification

- Water Surface may include:
 - Restricted
 - Designated No-Wake
 - Fish and Wildlife Sanctuary
 - Open Recreation



Planning and Management

Master Plan
Guidance
and Vision

Operational Management Plan (OMP)

Detailed Management and Administrative Functions

OMP Appendices

Shoreline Management Plan (SMP)

Implementation and Rules

We Want Your Input

- This is your opportunity to let USACE know how you would like the lake to be managed in the future!
- Watch for future opportunities to comment as the draft plan is developed.



We Want Your Input

 Comments may be submitted via mail, email, fax or the project website with attention to: Dana Coburn, Chief, Environmental Branch, Planning and Environmental, USACE, Little Rock District, P.O. Box 867, Little Rock, AR 72203

Fax: (501) 324-5605

Email: CESWL-BSMasterPlan@usace.army.mil

Website:

http://www.swl.usace.army.mil/Missions/Planning/BullShoalsLake
MasterPlanRevision.aspx

 Written comments must be postmarked, e-mailed, faxed, or otherwise submitted by September 30, 2014

Questions and Answers

Thank You!

For More Information Contact:

Tony Porter, Acting Chief, Environmental Branch,
Planning and Environmental,
USACE, Little Rock District

P.O. Box 867

Little Rock, AR 72203

Email: Tony.Porter@usace.army.mil



How to Comment

Comments are due by September 30, 2014

Please return your comment sheet in the comment box by the registration table before leaving

OR

Mail, email, or fax comments to:
Dana Coburn, Chief,
Environmental Branch,
Planning and Environmental,
USACE, Little Rock District
P.O. Box 867
Little Rock, AR 72203

Fax: (501) 324-5605

Email: CESWL-BSMasterPlan@usace.army.mil

For more information: http://go.usa.gov/5hGF

Comments must be postmarked, e-mailed, faxed, or hand delivered by September 30, 2014



Bull Shoals Lake Master Plan Environmental Assessment

The Little Rock District is proposing to update the Bull Shoals Lake Master Plan.

The District will prepare an Environmental Assessment (EA) to evaluate the potential environmental and social effects of proposed changes to the Master Plan.


Your input is important!

Your feedback will help shape the vision for Bull Shoals Lake in the future.

Please let us know:

How would you like to see Bull Shoals Lake in 20 years? What about Bull Shoals Lake is most important to you? What changes, if any, would you like to see at the lake?





Why Revise the Master Plan?

- The current Plan was developed in 1975
- Visitation and resource demands are greater than predicted
- Bull Shoals Lake is now a national tourist destination
- Recreational services continue to grow
- To align with current Corps policies/regulations
- Use of new technology and maps for greater accuracy and efficiency
- Respond to changing land usage
- Balance resources with partner and stakeholder interests
- Proactively prepare for resource demands from offlake influences
- Sustainably manage the lake's resources for future generations





Issues Potentially Evaluated in the Environmental Assessment

- Land Use
- Recreational Facilities
- Visual and Aesthetic Impacts
- Fish and Wildlife
- Threatened and Endangered Species
- Cultural and Historic Resources
- Economic Development
- Public Safety
- Water Supply
- Flood Risk Management
- Water Quality

Please comment on these or other issues that should be considered in the environmental assessment








Operational Management Plan (OMP)

Detailed Management and Administrative Functions



OMP Appendices

Shoreline Management Plan (SMP)

Implementation and Rules

Bull Shoals Lake Master Plan Revision Timeline



Planning
began in
April 2014

Data Collection
and Public input
to Draft Plan

Summer 2015
Public review of Draft Master
Plan and Draft Environmental
Assessment (EA)

Fall 2015
Final Master Plan
and EA released

August 2014


Agency and Public


Scoping Workshops


Summer 2015

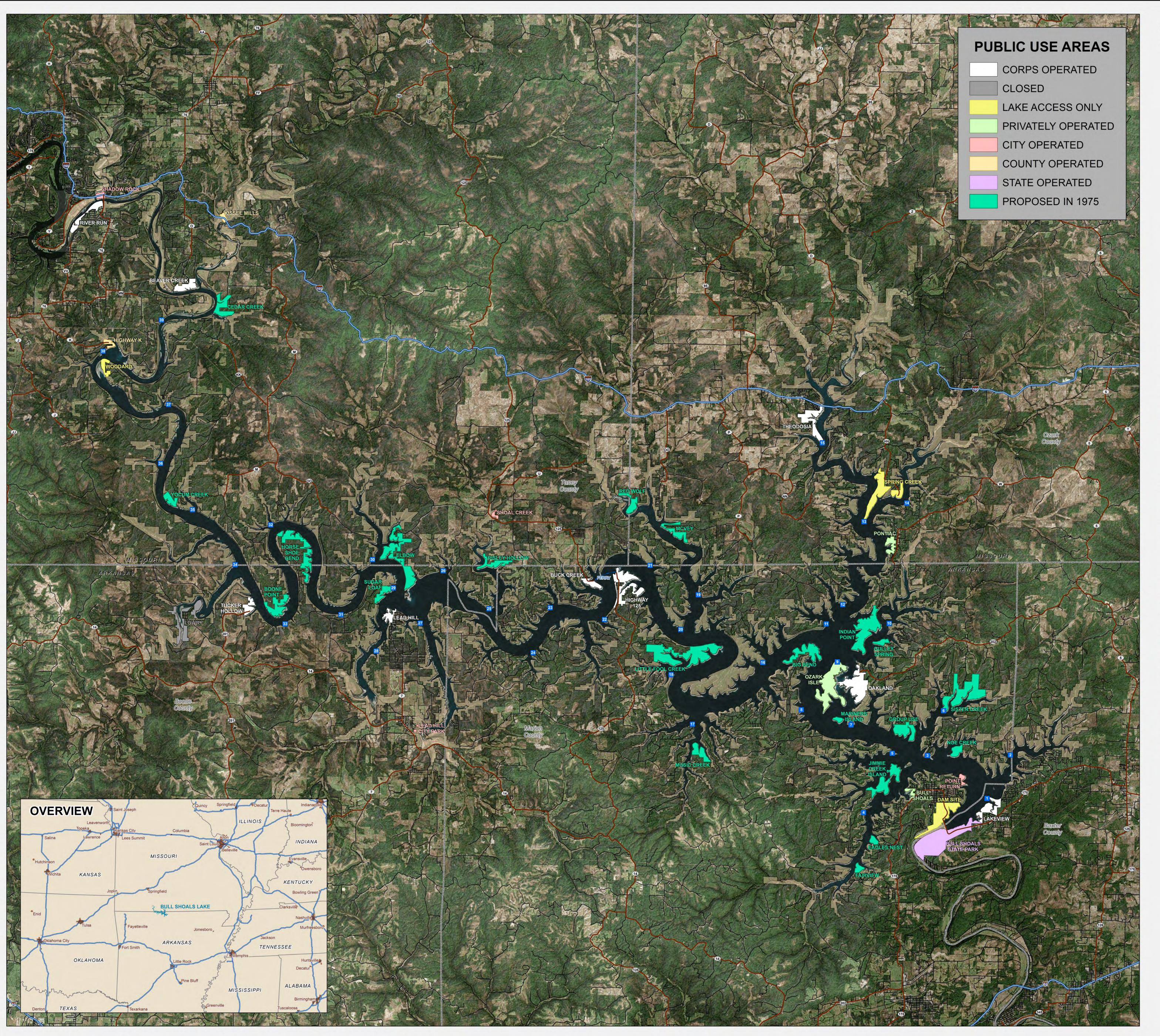
Public Meeting on Draft

Master Plan and Draft EA









BULL SHOALS LAKE RECREATION AREAS



NAME OPERATED BY BEAVER CREEK PARK CORPS OPERATED 128 BIG BEND PARK - FUTURE PROPOSED IN 1975 221 BOONE POINT PARK- FUTURE PROPOSED IN 1975 190 BUCK CREEK PARK CORPS OPERATED 80 BULL SHOALS PARK PRIVATELY OPERATED 37
BIG BEND PARK - FUTURE PROPOSED IN 1975 221 BOONE POINT PARK - FUTURE PROPOSED IN 1975 190 BUCK CREEK PARK CORPS OPERATED 80 BULL SHOALS PARK PRIVATELY OPERATED 37
BOONE POINT PARK- FUTURE PROPOSED IN 1975 190 BUCK CREEK PARK CORPS OPERATED 80 BULL SHOALS PARK PRIVATELY OPERATED 37
BUCK CREEK PARK CORPS OPERATED 80 BULL SHOALS PARK PRIVATELY OPERATED 37
BULL SHOALS PARK PRIVATELY OPERATED 37
BULL SHOALS STATE PARK STATE OPERATED 710
CEDAR CREEK PARK- FUTURE PROPOSED IN 1975 171
DAM SITE PARK LAKE ACCESS ONLY 312
EAGLES NEST PARK - FUTURE PROPOSED IN 1975 42
ELBOW PARK - FUTURE PROPOSED IN 1975 434
FAIRVIEW PARK - FUTURE PROPOSED IN 1975 45
GROUP USE PARK- FUTURE PROPOSED IN 1975 185
GULLEY SPRING PARK-FUTURE PROPOSED IN 1975 49
HIGHWAY 125 PARK CORPS OPERATED 346
HIGHWAY K PARK COUNTY OPERATED 40
HORSE SHOE BEND PARK - FUTURE PROPOSED IN 1975 307
INDIAN POINT PARK- FUTURE PROPOSED IN 1975 415
JIMMIE CREEK ISLAND PARK - FUTURE PROPOSED IN 1975 248
KISSEE MILLS PARK COUNTY OPERATED 31
LAKEVIEW PARK CORPS OPERATED 182
LEAD HILL CITY PARK CITY OPERATED 7
LEAD HILL PARK CORPS OPERATED 74
LITTLE FOOL CREEK PARK - FUTURE PROPOSED IN 1975 638
LOWRY PARK CLOSED 269
MARINERS ISLAND PARK-FUTURE PROPOSED IN 1975 29
MCVEY PARK-FUTURE PROPOSED IN 1975 120
MUSIC CREEK PARK - FUTURE PROPOSED IN 1975 121
NOE CREEK PARK-FUTURE PROPOSED IN 1975 73
OAKLAND PARK CORPS OPERATED 380
OZARK ISLE PARK PRIVATELY OPERATED 462
POINT RETURN PARK CITY OPERATED 31
PONTIAC PARK PRIVATELY OPERATED 86
RED WOLF PARK- FUTURE PROPOSED IN 1975 104
RISLEY HOLLOW PARK- FUTURE PROPOSED IN 1975 119
RIVER RUN PARK CORPS OPERATED 137
SHADOW ROCK PARK CITY OPERATED 40
SHOAL CREEK PARK CITY OPERATED 22
SISTER CREEK PARK- FUTURE PROPOSED IN 1975 502
SPRING CREEK PARK LAKE ACCESS ONLY 332
SUGAR LOAF PARK - FUTURE PROPOSED IN 1975 99
THEODOSIA PARK CORPS OPERATED 241
TUCKER HOLLOW PARK CORPS OPERATED 94
WOODARD PARK LAKE ACCESS ONLY 61
YOCUM CREEK PARK-FUTURE PROPOSED IN 1975 82

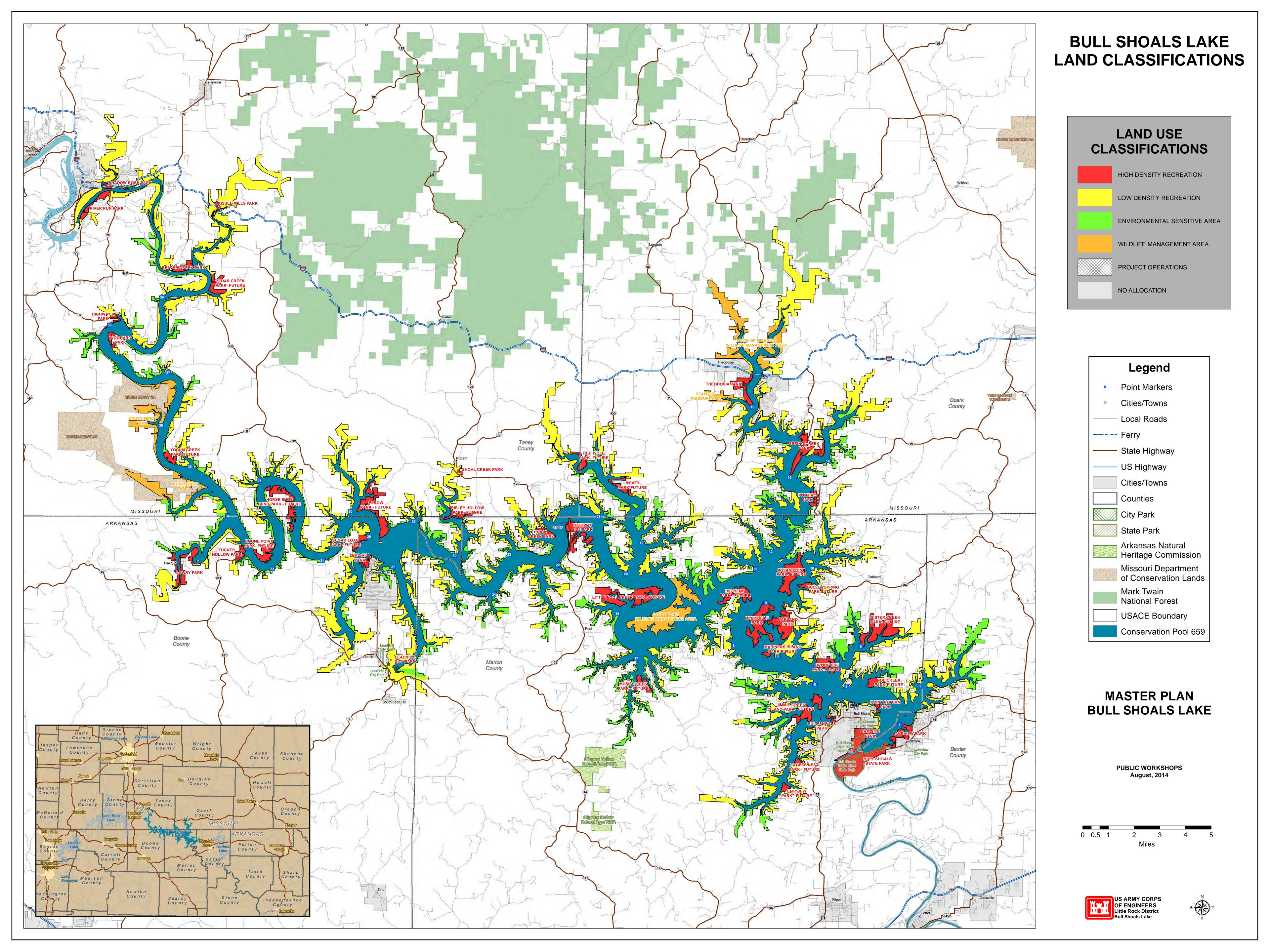
MASTER PLAN BULL SHOALS LAKE

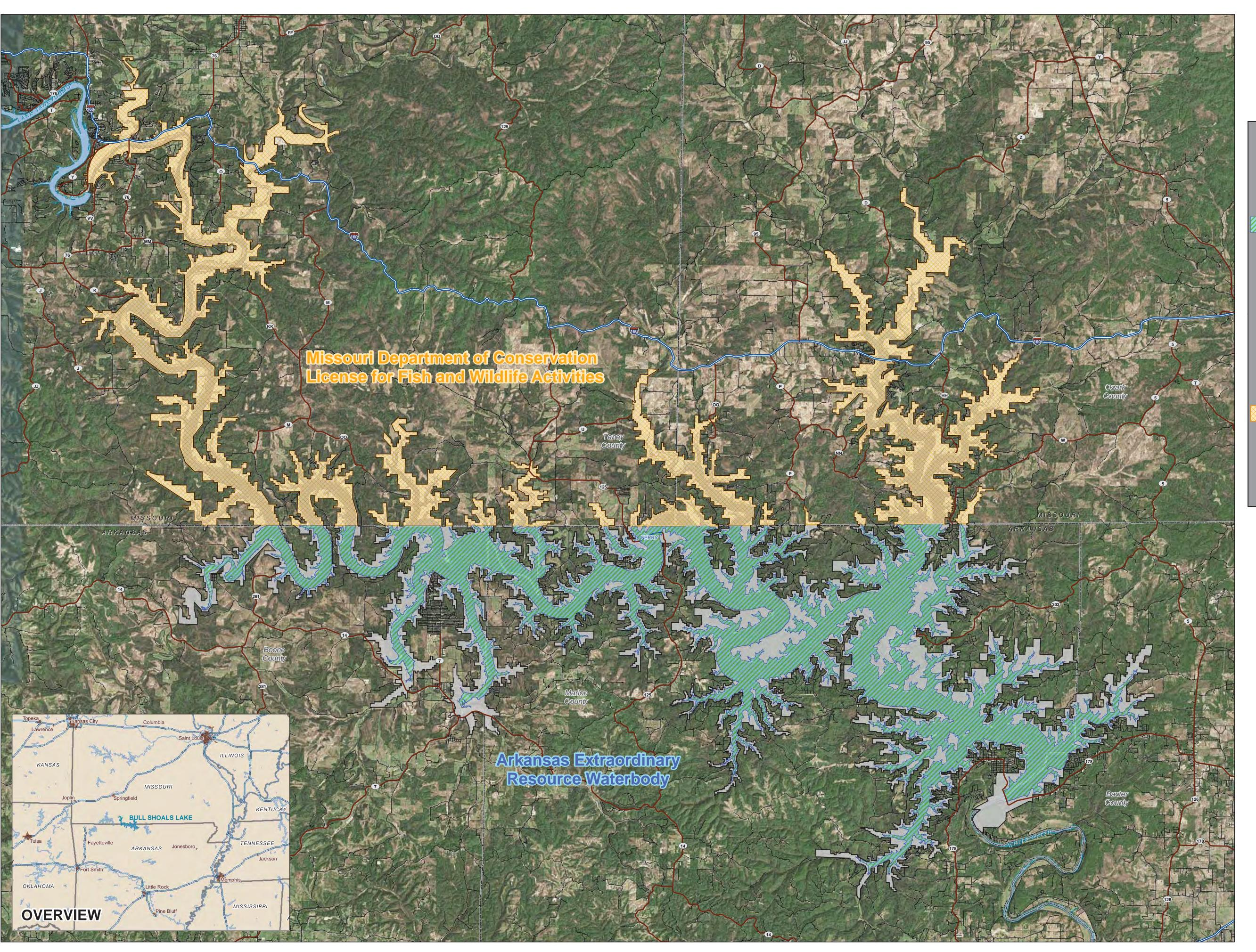
Imagery Date: 2010/2011

Miles
0 2.5 5









BULL SHOALS LAKE

LAND AND WATER STATE DESIGNATIONS AND USES



Designated by the Arkansas Pollution
Control and Ecology Commission
Extraordinary Resource Water:
This beneficial use is a combination of the chemical, physical, and biological characteristics of a waterbody and its watershed which is characterized by scenic beauty, aesthetics, scientific values, broad scope recreation potential, and intangible social values.

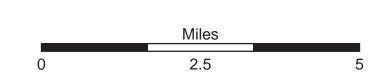
Missouri Department of Conservation License for Fish and Wildlife Activities

The license grants Missouri Department of Conservation non-exclusive use of lands and waters for fish and wildlife activities. For example uses may include: planting harvesting vegetation for wildlife purpose, stocking fish, habitat development, etc...

Legend Local Roads Ferry State Highway US Highway Counties USACE Boundary Arkansas Extraordinary Resource Waterbody Missouri Department of Conservation License for Fish and Wildlife Activities

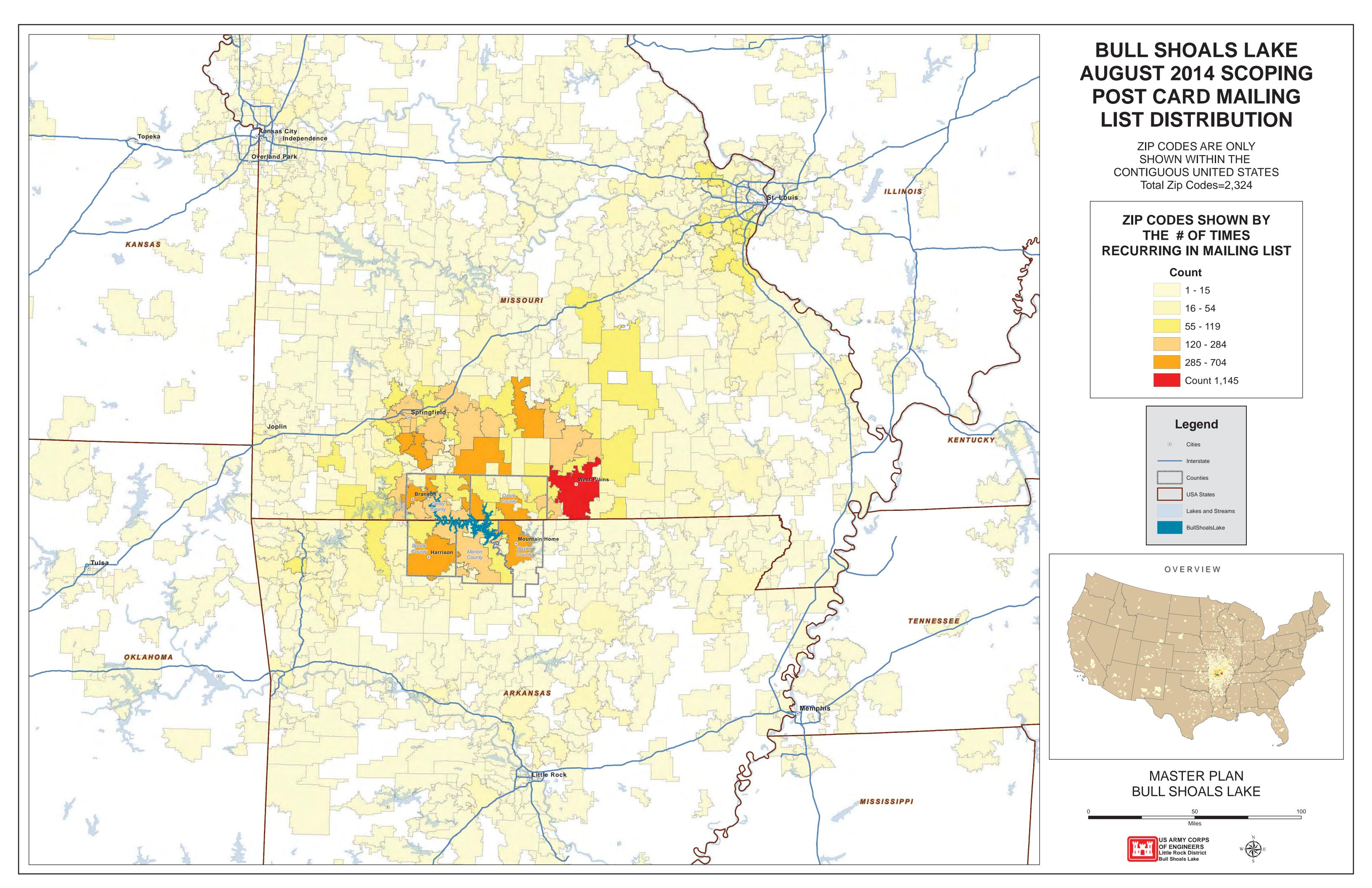
MASTER PLAN BULL SHOALS LAKE

Imagery Date: 2010/2011









Appendix F Public Scoping Comments



Please use this form to respond to the following three questions that will be asked in this workshop. You may also use this form to provide additional comments about how you would like to see the Bull Shoals Lake Master Plan revised or on the issues that should be studied before a decision is made on Master Plan revisions.

Privacy Act of 1974, 5 U.S.C. § 552a

1 port	lable (10	I by a	and i	- BO G	early but for	
mu'll	world le	to for.	The can	pyron.	de til seope	-
			·	· · · · · · · · · · · · · · · · · · ·		
What about Bu	ill Shoals Lake	is most impo	rtant to you?	What is the I	east important to you?	
Campi	g coul	sanch	hungs	. The y	singer falls t	5
	**	141 1				
wnat cnanges,	, if any, would y	you like to se	e at the lake?	?		
wnat cnanges,	, if any, would y	you like to se	e at the lake			
vnat cnanges,	, if any, would y	you like to se	e at the lake?			
					at should be studied:	
		Master Plan R		oout issues th	at should be studied:	
	iments on the I	Master Plan R	Revision or ab	out issues th	at should be studied:	
	iments on the I	Master Plan R	Revision or ab	out issues th	at should be studied:	1 4 14 4
	iments on the I	Master Plan R	Revision or ab	out issues th	at should be studied:	Town Market
Additional com	ments on the l	Master Plan P mest and () and) Sa all go	Revision or ab	out issues the	they be a payed that co	1. A.
Additional con	ments on the I	Master Plan F	Revision or ab	out issues the state of the sta	tention to: Dana Coburn, Chief, O. Box 867, Little Rock, AR 7220	3.
Additional con	ments on the land of the second of the secon	Master Plan R	Revision or ab	out issues the state of the sta	tention to: Dana Coburn, Chief, O. Box 867, Little Rock, AR 7220	3.
dditional con	ments on the land of the second of the secon	Master Plan F	Revision or ab	website with at Rock District, P. sterPlan@usace	tention to: Dana Coburn, Chief, O. Box 867, Little Rock, AR 7220	3.
Comments n	nay be submitted v Branch, Planning a	Master Plan F	Revision or ab	website with at Rock District, P. sterPlan@usace	tention to: Dana Coburn, Chief, O. Box 867, Little Rock, AR 7220	3.
Additional com	nay be submitted v Branch, Planning a	Master Plan F	Revision or ab	website with at Rock District, P. sterPlan@usace	tention to: Dana Coburn, Chief, O. Box 867, Little Rock, AR 7220	3.3.



Please use this form to respond to the following three questions that will be asked in this workshop. You may also use this form to provide additional comments about how you would like to see the Bull Shoals Lake Master Plan revised or on the issues that should be studied before a decision is made on Master Plan revisions.

Privac	y Act	of 19	74, 5	U.S.	C. § 552a
How would you	like to see Bu	1.		, , , , , , , , , , , , , , , , , , , ,	hing & boating
What about Bul					east important to you?
Least: 7h	AT the	parksy	Lake an	e NOT t	akeneave of
	if any, would <u>Ai 117 Ai 11</u> 111 ps M A	ed sope	ned!	r_ rked-Pw	troled it pesessal
				,	at should be studied:
Allow diti	EN VOLA	MATEE'S	to hel	n main	tain. They ARE
14/11/19					
Comménts ma	ranch, Planning	and Environmen	tal, USACE, Little		tention to: Dana Coburn, Chief, O. Box 867, Little Rock, AR 72203.
	(5.5.	•	: http://go.usa.g		,
Written con	nments must be	postmarked, e-r	nailed, faxed, or	otherwise subm	itted by September 30, 2014.
Age (optional)	18 – 29	30 – 40	41 – 50	51 – 64	65 and older



Please use this form to respond to the following three questions that will be asked in this workshop. You may also use this form to provide additional comments about how you would like to see the Bull Shoals Lake Master Plan revised or on the issues that should be studied before a decision is made on Master Plan revisions.

riva -	СУ	Αc.	٠.		¬, 、	<i>,</i>	í		
tow would besmiss									itusol as żhirhw
What about the co regulat	2 N S PK	lection	of the	Cons	z - ż	growth	with ken	entor	ced
. The description of the second									
What chang	jes, if a	ıy, would Ken	you like to	see at th	ne lake?_	Dam.	site	þask	need
Nhat chang to be	70	Ken c	case o	<i>f</i>					
What change to be Additional of the language	:ommer	tş on the,	Master Pla	n Revisio	on or abou	it issues th	at shoul	d be stuc	lied:
What chang	:ommer	ts on the	Master Pla	n Revisio	on or abou	it issues th	at shoul	d be stuc	lied:
Additional of Needs	comments K.	e submitted h, Planning	Master Pla	in Revision Me 10	e project w	it issues the	at shoul Ma Need	d be studied to be	lied:



Please use this form to respond to the following three questions that will be asked in this workshop. You may also use this form to provide additional comments about how you would like to see the Bull Shoals Lake Master Plan revised or on the issues that should be studied before a decision is made on Master Plan revisions.

Feel free to take an extra form and send it back by September 30, 2014, to USACE at the addresses below.

Privacy Act of 1974, 5 U.S.C. § 552a

	u like to see Bu				cleanliness and large
	d and o peace				greas need to be me
and controlle				ivate compe	
47.0	<u> </u>				
					
		is most impo	ortant to you?	What is the i	least important to you? _
on Bass Fish		Lie			
	developed 13ean		(.)		
Protected 5	phoreline for wi	1101176/6170	Narching.		
· · · · · · · · · · · · · · · · · · ·			-		
What changes	, if any, would	vou like to se	a at the lake	2	
venue changes	, ii aliy, would	you like to se	c at the lake	·	
				<u></u>	
	_			<u> </u>	
Additional con	nments on the	Master Plan I	Revision or al	oout issues th	at should be studied:
				<i></i>	
				<i>)</i>	
					<u> </u>
Comments r	nav be submitted	via mail. email. 1	ax or the projec	t website with at	ttention to: Dana Coburn, Chief
	•	•	• •		.O. Box 867, Little Rock, AR 722
				asterPlan@usace	
	, , , , , , , , , , , , , , , , , , ,		: http://go.usa.		The state of the s
				-	
Written co	omments must be	postmarked, e-r	nailed, faxed, or	otherwise subm	nitted by September 30, 2014.
_					
Age	18 – 29	30 – 40	41 – 50	51 – 64	65 and older
	x-7				
optional)	(V)				



Please use this form to respond to the following three questions that will be asked in this workshop. You may also use this form to provide additional comments about how you would like to see the Bull Shoals Lake Master Plan revised or on the issues that should be studied before a decision is made on Master Plan revisions.

Your Na Address	vacy <i>F</i>	Act of	1974	, 5 U.S	S.C. § 552	2a
E-mail:						
	!!! to D.	.II Chaala I al	ra in 20 vanu	2		
	u like to see Bu ト Pristall)				PORTINITIES	
	I KISTIAU I	6/ 2/////	170708 0-007-0	47.44.77		
			,			
What about Bi	ull Shoals Lake	is most impo	ortant to you?	What is the le	east important to you? _	
					NAUKING/HIKING PATH	5
						· · · · · · · · · · · · · · · · · · ·
1/16/16	s 15 No L	EAST IMPOR	RTANT			
-				* *** · · · · · · · · · · · · · · · · ·		
	, if any, would			?		
	RESTRICT 1			A .		
BE MORE L	DEL EDMING T	D KESORT	Y MARINA	UWNERS		
					nt should be studied:	
WE WOULD	LIKE TO	SEE A LOI	N DENSIFY	PLAN / HAT	ALLOWS FOR SOM	E
MOWING O	F CORP PROP	BLTY ALDNO	WITT GON) Maless TO	Doers + EASY	
AVAIL A BIL	ITY OF DOC	E PERMIT				
	Branch, Planning	and Environmen	ntal, USACE, Little		ention to: Dana Coburn, Chie D. Box 867, Little Rock, AR 72 army.mil	
	•	Website	e: http://go.usa.	gov/5hGF		
Written co	omments must be				tted by September 30, 2014.	
Age (optional)	18 – 29	30 – 40	41-50	51 – 64	65 and older	



Please use this form to respond to the following three questions that will be asked in this workshop. You may also use this form to provide additional comments about how you would like to see the Bull Shoals Lake Master Plan revised or on the issues that should be studied before a decision is made on Master Plan revisions.

Privacy Act of 1974, 5 U.S.C. § 552a
Addres
E-mail
How would you like to see Bull Shoals Lake in 20 years? Quarter, NATURAL AND CLEAN
What about Bull Shoals Lake is most important to you? What is the least important to you?
VEHELLES, INCLUDENCY ATU'S, OFF CORPS LAND - PARTICULARLY ALL BUT
HIGH DENSITY RECREATION DESIGNATED AREAS
What changes, if any, would you like to see at the lake? RECLASSIFY JIMMY CREEK - FUTURE
PANL AS ENVIRONMENTALLY SENATINE OR WELDLEFE MANAGEMENT AREA - ONLY ACCESS
IS BY PAINATE ROAD THROUGH 3+ MILES OF GARNISON FAMILY PROPERTY. THE LAND ON ESTHE
SIDE OF THE ACCESS ROAD IS REFECTIVELY A PRIVATE WMA AND WILL MUST LIKELY BE PLACED IN A CONSERVANCY. ALL OF THE CURRENT ENVIRONMENTALLY SENASAIVE Additional comments on the Master Plan Revision or about issues that should be studied:
DEST CNATIONS IN THE IMMEDIATE AREA SHOULD REMAIN AS SUCH OR RECUSSIFIED
As WMA
Comments may be submitted via mail, email, fax or the project website with attention to: Dana Coburn, Chief, Environmental Branch, Planning and Environmental, USACE, Little Rock District, P.O. Box 867, Little Rock, AR 72203. Fax: (501) 324-5605, Email: <u>CESWL-BSMasterPlan@usace.army.mil</u>
Website: http://go.usa.gov/5hGF
Written comments must be postmarked, e-mailed, faxed, or otherwise submitted by September 30, 2014.
Age 18 – 29 30 – 40 41 – 50 51 – 64 65 and older (optional)



Please use this form to respond to the following three questions that will be asked in this workshop. You may also use this form to provide additional comments about how you would like to see the Bull Shoals Lake Master Plan revised or on the issues that should be studied before a decision is made on Master Plan revisions.

Your Nat Pr Address:	ivacy A	Act of	f 1974	I, 5 U.	S.C. §	552a
E-mail:						
How would you	u like to see Bu SHOA€	ll Shoals Lak ニョントラ	te in 20 years $\cup S \in$? <u>A</u> CL	EQN LAKE	E By
					east important to	
What changes,	, if any, would y	vou like to se イフロ ピロ	ee at the lake	CHONE MENTOLY	USE CLASI SENSITIV	FICATION P
Additional com	nments on the N	laster Plan I	Revision or al	out issues tha	t should be studi	ed:
				j		
Environmental	Branch, Planning a Fax: (501)	nd Environmen 324-5605, Em Website	tal, USACE, Little ail: <u>CESWL-BSMa</u> e: http://go.usa.	e Rock District, P.0 asterPlan@usace. gov/5hGF	ention to: Dana Cobu D. Box 867, Little Rock army.mil tted by September 30	k, AR 72203.
Age (optional)	18 – 29	30 – 40	41 – 50	51 – 64	65 and older	



Please use this form to respond to the following three questions that will be asked in this workshop. You may also use this form to provide additional comments about how you would like to see the Bull Shoals Lake Master Plan revised or on the issues that should be studied before a decision is made on Master Plan revisions.

Your Na Prince Address	vacy <i>F</i>	Act of	1974	I, 5 U	.S.C. § 552a
E-mail: How would you and production	u like to see Bu ve that it	ill Shoals Lak	e in 20 years	er as the	night pecreational
Office trail	ber of the s around on the Co	e trail Do Norfork la orps of Eng	ital tean ke, I wa g. popert	a that air and like - y that s	east important to you? Is in the main tenance to see ATV:s corrounds Builshools of boot engine that
L What changes Simmy Cree environme rea and w	i, if any, would le that Den intelly sens le are corr	you like to se sify Recre itive area entry cons	ee at the lake a hond as our far oidering pla	? (i) c would ea Reck nity owns wing it in	
Lan concentration	Digh trade may be submitted of Branch, Planning a	of the lo "Lake of "Lake of via mail, email, for and Environmen	A Plan She Oz ax or the projectal, USACE, Littl	recreation	tention to: Dana Coburn, Chief, O. Box 867, Little Rock, AR 72203.
Written co Age (optional)	omments must be		e: http://go.usa. mailed, faxed, or 41 – 50		itted by September 30, 2014. 65 and older
(ab)				\bigcirc	



Please use this form to respond to the following three questions that will be asked in this workshop. You may also use this form to provide additional comments about how you would like to see the Bull Shoals Lake Master Plan revised or on the issues that should be studied before a decision is made on Master Plan revisions.

Your Nar	tra form and send	it back by Septer	mber 30, 2014, to f 197	USACE at the addr	esses below.	\$ 552
Address:	vacy i		. 101	1, 0		3 002
How would you The Fall for The f	like to see Bu	II Shoals Lak	te in 20 years Viable Central A	? <u>Iwo</u> Clean Prk.	Uld like Source	for water
	guality-	off in	t importo	What is the I	Shore Line	to you? Man eg mi
What changes, i	f any, would y	ou like to se	ee at the lake	?		
Additional comm	nents on the N	1aster Plan I	Revision or at	oout issues th	at should be st	udied:
Environmental B	ranch, Planning a Fax: (501)	nd Environmen 324-5605, Em Website	tal, USACE, Little ail: <u>CESWL-BSMa</u> e: http://go.usa.	e Rock District, P asterPlan@usace gov/5hGF	tention to: Dana C O. Box 867, Little I army.mil itted by Septembe	Rock, AR 72203.
Age (optional)	18 – 29	30 – 40	41-50	51 – 64	65 and older	



Please use this form to respond to the following three questions that will be asked in this workshop. You may also use this form to provide additional comments about how you would like to see the Bull Shoals Lake Master Plan revised or on the issues that should be studied before a decision is made on Master Plan revisions.

Your Na Priv	vacy A	Act of	1974	, 5 U.S	S.C. § 552a
E-mail:					
How would you Look of t Surrounde	u like to see Bu h < w / Ld	•	ke in 20 years	S ELIK	r the
# Huntin	5 FISLIA	٠,			east important to you?
What changes,	if any, would 	-		?	
Additional com	ments on the	Master Plan	Revision or a	bout issues tha	at should be studied:
					
			•		
				·	
Environmental	Branch, Planning Fax: (501	and Environmen l) 324-5605, Em Websit e	ntal, USACE, Littl ail: <u>CESWL-BSM</u> e: http://go.usa.	e Rock District, P. asterPlan@usace gov/5hGF	tention to: Dana Coburn, Chief, O. Box 867, Little Rock, AR 72203. .army.mil itted by September 30, 2014.
Age (optional)	18 – 29	30 – 40	41-50	51 – 64	65 and older



Please use this form to respond to the following three questions that will be asked in this workshop. You may also use this form to provide additional comments about how you would like to see the Bull Shoals Lake Master Plan revised or on the issues that should be studied before a decision is made on Master Plan revisions.

Your Nar	ivacy A	Act of	1974	., 5 U <u>.</u>	S.C. § 552
Address:					
E-mail:					
How would yo	u like to see Ri	uli Shoale I al	re in 20 vears	3 The som	el asit Es mon. Di
					areas lebe rue hav
pere.	Y		/		
		· · · · · · · · · · · · · · · · · · ·			
What about Bi	uli Shoals Lake	is most impo	ortant to you?	What is the l	east important to you?
Doaling	, camper	rg, will	alefe te	w peapelo	
I don't	rane a le	ast land	watent.		· · · · · · · · · · · · · · · · · · ·
			m ngalagas	<u> </u>	
		-	· · · · · · · · · · · · · · · · · · ·	 	
What changes	, if any, would	you like to se	ee at the lake	?On ano	

Additional con	nments on the	Master Plan I	Revision or al	oout issues th	at should be studied:
0	0000			- /	
I wow	Od leke	10 mace	about i		

Comments r	may be submitted	via mail, email, i	fax or the projec	t website with at	ention to: Dana Coburn, Chief,
	Branch, Planning	and Environmen	ntal, USACE, Little	e Rock District, P.	O. Box 867, Little Rock, AR 7220
	Fax: (50:	1) 324-5605, Em	ail: <u>CESWL-BSM</u>	aster Plan@usace	army.mil
		Website	e: http://go.usa.	gov/5hGF	
Written co	omments must be	postmarked, e-r	mailed, faxed, or	otherwise submi	tted by September 30, 2014.
Δαο	18 – 29	30 – 40	41 – 50	51 – 64	65 and older
Age (optional)	10-29	30 - 40	41-30	31-64	os anu oluer
/- F	\bigcirc			\bigcirc	



Please use this form to respond to the following three questions that will be asked in this workshop. You may also use this form to provide additional comments about how you would like to see the Bull Shoals Lake Master Plan revised or on the issues that should be studied before a decision is made on Master Plan revisions.

Feel free to take an extra form and send it back by September 30, 2014, to USACE at the addresses below. vacy Act of 1974, 5 U.S.C. § 552a Address: E-mail: How would you like to see Bull Shoals Lake in 20 years? What about Bull Shoals Lake is most important to you? What is the least important to you? _____ MOST NOT LIKE CAKE OZARKSK(TURN INTO) What changes, if any, would you like to see at the lake? None AS Additional comments on the Master Plan Revision or about issues that should be studied:_____ Comments may be submitted via mail, email, fax or the project website with attention to: Dana Coburn, Chief, Environmental Branch, Planning and Environmental, USACE, Little Rock District, P.O. Box 867, Little Rock, AR 72203. Fax: (501) 324-5605, Email: CESWL-BSMasterPlan@usace.army.mil Website: http://go.usa.gov/5hGF Written comments must be postmarked, e-mailed, faxed, or otherwise submitted by September 30, 2014. 65 and older Age 30 - 4041 - 50(optional)



Please use this form to respond to the following three questions that will be asked in this workshop. You may also use this form to provide additional comments about how you would like to see the Bull Shoals Lake Master Plan revised or on the issues that should be studied before a decision is made on Master Plan revisions.

Your Na Pr	vacv_	Act of	1974	. 5 U.:	S.C. 8	552a
Address	Tate y			, • • •		
Addi Cos						
E-mail:						
How would yo	u like to see B	ull Shoals Lak	e in 20 years	? Keep	Low De	the tarea
the S	Ame B	ut may	be Cha	nge s	one of	the
High D	iansity +	o the	WILL	fe man	ragnmer!	area
					 	
What about B	ull Shoals Lake	e is most impo	rtant to you?	What is the I	east importar	it to you?
Keeping	my Do	ulc + Ma	isntains	ng my	path pe	rmit
is mon	t impo	tant		· · · · · · · · · · · · · · · · · · ·	1 "	
Fren Il	uig aba	- H.	lube is	1500015	tru it	r
W-101/100	ug <u>u</u>ou	1,100		2219201	lan	
What changes	, if any, would	you like to se	e at the lake	? Same	As g	uestion#1
					*	
Additional con	nments on the	Master Plan I	Revision or al	oout issues th	at should be s	studied:
				,		

	may be submitted Branch, Planning Fax: (50	and Environmen	tal, USACE, Little		O. Box 867, Little	
	7 (7		: http://go.usa.		***************************************	
Written co	omments must be			-	itted by Septemb	oer 30, 2014.
Age	18 – 29	30 – 40	41 – 50	51 – 64	65 and older	
(optional)						



Please use this form to respond to the following three questions that will be asked in this workshop. You may also use this form to provide additional comments about how you would like to see the Bull Shoals Lake Master Plan revised or on the issues that should be studied before a decision is made on Master Plan revisions.

Your Nat Pr	vacy /	4ct of	19/4	, 5 U.	S.C. § 552a
Address:					
E-mail:	,			· · · · · · · · · · · · · · · · · · ·	
How would you	ı like to see Bı	ıll Shoals Lak	ce in 20 years	?	
Reep	low-de	nsity	(yellon	s) Ann	<u></u>
Furn	the Re	dthat	has not	beender	eloped time
					east important to you?
Keepin	y osly	path a	end my	dock a	nd keep pallet
all the	lake i	simpo	ortant.	to sup	
What changes,	if any, would	you like to se	ee at the lake	?	
	7				
Same	as :	<u>one</u>			
Additional com	ments on the	Master Plan I	Revision or al	oout issues th	at should be studied:
4110	uld le	Za Z	110 -01	t. 14 1.0.	atanu ta
boat d					area -and
that in	outh yo	re Coul	Il make	a path	out the
Compos		V like	en all		altarks.
					tention to: Dana Coburn, Chief,
Environmental E	· · · · · · · · · · · · · · · · · · ·			e Rock District, P. asterPlan@usace	O. Box 867, Little Rock, AR 72203.
	, (2 2 -		e: http://go.usa.		
Written cor	mments must be		, ,,,,		itted by September 30, 2014.
Age	18 – 29	30 – 40	41 – 50	51 – 64	65 and older
(optional)			\bigcirc	\bigcirc	



Please use this form to respond to the following three questions that will be asked in this workshop. You may also use this form to provide additional comments about how you would like to see the Bull Shoals Lake Master Plan revised or on the issues that should be studied before a decision is made on Master Plan revisions.

Your Na	vacv A	ct of	1974.	5 U.S	.C. § 552a
Address			,		3 3 3 3 3 3
71441 550					
E maile					
E-mail:					
_ \	ou like to see B	uli Shoais Lak	e in 20 years?	The.	Game As
Today					
					east important to you?
6 6	ack of	comme	ercion c	alevelo f	sement Charlines
A Are	water	Matur	<u> </u>	<u> </u>	
Marie	ing per	20le 40	out la	Le	
		1			
What changes	s, if any, would	you like to se	e at the lake?		
That	1 - 1	bro bo	osed (Di	ed) det	e development
NOT O	e Duil				
			.		
Additional col	mments on the	Master Plan I	kevision or an	out issues tha	at should be studied:
V				./	
				.	
Comments	may be submitted	via mail amail f	fay or the project	woheite with att	ention to: Dana Coburn, Chief,
					O. Box 867, Little Rock, AR 72203.
	Fax: (50:	l) 324-5605, Em	ail: <u>CESWL-BSMa</u>	sterPlan@usace.	army.mil
		Website	e: http://go.usa.g	ov/5hGF	
Written c	comments must be	postmarked, e-r	mailed, faxed, or	otherwise submi	tted by September 30, 2014.
Age	18 – 29	30 – 40	41 – 50	51 – 64	65 and older
(optional)	18-29	30-40	41-30	(X)	
_					$\overline{}$



Please use this form to respond to the following three questions that will be asked in this workshop. You may also use this form to provide additional comments about how you would like to see the Bull Shoals Lake Master Plan revised or on the issues that should be studied before a decision is made on Master Plan revisions.

Your N P M Addres	vacy A	ct of	1974	, 5 U.S	S.C. § 5	52a
E-mail						
How would you have for a south.	u like to see Bi	ull Shoals Lak	ce in 20 years	of Abou	t the som	mercial
What about Be	Cleanlin	is most impo	ortant to you	? What is the	least important to	you?
What changes	, if any, would	you like to se	ee at the lake	?		
					at should be studi spaced divelo	
Environmental	Branch, Planning Fax: (502	and Environmen 1) 324-5605, Em Websit e	ital, USACE, Littl ail: <u>CESWL-BSM</u> e: http://go.usa	e Rock District, P asterPlan@usace .gov/5hGF	tention to: Dana Cobu O. Box 867, Little Rock army.mil itted by September 30	k, AR 72203.
Age (optional)	18 – 29	30 – 40	41 – 50	51 – 64	65 and older	



Please use this form to respond to the following three questions that will be asked in this workshop. You may also use this form to provide additional comments about how you would like to see the Bull Shoals Lake Master Plan revised or on the issues that should be studied before a decision is made on Master Plan revisions.

Feel free to take an	vacy A	ct of	1974	5 II	S.C. §	552a
	vacy i		1011	,	0.0.3	00Zu
Addre						
E-mail						
How would yo	u like to see Bu	II Shoals Lak	e in 20 years	? PREHS	T wich A	es it
15 NOW.	AS NATUR	ALLY MA	IN TAINEL) AS DO.	55161E.	
NO ENCK	NENT FIRST CACHMENT	- 180pls	SECOND TV typ	s UE hic	les.	
			· · · · · · · · · · · · · · · · · · ·			
What about Bu	ull Shoals Lake	is most impo	rtant to you?	What is the l	east important t	o you?
Most -	the NATU	RA / BEA	UTY. TH	E FRAILS	AND H ARGE RV	IKING
AREAS SI	Hould BE	MAIN TAI	NED. LE	184 - 1	ARGE RV	PARKS
	<u> </u>					
			· · · · · · · · · · · · · · · · · · ·			
What changes	, if any, would y 5HOA SE	you like to se がら こと	ee at the lake ロルミン ロノ	PTHE DIS	rus over loc 15ED.	CK PARK
						
Additional com	nments on the I	Master Plan I	Revision or al	out issues th	at should be stud	died:
1/5 EN FO	65 41 15 10	to ens	GE HDDIT	CADDITIONAL U.	SE - then	Excets
feople I	POES NOT	NEGATI	vely im	met the	val in flu	foresis.
	·					<u></u>
	Branch, Planning a	nd Environmen	ital, USACE, Little	Rock District, P	tention to: Dana Col O. Box 867, Little Ro	
	Fax: (501	•		aster Plan @usace	.army.mii	
Written co	omments must be p		e: http://go.usa. mailed, faxed, or	-	itted by September	30, 2014.
Age	18 – 29	30 – 40	41 – 50	51 – 64	65 and older	
(optional)				\bigotimes		



Please use this form to respond to the following three questions that will be asked in this workshop. You may also use this form to provide additional comments about how you would like to see the Bull Shoals Lake Master Plan revised or on the issues that should be studied before a decision is made on Master Plan revisions.

Your Nat Prince Address:	vacy <i>F</i>	Act of	1974,	5 U.S	S.C. § 552a
E-mail:					
How would you	u like to see Bu				
THE GO	licomon	<u>ina wa</u>	he kould	a Me us	all diamonds
	be cut				
DENDA	n & .	Por		HELA LY LA	
What about Bu	III Shoals Lake	is most impo	ortant to you?	What is the le	east important to you?
Its or	stine, r	Latural	beaute	1 of the	· wildlije
,				<i></i>	
		· · · · · · · · · · · · · · · · · · ·			
What changes,	if any, would	you like to se	ee at the lake?	Nor	76
Additional com	ments on the	Master Plan I	Revision or ab	out issues tha	at should be studied:
				· · · · · · · · · · · · · · · · · · ·	
				·	
	Branch, Planning a	and Environmen	• •	Rock District, P.	ention to: Dana Coburn, Chief, D. Box 867, Little Rock, AR 72203. army.mil
		Website	e: http://go.usa.g	ov/5hGF	
Written co	mments must be	postmarked, e-r	mailed, faxed, or	otherwise submi	tted by September 30, 2014.
Age	18 – 29	30 – 40	41 – 50	51 – 64	65 and older
(optional)					



Your N	vacy /	Act of	1974	4, 5 L	I.S.C. §	5528
Addres				,	•	
E-mail:						
How would yo	ou like to see B	ull Shoals Lak	ce in 20 years		water lik	ein
past. —	- No MÛN ogs SWA	e water	main s	uthan r wimme	now - alea rs	<i>to</i>
			· · · · · · · · · · · · · · · · · · ·			
What about B	g water		like 5	o years	least important to y	
finit no	umber o	F RV	borks -	e nouse docks	- NO LAKE	<u>ull Shool</u> DE OZAR
Λ .					s - Water no	
What changes More no	s, if any, would Se SWIN	you like to se) こんさら	ee at the lake	? <u> </u>	Beach - Ve	14
Additional cor	nments on the	Master Plan I	Revision or a	oout issues th	at should be studie	ed:
				/		
	l Branch, Planning	and Environmen	ital, USACE, Littl		ttention to: Dana Cobur .O. Box 867, Little Rock, <u>e.army.mil</u>	· ·
Written co	omments must be		e: http://go.usa. mailed, faxed, o		nitted by September 30,	2014.
Age (optional)	18 – 29	30 – 40	41 – 50	51-64	65 and older	

921.

Bull Shoals Lake Master Plan Revision and Environmental Assessment



Please use this form to respond to the following three questions that will be asked in this workshop. You may also use this form to provide additional comments about how you would like to see the Bull Shoals Lake Master Plan revised or on the issues that should be studied before a decision is made on Master Plan revisions.

Your P	acy A	ct of	1974,	5 U.S	S.C. § 552a	à
E-mai						
How would yo	u like to see Bu	ull Shoals Lak	e in 20 years	? _as D1	istaly	
			. •			
What about Bu	ıll Shoals Lake जिल्ला अर्जीय ,	is most impo	ortant to you?	What is the I	east important to you?	
30.00 - 10.00				· · · · · · · · · · · · · · · · · · ·		***************************************
						
What changes	, if any, would	vou like to se	ee at the lake	? Lue Ch	lalo, you au	
doug ax	read jod!					
	0 1					
Additional con	nments on the	Master Plan i	Revision or al	oout issues th	at should be studied:	,
				/		· · · · · · · · · · · · · · · · · · ·
<u></u>						
	Branch, Planning	and Environmen	ital, USACE, Little		tention to: Dana Coburn, Chief, O. Box 867, Little Rock, AR 7220 <u>.army.mil</u>	
		Website	e: http://go.usa.	gov/5hGF		
Written co	omments must be	postmarked, e-r	nailed, faxed, or	otherwise subm	itted by September 30, 2014.	
Age (optional)	18 – 29	30 – 40	41 – 50	51-64	65 and older	



Would Not
Sign in or
the go on
tution.
Record
civic duty
was

Ladies and gentlemen I come before you as a Patriot whose ONLY purpose is the restoration of the Constitution and the rule of law as provide for in that Constitution.

I have been a student my entire life of US history, government, Constitution, civic duty As you may know, there is currently discussion in Congress concerning the abolition of, or defunding of, not only the FDA, but also the ATF, BLM, DOE, etc., all for repeated transgressions against the People, and all of which DO YOU. and human psychology and behavior. I know when and under whom the EPA was

Constitution, the Law of the Land. All are fundamentally unlawful. But this issue too WILL be addressed and corrected one day, or this Republic will fall and be no more.

Agenda 21 was rolled out at the Earth Summit in Rio Dejanero in 1994 and the previously mentioned agencies, and many others, have been on the march ever since to Minutes push Agenda 21 programs. (Common Core being only the latest social engineering program currently being forced down everyone's throat). AND IT NEEDS TO BE STOPPED.

The thrust of the Agenda 21's US initiative is to relocate ALL rural people to 11 major population dense regions in the US by 2050. It's called the "America 2050 Plan". Under the 2050 Plan they intend to take over ALL land and water and including ALL elements of nutrition, sustenance and necessity. (THEY HAVE DECLARED THAT FOOD AND WATER WILL BE USED AS A WEAPON in this relocation program, "AMERICA 2050". The White River Blueway Project was certainly one of those attempts and should be adequately and seriously considered for its dangers to our National, State Republics and individual sovereignty. You see I know what the agenda is. Most people unfortunately do not. I would however be willing to help them learn of these dangers.

Card. He We now have 2 presidents and 2 secretaries of state that have, unconstitutionally declined. attempted to sign away our National, Republic and individual sovereignties under UN Agenda 21 treaties, the first being the UN treaty on Climate Change, which obama currently maintains that he will initiate WITHOUT Congress, and the other one is the UN James & From SMALL ARMS TREATY. These treaties have provisions that will negate and destroy OUR CONSTITUTION AND BILL OF RIGHTS. Additionally, 3 presidents have signed so called free trade agreements, unconstitutionally, and other usurpations and unlawful travesties have taken place, like the NORTH AMERICAN UNION, which you see now being implemented by the open border. The Federal government and ALL of its agencies declare, decree and promulgate unlawful administrative codes, statutes and regulations ad-nauseum. Just remember Oct. 2013 when the "government shutdown" occurred. Only 16% of the government was shut down though, that would be the 16% that the People can actually take advantage of using. Our dear friends from the US park service were so kind and thoughtful of us that they installed paramilitary contractors, (policing powers not being provided for in their mission statements, franchises or charters), at the accesses to

traclifornal forum meeting. I Spent 30 lishening to his concerns couraging him to go the reporter or file a comment

> Asst. Dist Counsel CESUL-OC 8-27-2014

the Buffalo river, the same Buffalo River that many of us have been on for over 50 years, long before the Fed took it away from Fred Derst.

Or the arbitrary actions taken by the Corp around 2010 in which hard to see 'NO CAMPING" signs were placed in the wilderness camping areas on the lake. This was nothing more than an attempt to force campers into the revenue stream of the Parks and to generate revenue from fines of unwitting and unknowing citizens. WILDERNESS CAMPING IS A BIRTHRIGHT of not only Arkansans but every living, breathing, flesh and blood individual of the planet. And, those individuals care more about the land and take better care of, and exercise greater stewardship over.

Federal agencies ALWAYS forget that the government is owned by the People, who it logically follows, are the true owners and benefactors of this land. Government's ONLY purpose is to perpetuate itself and grow larger. (And it has become highly proficient at it). Government has no concern about the People's comforts or inclinations. History has shown that government and ALL of its agencies ALWAYS lie about its intended purposes, ALWAYS usurps more power, ALWAYS destroys more liberty and ALWAYS overreaches the purvues and parameters initially described. And, agency bureaucrats ALWAYS exercise their ASSUMED POWER over the People with arrogance and hubris. George Washington said it best when he stated, "government is like fire, at best, it is a tenuous servant and it is ALWAYS a horrible master".

So, knowing that due to your own personal agendas and the compartmentalization of ALL government agencies and further knowing that you WILL NOT and CAN NOT step outside of the talking points prescribed by the OVERLORDS you serve, which most assuredly IS NOT THE PEOPLE, I have but one question that is paramount and I desperately need it answered. Only those of you that have turned that corner CAN answer the question. How do you get a decent red blooded American to initiate, perpetuate and promulgate active agendas that serve ONLY to undermine the "life, liberty and pursuit of happiness" of your neighbors and countrymen, undermine the Constitution, and act to destroy the sovereignty of the Nation and the Republics. By what metric do you justify such acts of, in my opinion, TREASON AND SEDITION?

The Federal government is lawless and has been for a long, long time. So long in fact, that the lawlessness has crept into virtually ALL other underlying government structures and agencies. If we are truly a Nation of Laws we MUST return to the limited powers of government and resurrect this Republic by restoring the Constitution.

Thank you for your time!



	n extra form and send					
Your N:	ivacy <i>F</i>	ACT OT	1974	F, 5 U	.S.C. §	552a
Address						
•						
E-mail:						
				_	(
How would ye	ou like to see Bu	1 .	e in 20 years reseat		ground a	n de
Don't 10	CUNCH P	201/17/e	5:	Carry	ground an	47.X
		, -			east important to	
	mortant	1 10	10	e of boat	ain taned	7 .
it a su	inimum-	- 10 +13	Want it		come an ou	notors
Ropulat	ed lake	(ie /	ake of	1 th		(Ozarks)
				J	•	
			· · · · · · · · · · · · · · · · · · ·	. 1		
	s, if any, would y					
Use Co	mp groce n	c ///	. 1 .	egn Oct		miss
Cam Din	the yno	douts w	utiful lovtond	ed seaso	P the Gea	
provi.	fled durin	9 Jumin	or 500,501	7.	at should be studi	
Additional co	mments on the i	Master Plan F	Revision of an	4	at should be studi	
Fine U	work tha	Corp	has di	ona ILON	1/t.	
			<i>(/////////////////</i>	7	/	
We li	ve on Tab	le Kock	Lake	and	Nava Deel	
Pishing	and cam	pingo	n Bull	5 100/5	For 30 year	
	-				tention to: Dana Cobu .O. Box 867, Little Rock	
				ster Plan @usace		,
		Website	e: http://go.usa.g	gov/5hGF		
Written	comments must be p	oostmarked, e-r	nailed, faxed, or	otherwise subm	itted by September 30	, 2014.
Age	18 – 29	30 – 40	41 – 50	51 – 64	65 and older	
(optional)						
	_	_	-	_		



Please use this form to respond to the following three questions that will be asked in this workshop. You may also use this form to provide additional comments about how you would like to see the Bull Shoals Lake Master Plan revised or on the issues that should be studied before a decision is made on Master Plan revisions.

Privacy Act of 1974, 5 U.S.C. § 552a
Addres E-mail:
How would you like to see Bull Shoals Lake in 20 years? Not like table ruk. Have Boat Jocks Lake to community Dois, less phosonal small boat Jocks. This proves act metics. more Likey from 15
What about Bull Shoals Lake is most important to you? What is the least important to you?
the beauty of the take - bke train Nature and would the good for the kills
What changes, if any, would you like to see at the lake? I tuch the number of the number of the number of the number of the shorts.
Additional comments on the Master Plan Revision or about issues that should be studied:
Save the lake. Don't want it to be
The table rock
Comments may be submitted via mail, email, fax or the project website with attention to: Dana Coburn, Chief, Environmental Branch, Planning and Environmental, USACE, Little Rock District, P.O. Box 867, Little Rock, AR 72203. Fax: (501) 324-5605, Email: CESWL-BSMasterPlan@usace.army.mil
Website: http://go.usa.gov/5hGF Written comments must be postmarked, e-mailed, faxed, or otherwise submitted by September 30, 2014.
Age 18 – 29 30 – 40 41 – 50 51 – 64 65 and older (optional)



Please use this form to respond to the following three questions that will be asked in this workshop. You may also use this form to provide additional comments about how you would like to see the Bull Shoals Lake Master Plan revised or on the issues that should be studied before a decision is made on Master Plan revisions.

Your N. Dr Address	ivacy A	ct of	1974,	5 U.S	S.C. § 552a	
E-mail:						
T do	H. ME. I	- clonit	distile	Limited	t is would be development to all not ju	<u> </u>
					east important to you?	
		zoned d own		and a	ccessibillty -	to he
Additional co	mments on the I	Master Plan I	Revision or al	pout issues th	at should be studied:	
	al Branch, Planning a	nd Environmen) 324-5605, Em	tal, USACE, Little ail: <u>CESWL-BSMa</u>	Rock District, P. sterPlan@usace	tention to: Dana Coburn, Chief, O. Box 867, Little Rock, AR 7220 .army.mil	13.
Written	comments must be p		e: http://go.usa.g nailed, faxed, or		itted by September 30, 2014.	
Age (optional)	18 – 29	30 – 40	41-50	51 – 64	65 and older	



Please use this form to respond to the following three questions that will be asked in this workshop. You may also use this form to provide additional comments about how you would like to see the Bull Shoals Lake Master Plan revised or on the issues that should be studied before a decision is made on Master Plan revisions.

Privacy Act of 1974, 5 U.S.C. § 552a Address:
E-mail:
How would you like to see Bull Shoals Lake in 20 years? <u>limited Boat Docks</u> , <u>limited Houses Around the shores</u> , Don't let Bull Shoals End up & like Table Rock lake, we need to have Bull shoals to stay a get a way place with out the city Feel.
What about Bull Shoals Lake is most important to you? What is the least important to you?
least: I don't have a least
What changes, if any, would you like to see at the lake? More fish Releace
Additional comments on the Master Plan Revision or about issues that should be studied:
I don't think a commercial lake like Table Rock lake would be a good thing for Bull Shoals lake,
Comments may be submitted via mail, email, fax or the project website with attention to: Dana Coburn, Chief, Environmental Branch, Planning and Environmental, USACE, Little Rock District, P.O. Box 867, Little Rock, AR 72203. Fax: (501) 324-5605, Email: CESWL-BSMasterPlan@usace.army.mil
Website: http://go.usa.gov/5hGF Written comments must be postmarked, e-mailed, faxed, or otherwise submitted by September 30, 2014.
Age 18 – 29 30 – 40 41 – 50 51 – 64 65 and older (optional)



Please use this form to respond to the following three questions that will be asked in this workshop. You may also use this form to provide additional comments about how you would like to see the Bull Shoals Lake Master Plan revised or on the issues that should be studied before a decision is made on Master Plan revisions.

Your N 27	vacv A	Act of	1974.	. 5 U.S	S.C. § 552a
Addres	J				3 3 3
E-mail:					
				1 1	<u> </u>
• • • •	ou like to see B	ull Shoals Lak	~//	1	Tain good
7	fail ty	Mail William	JAR P	375	EM VOG
MOUD A	round 1	IR /a (RE)	(1)		oraschedina,
vy post	15 0g M	u (x M/Z)	Whelt	ian 7736	(/
What about 5	Cull Chaple Lake	is most impo	stant to you?	What is the l	and important to you?
Fil & LIV	•.	s is most impo	- //		east important to you? ムレル ピドレソー
· N	SORT.	,	0	1	
7 20//30 1//				· · · · · · · · · · · · · · · · · · ·	
, , ,,,,,,,,,,,,,,,,,,,,,,,,,,,,,,,,,,,	s, if apy, would	• \ ///	e at the lake	? Up go	ould like To, SPB
a HP	res niction	4 ou This	alle.	Sig love	
Cam Ky		the last	/	yould 13	Un 10 SBR IT
con (Vu	210 201 40	ay DA Z	nlarguest	as 15 g	10-51 \$ / E.
Additional co	mments on the	Master Plan F	Revision or al	out issues th	at should be studied:
10.0		/			
propried	C. Wil	(0 SBR	Corp I	souls of	DAU DYGER IN
- Yall 17	+ possible	20 /	//		281/
		You a	au 2 505	1 2 7000	JODI
	AP		/		Marin Jon 1
					tention to: Dana Coburn, Chief,
Environmenta				e Rock District, P. esterPlan@usace	O. Box 867, Little Rock, AR 72203.
	1 47. (50.	•	e: http://go.usa.		
\\/ritton	nammants must ba				ittad by Santambar 20, 2014
written	comments must be	postinarked, e-r	naneu, raxeu, or	otherwise subm	itted by September 30, 2014.
Age	18 – 29	30 – 40	41 – 50	51 – 64	65 and older
(optional)					
-					



Please use this form to respond to the following three questions that will be asked in this workshop. You may also use this form to provide additional comments about how you would like to see the Bull Shoals Lake Master Plan revised or on the issues that should be studied before a decision is made on Master Plan revisions.

Your Na Address	vacy A	ct of	1974,	5 U.S	S.C. § 552a
E-mail:		ς			
permit	ou like to see Bu 1:41c Bull Show	levelopm	ent and		Similar and That's what
· · · · · · · · · · · · · · · · ·	aproblen arcusses	1 1	/ · · · · · · · · · · · · · · · · · · ·		unters dumping
What about B	uli Shoals Lake i) / -	/)	east important to you?
Not as	Croude			r Than	
to me	1	1//		ation area recess ar	reas ,
Mu	Jake prope y Act of 19	rtu and	brat di	Privacy	y Act of 1974, 5 U.S.C. § 55
				\sim	the read to
	s, if any, would y よる代か				
_ , , ,	is done	. 1			s that could assist
Taner	1 1			502	
•	1)	' ' ' (1	o Out issues tha	nt should be studied:
May 1	\sim			now un	
days o	ut of the	1 6-	County	needs	arant moneci
to fur	nd raising	a these	= roads	for ac	dess to
existin			if this		achieved, I am
Still Us	, , , , , ,	, -	h Dack ar		
	•		• -		ention to: Dana Coburn, Chief,
Environmenta	•			sterPlan@usace.	O. Box 867, Little Rock, AR 72203. armv.mil
	· (- ,	•	: http://go.usa.g		athlicina in the Marian American (Carlos)
Written c	omments must be p				tted by September 30, 2014.
Age	18 – 29	30 – 40	41 – 50	51 – 64	65 and older
(optional)			$\langle \nabla \rangle$		
		<u> </u>	بحر	<u> </u>	



Please use this form to respond to the following three questions that will be asked in this workshop. You may also use this form to provide additional comments about how you would like to see the Bull Shoals Lake Master Plan revised or on the issues that should be studied before a decision is made on Master Plan revisions.

Your Na Address	vacy <i>P</i>	Ct of	19/4,	5 U.S	s.C. § 552a
E-mail:				,	
How would you	ı like to see Bu	ıll Shoals Lak	e in 20 years:	?	
7 hope	the fact	a can	he Kee	pt clo	an and
gresier	ved t	OC FUT	6	ponerat	inuls.
			,		
What about Bu	II Shoals Lake	is most impo	ortant to you?	What is the le	east important to you?
+15hin	g and	SWIM	MING		
				,	
What changes, <u>CASIER</u> A AREA, A	fcess f	Por Fish	ing fran		
orea Fo	r people	in this	area	•	
	//				at should be studied:
Additional com	inches on the	ridotti i idii i		,out issues the	TO STOUTH DO SCHOOL
				7	
	Branch, Planning	and Environmen	ital, USACE, Little	Rock District, P.0	ention to: Dana Coburn, Chief, D. Box 867, Little Rock, AR 72203.
	Fax: (501	•		sterPlan@usace.	army.mil
			e: http://go.usa.g		
Written co	mments must be	postmarked, e-r	nailed, faxed, or	otherwise submi	tted by September 30, 2014.
Age	18 – 29	30 – 40	41 – 50	51 – 64	65 and older
(optional)					\bowtie



Please use this form to respond to the following three questions that will be asked in this workshop. You may also use this form to provide additional comments about how you would like to see the Bull Shoals Lake Master Plan revised or on the issues that should be studied before a decision is made on Master Plan revisions.

Your Nat Pr	vacy A	ct of	1974,	5 U.S.	.C. § 552a
Address:			·		
E-mail:				······································	
How would you guality. recreation	Continue	li Shoais Lak	e in 20 years?	Maintai ies. Imp	n / Improve Water rove camping / Family
					east important to you?
		~ ~	P P		e campgrounds to
	service. ecreation.				
Marinas	7	operat		A A	,
Additional com	ments on the M	1aster Pjan F	Revision or ab	out issues tha	t should be studied:
	th farme		7	10 (1	& practices that
to Kern	areas open		access abi	7	ian work together
Environmental	Branch, Planning a Fax: (501)	nd Environmen 324-5605, Em a Websit e	tal, USACE, Little ail: <u>CESWL-BSMa</u> e: http://go.usa.g	Rock District, P.C sterPlan@usace. ov/5hGF	
Written co	mments must be p	oostmarked, e-n	nailed, faxed, or o	otherwise submit	tted by September 30, 2014.
Age (optional)	18 – 29	30 – 40	41 – 50	51 – 64	65 and older



Please use this form to respond to the following three questions that will be asked in this workshop. You may also use this form to provide additional comments about how you would like to see the Bull Shoals Lake Master Plan revised or on the issues that should be studied before a decision is made on Master Plan revisions.

			131 7 ,	$\mathbf{D} \cup \mathbf{C}$	S.C. § 552a	
Address	,		,			
E-mail:						
How would you li	ke to see Bull	Shoals Lake	in 20 years?	Clear	asit is now	<i>),</i>

What about Bull s Water, D		-	-		east important to you?	
wonery p			ı			
					· · · · · · · · · · · · · · · · · · ·	
What changes, if	any, would yo	u like to see	at the lake?	50 Am	Service at	
	· • • • • • • • • • • • • • • • • • • •					
CampSites	-most	ALL New	er Cam	oers Reg	vire 50 Amp.	
Put The C	-most	ALL New	per Cam The Side	oers Reg	wire 50 Amp.	
put The City pulled in	-most	ALL New JOCK TO The W	per Cam The Side ater Leve	oers Reg of The f Change	wire 50 Amp. Samp and Keep s Almost Daily.	
Additional commo	ents on the Ma	aster Plan Ro	evision or abo	out issues tha	Service at wire 50 Amp. Samp and Keep s Acmost Daily. It should be studied:	
Additional commo	ents on the Ma	aster Plan Ro	evision or abo	out issues tha	vire 50 Amp. Semp and Keep S Akmost Daily. It should be studied: at River Rur)
Additional commo	ents on the Ma	aster Plan Ro	evision or abo	out issues tha	t should be studied:	D
Additional commo	ents on the Ma	aster Plan Ro	evision or abo	out issues tha	t should be studied:)
Additional commo	ents on the Ma	aster Plan Ro	evision or abo	out issues tha	t should be studied:)-
Additional common There Ned	be submitted via	mail, email, fa	x or the project	website with att	ention to: Dana Coburn, Chief, D. Box 867, Little Rock, AR 72203) -
Additional common There Ned	be submitted via	mail, email, fad Environmenta	x or the project al, USACE, Little	website with att Rock District, P.G	ention to: Dana Coburn, Chief, D. Box 867, Little Rock, AR 72203) -
Comments may Environmental Bra	be submitted via nch, Planning and Fax: (501) 3	mail, email, fad Environmenta 24-5605, Emai	x or the project al, USACE, Little the http://go.usa.g	website with att Rock District, P.OsterPlan@usace.	ention to: Dana Coburn, Chief, D. Box 867, Little Rock, AR 72203)-



Please use this form to respond to the following three questions that will be asked in this workshop. You may also use this form to provide additional comments about how you would like to see the Bull Shoals Lake Master Plan revised or on the issues that should be studied before a decision is made on Master Plan revisions.

Your Na Pr	ivacy A	ct of 1	1974,	5 U.S.	C. § 5	52a
E-mail:						
change	ou like to see B and hank bookers	thing, i	e in 20 years De you I do slow d fast,	do 9 wish		to job.
,	Bull Shoals Lake		· -	What is the le	east important t	o you?
What change	es, if any, would ಆಕ್ರೀ ಕ	you like to se	ee at the lake	? I more	would n't	Like
					nt should be stu ne chance in the	
	al Branch, Planning	and Environmen 1) 324-5605, Em a	tal, USACE, Little ail: <u>CESWL-BSM</u>	e Rock District, P.0 asterPlan@usace.	ention to: Dana Co D. Box 867, Little Ro army.mil	
Written	comments must be		e: http://go.usa. nailed, faxed, or		tted by September	30, 2014.
Age (optional)	18 – 29	30 – 40	41 – 50	51-64	65 and older	



Please use this form to respond to the following three questions that will be asked in this workshop. You may also use this form to provide additional comments about how you would like to see the Bull Shoals Lake Master Plan revised or on the issues that should be studied before a decision is made on Master Plan revisions.

recijiee to take ai	P	rivacy A	ct of 1974	4, 5 U.S.(C. § 552a(b	
	Privacy Act of 1974, 5 U.S.C. §aa(b)					PA.
E	Privacy A	ct of 19	74, 5 U	S.C. § 5	552a(b)	
yo	ou like to see B	ull Shoals Lak	e in 20 years	?		
	· · · · · · · · · · · · · · · · · · ·					
B-11-1-1-1-1-1-1-1-1-1-1-1-1-1-1-1-1-1-						
	ull Shoals Lake				east important to	o you?
Wo-ter co	upply for	11 -1	cowi.h	de have	not lookel	with
bot we	e gener	11	rested in	it KS K	potential	Futire
waters	spplyo It	it were	to be	develope	dasas	overent
BAPLIC TV	nking W	eter suf	py, an	· ntolu	, a mar	e thank
what changes	s, if any, would	you like to se		foll w	ntale, wo	has
Consider	ration,	during.	the Ma	ster/191	al poce:	ss be
given +	5 1220 G	<u>, ce 1/6+</u>	mle sig	shits - a	-d that	potenti
Additional cor	1 1	Master Plan I	Revision or al ここと	^	at should be stud	Hed:
318 pota	nticle	La deli	ارك ك	nking	water +	
Ew my	5.W.	Missowi	COMMU	nities	be preser	Jed.
1						
	l Branch, Planning		tal, USACE, Little	Rock District, P	tention to: Dana Cob O. Box 867, Little Ro army.mil	
		Website	e: http://go.usa.	gov/5hGF		
Written c	omments must be	postmarked, e-r	nailed, faxed, or	otherwise subm	itted by September 3	30, 2014.
Age	18 – 29	30 – 40	41 – 50	51 – 64	65 and older	
(optional)				Ø		



Please use this form to respond to the following three questions that will be asked in this workshop. You may also use this form to provide additional comments about how you would like to see the Bull Shoals Lake Master Plan revised or on the issues that should be studied before a decision is made on Master Plan revisions.

Your Nai Pr Address:	vacy A	ct of	1974,	5 Û.S	.C. § 552a	
E-mail:	•					
How would you lots of and g	u like to see Bu f fish as pump	II Shoals Lak	ce in 20 years nating L urks.	? Wate	r Kept clean, bothroom facilit	<u>'e</u> S
Most	ill Shoals Lake in portant in portant	is most impo	ortant to you? ese+v;u	What is the le	east important to you?	
What changes,	, if any, would y	ou like to se	ee at the lake	? Better.	facilities	
At Ceda	ments on the May Creek- oathroom	AB Fine	s boat a	ock we milies 5	win and use	
where	do the	y relie	ne theirs	elnes ? -	You Know!	
Environmental	Branch, Planning a Fax: (501	nd Environmen 324-5605, Em Website	ntal, USACE, Little ail: CESWL-BSMa e: http://go.usa.p	e Rock District, P.0 asterPlan@usace. gov/5hGF	rention to: Dana Coburn, Chief, D. Box 867, Little Rock, AR 72203 army.mil tted by September 30, 2014.	},
Age (optional)	18 – 29	30 – 40	41 – 50	51 – 64	65 and older	



Please use this form to respond to the following three questions that will be asked in this workshop. You may also use this form to provide additional comments about how you would like to see the Bull Shoals Lake Master Plan revised or on the issues that should be studied before a decision is made on Master Plan revisions.

Your N Pr	vacy A	ct of '	1974,	5 U.S	.C. § 552a	
E-mail						
				_	_	
How would yo	u like to see Bu	ill Shoals Lak	e in 20 years	?		
	<u></u>					
What about B	ull Shoals Lake	is most impo	rtant to you?	What is the l	east important to you?	
- Water ben	in cless	and de	m.			
	<u> </u>					
				_		
What changes	, if any, would	you like to se	e at the lake	?	A	
mae be	Coutiful 1	Tomp ore	10 V A	he one the	25 corps core	
-for nou	J. J. Me &	ne one or	N SVK K	side on l	*>	
					at all and the about ad-	
			L .		at should be studied: `.⊬-	
- Thus	if a new	1 plan 1	e impour	7, 30 40	Д.	
	······································					
	Branch, Planning a	and Environmen	tal, USACE, Little	e Rock District, P.	tention to: Dana Coburn, Chief, O. Box 867, Little Rock, AR 72203	3 .
	Fax: (501			asterPlan@usace	.army.mil	
			e: http://go.usa.g			
Written co	omments must be	postmarked, e-r	nailed, faxed, or	otherwise subm	itted by September 30, 2014.	
Age	18 – 29	30 – 40	41 – 50	51 – 64	65 and older	
(optional)						
				$\overline{}$		



Please use this form to respond to the following three questions that will be asked in this workshop. You may also use this form to provide additional comments about how you would like to see the Bull Shoals Lake Master Plan revised or on the issues that should be studied before a decision is made on Master Plan revisions.

Address	vacy A	ct of 1	1974,	5 U.S.	C. § 552a	
How would you it is a factions of	u like to see Bu I might hut nething	ull Shoals Lak Like ther major	e in 20 years e to be	Most afenano	ly the same as Le primative rampi	
Keeping i		and on to	ranquil la	ake. Spen	east important to you?	
What changes,	, if any, would	you like to se	e at the lake	2 Leave i	+ like it is.	
Additional com	nments on the	Master Plan i	Revision or ab	out issues tha	nt should be studied:	
				/		
Environmental	Branch, Planning a Fax: (501	and Environmen 1) 324-5605, Em a Website	tal, USACE, Little ail: <u>CESWL-BSMa</u> e: http://go.usa.g	e Rock District, P.0 ssterPlan@usace. gov/5hGF	ention to: Dana Coburn, Chief, D. Box 867, Little Rock, AR 72203. army.mil tted by September 30, 2014.	
Age (optional)	18 – 29	30 – 40	41 – 50	51-64	65 and older	



Please use this form to respond to the following three questions that will be asked in this workshop. You may also use this form to provide additional comments about how you would like to see the Bull Shoals Lake Master Plan revised or on the issues that should be studied before a decision is made on Master Plan revisions.

Your N Pri	vacy A	ct of '	1974,	5 U.S.	.C. § 552a
Addres					
E-mail:					
How would yo	u like to see Bu	ıll Shoals Lak	ce in 20 years	SAN	ne ASIT is.
	·	·			
					east important to you?
MOST T	MPORTANT	is Clea	NLINESS		
	4				
What changes	if any would	vou like to se	o at the lake	2/1/0/1/	ould Like To
MAU A	2ma/l	APAA for	D DARAGE	c To Ou	R DOCK.
					em NATURE.
	a iei - ii ja				September 1986 Septem
Additional con	nments on the	Master Plan I	Revision or al	bout issues th	at should be studied:
				· · · · · · · · · · · · · · · · · · ·	
-					3.1.2.2.2.2.2.2.2.2.2.2.2.2.2.2.2.2.2.2.
	•	•	• -		tention to: Dana Coburn, Chief, O. Box 867, Little Rock, AR 72203.
Liivii Oiliileittai	, -			asterPlan@usace	
	(002	•	e: http://go.usa.		or the second of
Written co	omments must be				itted by September 30, 2014.
Age	18 – 29	30 – 40	41 – 50	51 – 64	65 and older
(optional)					
		_	_	_	



Please use this form to respond to the following three questions that will be asked in this workshop. You may also use this form to provide additional comments about how you would like to see the Bull Shoals Lake Master Plan revised or on the issues that should be studied before a decision is made on Master Plan revisions.

Your Na Pr	ivacv A	ct of	1974.	5 U.S	i.C. § 552a	
Address	,		,			
E-mail:						7
How would yo	ou like to see Bu	II Shoals Lak	e in 20 years	?		
Open d	o the pul	lie ane	l water	, qual	ity a punity.	
What about B	Bull Shoals Lake	is most impo	rtant to you?	What is the I	east important to you?	
Being	able to	acceso	and y	tilije -	the lake for	
Cange	ing, sur	inmin,	and I	oatong		
Be all	de to mow	the gra	us at	the end	of MM luduray	
, , ,	s, if any, would		e at the lake?			
Additional co	mments on the I	Master Plan F	$ \alpha$	· · · · · · · · · · · · · · · · · · ·	at should be studied:	
- Br	Sure to	re D	lon citis	o dones	to areas to	
Snah		, Aprise	The etal			
lhi	other won			mou		æ.
					tention to: Dana Coburn, Chief, O. Box 867, Little Rock, AR 72203.	
	Fax: (501		ail: <u>CESWL-BSM</u> a		.army.mil	
			: http://go.usa.g			
Written o	comments must be p	oostmarked, e-r	nailed, faxed, or	otherwise subm	itted by September 30, 2014.	
Age	18 – 29	30 – 40	41 – 50	51 – 64	65 and older	
(optional)	\bigcirc	\bigcirc		\bigcirc	\bigcirc	



Your N Addres E-mail:	vacy A	Act of	1974	1, 5 U	.S.C. {	§ 552a
No chan	905 - · · 1	so more	new be	satramp:	free and of To	eational
Keep the so it can	Aq le	ase at		of Missia	east important on Lane want an	rs is
What changes,	if any, would	you like to se	ee at the lake	? None!) (
Additional com	ments on the	Master Plan Le lake	Revision or a	bout issues the	at should be stu oss; ble !!	idied: <u>No</u>
Environmental	Branch, Planning a Fax: (501	and Environmer L) 324-5605, Em Websit	ntal, USACE, Littl nail: <u>CESWL-BSM</u> e: http://go.usa.	e Rock District, P. asterPlan@usace gov/5hGF	tention to: Dana Co O. Box 867, Little R .army.mil itted by September	ock, AR 72203.
Age (optional)	18 – 29	30 – 40	41 – 50	51 – 64	65 and older	



Please use this form to respond to the following three questions that will be asked in this workshop. You may also use this form to provide additional comments about how you would like to see the Bull Shoals Lake Master Plan revised or on the issues that should be studied before a decision is made on Master Plan revisions.

Your Na Priva Address	cy Act of	1974,	5 U.S	S.C. § 552a
E-mail:			\mathcal{D}	
Not crowded	to see Bull Shoals Lak and dangurou equinent of walk	is like 4	ake of the	We don't have to
put up Wis	the floods	the Cor	ps has	allowed in the
. <i>ا D</i>	pals Lake is most impo	rtant to you? V	Vhat is the lea	st important to you?
please manage	y, would you like to se them! Please on glass, ly range /monli	don't e	sitar J	recause no one
1.0	s on the Master Plan R pen areas age them. Do	+ ener	urage p	ublic, use,
	Planning and Environment, Planning and Environment, Fax: (501) 324-5605, Ema	ax or the project w tal, USACE, Little R ail: <u>CESWL-BSMast</u>	vebsite with atter ock District, P.O. erPlan@usace.ar	ntion to: Dana Coburn, Chief ,
Written comment	Website s must be postmarked, e-m	: http://go.usa.gov nailed, faxed, or ot		ed by September 30, 2014.
Age 1 (optional)	8-29 30-40	41 – 50	51 - 64	65 and older



Please use this form to respond to the following three questions that will be asked in this workshop. You may also use this form to provide additional comments about how you would like to see the Bull Shoals Lake Master Plan revised or on the issues that should be studied before a decision is made on Master Plan revisions.

Privacy Act of 1974, 5 U.S.C. § 552a
Address
E-mail:
How would you like to see Bull Shoals Lake in 20 years? AS PRISTINE AND OLEAN AS TODAY. ON GOING CONTROLS TO LIMITED CONTROLS TO LIMITED FOR THE ROUGH AND SHOULD BE INTERT WAY.
What about Bull Shoals Lake is most important to you? What is the least important to you?
DUNGS AREASONABLE CELARING FUR a PORT DOCK IN A COVE "NOT ON MAIN CHANNEL"
What changes, if any, would you like to see at the lake? MONG CAMPING & FACILITIES
Additional comments on the Master Plan Revision or about issues that should be studied: Comments on the Master Plan Revision or about issues that should be studied: Comments Commen
Fax: (501) 324-5605, Email: CESWL-BSMasterPlan@usace.army.mil Website : http://go.usa.gov/5hGF
Written comments must be postmarked, e-mailed, faxed, or otherwise submitted by September 30, 2014.
Age 18 – 29 30 – 40 41 – 50 51 – 64 65 and older (optional)



Please use this form to respond to the following three questions that will be asked in this workshop. You may also use this form to provide additional comments about how you would like to see the Bull Shoals Lake Master Plan revised or on the issues that should be studied before a decision is made on Master Plan revisions.

Your Na P	acy A	ct of '	1974,	5 U.S	.C. § 552a	
E-mail:						
problèms u	, , ,	t problem	e in 20 years VC have question	ever Tha	refly days perfect d was presonalis ny thing. Any on- bad affitudes.	the ly
Zebra mi	ussels ,	need L	90			
					east important to you?	Ke_
	**				· · · · · · · · · · · · · · · · · · ·	
level to be				We would during	Id like for the us	## <u>*</u>
I'm not to a bunch what ever a Master Pla have the	really si of people westions and I	ire what ole asking sthey as guess I west in	t this is a gresti sk has i will was ceting.	s really ons a all on thing funtal no	at should be studied: about. I've liste I have heard is to do with this ext year when yo	ened That Du
					tention to: Dana Coburn, Chief, O. Box 867, Little Rock, AR 7220	
Livii olimentai bia	-			sterPlan@usace		
			: http://go.usa.g			
Written comn	nents must be p	oostmarked, e-n	nailed, faxed, or	otherwise submi	tted by September 30, 2014.	
Age (optional)	18-29	30 – 40	41-50	51 – 64	65 and older	



Privacy Act of 1974, 5 U.S.C. § 552a
Your Na
Address
E-mail:
How would you like to see Bull Shoals Lake in 20 years? - (EAN Shore line I N Addition to cedar tree permits it would be a great help to the shore line it dead and fallen trees were able to be placed in the lake for fish cover No Additional boat Slips, Especially house boot ships. What about Bull Shoals Lake is most important to you? What is the least important to you? Those important is that it is kept clear and speed world - class troot fishing BEFORE the and world - class troot fishing BEFORE the
What changes, if any, would you like to see at the lake? Improve but do NOT INCREASE public ACCESS. Many of the Lounches and parks are in poor repair. Some boat docks should Either be repaired or condemned.
Additional comments on the Master Plan Revision or about issues that should be studied: AKE S N GYENT ShupE COMPANTED TO SOME OF MICE OF IN THE OLD IN THE LR SISTEMENT OF WORKING JUST FINE STAKE IMPROVE MENTS IN THE BYEN OF PUBLIC BECESS 2011 Comments may be submitted via mail, email, fax or the project website with attention to: Dana Coburn, Chief, Environmental Branch, Planning and Environmental, USACE, Little Rock District, P.O. Box 867, Little Rock, AR 72203.
Fax: (501) 324-5605, Email: CESWL-BSMasterPlan@usace.army.mil
Website: http://go.usa.gov/5hGF
Written comments must be postmarked, e-mailed, faxed, or otherwise submitted by September 30, 2014.
Age (optional) 30 – 40 41 – 50 51 – 64 65 and older



Feel free t Dri	vacy A	ct of	1074	5 11 S	.C. § 552a
Your Na	vacy /		1 <i>31</i> 7 ,	J U.U	.O. 3 002a
Addres					
E-mail:					
		-II Chaala I ale	. in 20	3 Kal	n THE U.V.
How would yo	E QWAY	JII SNOAIS LAK	e in 20 years	water	NO BLUE
water		1			
<u> </u>					
			-11-to	What is the	and important to you?
What about B	uli Spoals Lake	is most impo	rtant to your	wnat is the i	east important to you?
2. 11	409 + Tu	vkey-cf	icken o	peration	s away.
3. Love	The F	sting -	Camplag	- and g	away,
What change	s if any would	vou like to se	e at the lake	? Onen	the corp
_ Lam D	anounds	back	UPC		
	<i>J.</i>				
				·	
Additional co	mments on the	Master Plan I	Revision or al	out issues th	at should be studied:
Commonto	may be submitted	via mail amail f	ay or the projec	t website with at	tention to: Dana Coburn, Chief,
					O. Box 867, Little Rock, AR 72203.
	Fax: (50:	,		aster Plan@usace	e.army.mil
			e: http://go.usa.	-	
Written o	comments must be	postmarked, e-r	nailed, faxed, or	otherwise subm	itted by September 30, 2014.
Age	18 – 29	30 – 40	41 – 50	51 – 64	65 and older
(optional)					



Please use this form to respond to the following three questions that will be asked in this workshop. You may also use this form to provide additional comments about how you would like to see the Bull Shoals Lake Master Plan revised or on the issues that should be studied before a decision is made on Master Plan revisions.

Your Na Address	vacy A	ct of	1974,	5 U.S	S.C. § 5	52a
E-mail:	,					•
How would you	u like to see Bu	II Shoals Lake	e in 20 years? へんけく	Keist tatel	Just as i	Jan 2-
Bull Show	all Shoals Lake in (15 15 15 15 15 15 15 15 15 15 15 15 15 1	e of the	reason lever bel	swema used for	east important to Need to this Policial ga er water	you? <u>lnfo</u> hoir
and Sect So these a	if any, would y he. Carp C dimponion ting the C	eamp Gr ds Can be	rounds th	inded Luit	amping Sp h flhkansast the Orea a	ace money
Additional con	nments on the I	Master Plan F Wer (Revision or at	out issues that I	nt should be studi かしいなく	ed: Ur KanSaS
Environmental	Branch, Planning a Fax: (501	ind Environmen) 324-5605, Em Website	tal, USACE, Little ail: <u>CESWL-BSMa</u> e: http://go.usa.	e Rock District, P. asterPlan@usace gov/5hGF	ention to: Dana Cobu O. Box 867, Little Roc army.mil tted by September 30	k, AR 72203.
Age (optional)	18 – 29	30 – 40	41 – 50	51-64	65 and older	



Feel free Priv	vacy A	ct of	1974,	5 U.S	S.C. § 552a
Your Na					
Addres					
					
E-mail:					
How would you	u like to see Bu	II Shoals Lak	e in 20 years?	Left,	to Nature very few
in prove in	(10)				
				<u>.</u>	
		<u> </u>			
and to book Do	-II Charle I also	is most impo	rtant to you?	What is the le	east important to you? A
What about Bu	JII Snoais Lake <i>For Telle</i>	Ation fis	Shiple AN	A Luxtine	east important to you? <u>A</u>
			- //		
	The second secon	<u>and a second of the second of</u>	Anna marka i kysinen syd kirkin syntan a kipin marini kapi i siddi S		
What changes	. if any, would	vou like to se	e at the lake?	Allow Pr	ivate docks in remote
HVC45 - E	NVROMENT	Al Sens	sitivo A	Tess	
			<u> </u>		
		Master Plan F	Revision or ab	out issues th	at should be studied:
Keep it	NAFURA!				
					•
			four or the project	wohsito with at	tention to: Dana Cohurn, Chief
Comments i	may be submitted to Branch, Planning a	via maii, emaii, i and Environmen	ital, USACE, Little	Rock District, P.	tention to: Dana Coburn, Chief, O. Box 867, Little Rock, AR 72203.
	Fax: (501	l) 324-5605, Em a	ail: <u>CESWL-BSMa</u>	<u>ster Plan@usace</u>	<u>.army.mil</u>
			e: http://go.usa.g		
Written co	omments must be	postmarked, e-r	nailed, faxed, or	otherwise subm	itted by September 30, 2014.
Ane	18 – 29	30 – 40	41 – 50	51 – 64	65 and older
Age (optional)	10-29	55 45		\otimes	



Please use this form to respond to the following three questions that will be asked in this workshop. You may also use this form to provide additional comments about how you would like to see the Bull Shoals Lake Master Plan revised or on the issues that should be studied before a decision is made on Master Plan revisions.

Addres	vacy A	ici oi	1974,	5 U.S	o.C. 8 38)Za
E-mail:						
How would yo	ou like to see Bu	ull Shoals La	ke in 20 years	? NO Abhe	New do fo UPAR	CK Perm te sam
	ull Shoals Lake				east important to y	
What changes		you like to s	ee at the lake			
Additional con	nments on the	Master Plan	Revision or al	oout issues th	at should be studie	ed:
· ·	Branch, Planning a	and Environme .) 324-5605, En		e Rock District, P. esterPlan@usace	tention to: Dana Cobur O. Box 867, Little Rock, army.mil	
Written co	omments must be				itted by September 30,	2014.
Age (optional)	18-29	30 – 40	41 – 50	51-64	65 and older	



Please use this form to respond to the following three questions that will be asked in this workshop. You may also use this form to provide additional comments about how you would like to see the Bull Shoals Lake Master Plan revised or on the issues that should be studied before a decision is made on Master Plan revisions.

Privacy Act of 1974, 5 U.S.C. § 552a	
E-mail:	
How would you like to see Bull Shoals Lake in 20 years? As BEAUTIFUL AS IT is today !!! We have been on other lake with frash floating and "mucky" water, and I would hate to see our beautiful lake in that condition. Pleas fightfor this beautiful lake!	
What about Bull Shoals Lake is most important to you? The beauty + cleanliness of the lake is most important! Least important is new resort areas. We need to support and encourage the resorts we have.	
What changes, if any, would you like to see at the lake? I would like the resorts with ski courses and flating tour ham ents.	
Additional comments on the Master Plan Revision or about issues that should be studied: I can't say it enough. We have a wonderful lake and I want to share it with my children, my grandchildre and all who come after us.	ירי
Comments may be submitted via mail, email, fax or the project website with attention to: Dana Coburn, Chief, Environmental Branch, Planning and Environmental, USACE, Little Rock District, P.O. Box 867, Little Rock, AR 72203. Fax: (501) 324-5605, Email: CESWL-BSMasterPlan@usace.army.mil Website: http://go.usa.gov/5hGF Written comments must be postmarked, e-mailed, faxed, or otherwise submitted by September 30, 2014.	
Age 18 – 29 30 – 40 41 – 50 51 – 64 65 and older (optional)	



Please use this form to respond to the following three questions that will be asked in this workshop. You may also use this form to provide additional comments about how you would like to see the Bull Shoals Lake Master Plan revised or on the issues that should be studied before a decision is made on Master Plan revisions.

Address	vacy F	ACT OF	1974,	5 U.S	o.C. § 552a
E-mail:					
How would you	like to see Bu	ull Shoals Lak	ce in 20 years	?	
And Alsi	(d likete Contin	ye to k	Eep suit	Not allo	
What about Bul	l Shoals Lake	is most impo	ortant to you?	What is the I	east important to you?
What changes, i	if any, would	you like to se	ee at the lake	?	
Additional comr	ments on the	Master Plan I	Revision or ab	oout issues th	at should be studied:
	ranch, Planning	and Environmen	tal, USACE, Little		tention to: Dana Coburn, Chief, O. Box 867, Little Rock, AR 72203. army.mil
\\/ritton com	amonte must bo		e: http://go.usa.g		itted by September 30, 2014.
written con	mients must be	розинаткей, е-г	naneu, raxeu, or	otherwise subm	itted by September 30, 2014.
Age (optional)	18-29	30 – 40	41-50	51 – 64	65 and older



Please use this form to respond to the following three questions that will be asked in this workshop. You may also use this form to provide additional comments about how you would like to see the Bull Shoals Lake Master Plan revised or on the issues that should

be studied before a decision is made on Master Plan revisions. Feel free to take an extra form and send it back by September 30, 2014, to USACE at the addresses below. vacy Act of 1974, 5 U.S.C. § 552a Address E-mail: How would you like to see Bull Shoals Lake in 20 years? arae What about Bull Shoals Lake is most important to you? What is the least important to you? What changes, if any, would you like to see at the lake? Additional comments on the Master Plan Revision or about issues that should be studied: Comments may be submitted via mail, email, fax or the project website with attention to: Dana Coburn, Chief, Environmental Branch, Planning and Environmental, USACE, Little Rock District, P.O. Box 867, Little Rock, AR 72203. Fax: (501) 324-5605, Email: CESWL-BSMasterPlan@usace.army.mil Website: http://go.usa.gov/5hGF Written comments must be postmarked, e-mailed, faxed, or otherwise submitted by September 30, 2014. Age 18 - 2930 - 4041 - 5051 - 6465 and older (optional)



Feel free to take an extra for	m and sand it back h	ov Sentember 3	30, 2014, to USAC	E at the addresses	below.
Your Nar	cy Act	of 19	74, 5	U.S.C	C. § 552a
Address:					
E-mail:					
How would you like	to see Bull Sho	als Lake in	20 years?	Stocke	d with more
game fish	Keep c	PAYYID	91 OUNIC	1 Oper	12 TIES COLIFER
managen	rent at	Reson	ADLe 1	orices e	and Recover
the camp	grounds	s tria	+ wen	e hea.	Sea
/ What about Bull Sho	als Lake is mos	et importar	nt to you? W	nat is the leas	t important to you?
the Aver	AGE FAT	mily	IN OUR	AREA	is of Low
income. F	Amilies	nee	dour	corp. P	
AAAARd		The state of the s	O JAKE	their C	munitake Exam
	UREOS! S	1 ,		Seni	OR PASSES, PLEAS
16RAND PA TH	rivilique -	for +1	lese M	is sokur!	
What changes, if an					+ AS A CLEAN
What changes, if an	Peckea:	fion			
<u> </u>					
				<u> </u>	
Additional commen	ts on the Maste	r Plan Rev	ision or abou	t issues that	should be studied:
the Sto	cking a	of 91	me t	154	
Comments may be	submitted via mai	il, email, fax o	or the project w	ebsite with atter	ntion to: Dana Coburn, Chief,
Environmental Branc	h, Planning and Env Fax: (501) 324-	vironmentai, 5605. Email: (CESWL-BSMaste	erPlan@usace.ar	Box 867, Little Rock, AR 72203. <u>my.mil</u>
	1 uni (302) 32 · ·		ttp://go.usa.go\		
Written comme	nts must be postma	arked, e-mail	ed, faxed, or ot	herwise submitte	ed by September 30, 2014.
· _	10 20 21	0 40	41 – 50	51 – 64	65 and older
Age (optional)	18 – 29	0 – 40	41 - 30		
(optional)					



Your Na Addres E-mail:	acy Ad	ct of 1	974, 5	ACE at the address	Ses below. C. § 552a
How would you li	ke to see Bul	I Shoals Lake ish Habi	in 20 years?	Stocke	d with more
What about Bull S	Shoals Lake is อิกุ CAn	s most import	tant to you? I	What is the le	nst important to you?
What changes, if improvem	any, would y ents in	rou like to see CAmり G	e at the lake?	More C	Amping, And
The Privacy Act of 1891 Poutine CA	not sell amily comp	Master Plan R And Affor bund has operated	d higher been o	camp gr egraded	5 6 5 171
Environmental Bra	be submitted vanch, Planning a Fax: (501)	nd Environment) 324-5605, Ema Website :	al, USACE, Little il: <u>CESWL-BSMa</u> : http://go.usa.g	Rock District, P.C sterPlan@usace. ov/5hGF	
Written common Age (optional)	18 – 29	30 – 40	41 – 50	51 – 64	65 and older



Please use this form to respond to the following three questions that will be asked in this workshop. You may also use this form to provide additional comments about how you would like to see the Bull Shoals Lake Master Plan revised or on the issues that should be studied before a decision is made on Master Plan revisions.

Your Na Address E-mail:	ivacy	Act o	f 197	4, 5 l	J.S.C.	§ 552a
	beauti ful				water qual Liscolet	ity good Respets
The NI AREA	is the m)e overloo	OST IMPO	t fishing	p qualit		er to
What changes A NOV NT LARGE AN	1	sovent.	e at the lake?	ble come		a spansty.
Lake Of AIN Char Like to a hanning Comments of Environmental	The Drawe of Lever of	CARKS. W CARKS. W CARKS. W COPING MOTORS B Via mail, email, for and Environment) 324-5605, Email Website	ARCA TO DUR ARCHARA THE LAK ax or the project tal, USACE, Little ail: CESWL-BSMa thtp://go.usa.e	SANT ANY FOR THE ACE OF L Website with at Rock District, P sterPlan@usace gov/5hGF	evc(opuevt, 'u La DiD) :tention to: Dana Cob .O. Box 867, Little Roc	V [. Ke RATIONS Walas. We would Dhat About urn, Chief, ck, AR 72203.
Age (optional)	18 – 29	30 – 40	41 – 50	51-64	65 and older	



Please use this form to respond to the following three questions that will be asked in this workshop. You may also use this form to provide additional comments about how you would like to see the Bull Shoals Lake Master Plan revised or on the issues that should be studied before a decision is made on Master Plan revisions.

Your Na Pr	ivácy <i>P</i>	ct of	1974,	5 U.S	.C. § 552a	
E-mail:						
How would yo	ou like to see Bu	ıll Shoais Lak	e in 20 years	Thron	gh My eyes -I.	<u>will</u> be
Re-ope	N SPri	ue cre	ek PA	RK		
Better /	960855	To Pri	UATE D	DES (VE	ry difficult for	warn
					east important to you? _	
BOATI	0g -Sw	IMMING	- A//	recre	ation)	
Fishing	3 -					
What changes	, if any, would	you like to se	e at the lake	Detter	ACCESS TO	
Privar	e Docs	- ATV	' ACCESS	for	< old folks	
Additional con	nments on the	Master Plan F	Revision or ab	out issues th	at should be studied:	
Environmental	Branch, Planning a Fax: (501	ind Environmen) 324-5605, Em a Website	tal, USACE, Little ail: <u>CESWL-BSMa</u> e: http://go.usa.g	Rock District, P. sterPlan@usace gov/5hGF	tention to: Dana Coburn, Chief O. Box 867, Little Rock, AR 722 .army.mil itted by September 30, 2014.	
Age	18 – 29	30 – 40	41-50	51 64	65 and older	
(optional)	\bigcirc	\bigcirc	\bigcirc	\bigcirc		



Your N.	vacy /	Act of	1974	1,5 U	I.S.C. § 552	2a
Addres						
E-mail:						
How would you Re-open Preside	ou like to see Bu	ull Shoals Lak	were	closed	docks paining	Ited = =
What about B	ull Shoals Lake	is most impo	rtant to you?	What is the line	east important to you?	-
impindin (20st) expense	con natorio	wal he ent-pre	abitat serving	g natur	i man made (al habitat the	ike Le
What changes	s, if any, would ATV pro	you like to se	e at the lake?	Paths	down to the access. Confi	- Zive -
Additional cor	nments on the	Master Plan R	tevision or ab	out issues th	at should be studied:	
						- -
	l Branch, Planning a	and Environment) 324-5605, Em a		Rock District, P. sterPlan@usace	tention to: Dana Coburn, Chief, O. Box 867, Little Rock, AR 72203. .army.mil	
Written c	omments must be p	postmarked, e-n	nailed, faxed, or	otherwise submi	itted by September 30, 2014.	
Age (optional)	18 – 29	30 – 40	41 – 50	51 – 64	65 and older	



Please use this form to respond to the following three questions that will be asked in this workshop. You may also use this form to provide additional comments about how you would like to see the Bull Shoals Lake Master Plan revised or on the issues that should be studied before a decision is made on Master Plan revisions.

Your N P Addres	vacy A	ct of	1974	, 5 U.S	S.C. § 552	a
E-mail						
	ou like to see B ορεν Sρ		•	s?		
What about B	ull Shoals Lake	is most impo	ortant to you	? What is the	least important to you? _	
	\ \ \ \ \ \ \ \ \ \ \ \ \ \ \ \ \ \ \		VANSESSESSESSES			
What changes	, if any, would	you like to se	ee at the lake	9?		
WHY CA	ANT WE				nat should be studied: ATV ら DOWN	
Environmental	Branch, Planning Fax: (50)	and Environmen 1) 324-5605, Em a Websit e	tal, USACE, Litt ail: <u>CESWL-BSM</u> e: http://go.usa	e Rock District, F asterPlan@usac gov/5hGF	ttention to: Dana Coburn, Chie .O. Box 867, Little Rock, AR 72. e.army.mil nitted by September 30, 2014.	•
Age (optional)	18 – 29	30 – 40	41 – 50	51-64	65 and older	



Please use this form to respond to the following three questions that will be asked in this workshop. You may also use this form to provide additional comments about how you would like to see the Bull Shoals Lake Master Plan revised or on the issues that should be studied before a decision is made on Master Plan revisions.

	ivácy A	ct of	1974,	5 U.S	S.C. § 55	52a
Address						
E-mail:						
How would ye	ou like to see Bu	ıll Shoals Lak	e in 20 years	?		
	SAMER	AS 1T	15 NO	~ BE	AU/71-46	
What about B	Bull Shoals Lake	is most impo	ortant to you?	What is the lo	east important to y	/ou?
FIS	HING +	BOH	7116			
					•	
What change	s, if any, would	you like to se	ee at the lake	MORI	E BUATA	AUNCH
Additional co	mments on the	Master Plan I	Revision or al	out issues tha	at should be studie	d:
5 M	or WIL	DVIFE	SANO	TUMRY	SWAUL	O BE
	al Branch, Planning a	and Environmen) 324-5605, Em	tal, USACE, Little	e Rock District, P.o asterPlan@usace	tention to: Dana Cobur O. Box 867, Little Rock, army.mil	
Written o	comments must be	postmarked, e-r	nailed, faxed, or	otherwise submi	tted by September 30,	2014.
Age (optional)	18 – 29	30 – 40	41-50	51 - 64	65 and older	



Your N. Privacy Act of 1974, 5 U.S.C. § 552	2a
Address:	
E-mail:	
How would you like to see Bull Shoals Lake in 20 years? Continue Limited Shore Ine decelopment. Managed shore line tores	<u></u>
thined & Clerened.	
What about Bull Shoals Lake is most important to you? What is the least important to you?	easain M
Electric generation	
What changes, if any, would you like to see at the lake? Cooperation with land out one of bordering corp, properties to improve force aveas, health a habital and appearance. Stop Lo the oak forest to death.	1 6ed
Additional comments on the Master Plan Revision or about issues that should be studied:	
Comments may be submitted via mail, email, fax or the project website with attention to: Dana Coburn, Chief, Environmental Branch, Planning and Environmental, USACE, Little Rock District, P.O. Box 867, Little Rock, AR 7220 Fax: (501) 324-5605, Email: CESWL-BSMasterPlan@usace.army.mil Website: http://go.usa.gov/5hGF	
Written comments must be postmarked, e-mailed, faxed, or otherwise submitted by September 30, 2014.	
Age 18 – 29 30 – 40 41 – 50 51 – 64 65 and older (optional)	



Please use this form to respond to the following three questions that will be asked in this workshop. You may also use this form to provide additional comments about how you would like to see the Bull Shoals Lake Master Plan revised or on the issues that should be studied before a decision is made on Master Plan revisions.

Your Na PrivAddress	vacy A	ct of	1974,	5 U.S	.C. § 55	2a
E-mail:						
How would you FOSSIBL LAKE	u like to see Bu E. THE OF THE (ull Shoal s Lak <i>L.p.</i> ST <i>Ti</i> <i>DZ.A.R.K</i> S '	ke in 20 years	AS ANTIS	UNCHANGE	EO AS
What about Bu	II Shoals Lake アルアイン	is most impo ピハルバク	ortant to you'	? What is the I	east important to	you?
LEASTU	PANTED	15 BIG	BOATS	6, B19 B	PUSINESS	
What changes,	if any, would	you like to se	ee at the lake	1 <u>BET.</u>	TER FISH	ting
Additional com		Master Plan I <i>Hパ</i> の d	Revision or a	bout issues th	at should be studi	ed:
	•				tention to: Dana Cobu	
Environmental E		.) 324-5605, Em		aster Plan@usace	O. Box 867, Little Rock .army.mil	κ, AR 72203.
Written cor	mments must be				itted by September 30	, 2014.
Age (optional)	18 – 29	30 – 40	41-50	51 – 64	65 and older	



Please use this form to respond to the following three questions that will be asked in this workshop. You may also use this form to provide additional comments about how you would like to see the Bull Shoals Lake Master Plan revised or on the issues that should be studied before a decision is made on Master Plan revisions.

Feel free to take an extra form and send it back by September 30, 2014, to USACE at the addresses below.	
Privacy Act of 1974, 5 U.S.C. § 552a	
E-mail:	
How would you like to see Bull Shoals Lake in 20 years? Same as today: Keepita Cocos Lake - no new Businesses, Boat Ducks, Marina's, etc - NO NEW Businesses. no Lake front Properties -	
What about Bull Shoals Lake is most important to you? What is the least important to you?	
Most in portant - the environment - Wildlife - The Beautiful	
Natural Sharelings - the Clean Dir + Clean Clear Lake-	
Keep as is - & We want it to Be a Pontion Road lake.	
To more Bout Docks - top many already	
Least im portant is a Commercial Business that Brings	
In Juppies + Big Boots:	
What changes, if any, would you like to see at the lake? Moving a dock at the	
and of our Road mady Act of 1974, 5 U.S.C. \$ 3522 - we cantget to the lake	
By Car now - 1 lake news more Fish - Fishing has	
Been homble this year - lake needs more work on Eco systems	
Shore lines need to be Cleaned up mure Especially when to be coes up. Additional comments on the Master Plan Revision or about issues that should be studied:	<u> </u>
Mease KEEP The lake the same-Dont add anymore goes	`
High Density areas - we need more Environmentally Sensitive Rac	اد
areas-more Green-Less Deal-	3
Comments may be submitted via mail, email, fax or the project website with attention to: Dana Coburn, Chief,	
Environmental Branch, Planning and Environmental, USACE, Little Rock District, P.O. Box 867, Little Rock, AR 72203. Fax: (501) 324-5605, Email: CESWL-BSMasterPlan@usace.army.mil	
Website: http://go.usa.gov/5hGF	
Written comments must be postmarked, e-mailed, faxed, or otherwise submitted by September 30, 2014.	

51 - 64

41 - 50

65 and older

30 - 40

18 - 29

Age

(optional)



Please use this form to respond to the following three questions that will be asked in this workshop. You may also use this form to provide additional comments about how you would like to see the Bull Shoals Lake Master Plan revised or on the issues that should be studied before a decision is made on Master Plan revisions.

=							
<u> </u>							
7							
3.							
3.							
3.							
3.							
Privacy Act of 1974, 5 U.S.C. § 552a Addrese E-mail How would you like to see Bull Shoals Lake in 20 years? Ship Mark of The Brish of Chick of the Last 30' 49 Not All the Brish of Chick of the Last 30' 49 What about Bull Shoals Lake is most important to you? What is the least important to you? WATER BULLY IS VIRAT FAMONY! THAT MAR THATE AND TRASH ARR MONKE TO BL FNTRODUCAL BY RAW A BRISH TO GO THA ARR FROM THATE HOUSE AND SHOULD BE NOT ALOW IT. Additional comments on the Master Plan Revision or about issues that should be studied: Comments may be submitted via mail, email, fax or the project website with attention to: Dana Coburn, Chief, Environmental Branch, Planning and Environmental, USACE, Little Rock District, P.O. Box 867, Little Rock, AR 72203. Fax: (501) 324-5605, Email: CESWL-BSMasterPlan@usace.army.mil Website: http://go.usa.gov/5hGF Written comments must be postmarked, e-mailed, faxed, or otherwise submitted by September 30, 2014. Age 18-29 30-40 41-50 51-64 65 and older optional)							



Your Na Priva	$acv \Delta$	ct of	107/	5	S C	8 55	22
Your Na	acy A		1312	r, J U	.0.0.	2 22	Za
Address E-mail:							
How would you like the acknowledg	e to see Bull s ement that	Shoals Lake the pub	e in 20 years? olic funde	More used the cons	er friendly,	, with _ nd contin	nue
to fund the op I would also l						the pub	 olic
re-opened for	public use	e, both h	y foot an	d motorize	ed vehicle ı	ıse	
What about Bull Sh Fishing and re	noals Lake is a	most impor along wi	tant to you? ith flood	What is the I	east important	to you?	
Least importan							sh_
having a highe	r priority	than th	ne public.				
What changes, if a roads and trai	•						
Additional commer Additional tr a Constitution	aining for	the Ran	ngers to a	cknowledge	e that the p	public ha	ave
Environmental Brand	ch, Planning and Fax: (501) 33	Environment 24-5605, Ema Website	al, USACE, Little il: <u>CESWL-BSMa</u> : http://go.usa.g	Rock District, PasterPlan@usace ov/5hGF		Rock, AR 722 ⁰	3.
Age (optional)	18-29	30 – 40	41 – 50	51-64	65 and older		



Please use this form to respond to the following three questions that will be asked in this workshop. You may also use this form to provide additional comments about how you would like to see the Bull Shoals Lake Master Plan revised or on the issues that should be studied before a decision is made on Master Plan revisions.

Addres			,				
E-mail:							
How would you I IS NOW DEN	B.S.	The Con	p dog	EXAC S A C ET !! ANT b.	Aly the	4 1	/
What about B	ull Shoals Lake いつのから へんみんなど	is most import Rock - く			" A.	t to you? 745&	
LEAST- NOISE. NO BIG	WO MO LET CONDO	Thosa	EOLLS	275, q	ilecta to 02	Anks	
What changes Th. w7 Th A-T u 62T 1		rou like to see)つて しゃつ	at the lake?	1 / 1	JUST DANT	righ.	
Additional con Agaw -	mments on the M		n this	1 .) <u> </u>	rudied:	
Comments r Environmental	Rコレート may be submitted v Branch, Planning a	ia mail, email, fax nd Environmenta 324-5605, Email Website: I	or the project v I, USACE, Little F : CESWL-BSMast http://go.usa.go	vebsite with atte lock District, P.O erPlan@usace.a v/5hGF	. Box 867, Little army.mil	Coburn, Chief, Rock, AR 72203	
Age (optional) Ep H	18-29 ELAKE NZSOONCE	30-40 WHA S 4 L	41-50 2 Anxas HIE dzve	51-64 EWV (opmut	65 and older One of the control of	tally river	1 1, fa_



-						
	Privacy Act of 1974, 5 U.S.C. § 552a durs Privacy Act of 1974, 5 U.S.C. § 552a dures mail: Dow would you like to see Bull Shoals Lake in 20 years? Close to the way it S NOW that about Bull Shoals Lake is most important to you? What is the least important to you? Keep it in its natural state of mountain access Lake Roads					
Your N	ivacy A	ct of	1974.	5 U.S	5.C. § 5	52a
	What about Bull Shoals Lake is most important to you? What is the least important to you? What about Bull Shoals Lake is most important to you? What is the least important to you? Keep if in it's natural state if maintain access Lake. Roads What changes, if any, would you like to see at the lake? See Commit access Lake. The 200 distance from now owned residental property to the lake to obtain a dock permit is ridiculous. There should be more flexabity on wanting to have one. This should be not property to help with the Corps bounder of Model ike you to visit our property. Comments may be submitted vis mail, email, fax or the project website with attention to Dana Coburn, Chief, Environmental Branch, Planning and Environmental, USACE, Little Rock District, P.O. Box 867, Little Rock, AR 72203. Fax: (501) 324-5505. Email: CESWI-BSMasterPlan@usace.army.mil Website: http://go.usa.gov/5hGF					
E-mail: How would you like to see Bull Shoals Lake in 20 years? Close to the way it is now. What about Bull Shoals Lake is most important to you? What is the least important to you? Keep it in its natoral state of maintain access Lake Roads What changes, if any, would you like to see at the lake? See Commit below. Additional comments on the Master Plan Revision or about issues that should be studied: The 200 distance from your owned residented property to the lake to obtain a dork permit is ridiculous. There should be more flexabition on wanting to have one. This should he more room to satisfy property owners who help with the Corps boundings who help with the Corps boundings. Browled like you to just our plop Comments may be submitted via mail, email, arouth project website with attention to: Dana Coburn, Chief, Environmental Branch, Planning and Environmental, USACE, Little Rock District, P.O. Box 867, Little Rock, AR 72203. Fax: (501) 324-5605, Email: CESWL-BSMasterPlan@usace.army.mil						
Feel free to take an extra form and send it back by September 30, 2014, to USACE at the addresses below. Your N Privacy Act of 1974, 5 U.S.C. § 552a Addres E-mail: How would you like to see Bull Shoals Lake in 20 years? Close to the way it is now. What about Bull Shoals Lake is most important to you? What is the least important to you? Keep it in it's natoral state is maintain access Lake. Roads What changes, if any, would you like to see at the lake? See Commit below. Additional comments on the Master Plan Revision or about issues that should be studied: The 200 distance from your owned residental property to the head have to obtain a dock permit is ridiculous. They should be more flexabity on want to have one. This should be more flexabity on want to have one. This should be not enough to solve the property owners who halp with the Corps boundries would like you to visit our disconnents may be submitted via mail, email, fax or the project website with attention to Dana Coburn, Chief, Environmental Branch, Planning and Environmental USACE, Little Rock District, Po. Box 867, Little Rock, AR 72203. Fax: (501) 324-5605, Email: CESWI-BSMasterPlan@usace.army.mil						
		•			•	
How would ye	ou like to see Bu	II Shoals Lak	e in 20 years	Close	to the wi	ay it
					•	<i>1</i>
-						
		·			,	
What about B	Bull Shoals Lake	is most ímpo	rtant to you?	What is the l	east important to	VOU?
Roads				7		
, , , , , , , , , , , , , , , , , , , ,	,					
	- '7				- 1 L-	.(
wnat change	s, if any, would	you like to se	e at the lake?	see (sommit be	40W
						
.,,					-V	,
	1 1 1	_			R	···
	A	4			- 1	_
be mor	ve flexal	sity on	wanting	to have	one. Thi	c Should
be more	e room t	o satist	y proper	ty own		حام
	•		, ,			
Environmenta	•					k, AR 72203.
	Fax: (501	•			.army.mii	
Written o	comments must be p	oostmarked, e-r	nailed, faxed, or	otherwise subm	itted by September 30), 2014.
Age	18 – 29	30 – 40	41 – 50	51 – 64	65 and older	
(optional)	\bigcirc	\bigcirc	\bigcirc		\bigcirc	



Please use this form to respond to the following three questions that will be asked in this workshop. You may also use this form to provide additional comments about how you would like to see the Bull Shoals Lake Master Plan revised or on the issues that should

be studied before a decision is made on Master Plan revisions. Feel free to take an extra form and send it back by September 30, 2014, to USACE at the addresses below. ivacy Act of 1974, 5 U.S.C. **Address** E-mail: How would you like to see Bull Shoals Lake in 20 years? What about Bull Shoals Lake is most important to you? What is the least important to you? What changes, if any, would you like to see at the lake?_ Additional comments on the Master Plan Revision or about issues that should be studied: Comments may be submitted via mail, email, fax or the project website with attention to: Dana Coburn, Chief, Environmental Branch, Planning and Environmental, USACE, Little Rock District, P.O. Box 867, Little Rock, AR 72203. Fax: (501) 324-5605, Email: CESWL-BSMasterPlan@usace.army.mil Website: http://go.usa.gov/5hGF Written comments must be postmarked, e-mailed, faxed, or otherwise submitted by September 30, 2014. 65 and older Age 18 - 2930 - 4041 - 5051 - 64(optional)



Please use this form to respond to the following three questions that will be asked in this workshop. You may also use this form to provide additional comments about how you would like to see the Bull Shoals Lake Master Plan revised or on the issues that should be studied before a decision is made on Master Plan revisions.

	ivacy <i>P</i>	ct of	1974,	5 U.S	.C. § 552a	
Address E-mail:						
AS FO		GGS AS	POSSIS	316 · WG	HAVE A BEAUTIFUL S BEAUTIFIX PEACEF	_ <u>_</u>
	ull Shoals Lake	-	_		east important to you?	
What changes	s, if any, would	you like to se	ee at the lake	· Vory F	(e)	
Additional cor	mments on the	Master Plan F	Revision or at	oout issues th	at should be studied:	
Environmental	l Branch, Planning a Fax: (501	and Environmen) 324-5605, Ema Website	tal, USACE, Little ail: <u>CESWL-BSMa</u> e: http://go.usa.g	: Rock District, P. IsterPlan@usace Bov/5hGF	tention to: Dana Coburn, Chief, O. Box 867, Little Rock, AR 72203. .army.mil tted by September 30, 2014.	
Age (optional)	18 – 29	30 – 40	41 – 50	51 – 64	65 and older	



Your Na Address	ivacy <i>F</i>	Act of	1974,	5 U.S	S.C. § 5	552a
E-mail:						
How would you	ou like to see Bu	ull Shoals Lal	ke in 20 years	o? <u>Not</u>	L.Ke LA. Back Up	Ky of Ozak
	Bull Shoals Lake					
What changes	s, if any, would	you like to so	ee at the lake	? Aight Campa	NOW TI	hing ure
Additional col	mments on the	Master Plan 1 kg kg/s 1 a s Char	Revision or a	bout issues th	at should be stu wauld Li	udied:
Environmenta	may be submitted of the state o	and Environmer 2) 324-5605, Em Website	ntal, USACE, Littl ail: <u>CESWL-BSM</u> e: http://go.usa.	e Rock District, P asterPlan@usace gov/5hGF	O. Box 867, Little R <u>army.mil</u>	ock, AR 72203.
Age (optional)	18 – 29	30 – 40	41 – 50	51 – 64	65 and older	



Please use this form to respond to the following three questions that will be asked in this workshop. You may also use this form to provide additional comments about how you would like to see the Bull Shoals Lake Master Plan revised or on the issues that should be studied before a decision is made on Master Plan revisions.

Your Na Pr	vacy A	ct of '	1974,	5 U.S	.C. § 552a	
Address						
E-mail:						
How would yo	u like to see Bu	ull Shoals Lak	ce in 20 years	? 195	15	
					1990	
	ull Shoals Lake - Qu 1еТ	•	=	What is the I	east important to you?	
•						
			e at the lake	? Kess S	'KI BANT'S	
	ecks + Co	VE >		· · · · · · · · · · · · · · · · · · ·		
_					at should be studied:	
					priess To	
					· · · · · · · · · · · · · · · · · · ·	
	Branch, Planning	and Environmen	tal, USACE, Little	e Rock District, P.	tention to: Dana Coburn, Chie O. Box 867, Little Rock, AR 72	•
	Fax: (503	•	e: http://go.usa.	aster Plan@usace gov/5hGF	<u>.army.mii</u>	
Written co	omments must be			-	itted by September 30, 2014.	
Age (optional)	18 – 29	30 – 40	41 – 50	51 – 64	65 and older	
						



Your Na Privacy Act of 1974, 5 U.S.C. § 552a Address
E-mail:
How would you like to see Bull Shoals, Lake in 20 years? <u>Reflect Control</u> : 10.55 e. catic, water level Changes.
What about Bull Shoals Lake is most important to you? What is the least important to you?
Rid the take of Tyson Farms pallution from their Poultry Forms?
Everyone who can help; should in regard to the Zebra MISSELL'S problem. Call me with any ideas for control What changes, if any, would you like to see at the lake? No more 10 foot
unter level changes overnight.
Additional comments on the Master Plan Revision or about issues that should be studied:
Anyone who once had a dock permit should be able to go to the front of the line to reapply!
Comments may be submitted via mail, email, fax or the project website with attention to: Dana Coburn, Chief, Environmental Branch, Planning and Environmental, USACE, Little Rock District, P.O. Box 867, Little Rock, AR 72203. Fax: (501) 324-5605, Email: CESWL-BSMasterPlan@usace.army.mil
Website: http://go.usa.gov/5hGF Written comments must be postmarked, e-mailed, faxed, or otherwise submitted by September 30, 2014.
Age 18 – 29 30 – 40 41 – 50 51 – 64 65 and older (optional)



Please use this form to respond to the following three questions that will be asked in this workshop. You may also use this form to provide additional comments about how you would like to see the Bull Shoals Lake Master Plan revised or on the issues that should be studied before a decision is made on Master Plan revisions.

Addres	acy A	Ct Oi	1974,	5 U.S	o.C. § 552a	
E-mail	U				,	
How would you THAN IT I IN THE OD LOT MORE	like to see Bu LS Now. ZARKS. PWC 5.			? <u>NOT</u> EP THE D BIG	BEST-KEPT SECK	
	EAN, REL WHOLE A EL'S STI TO KEE		rtant to you? SPARSELY AFFIE, D — NOT ELECTRI SOLAR	USEO — ('D — SO MI	east important to you? LIKE TO SEE VICH FUCTUATION ERVICE AT MY	THE Dack
	if any, would	you like to se しら.	e at the lake	? FEWE	R BIG SPEED	
I'D LIKE ZONES — ONLINE — I THINK A LINE SHOL Comments ma Environmental B	MARE THE CHANGE AND HAVE ay be submitted veranch, Planning a Fax: (501)	AT'S US AT'S US WHO HA ACESS ia mail, email, fa nd Environment) 324-5605, Ema Website	ACCE. THE M. S LAND AT RIGHTS ax or the project al, USACE, Little iii: CESWL-BSMa : http://go.usa.g	THE DA AP WET THAT TO THE t website with at e Rock District, P. esterPlan@usace gov/5hGF	at should be studied: DOCK FERM IT TO BE APPLIANT ADJOINS THE SHORELINE A tention to: Dana Coburn, Chief, O. Box 867, Little Rock, AR 7220 army.mil	
Age (optional)	18 – 29	30 – 40	41-50	51-64	65 and older	



Your Na Address	vacy A	ct of	1974,	5 U.S	S.C. § 552a	
E-mail:		\mathcal{C}				
	ou like to see Bu				the same as it is taken.	
What about B	ull Shoals Lake	is most impo	rtant to you?	What is the I	east important to you?	
- a	Jarity ruy habdensi	ral aspecty verga		wildlife und the	vicinim apportunities	cklreek
What changes	s, if any, would y	you like to se	e at the lake?)		
Additional con	nments on the I				at should be studied: Pkase	
Corps has	usufteo captureo evaluata (with boot	nu monmé	Morning)	vertine areas 4 those to work since the	.
	Branch, Planning a	nd Environment) 324-5605, Em a	tal, USACE, Little nil: <u>CESWL-BSMa</u>	Rock District, P. sterPlan@usace	tention to: Dana Coburn, Chief, O. Box 867, Little Rock, AR 72203. .army.mil	
Written co	omments must be p		: http://go.usa.g nailed, faxed, or	•	itted by September 30, 2014.	
Age (optional)	18-29	30 – 40	41-50	51 – 64	65 and older	



Feel free to take an	extra form and sen	d it back by Septer	mber 30, 2014, to 1974	USACE at the add	S.C. §	552a
Address:	i i si si j			-, -		
E-mail:						
BULL SHOP MIGH DEN REGURRDI THEY LEA. THEY REI What about Bu	PLS STAY DE NSITP DE NG LEASE SE A PROPE NAIN OPE ull Shoals Lake	THE WAY VELOPME ING- TO FRT," WIT W TO THE is most impo	TT IS CONTOURS IN OFVERON OF PROPERTY OF PROPERTY OF THE PROPE	PRENTY 9 4 LO PLSO PRENTS (CH) PWHAT IS THE	east important to	MORE STEPULATION OT IF Ca) THAT Oyou?
ITS A					urai Area	<u> </u>
LIKE TOM	AVE A BO	AT DOCK	BUT N	AT AT TH	ESSABLEP I E COST OF B OR LAUE O	IULL
GET MORE	INPUT !	FROM LOC	AL PEOSL	E ABOUT	at should be stud DEVELOSTI BUCK CREEK,	v 6-
Environmental	Branch, Planning Fax: (50:	and Environmen 1) 324-5605, Ema Website	tal, USACE, Little ail: <u>CESWL-BSM</u> e: http://go.usa.	e Rock District, P. asterPlan@usace gov/5hGF	tention to: Dana Cob O. Box 867, Little Roc army.mil	ck, AR 72203.
Age (optional)	18 – 29	30 – 40	41 – 50	51 – 64	65 and older	



Please use this form to respond to the following three questions that will be asked in this workshop. You may also use this form to provide additional comments about how you would like to see the Bull Shoals Lake Master Plan revised or on the issues that should be studied before a decision is made on Master Plan revisions.

Feel free to take an extra form and send it back by September 30, 2014, to USACE at the addresses below. rivacy Act of 1974, 5 U.S.C. § 552a Address: E-mail: How would you like to see Bull Shoals Lake in 20 years? Not like the lake of What about Bull Shoals Lake is most important to you? What is the least important to you? _____ What changes, if any, would you like to see at the lake?___ Additional comments on the Master Plan Revision or about issues that should be studied: Comments may be submitted via mail, email, fax or the project website with attention to: Dana Coburn, Chief, Environmental Branch, Planning and Environmental, USACE, Little Rock District, P.O. Box 867, Little Rock, AR 72203. Fax: (501) 324-5605, Email: CESWL-BSMasterPlan@usace.army.mil Website: http://go.usa.gov/5hGF Written comments must be postmarked, e-mailed, faxed, or otherwise submitted by September 30, 2014. Age 18 - 2930 - 4041 - 5051 - 64. 65 and older (optional)



Please use this form to respond to the following three questions that will be asked in this workshop. You may also use this form to provide additional comments about how you would like to see the Bull Shoals Lake Master Plan revised or on the issues that should be studied before a decision is made on Master Plan revisions.

Your Na	rivacy <i>i</i>	Act of	1974	4, 5 U	.S.C	. § 552a
Address E-mail:						
How would y	you like to see B ウスタルバケ	uli Shoals Lak	ce in 20 years	? <u>No</u>	t Lik	LAKE
CLE	AR. WA	+6.	-	? What is the	least import	ant to you?
	Boat.	TRAIS	F			
	es, if any, would MOR と	•	ee at the lake	?		
Additional co	omments on the				nat should be	e studied:
Tha	NK YOU	for	, AS	King	OUR.	Opied
	s may be submitted al Branch, Planning Fax: (50)	and Environmen 1) 324-5605, Em	tal, USACE, Littl	e Rock District, P asterPlan@usace	.O. Box 867, Lit	
Written	comments must be		,		nitted by Septe	mber 30, 2014.
Age (optional)	18 – 29	30 – 40	41-50	51-64	65 and old	der



Your Nar Address:	rivacy <i>i</i>	Act of	1974	, 5 U.	S.C. § 552a
E-mail:					
How would ye	ou like to see B	uli Shoals Lai	ke in 20 years	? Keepine	ake and
	urrounding	area nu	ch as it i	is - "	
Attraction			***************************************		
		······································			A LANGE TO THE RESERVE TO THE RESERV
What about B	Bull Shoals Lake	is most impo	ortant to you?	What is the	least important to you?
leasing !	nay ground	s Manag	ing Parks a	ind marin	ઇ ,
	<i>V</i> •	· · ·	V		/
Vo Nox (Uant anno	ercial busi	ness - such	CUTIL KOOL	s, Rathanant, built
-70 D.10	w in the	party of	ROWET - LIKE	SHELL NIW!	/-
			· ·		
What change	s, if any, would	you like to se	e at the lake	2	
RIMOVA	ible of mari	nec sells	of a chal	, - TO K	eep lakes safe and
For	Pamily acti	vity.			
	U	9			
Additional co	mments on the	Master Plan	Revision or ab	out issues th	nat should be studied:

			-		
	l Branch, Planning	and Environmen	• •	Rock District, P	ttention to: Dana Coburn, Chief, LO. Box 867, Little Rock, AR 72203. e.armv.míl
	,50		e: http://go.usa.g		orennesses de la
Written o	comments must be			_	nitted by September 30, 2014.
Age	18 – 29	30 – 40	41 – 50	51 – 64	65 and older
(optional)					$\langle X \rangle$



Please use this form to respond to the following three questions that will be asked in this workshop. You may also use this form to provide additional comments about how you would like to see the Bull Shoals Lake Master Plan revised or on the issues that should be studied before a decision is made on Master Plan revisions.

Your Nar Address:	ivacy A	ct of	1974,	5 U.S	.C. § 552	2a
E-mail:				,		
NOT a	ou like to see Bu	De Corp Obyp algn	13 inch nd will eat j'ob	uling tulo: 16	CAMPGOODE E CORPS IN INN INC APROCE	The panys
What about B	mportan	is most impo	rtant to you?	What is the I	east important to y	ou?
What change Sales Salaty Judhal a	s, if any, would y COM DOGS and Java Can be b	ou like to se	e at the lake	Premouse Surants	raf g all Lancer La redise	he) 15
Additional con	mments on the I	Master Plan F	Revision or ab	out issues the Company of the Compan	at should be studied	d:
Environmenta	l Branch, Planning a Fax: (501	nd Environmen 324-5605, Em a Website	tal, USACE, Little ail: <u>CESWL-BSMa</u> e: http://go.usa.g	Rock District, P. sterPlan@usace gov/5hGF	tention to: Dana Coburn O. Box 867, Little Rock, A army.mil itted by September 30, 2	AR 72203.
Age (optional)	18 – 29	30 – 40	41-50	51 – 64	65 and older	



Please use this form to respond to the following three questions that will be asked in this workshop. You may also use this form to provide additional comments about how you would like to see the Bull Shoals Lake Master Plan revised or on the issues that should be studied before a decision is made on Master Plan revisions.

Address	vacy <i>F</i>	Act of	1974	, 5 U.S	S.C. § 552	2a
How would you for several discounting the	moleons	Stife.	alst of	- ah Cum	sing news apple	
Keep it Court surper of first	Danner And	15 ste y t pitrol	lor our	foreture er. yeur!		you
	il alm	0				
Additional com Where is y grade	maney	Master Plan I	Revision or al	oout issues th	at should be studied:	the
Environmental	Branch, Planning a Fax: (501	and Environmen) 324-5605, Em Website	tal, USACE, Little ail: <u>CESWL-BSMa</u> e: http://go.usa.	e Rock District, P asterPlan@usace gov/5hGF	tention to: Dana Coburn, Ch O. Box 867, Little Rock, AR 7 aarmy.mil itted by September 30, 2014	2203.
Age (optional)	18 – 29	30 – 40	41 – 50	51 – 64	65 and older	



Feel free to take o	an extra form and sen	d it back by Septe	mber 30, 2014, to	USACE at the add	resses below.	\circ
Your N	Ivacy <i>P</i>	Ct ot	1974,	5 U.	S.C. § 552	2a
Addres						
5						
E-mail						
How would y	ou like to see B	uil Shoals Lak	ce in 20 years	?		
		<u> </u>				
				, a		······································
What about F	Bull Shoals Lake	is most impo	ertant to you?	What is the	east important to you	
Fish	in t bo	ating	realic to you.	Wilde is city	cust important to you	
			- American Maria			
	· · · · · · · · · · · · · · · · · · ·				·	. 1
What change	es, if any, would	you like to se	e at the lake	? bette	ould like to	h
John.	Some	1 TV -	trailes	dw	ould like to	
sel 1	none por	tralo				
			<u> </u>			· · · · · · · · · · · · · · · · · · ·
Additional co	mments on the	Master Plan I	Revision or al	oout issues th	at should be studied:_	
	•	·····				
						
	al Branch, Planning	and Environmen		Rock District, P	tention to: Dana Coburn, Ch O. Box 867, Little Rock, AR aarmy.mil	
		Website	e: http://go.usa.	gov/5hGF		
Written	comments must be			-	itted by September 30, 201	4.
Age	18 – 29	30 – 40	41 – 50	51 – 64	65 and older	
(optional)						



	n extra form and sen				
	ivacy A	Act of	1974	, 5 U.S	S.C. § 552a
Address					
E-mail:	<u></u>				
How would yo	ou like to see Bu	ull Shoals Lai	ke in 20 years	? THE	SAME! No more
boat doc	is! Please	2 Timit	the Size	of boat.	7 1

What about R	uil Shoale Lake	is most impo	ertant to you	What is the l	east important to you?
We like	the neac	e! Wild	life is a	reat! (1)e	do not see want
to see	more boa	+ docks.	restrura	its or ba	rs!
Least-	Tourism!				
<u> </u>					
What changes	s, if any, would	you like to se	ee at the lake	? Like in	t the way it is!
	<u> </u>				
_					_
	,			A	at should be studied:
_ why a	lo you w	ant to	<u>develop</u>		
				······································	
	l Branch, Planning	and Environmen	tal, USACE, Littl		tention to: Dana Coburn, Chief, O. Box 867, Little Rock, AR 72203. .army.mil
		Website	e: http://go.usa.	gov/5hGF	
Written co	omments must be	postmarked, e-r	mailed, faxed, oi	otherwise subm	tted by September 30, 2014.
Age	18 – 2 9	30 – 40	41 – 50	51 – 64	65 and older
(optional)					



Please use this form to respond to the following three questions that will be asked in this workshop. You may also use this form to provide additional comments about how you would like to see the Bull Shoals Lake Master Plan revised or on the issues that should be studied before a decision is made on Master Plan revisions.

Feel free to take an extra form and send it back by September 30, 2014, to USACE at the addresses below. Privacy Act of 1974, 5 U.S.C. § 552a **Address** E-mail: How would you like to see Bull Shoals Lake in 20 years? Like it is you Close soon and no home or someto on the What about Bull Shoals Lake is most important to you? What is the least important to you? _____ east emportant in tousin Additional comments on the Master Plan Revision or about issues that should be studied: Comments may be submitted via mail, email, fax or the project website with attention to: Dana Coburn, Chief, Environmental Branch, Planning and Environmental, USACE, Little Rock District, P.O. Box 867, Little Rock, AR 72203. Fax: (501) 324-5605, Email: CESWL-BSMasterPlan@usace.army.mil Website: http://go.usa.gov/5hGF Written comments must be postmarked, e-mailed, faxed, or otherwise submitted by September 30, 2014. Age 18 - 2930 - 4041 - 5051 - 6465 and older (optional)



How would you like to see Bull Shoals Lake in 20 years? furt as it is now, shortine development except By C parks What about Bull Shoals Lake is most important to you? What is the least important to you? What about Bull Shoals Lake is most important to you? What is the least important to you? What changes, if any, would you like to see at the lake? passibly a few you parks and boat Launch? Additional comments on the Master Plan Revision or about issues that should be studied: Comments may be submitted via mail, email, fax or the project website with attention to: Dana Coburn, Chief, Environmental Branch, Planning and Environmental, USACE, Little Rock District, P.O. Box 867, Little Rock, AR 7220 Fax: (501) 324-5605, Email: CESWI-BSMasterPlan@usace.army.mil Website: http://go.usa.gov/5hGF Written comments must be postmarked, e-mailed, faxed, or otherwise submitted by September 30, 2014. Age 18-29 30-40 41-50 51-64 65 and older		n extra form and sen					FFO.
How would you like to see Bull Shoals Lake in 20 years? furt as it is now, shortine development except By C parks What about Bull Shoals Lake is most important to you? What is the least important to you? What about Bull Shoals Lake is most important to you? What is the least important to you? What changes, if any, would you like to see at the lake? passibly a few you parks and boat Launch? Additional comments on the Master Plan Revision or about issues that should be studied: Comments may be submitted via mail, email, fax or the project website with attention to: Dana Coburn, Chief, Environmental Branch, Planning and Environmental, USACE, Little Rock District, P.O. Box 867, Little Rock, AR 7220 Fax: (501) 324-5605, Email: CESWI-BSMasterPlan@usace.army.mil Website: http://go.usa.gov/5hGF Written comments must be postmarked, e-mailed, faxed, or otherwise submitted by September 30, 2014. Age 18-29 30-40 41-50 51-64 65 and older	Your Na	ivacy /	4Ct Of	19/4	, 5 U.	S.C. 3	5528
How would you like to see Bull Shoals Lake in 20 years? furt as it 15 May hostine development except By parks What about Bull Shoals Lake is most important to you? What is the least important to you? Water Quality + undeveloped areas Leat - bevelopment What changes, if any, would you like to see at the lake? passibly a few moy parks and boat Launchs Additional comments on the Master Plan Revision or about issues that should be studied: Comments may be submitted via mail, email, fax or the project website with attention to: Dana Coburn, Chief, Environmental Branch, Planning and Environmental, USACE, Little Rock District, P.O. Box 867, Little Rock, AR 7220 Fax: (501) 324-5605, Email: CESWL-BSMasterPlan@usace.army.mil Website: http://go.usa.gov/5hGF Written comments must be postmarked, e-mailed, faxed, or otherwise submitted by September 30, 2014. Age 18-29 30-40 41-50 51-64 65 and older	Address						
How would you like to see Bull Shoals Lake in 20 years? furt as it 15 May hostine development except By parks What about Bull Shoals Lake is most important to you? What is the least important to you? Water Quality + undeveloped areas Leat - bevelopment What changes, if any, would you like to see at the lake? passibly a few moy parks and boat Launchs Additional comments on the Master Plan Revision or about issues that should be studied: Comments may be submitted via mail, email, fax or the project website with attention to: Dana Coburn, Chief, Environmental Branch, Planning and Environmental, USACE, Little Rock District, P.O. Box 867, Little Rock, AR 7220 Fax: (501) 324-5605, Email: CESWL-BSMasterPlan@usace.army.mil Website: http://go.usa.gov/5hGF Written comments must be postmarked, e-mailed, faxed, or otherwise submitted by September 30, 2014. Age 18-29 30-40 41-50 51-64 65 and older							
How would you like to see Bull Shoals Lake in 20 years? furt as it 15 May hostine development except By parks What about Bull Shoals Lake is most important to you? What is the least important to you? Water Quality + undeveloped areas Leat - bevelopment What changes, if any, would you like to see at the lake? passibly a few moy parks and boat Launchs Additional comments on the Master Plan Revision or about issues that should be studied: Comments may be submitted via mail, email, fax or the project website with attention to: Dana Coburn, Chief, Environmental Branch, Planning and Environmental, USACE, Little Rock District, P.O. Box 867, Little Rock, AR 7220 Fax: (501) 324-5605, Email: CESWL-BSMasterPlan@usace.army.mil Website: http://go.usa.gov/5hGF Written comments must be postmarked, e-mailed, faxed, or otherwise submitted by September 30, 2014. Age 18-29 30-40 41-50 51-64 65 and older	E-mail:						
What about Bull Shoals Lake is most important to you? What is the least important to you?							
What about Bull Shoals Lake is most important to you? What is the least important to you?	How would yo	u like to see B	ull Shoals Lak	e in 20 years'	· fust	as it	<i>/</i> S
What about Bull Shoals Lake is most important to you? What is the least important to you? (Dater Quality + Under lapel areas What changes, if any, would you like to see at the lake? possibly a few move parks and boat Laureus Additional comments on the Master Plan Revision or about issues that should be studied: Comments may be submitted via mail, email, fax or the project website with attention to: Dana Coburn, Chief, Environmental Branch, Planning and Environmental, USACE, Little Rock District, P.O. Box 867, Little Rock, AR 7220 Fax: (501) 324-5605, Email: CESWL-BSMasterPlan@usace.army.mil Website: http://go.usa.gov/5hGF Written comments must be postmarked, e-mailed, faxed, or otherwise submitted by September 30, 2014. Age 18-29 30-40 41-50 51-64 65 and older	Mow,	No	Shorlin	e deve	lopmen	t excep	+
What changes, if any, would you like to see at the lake? passibly a few way parks and boat Launchs Additional comments on the Master Plan Revision or about issues that should be studied: Comments may be submitted via mail, email, fax or the project website with attention to: Dana Coburn, Chief, Environmental Branch, Planning and Environmental, USACE, Little Rock District, P.O. Box 867, Little Rock, AR 7220 Fax: (501) 324-5605, Email: CESWL-BSMasterPlan@usace.army.mil Website: http://go.usa.gov/5hGF Written comments must be postmarked, e-mailed, faxed, or otherwise submitted by September 30, 2014. Age 18-29 30-40 41-50 51-64 65 and older	for	parks					
What changes, if any, would you like to see at the lake? passibly a few way parks and boat Launchs Additional comments on the Master Plan Revision or about issues that should be studied: Comments may be submitted via mail, email, fax or the project website with attention to: Dana Coburn, Chief, Environmental Branch, Planning and Environmental, USACE, Little Rock District, P.O. Box 867, Little Rock, AR 7220 Fax: (501) 324-5605, Email: CESWL-BSMasterPlan@usace.army.mil Website: http://go.usa.gov/5hGF Written comments must be postmarked, e-mailed, faxed, or otherwise submitted by September 30, 2014. Age 18-29 30-40 41-50 51-64 65 and older		-					
What changes, if any, would you like to see at the lake? passibly a few way parks and boat Launchs Additional comments on the Master Plan Revision or about issues that should be studied: Comments may be submitted via mail, email, fax or the project website with attention to: Dana Coburn, Chief, Environmental Branch, Planning and Environmental, USACE, Little Rock District, P.O. Box 867, Little Rock, AR 7220 Fax: (501) 324-5605, Email: CESWL-BSMasterPlan@usace.army.mil Website: http://go.usa.gov/5hGF Written comments must be postmarked, e-mailed, faxed, or otherwise submitted by September 30, 2014. Age 18-29 30-40 41-50 51-64 65 and older							
What changes, if any, would you like to see at the lake? passibly a few way parks and boat Launchs Additional comments on the Master Plan Revision or about issues that should be studied: Comments may be submitted via mail, email, fax or the project website with attention to: Dana Coburn, Chief, Environmental Branch, Planning and Environmental, USACE, Little Rock District, P.O. Box 867, Little Rock, AR 7220 Fax: (501) 324-5605, Email: CESWL-BSMasterPlan@usace.army.mil Website: http://go.usa.gov/5hGF Written comments must be postmarked, e-mailed, faxed, or otherwise submitted by September 30, 2014. Age 18-29 30-40 41-50 51-64 65 and older	What about B	ull Shoals Lake	is most impo	rtant to you?	What is the l	east important t	o vou?
What changes, if any, would you like to see at the lake? passibly a few way parks and boat Launchs Additional comments on the Master Plan Revision or about issues that should be studied: Comments may be submitted via mail, email, fax or the project website with attention to: Dana Coburn, Chief, Environmental Branch, Planning and Environmental, USACE, Little Rock District, P.O. Box 867, Little Rock, AR 7220 Fax: (501) 324-5605, Email: CESWL-BSMasterPlan@usace.army.mil Website: http://go.usa.gov/5hGF Written comments must be postmarked, e-mailed, faxed, or otherwise submitted by September 30, 2014. Age 18-29 30-40 41-50 51-64 65 and older	wate	T Qua	1,74+	underel	spel as	eas	J 704.
What changes, if any, would you like to see at the lake? passibly a flw way parks and boat Lawrers Additional comments on the Master Plan Revision or about issues that should be studied: Comments may be submitted via mail, email, fax or the project website with attention to: Dana Coburn, Chief, Environmental Branch, Planning and Environmental, USACE, Little Rock District, P.O. Box 867, Little Rock, AR 7220 Fax: (501) 324-5605, Email: CESWL-BSMasterPlan@usace.army.mil Website: http://go.usa.gov/5hGF Written comments must be postmarked, e-mailed, faxed, or otherwise submitted by September 30, 2014. Age 18-29 30-40 41-50 51-64 65 and older			<u> </u>				
What changes, if any, would you like to see at the lake? passibly a flw way parks and boat Lawrers Additional comments on the Master Plan Revision or about issues that should be studied: Comments may be submitted via mail, email, fax or the project website with attention to: Dana Coburn, Chief, Environmental Branch, Planning and Environmental, USACE, Little Rock District, P.O. Box 867, Little Rock, AR 7220 Fax: (501) 324-5605, Email: CESWL-BSMasterPlan@usace.army.mil Website: http://go.usa.gov/5hGF Written comments must be postmarked, e-mailed, faxed, or otherwise submitted by September 30, 2014. Age 18-29 30-40 41-50 51-64 65 and older	1 = = #	<u> </u>		- L		·	
Additional comments on the Master Plan Revision or about issues that should be studied: Comments may be submitted via mail, email, fax or the project website with attention to: Dana Coburn, Chief, Environmental Branch, Planning and Environmental, USACE, Little Rock District, P.O. Box 867, Little Rock, AR 7220 Fax: (501) 324-5605, Email: CESWL-BSMasterPlan@usace.army.mil Website: http://go.usa.gov/5hGF Written comments must be postmarked, e-mailed, faxed, or otherwise submitted by September 30, 2014. Age 18-29 30-40 41-50 51-64 65 and older	Lead		343410PM	ceu			
Additional comments on the Master Plan Revision or about issues that should be studied: Comments may be submitted via mail, email, fax or the project website with attention to: Dana Coburn, Chief, Environmental Branch, Planning and Environmental, USACE, Little Rock District, P.O. Box 867, Little Rock, AR 7220 Fax: (501) 324-5605, Email: CESWL-BSMasterPlan@usace.army.mil Website: http://go.usa.gov/5hGF Written comments must be postmarked, e-mailed, faxed, or otherwise submitted by September 30, 2014. Age 18-29 30-40 41-50 51-64 65 and older							
Additional comments on the Master Plan Revision or about issues that should be studied: Comments may be submitted via mail, email, fax or the project website with attention to: Dana Coburn, Chief, Environmental Branch, Planning and Environmental, USACE, Little Rock District, P.O. Box 867, Little Rock, AR 7220 Fax: (501) 324-5605, Email: CESWL-BSMasterPlan@usace.army.mil Website: http://go.usa.gov/5hGF Written comments must be postmarked, e-mailed, faxed, or otherwise submitted by September 30, 2014. Age 18-29 30-40 41-50 51-64 65 and older	What changes	. if any, would	vou like to se	e at the lake:	02556/	e a few	MANT
Additional comments on the Master Plan Revision or about issues that should be studied: Comments may be submitted via mail, email, fax or the project website with attention to: Dana Coburn, Chief, Environmental Branch, Planning and Environmental, USACE, Little Rock District, P.O. Box 867, Little Rock, AR 7220 Fax: (501) 324-5605, Email: CESWL-BSMasterPlan@usace.army.mil Website: http://go.usa.gov/5hGF Written comments must be postmarked, e-mailed, faxed, or otherwise submitted by September 30, 2014. Age 18-29 30-40 41-50 51-64 65 and older	parKs	and	boat La	unchs	7		
Comments may be submitted via mail, email, fax or the project website with attention to: Dana Coburn, Chief, Environmental Branch, Planning and Environmental, USACE, Little Rock District, P.O. Box 867, Little Rock, AR 7220 Fax: (501) 324-5605, Email: CESWL-BSMasterPlan@usace.army.mil Website: http://go.usa.gov/5hGF Written comments must be postmarked, e-mailed, faxed, or otherwise submitted by September 30, 2014. Age 18-29 30-40 41-50 51-64 65 and older							
Comments may be submitted via mail, email, fax or the project website with attention to: Dana Coburn, Chief, Environmental Branch, Planning and Environmental, USACE, Little Rock District, P.O. Box 867, Little Rock, AR 7220 Fax: (501) 324-5605, Email: CESWL-BSMasterPlan@usace.army.mil Website: http://go.usa.gov/5hGF Written comments must be postmarked, e-mailed, faxed, or otherwise submitted by September 30, 2014. Age 18-29 30-40 41-50 51-64 65 and older				****			
Environmental Branch, Planning and Environmental, USACE, Little Rock District, P.O. Box 867, Little Rock, AR 7220 Fax: (501) 324-5605, Email: CESWL-BSMasterPlan@usace.army.mil Website: http://go.usa.gov/5hGF Written comments must be postmarked, e-mailed, faxed, or otherwise submitted by September 30, 2014. Age 18-29 30-40 41-50 51-64 65 and older	Additional con	nments on the	Master Plan R	Revision or ab	out issues the	at should be stu	died:
Environmental Branch, Planning and Environmental, USACE, Little Rock District, P.O. Box 867, Little Rock, AR 7220 Fax: (501) 324-5605, Email: CESWL-BSMasterPlan@usace.army.mil Website: http://go.usa.gov/5hGF Written comments must be postmarked, e-mailed, faxed, or otherwise submitted by September 30, 2014. Age 18-29 30-40 41-50 51-64 65 and older				-	. Katalia I		
Environmental Branch, Planning and Environmental, USACE, Little Rock District, P.O. Box 867, Little Rock, AR 7220 Fax: (501) 324-5605, Email: CESWL-BSMasterPlan@usace.army.mil Website: http://go.usa.gov/5hGF Written comments must be postmarked, e-mailed, faxed, or otherwise submitted by September 30, 2014. Age 18-29 30-40 41-50 51-64 65 and older							
Environmental Branch, Planning and Environmental, USACE, Little Rock District, P.O. Box 867, Little Rock, AR 7220 Fax: (501) 324-5605, Email: CESWL-BSMasterPlan@usace.army.mil Website: http://go.usa.gov/5hGF Written comments must be postmarked, e-mailed, faxed, or otherwise submitted by September 30, 2014. Age 18-29 30-40 41-50 51-64 65 and older							
Environmental Branch, Planning and Environmental, USACE, Little Rock District, P.O. Box 867, Little Rock, AR 7220 Fax: (501) 324-5605, Email: CESWL-BSMasterPlan@usace.army.mil Website: http://go.usa.gov/5hGF Written comments must be postmarked, e-mailed, faxed, or otherwise submitted by September 30, 2014. Age 18-29 30-40 41-50 51-64 65 and older		A-1-1-1-1-1-1-1-1-1-1-1-1-1-1-1-1-1-1-1					
Fax: (501) 324-5605, Email: CESWL-BSMasterPlan@usace.army.mil Website: http://go.usa.gov/5hGF Written comments must be postmarked, e-mailed, faxed, or otherwise submitted by September 30, 2014. Age 18 – 29 30 – 40 41 – 50 51 – 64 65 and older		•		• •			
Website: http://go.usa.gov/5hGF Written comments must be postmarked, e-mailed, faxed, or otherwise submitted by September 30, 2014. Age $18-29$ $30-40$ $41-50$ $51-64$ 65 and older	Environmental	_			•		ock, AR 72203.
Written comments must be postmarked, e-mailed, faxed, or otherwise submitted by September 30, 2014. Age $18-29$ $30-40$ $41-50$ $51-64$ 65 and older		1 un. 130.			•	MI VIII VIIII	
_	Written co	omments must be			•	tted by September	30, 2014.
_	8	40. 32	20. 10		P4 04	CF 1.11	
	Age (optional)	18-29	30 – 40	41 - 50	51-64	65 and older	



Please use this form to respond to the following three questions that will be asked in this workshop. You may also use this form to provide additional comments about how you would like to see the Bull Shoals Lake Master Plan revised or on the issues that should be studied before a decision is made on Master Plan revisions.

Your Na Pr Address	vacy A	Act of	1974,	5 U.S	S.C. § 5	52a
E-mail:						
relatively	ou like to see Bu underloped nt like th	asitism	now. Id	notwan	dlike to see is t to see comme e ozorks	tersial
Water gu	ull Shoals Lake ality. The enaft need the Ozarks the water	relatively	someonges	tel use of Alimited.	Theava los	you? size at/bater Elakes!
What changes	, if any, would	you like to se	ee at the lake	? Levaul	d like to see	
	nments on the			oout issues th	at should be studi	ed:
Environmental	Branch, Planning a Fax: (501	and Environmen) 324-5605, Em Website	tal, USACE, Little ail: <u>CESWL-BSMa</u> e: http://go.usa.	e Rock District, P. asterPlan@usace gov/5hGF		k, AR 72203.
Written co Age (optional)	18 – 29	postmarked, e-r 30 – 40	nailed, faxed, or 41 – 50	otherwise subm	65 and older	, 2014.



Feel free to take a	n extra form and send	d it baçk by Septe	ember 30, 2014, to	USACE at the add	resses below.
Your Na	ivacy A	Ct Of	19/4,	5 U.S	S.C. § 552a
Address					
E-mail:					
How would yo	ou like to see Bu	ıll Shoals La	ke in 20 years	o? Lame	
-					
					- MARKW
What about B	Bull Shoals Lake	is most imp	ortant to you? ⁄		east important to you?
assary)	1 rouge	CAMA			
What changes	s, if any, would	you like to s	ee at the lake	? Thore	boat socks if
possile	<u>le</u>		**		· · · · · · · · · · · · · · · · · · ·
Additional cor	mments on the	Master Plan	Revision or al	bout issues th	at should be studied:
B					
					tention to: Dana Coburn, Chief,
Environmenta	_			e Rock District, P <u>asterPlan@usace</u>	O. Box 867, Little Rock, AR 72203.
	1 dx. (301		e: http://go.usa.		adiniyanii
Written c	omments must be		,	•	itted by September 30, 2014.
		,			,
Age	18 – 29	30 – 40	41 – 50	51 – 64	65 and older
(optional)					



Please use this form to respond to the following three questions that will be asked in this workshop. You may also use this form to provide additional comments about how you would like to see the Bull Shoals Lake Master Plan revised or on the Issues that should be studied before a decision is made on Master Plan revisions.

Your Na Pri	vacy A	ct of	1974,	5 U.S	S.C. § 552	2a
E-mail:						
just b I ma and f I pra boats	ke it to ree of to pre	fI ca hat los any m there vent to	an see ng I ho ore do will be he mess	the lake ope to s oks the a size s seen a	see it as cle en exist now e limit to p t Lake Oza	it if an w. Dower rks.
What about B	, , ,	//		, ,	east important to you	7
I +151	hthe la	ke, th	erefore	thef	ishery aspec	<u>+</u>
13 my	13+ COM	cérn,	m/2	nd Conc	ern and m	7 ./
125t	concern	T.	realize	flood	control was	<u>a</u>
orim a	ry reason	for its	& constr	action b	4+ this aft	Pects
me the	1east, 3	Thong	to see	hirdoe	lectric gene	ration
		sed 50	, ,	to reduce	(*) ((*) (use,
	, if any, would y				sh for more	
			,			zw down
	160 TI		2/-/	VE SEEN		
recoing	the spau	ining ce	(0) 70 0	ry Kill	ling the eggs	
Additional con	nments on the N	laster Plan	Revision or al	out issues th	at should be studied:	We
. /	ore pol		in the			
SHEND	ants are	not .	ble to	contro	some of +	he
Camper	3 10ha 0	et dru	ink en	1 3645	e other cam	ners
with	1 1 1/1	avior	A150,1		epit as na	1421
						4 66 1
	55/6/e.1					2b.t.f
					tention to: Dana Coburn, C	
Environmental			ail: <u>CESWL-BSM</u>	•	O. Box 867, Little Rock, AR	. /2203.
	rax: (SUI)				army.mii	
		Website	e: http://go.usa.	gov/5hGF		
Written co	omments must be p	ostmarked, e-r	nailed, faxed, or	otherwise subm	itted by September 30, 20	14.
Age	18 – 29	30 – 40	41 – 50	51-64	65 and older	
(optional)		<u> </u>	72 30	04		
(-						



Please use this form to respond to the following three questions that will be asked in this workshop. You may also use this form to provide additional comments about how you would like to see the Bull Shoals Lake Master Plan revised or on the issues that should be studied before a decision is made on Master Plan revisions.

Your N. 27 Addres	vacy A	ct of 1	1974,	5 U.S.	.C. § 552a	
E-mail:						
E-mail:						
				· Dott	v Fishing -	or many summ
How would yo	ou like to see Bu & kying #	iii Snoais Lak	e in 20 years	Bene	r gusning	
	0,00	2	7			
**************************************	·					
What about B	iuli Shoals Lake	is most impo	rtant to you?	What is the l	east important to you?	
	moortant.					
					rules and keep	
V 1	no me ci	tations.		le thing.		
				0		
					.1 1 0 0	
What change:	s, if any, would	you like to se	e at the lake	7 Have Co	ys, accept disable)
	- In disa		7		4 4 2	
Corp los	nd terg et 7	omy do	Ruth	ch is 100	from any House	<u> </u>
,	<u> </u>					
					at should be studied:	
		~~~~~~~~~~~~~~~~~~~~~~~~~~~~~~~~~~~~~~			nethey assign a	
new Ro	inger, Tele	ne lees	K-heres	ince 197	8. 0	
	· · · · · · · · · · · · · · · · · · ·					
	,,,,,,,,,,,,,,,,,,,,,,,,,,,,,,,,,,,,,,,					
	•				tention to: Dana Coburn, Chief, O. Box 867, Little Rock, AR 7220	
	•		•	asterPlan@usace		
	•		: http://go.usa.			
Written c	omments must be p			-	tted by September 30, 2014.	
Age	18 – 29	30 – 40	41 – 50	51 – 64	65 and older	
(optional)						



Tour I	vacy A	Act of	1974	, 5 U	.S.C. § 5	52a
Addres E-mail:						
- CY	ou like to see Bu		e in 20 years	?		
	/	77.77			egot Imp	none
	ull Shoals Lake	use - eel boo	700) - M	What is the I	east important to you	60076 Worderful
deter later What changes	s, if any, would	et po	be Mor	Jim ove	or et	Nisting
A -	e drew «	Enforces	#	prenent e Fed	Drug Mi	Edr Che
Additional con		Master Plan I	Revision or ab	out issues th	at should be studied:	
	Branch, Planning a	and Environmen .) 324-5605, <b>Em</b> a		Rock District, P. sterPlan@usace	tention to: Dana Coburn, ( O. Box 867, Little Rock, AF .army.mil	
Written co	omments must be	postmarked, e-r	nailed, faxed, or	otherwise subm	itted by September 30, 20	14.
Age (optional)	18 – 29	30 – 40	41 – 50	51 – 64	65 and older	



Please use this form to respond to the following three questions that will be asked in this workshop. You may also use this form to provide additional comments about how you would like to see the Bull Shoals Lake Master Plan revised or on the issues that should be studied before a decision is made on Master Plan revisions.

Your Na Pr Address	ivacy A	ct of 1	1974,	5 U.S	.C. § 55	2a
E-mail:						
	ou like to see Bu	II Shoals Lak	e in 20 years	? Clean	, elean wo	ter
	esil get &	rowded on Jale	le foc		east important to	you?
<i>Th</i>	AS IS A	F\$SHING	LAKE!!			
What change	s, if any, would y	ou like to se	_	If po	mille Cl	lly when
all me	ed repo	wsher	Raus	. Ithe	whole r	des it
Additional co	mments on the M	laster Plan R	tevision or ab	out issues th	at should be stud	ied:
DOES IN US Publ		eas">>	Checkes MAKE ILIKE	Regul REPORT TO EAT	UNCONTAN	E-COLI BLE TOTHE INATED FI
	al Branch, Planning a	nd Environment 324-5605, <b>Em</b> a	· · · · · · · · · · · · · · · · · · ·	Rock District, P. sterPlan@usace	tention to: Dana Cobi O. Box 867, Little Roc army.mil	
Written	comments must be p				itted by September 3	0, 2014.
Age (optional)	18-29	30 – 40	41 – 50	51 – 64	65 a <b>nd</b> older	



Your Na Privacy Act of 1974, 5 U.S.C. § 552a  Address
E-mail: Leading to the second
How would you like to see Bull Shoals Lake in 20 years? JUST LIKE IT IS NOW
What about Bull Shoals Lake is most important to you? What is the least important to you?
CLEAN CLEAR WATER
What changes, if any, would you like to see at the lake? <u>STOCK MORE BASS</u>
Additional comments on the Master Plan Revision or about issues that should be studied:
26 FT LENGTH LIMIT ON BOATS
NOISE LIMIT ON OPEN EXHAUST PIPES
Comments may be submitted via mail, email, fax or the project website with attention to: Dana Coburn, Chief, Environmental Branch, Planning and Environmental, USACE, Little Rock District, P.O. Box 867, Little Rock, AR 72203.  Fax: (501) 324-5605, Email: CESWL-BSMasterPlan@usace.army.mil  Website: http://go.usa.gov/5hGF
Written comments must be postmarked, e-mailed, faxed, or otherwise submitted by September 30, 2014.
Age 18 – 29 30 – 40 41 – 50 51 – 64 65 and older (optional)

#### BULL SHOALS LAKE MASTER PLAN REVISION U.S. ARMY CORPS OF ENGINEERS August 25, 2014, Theodosia, MO

Statement of Privacy Act of 1974, 5 U.S.C. § 552a

Comment 1. Privacy Act of 1974, 5 U.S.C. § 552a own property that join Corps of Engineers lands along Privacy Act of 1974, 5 U.S.C. § 552a Bull Shoals Lake. In addition, I am the Privacy Act of 1974, 5 U.S.C. § 552a we be actively involved in the master planning process. As subsequent comments indicate, we have substantial hydrologic and biologic data related to development of an adequate and accurate master plan and any associated EA or EIS.

#### Comment 2. Privacy Act of 1974, 5 U.S.C. § 552a

Ozark Underground Laboratory Privacy Act of 1974, 5 U.S.C. § 552a

The cave is a designated National Natural Landmark because it has the most diverse cave fauna of any cave west of the Mississippi River.

Comment 3. Tumbling Creek Cave (TCC) provides habitat for three federally endangered species listed under the provisions of the Endangered Species Act (ESA). These are the Tumbling Creek Cavesnail (*Antrobia culveri*), The Grey Bat (*Myotis grisescens*) and the Indiana Bat (*Myotis sodalis*). In addition, the cave provides habitat for the Northern Long-eared Bat (*Myotis septentrionalis*), which has been proposed for federal listing and is likely to be listed.

Comment 4. The management of lands and waters controlled by the Army Corps of Engineers (ACE) significantly impacts bat populations in Tumbling Creek Cave. Big Creek and the Big Creek Arm of Bull Shoals Lake are critical foraging areas for the Gray Bat and the Northern Long-eared Bat. Operation of the lake and management of vegetation on ACE lands impact food availability for these two bat species. This cave is a maternity site for the Gray Bat and nearby food availability may be especially important to juvenile bats. Peak summer populations of Gray Bats in Tumbling Creek Cave are now about 40,000 to 50,000; in the past they have been as large as 150,000.

Comment 5. White Nose Syndrome (WNS) is a fungal disease that has killed several million bats in the eastern United States since it first appeared in New York a few years ago. The fungus associated with the disease appears to have come from Europe and Asia. WNS has spread to the Ozarks in the last year or so and must be expected to cause significant mortality among bats that hibernate in caves. WNS has significantly increased the need for protecting cave-dwelling bat species. Tumbling Creek Cave is an extremely important habitat for bats.

Comment 6. The Tumbling Creek Cavesnail is known to exist only in Tumbling Creek Cave and in the karst groundwater system that connects the cave to springs on Big Creek and in downstream portions of Bear Cave Hollow. These lands are owned exclusively by Tom and Cathy Aley, TCCF, and ACE.

Comment 7. The population of the Tumbling Creek Cavesnail in Tumbling Creek Cave was about 15,000 in 1973 (Greenlee 1974). The current population is about 150. Causes for the decline identified in the Recovery Plan (McKenzie 2003) included deposition of sediment derived from eroding pastureland, and sewage from on-site sewage systems. A subsequently identified problem is predation by the invasive Ringed Crayfish (*Orconeactes neglectus neglectus*).

Comment 8. Tumbling Creek Cave is drained by 20 to 25 springs located along Big Creek and Bear Cave Hollow. The following are important elevations:

- The lowest elevation spring draining the cave is at 670.7 feet msl on Big Creek.
- All springs on Big Creek that drain the cave are inundated by lake water at elevations above 681.0 feet msl. Powerline Spring is at this elevation.
- The highest elevation spring draining the cave is at the natural entrance and is at an elevation of 722.1 feet msl.
- The elevation at which groundwater discharges from the Karst Window is 708.9 feet.
- USACE (2004) showed that the average difference in elevation between lake levels in Big Creek and at Bull Shoals dam was 0.31 feet.

Comment 9. Ringed Crayfish movement into Tumbling Creek Cave is at least enhanced, and perhaps largely due to water levels in the lake in excess of 670.7 feet msl. This is the elevation of the lowest spring that discharges water from Tumbling Creek Cave. The extent of crayfish invasion increases as lake elevations increase up to their maximum of 695 feet.

Comment 10. Capture and removal of the Ringed Crayfish began in June 2011. The program is continuing, and to date in excess of 1,250 crayfish have been captured and removed from the cave. The capture and removal has been funded by TCCF and the Missouri Department of Conservation (MDC). The annual cost is about \$10,000; the program needs to continue. The crayfish are reproducing in the cave and some gravid females have been captured and removed.

Comment 11. Critical Habitat for the Tumbling Creek Cavesnail was designated by the U.S. Fish and Wildlife Service (FWS) and published in the Federal Register for June 28, 2011. The designated Critical Habitat Area encompasses 25 acres and immediately borders ACE lands along Big Creek.

Comment 12. Based on Groundwater Trace TCC-04-01 mean groundwater flow rates for the first arrival of tracer dyes under conditions when lake levels were not inundating any of the springs were as follows; the tracing was conducted when the flow

of the cave stream at the weir in the Big Room was 3.85 cfs (mean annual flow based on 9 years of record is about 4.81 cfs):

- First Right Hand Passage in TCC to Karst Window. 1,250 ft. with first arrival about 90 minutes = 13.9 feet per minute. This is all within the Critical Habitat Area.
- Karst Window to Powerline Spring. 2,650 ft. with first arrival at 205 minutes = 12.9 feet per minute. Much of this is within the Critical Habitat Area.

Comment 13. Groundwater velocities are decreased anytime the lake level exceeds about 670.7 feet. Decreases in groundwater velocity substantially increase sediment deposition within designated Critical Habitat areas for the Cavesnail and reduce the ability of the water to flush sediment through the system. Sedimentation is identified in the Recovery Plan as one of the factors responsible for dramatic decreases in the Cavesnail population. A rule of thumb in sediment transport work is that the ability of water to transport sediment varies with the sixth power of the velocity. In simple terms, if the groundwater velocity is cut in half then 63/64th of the sediment being transported is deposited within the groundwater system. Impacts of this magnitude or greater occur within portions of the Critical Habitat area when lake levels on Bull Shoals are high.

Comment 14. Reallocation of five feet of storage in Bull Shoals Lake to increase downstream flows below the dam will increase lake elevations above 670 feet from an average of 28.4 days to 38.8 days per year. This will increase the adverse impacts that the operation of Bull Shoals Lake has on habitat for the Tumbling Creek Cavesnail.

Comment 15. Operation of the lake in such a manner such that Powerline Spring was never inundated must be evaluated. This spring is at an elevation of 681.0 feet (equivalent to a lake level measured at the dam of 680.7 feet). This approach would ensure minimization of sediment deposition in a major portion of the Critical Habitat Area. A companion, or perhaps alternate, strategy would be a permanently funded program that would ensure essentially no unnatural rates of erosion in the 5,773 acre recharge area for Tumbling Creek Cave.

Comment 16. When ACE management allows lake levels to exceed about 670.7 feet (670.4 feet measured at the dam) the ACE actions decrease the natural groundwater gradient. In the Critical Habitat Area owned by the TCCF the aquifer inhabited by the Cavesnail is confined by a massive chert bed and under moderate to high flow conditions functions as an artesian aquifer. Discharge from this confined aquifer within the Critical Habitat Area occurs from the Karst Window and, to a lesser degree, nearby springs. Especially at elevations greater than 681.0 feet (680.7 feet as measured at the dam) the high levels of the lake unnaturally divert water through the Karst Window and onto the property of the TCCF. ACE has no flowage easement permitting this diversion of water onto our property, and it is our view that this is an unlawful diversion of water which should be ended. Furthermore, this diversion significantly impacts one of the core purposes of the TCCF.

Thank you for your consideration.

#### References

Greenlee, R.E. 1974. Determination of the range of the Tumbling Creek Cavesnail. Missouri Speleology, 14(3), pp. 9-11.

McKenzie, Paul M. 2003. Tumbling Creek Cavesnail (*Antrobia culveri*) recovery plan. Region 3, U.S. Fish and Wildlife Service. 97p.

U.S. Army Corps of Engineers. 2004. Biological assessment for impacts to the Tumbling Creek Cavesnail (*Antrobia culveri*) Gray Bat (*Myotis grisescens*) and Indiana bat (*Myotis sodalis*) relative to the White River Minimum Flow Project. Little Rock, Arkansas District. 19p. + appendix.

Privacy Act of 1974, 5 U.S.C. § 552a

1	THE BULL SHOALS LAKE MASTER PLAN REVISION
2	AND ENVIRONMENTAL ASSESSMENT
3	
4	
5	U.S. ARMY CORPS OF ENGINEERS
6	LITTLE ROCK, DISTRICT
7	
8	
9	COMMENTS TAKEN AT THE FORSYTH PUBLIC HEARING
10	AUGUST 26 TH , 2014
11	
12	
13	COMMENTS
14	GIVEN (1 $^{ m ST}$ )
15	CONVERSATION WITH JAMES FISHER.
16	
17	
18	
19	PATRICIA L. NORRIS, CCR
19 20	PATRICIA L. NORRIS, CCR CERTIFIED COURT REPORTER
19 20 21	
19 20 21 22	CERTIFIED COURT REPORTER
118 119 220 221 222 223	CERTIFIED COURT REPORTER 545 CR 846
19 20 21 22 23	CERTIFIED COURT REPORTER  545 CR 846  OMAHA, ARKANSAS 72662

1 This is the Forsyth, Missouri Corps of Engineer Hearing 2 August 26th, 2014 3 4 WHEREUPON, 5 MR. JAMES FISHER: We are going to go on the record with Privacy Act of 1974, 5 U.S.C. § 552a the K Dock Marina, Privacy Act of 1974, 5 U.S.C. § 552a 6 vacy Act of 1974, 5 U.S.C. § 552a my name is James Fisher, and I'm with the Office of Counsel for Little 8 9 Rock District of the U.S. Army Corps of Engineers. And you were telling me a moment ago, before we went on the record, 10 that you are experiencing some flooding since the lake levels 11 were raised for the White River Minimum Flows? 12 Correct. Right. 13 14 MR. JAMES FISHER: Give us as much detail as possible 15 about what's going on. We're located at Privacy Act of 1974, 5 U.S.C. § 552a 16 Α If you head around that boat launch there's access around the bluff that 21 takes you around to the boat launch. This was raised, I would 22 say probably five years ago, due to the Minimum Flow Act and 23 they had raised the level up four (4) feet on that road to 24 25 accommodate us up to 659.

- 1 COURT REPORTER: You're going to have to speak
- 2 really loud, because it's really loud back here. The sound is
- 3 horrible.
- 4 MR. JAMES FISHER: The background noise.
- 5 A You bet, you bet. And, to accommodate it up to 659,
- 6 and that had been working for us just fine until this year
- 7 when the level suddenly jumped above 659, the minimum was then
- 8 set at 61, it then went to 62.
- 9 Q (MR. FISHER) 661 and 662?
- 10 A Right. At that point, access has now gone to the road
- 11 going around to the boat launch. If you will look at the way
- 12 those levels are set, that puts you right into the spring
- 13 coming up on early summer and that's when our boating activity
- 14 starts. And access to Bull Shoals on our end is fairly
- 15 limited with the high bluffs, so the K Dock area does get used
- 16 quite a bit for recreation. At this point, larger boats, even
- 17 smaller boats will call and want to know if the access road is
- 18 open going to the boat launch. And most of the time this
- 19 year it was not until late summer, it was finally, you know,
- 20 down low enough so we could use it so then people would have
- 21 to choose to go all the way to Forsyth. With the boats
- 22 possibly under the bridge at Forsyth or try to access at the
- 23 Beaver Creek Marina area. And that really took down a lot of
- 24 people that could have been spending money at our location
- 25 with the store and everything that we have, with our nightly
- 26 rentals that we offer at K Dock. People just have no choice.

- 1 They have to choose another access location. So I would just
- 2 like to get an answer from, if it's Arkansas Game and Fish or
- 3 who it is, on if this is going to be addressed, if we can get
- 4 our access back during these high water conditions. And, I
- 5 mean, technically you wouldn't call them high water
- 6 conditions. It sounds like the regular water levels have now
- 7 been increased on top of the minimums. That have taken us up
- 8 to the 662 range. This now puts us at eight (8) different
- 9 stages that I've tried to explain to people where normal is on
- 10 Bull Shoals Lake now, which is very confusing when I'm the
- 11 main source to go to for hundreds and hundreds of people on my
- 12 website and telephone. We're trying to explain all the months
- 13 change now during this and there will be different water
- 14 levels. And unfortunately we are now limited on access for
- 15 several of those months. We have a lot of months we are
- 16 limited now on use for our boat launch.
- 17 MR. JAMES FISHER: Let me just clarify. Now, when the
- 18 lake level is at 661 and 662, your ramp is completely
- 19 inundated, there's no way to launch your boat?
- 20 A No, well, you may have access coming down another road
- 21 to, up to maybe hold up to five vehicles, but it's really
- 22 almost impossible to turn around unless you're using nothing
- 23 more than maybe a seventeen (17) foot boat.
- 24 Q What would you like to see be done in order to correct
- 25 the situation?

- 1 A With the amount of rock there is, mainly this can be
- 2 brought back down the same way they raised it up years ago,
- 3 they scraped the rock off the hill and they raised this road
- 4 up. If we can get the road up above 662, that's still going
- 5 to create access coming around. There's plenty, in my
- 6 opinion, plenty of room. However, then at that point, this
- 7 road will now be above where the boat launch is. So we would
- 8 have to bring in some equipment and more concrete to raise
- 9 the ramp up the way it is. At this point right now, the
- 10 access point is leased to Taney County. I work with the
- 11 Privacy Act of 1974, 5 U.S.C. § 552a(b) , they have just done
- 12 a great job. They have helped us raise our level up to where
- 13 we can get in and out of K Dock now. They raised it up a
- 14 couple of years ago. The Corps' leased it to Taney County, I
- 15 know for five (5) years and I would also like to know, if
- 16 that's going to continue, to see if they're also going to be a
- 17 point of reference for me, if I need anything done or if any
- 18 of our boaters need something done down there.
- 19 Q Okay. And one other thing I think would be helpful to
- 20 us, if we could get some photographic documentation.
- 21 A Sure.
- 22 Q And showing visually what the situation is. I know the
- 23 water has probably come back down.
- 24 A Right. Right.

- 1 Q But, after the next high water event, if you would
- 2 photograph that and then show that the ramp is completely
- 3 inundated when it's at 661 and 662.
- 4 A Absolutely.
- 5 Q It would be very helpful and then we will look into this
- 6 and try to get you an answer as soon as possible.
- 7 A Right. Absolutely, that would be great. Like I said,
- 8 we've become pretty popular now, we're 9 miles from the
- 9 Branson Landing, Bass Pro is sending a lot of people down to
- 10 test drive boats and it's pretty main point for people that
- 11 have never seen Bull Shoals before coming out of Branson,
- 12 Missouri, you know, and being the closest spot. So,
- 13 hopefully we can get this addressed and I'll do everything I
- 14 can. I can get photos for you, whenever we start going up to
- 15 spring, not a problem.
- 16 Q Anything else you'd like to tell us this evening?
- 17 A I believe that should be all for now. I appreciate all
- 18 you guys' help. I have enjoyed it.
- MR. FISHER: All right. Thank you Privacy Act of 1974, 5 U.S.C. § 5522
- 20 A Thank you.

21

22 *************

23

24

25

26

1	
2	REPORTER CERTIFICATE
3	
4	I, Patricia L. Norris, Certified Court Reporter of and
5	for the States of Arkansas and Missouri, do hereby certify
6	that I was present and took down the verbatim statements of
7	Privacy Act of 1974, 5 U.S.C. § 552a and then same was transcribed by me into the
8	foregoing transcript, and
9	I FURTHER CERTIFY THAT same is a true and complete
10	record of what was stated, to the best of my ability.
11	I am not employee nor relative to any counsel or party
12	herein named, and I have no interest, personal or financial
13	in the outcome of these matters.
14	WITNESS MY HAND AND SEAL THIS $27^{\rm th}$ , DAY OF AUGUST, 2014
15	
16	
17	Patricia L. Novris, ECR
18	MO CCR #363
19	AR CCR #243
20	

1	THE BULL SHOALS LAKE MASTER PLAN REVISION
2	AND ENVIRONMENTAL ASSESSMENT
3	
4	
5	U.S. ARMY CORPS OF ENGINEERS
6	LITTLE ROCK, DISTRICT
7	
8	
9	COMMENTS TAKEN AT THE FLIPPIN PUBLIC HEARING
10	AUGUST 27 TH , 2014
11	
12	
13	COMMENTS
14	${ t GIVEN}$ ( ${ t 1}^{ t ST}$ )
	COMMENTS.
17	
18	
19	PATRICIA L. NORRIS, CCR
20	CERTIFIED COURT REPORTER
21	545 CR 846
22	OMAHA, ARKANSAS 72662
23	(PH) 870-365-8923
24	(email) <pre>pat.norris1502@gmail.com</pre>
25	
26	

#### 1 This is the Flippin, Arkansas Corps of Engineer Hearing

- 2 August 27th, 2014
- 3 WHEREUPON,
- 4 Privacy Act of 1974, 5 U.S.C. § 552a
- 5 COURT REPORTER: Okay, we'll get this going here.
- 6 Now, I'm going to put this on my face, this is my recorder,
- 7 and you talk and I will listen and repeat it, okay?
- 8 A Privacy Act of 1974, 5 U.S.C. § 552a Okay.
- 9 COURT REPORTER: Any questions?
- 10 A No.
- 11 COURT REPORTER: Okay. Go right ahead.
- 12 A Privacy Act of 1974, 5 USG. 8 5522 Okay, my comments are, I would like to find
- 13 out why they closed Dam Site Park.
- 14 COURT REPORTER: Repeat that, please?
- 15 A The Dam Site Park. My daughter came last summer from
- 16 Wisconsin to visit us, and we had to drive clear to Peel,
- 17 which was the closest campground she found. Dam Site Park
- 18 was closed for three (3) years, and there's no reason why they
- 19 couldn't put it on the honor system. It doesn't get really
- 20 that much traffic, but it seems to work for the City park.
- 21 So, there's no reason, and then last year you came and the,
- 22 started clearing out everything, the equipment, we couldn't
- 23 use it, they destroyed it. The playground equipment, and
- 24 wooden partitions around the dumpsters, and the wooden things
- 25 around the restrooms they just came with a tractor with a claw
- 26 on it and just ripped it up and took it down. And, you know,

- 1 stuff like that, they're destroying my money. I just want to
- 2 know why. There's a lot of new, young people moving into
- 3 Bull Shoals, and they need someplace for their kids to go and
- 4 they totally destroyed the playground, they've got a slide
- 5 left. They took the swings down, they took the basketball
- 6 courts down and they just tossed them off, made 'em junk, so
- 7 they can't use 'em anymore. And the park caretaker's office,
- 8 they moved that out. They didn't destroy that, they moved it
- 9 out. And the flagpole there, they busted that up and anybody
- 10 that breaks up a flagpole, I don't think much of 'em. And,
- 11 you know, I would just like to know....if they're worried about
- 12 mowing it, if they would give me a lawnmower and some gas, I
- 13 would mow it for 'em. And then my son lives there and he
- 14 would mow it for 'em. There's several people around there
- 15 that would do it. We mow from the street over to the end of
- 16 the park that goes around, because we walk, there's six (6) or
- 17 eight (8) of us that walk our dogs over there, and we mow
- 18 over there so we don't have to wade through the weeds.
- 19 One of the park guys told me two years ago, that somebody
- 20 was coming in there and busting the campsite up. That was the
- 21 people they hired to mow the place. I watched 'em do it. And
- 22 as far as the boat ramp goes, they took all that out, and
- 23 yet they can afford to put a porta-potty down there for the
- 24 fishermen. And they don't get that many people using it. And
- 25 usually, when it's been down there for three (3) or four (4)
- 26 days, somebody tips it over. So, if they're trying to save

money, save it right there. And that's about all I have to 1 Thank you. 2 say. Mr. Fisher came over and visited with 3 WHEREUPON, told him virtually the same things stated on the record to me. 5 6 Privacy Act of 1974, 5 U.S.C. § 552a 7 MR. JAMES FISHER: My name is James Fisher, I'm with the 8 9 Office of Counsel for the Little Rock District of the United States Corps of Engineers. Today day's date is August 27th, 10 We have Privacy Act of 1974, 5 U.S.C. § 552a , Privacy Act of 1974, 5 U.S.C. § 552a 11 2014. would like to make a statement here tonight at the public workshop of the Bull 14 Shoals Master Plan Revision Public Comment Period. 15 you are free to make your comments. 16 17 Privacy Act of 1974, 5 U.S.C. § 552a The, my concerns specifically deal with going through and looking this 21 22 we aren't getting, you're really not telling us much about what they plan to do. 23 24 I am concerned over the fact that you have such issues as revising the water flow and use of water, on agriculture 25

- 1 premises, my concerns also deal with the fact that there is a
- 2 probability that you, that with future planning, that there
- 3 will be a permit system which we will not, as an individual,
- 4 not have much or any control over. We will lose our rights,
- 5 to a certain extent, our right of ownership. Our right to
- 6 use the land as we see fit.
- 7 I am concerned also with the amount of money that has
- 8 been spent on the unknown goals of this plan.
- 9 I'm pretty skeptical that the claim that the Master Plan
- 10 being thirty (30) years old is outdated, you haven't really,
- 11 after going through these explanations here, nobody has
- 12 provided me with any justification why the Master Plan is
- 13 outdated.
- MR. JAMES FISHER: So, you would like to see the current
- 15 Master Plan, basically stay in place, is that what I'm....
- 16 A I would like to see the projected plan, which I do not
- 17 believe that there isn't some form, working form of this new
- 18 Master Plan in place. I do not believe that is not the case.
- 19 I believe that there has been funding and there has been
- 20 planning and we're not seeing it and you guys are not
- 21 presenting it. That, I think, is conclusive with the
- 22 federal government, you have your own goals and ideas of
- 23 what's going to happen. We really have very little impact on
- 24 what you're going to do, but we would at least like to know a
- 25 little ahead of time, uh, what you are going to do.

- 1 You're asking for our input but you're not going telling
- 2 us what you're future plans are. I just do not believe that
- 3 those future plans have not already been partially or
- 4 completely developed.
- 5 Certainly, when you're talking about the water surface
- 6 projects and water zoning programs, I believe there is a lot
- 7 more in place than what you're telling us. Also, I'd just
- 8 kind of like to know the funding of how many employees are
- 9 involved in this. I notice we have a huge number of
- 10 employees here working for the Corps, so in some cases, it
- 11 seems like there are even Fish and Wildlife people here. Who
- 12 is paying for their salaries or are these people donating
- 13 their time?
- And, finally, just what is the budget and how come that
- 15 hasn't been presented? That would not be very difficult for
- 16 you guys to present that budget right here, and we would like
- 17 to know what that is.
- 18 I'm not completely opposed to, we can't change or prevent
- 19 some future growth, what I am concerned about is we being farm
- 20 owners or land owners losing a lot of specific rights without
- 21 having really enough input to prevent that. I've already
- 22 been on the losing end of this situation in another state and
- 23 so my reactions are based, not on what's going on here, but
- 24 from my previous encounters with state and federal government.
- 25 I haven't had much native input with the Corps of Engineers.
- 26 And, by the way, I used to be a Army person, I was a Major in

- 1 the U.S. Army for a number of years, so I don't have any
- 2 animosity, even though it may sound like it. I don't have any
- 3 animosity toward the Army of the Corps of Engineers. I know
- 4 that they are professional organizations. It's just, it would
- 5 be nice if we actually had what I feel is some, I guess the
- 6 magic word now is transparency.
- 7 MR. JAMES FISHER: Uh-huh.
- 8 A I would like to see more transparency about what is going
- 9 on. If they are doing that, I believe, honestly, you would
- 10 get more positive input, you would take away, perhaps my
- 11 unfounded fears about what can happen to us. I think that's
- 12 about enough.
- MR. JAMES FISHER: Privacy Act of 1974, 5 U.S.C. § 55222 do you have anything else
- 14 that you would like to add?
- 15 A Well, I would just like to know further, ahead of time, I
- 16 would like, I guess, if you're talking about specifics, I
- 17 would like to know specifically the property I have, what
- 18 indeed restrictions could be put on that property. And we're
- 19 sitting up overlooking the lake, and our purpose of ownership
- 20 is, we're not high-intensity agriculture, but we do raise
- 21 goats and we will have some cattle there. We don't plan to
- 22 do any tillage of the land. We would like to further develop
- 23 some more ponds on the property, primarily to control erosion,
- 24 which is a problem on our property with the deep gullies that
- 25 are there. And I would say that that would be a positive

- 1 effect because you reduce, it would increase, at least the
- 2 water would not have the silt that is going into the lake now.
- 3 MR. JAMES FISHER: Okay. Let me ask you some specific
- 4 questions. You express a very very strong concern about the
- 5 transparency about this process. What would you like to see
- 6 to make it more open to the public? We feel like we have a
- 7 very transparent process.
- 8 A Well, I think you're trying, but when you ask specific
- 9 questions, we're not getting any specific answers. I mean,
- 10 why, and of course the other question, to me, is how much of
- 11 the funding, obviously, I find it unbelievable that you've
- 12 got all this going on that you haven't started to come up with
- 13 a Master Plan that's got to be started to be in place. If you
- 14 want, but you're telling us specifically, we want to do this,
- 15 what do you say? What's your input on that. In other words,
- 16 if you're talking about, we're going to come in and take,
- 17 require that you have water permits or drainage permits, and
- 18 we're going to require you to be issued these permits and
- 19 we're going to survey your land and determine what you can and
- 20 cannot do on your land. None of this has been discussed.
- 21 None of this, we have no idea exactly what you're planning to
- 22 do.
- 23 MR. JAMES FISHER: Okay, the reason is that we don't
- 24 have a plan at this point. What we are doing is, we are
- 25 asking you and the other members of the public, to give us
- 26 your concerns, as you have tonight on the record. Any

- 1 comments you have, positive/negative, about the current status
- 2 of the lake and the way it's being managed, what you would
- 3 like to see changed, you'd have to the 30th of September to
- 4 submit comments and concerns in writing if you would like to
- 5 do that. Based upon all the information that we collect from
- 6 the public, then we will begin to develop a Draft Master Plan
- 7 Revision. And then we will re-present that to the public
- 8 next year.
- 9 A What if we don't, James, what if we don't like the Plan
- 10 that you develop? Do we have any rights to give input....
- MR. JAMES FISHER: You can make a comment then based upon
- 12 the Draft Plan, we will take those comments and make revisions
- 13 to that Draft Plan that won't be published at that point.
- 14 A Is this going to be in the Federal Register, or what?
- 15 MR. JAMES FISHER: Yes, we do advertise this, and....
- 16 A And here's my concern, James. I've been through this
- 17 rodeo before with the USDA. You can put these things in the
- 18 Federal Register, they decide, you have a little group that
- 19 decides what they're going to accept and what they're not
- 20 going to accept. It's almost like they're, well, I won't say
- 21 any names, but the point is they don't have to agree with what
- 22 people say and they can go ahead and do what they want to
- 23 because it's in the Federal Register. It doesn't mean that
- 24 anybody's comments are going to sway anybody at all. You have
- 25 a group of people that are unelected that are going to
- 26 determine what people can and can't do with their land. And

- 1 that feature bothers me more than anything else. A group of
- 2 people that are unelected, and in some cases actually I really
- 3 doubt whether they have high qualifications to even be doing
- 4 this, and they certainly have their own agenda that they are
- 5 following. And I have seen this over and over again, if you
- 6 pay attention to the Federal Register. It doesn't mean that
- 7 you guys are going to do this, but I mean, it has been a lot
- 8 of this, I honestly believe it's an abuse of the citizens the
- 9 way these programs get started and determined on how they are
- 10 going to do it. What I told you before with the Livestock
- 11 Identification Program is a classic example. Now, that
- 12 doesn't mean that's what you guys are going to do it, but my
- 13 fears are perhaps not justified, but they are certainly real
- 14 to me about that kind of thing.
- MR. JAMES FISHER: I understand your fears but we want to
- 16 hear your concerns.
- 17 A Well, that's fine.
- 18 MR. JAMES FISHER: Also, put all of this in writing and
- 19 you have until the 30th of September.
- 20 A And I know a bunch of other people that would pretty much
- 21 agree with me and I've taken these forms (indicating several
- 22 forms in his hands).
- MR. JAMES FISHER: By all means.
- 24 A I appreciate your professionalism James.
- MR. JAMES FISHER: Well, thank you, sir.

- 1 A You present yourself very well, and so do you (to court
- 2 reporter), as good, I guess as far as an image goes of being
- 3 a good government employee, you're certainly do that.
- 4 MR. JAMES FISHER: It's all about the ears. We're here
- 5 to listen and we want to hear your concerns. And you've
- 6 expressed some very valid concerns and feel free to pass the
- 7 forms out and have your neighbors get back with us.
- 8 A Yes. And for me, the problems that we've got, we don't
- 9 have the information right now, as you said, sooner or later,
- 10 you're going to develop a Plan. And at that point in time, my
- 11 concern is all we're going to be able to do is to comment in
- 12 the Federal Register.
- MR. JAMES FISHER: No, we'll have a forum like this and I
- 14 believe on the time-line it says the summer of 2015, the Plan
- 15 and Draft will be on the web site and you can read it ahead of
- 16 time and you can come back here and tell us what you think
- 17 about it.
- 18 A You're going to have, you're truly going to have face-to-
- 19 face meetings?
- 20 MR. JAMES FISHER: Yes, sir. Just like this.
- 21 A Okay.
- MR. JAMES FISHER: I promise you, and I will be here and I
- 23 will be happy to talk to you then or listen to you then.
- 24 A James, you're not close to retirement yet?
- MR. JAMES FISHER: No, sir. I just turned 56.
- 26 A Hey, well I retired when I was 57, you can go now.

- 1 MR. JAMES FISHER: You're a farmer and a Veterinarian,
- 2 sounds like you still work.
- 3 A Well, I retired from something that I didn't want to do,
- 4 but you apparently like your job.
- 5 MR. JAMES FISHER: I do like my job. I do very much so,
- 6 and I do enjoy talking to folks like you.
- 7 Is there anything else you'd like to say while we're
- 8 still on the record?
- 9 A No. Other than, whether they're real, you guys may not
- 10 consider these concerns of mine real or not, but for me and
- 11 for quite a number of other people, they are real.
- 12 MR. JAMES FISHER: I understand.
- 13 A A lot of people don't, I'm a little bit more vocal, but a
- 14 lot of people that don't say anything. There's a lot of
- 15 people that come to these meetings that are angry about what's
- 16 going on. They don't trust you guys. They actually believe
- 17 this is nothing more than an extension of the Blue Ways
- 18 Program.
- 19 MR. JAMES FISHER: And it is not and this is a total
- 20 separate matter involving the future of Bull Shoals Lake.
- 21 What I encourage you to do, Privacy Act of 1974, 5 U.S.C. § 5522 is walk around the
- 22 room and talk to the folks in uniform, Privacy Act of 1974, 5 U.S.C. § 552a
- ior
- 24 Bull Shoals Lake, and Procest Act of 1974,5050 any questions you have, they
- 25 will be more than happy to talk to you. And I'm happy to

- 1 listen, I'm primarily a listener, because those folks are a
- 2 lot smarter about the lake than I am.
- 3 A One of the questions is, okay, the program is thirty (30)
- 4 years old. Who initiated it, the other question I have is who
- 5 and where within this organization and who initiated this?
- 6 MR. JAMES FISHER: Ask Ms. Dana Coburn that question. She
- 7 should be able to answer that question specifically as to who
- 8 kicked off this process. If it was someone in our
- 9 organization she will know that. And Ms. Coburn is the lady
- 10 in the orange top over there.
- 11 A I'll go talk to her then. I appreciate your time.
- MR. JAMES FISHER: Oh, I appreciate you, sir, very much.
- 13

14

15

16

17

18

19

20

21

22

23

24

25

26

1	
2	REPORTER CERTIFICATE
3	
4	I, Patricia L. Norris, Certified Court Reporter of and
5	for the States of Arkansas and Missouri, do hereby certify
6	that I was present and took down the verbatim statements of
7	Privacy Act of 1974, 5 U.S.C. § 552a then same was transcribed by me into the
8	foregoing transcript, and
9	I FURTHER CERTIFY THAT same is a true and complete
LO	record of what was stated, to the best of my ability.
L1	I am not employee nor relative to any counsel or party
L2	herein named, and I have no interest, personal or financial
L3	in the outcome of these matters.
L4	WITNESS MY HAND AND SEAL THIS $29^{\rm th}$ , DAY OF AUGUST, $2014$
L5	
L6	
L7	Patricia L. Norris, ECR
L8	MO CCR #363
19	AR CCR #243
20	



Please use this form to respond to the following three questions that will be asked in this workshop. You may also use this form to provide additional comments about how you would like to see the Bull Shoals Lake Master Plan revised or on the issues that should be studied before a decision is made on Master Plan revisions.

Addre					
4-10-06					
E-mai					
How would yo	ou like to see Bu	ıll Shoals Lak	ce in 20 vears	? . To	ist as it is
how.	Beaute	ful a	nd Ser	ene.	
-	2000				
-					
What about B	ull Shoals Lake	is most impo	rtant to you?	What is the	least important to you?
Boating	fishin	g, the	beauty	on tou	rs of What is
Dresent	Hed now				
Walle	ye fish	ring ve	ry imp	ortanc	
Leas	t importe	ant! C	hange 7	that is	nt hecessary
that	ruins h	hat 15	originally	ghere,	nt hecessary
What changes	, if any, would	you like to se	ee at the lake	? Clea	in up around
the 1	ake a	nd tr	ash th	rown 1	n lake.
			1		
Additional con	nments on the	Master Plan I	Revision or al	out issues th	at should be studied:
1	much	A CONTRACTOR			at Should be Stadied!
NO				as. Ti	he Campgrounds
	e not b	1 1 1	- A	l. e	
14 5	ple Survive			Importo	int.
Comments	may be submitted	via mail, email, f	fax or the project	t website with at	tention to: Dana Coburn, Chief,
Environmenta			ital, USACE, Little ail: CESWL-BSMa	And the second second second second	O. Box 867, Little Rock, AR 72203.
	Tax. (503		e: http://go.usa.g		a.army,min
Written c	omments must be			T 아름에서 10명의 '10명 시	itted by September 30, 2014.
					AND THE 4 TO SERVICE SECTION OF SECTION SECTIONS.
Age	18 – 29	30 – 40	41 – 50	51 – 64	65 and older
(optional)		$\bigcirc$	$\bigcirc$	$\bigcirc$	



Please use this form to respond to the following three questions that will be asked in this workshop. You may also use this form to provide additional comments about how you would like to see the Bull Shoals Lake Master Plan revised or on the issues that should be studied before a decision is made on Master Plan revisions.

Your Na Address	rivacy	Act of	1974	4, 5 U	.S.C. § 552a
E-mail:					
DEVELOF DO NOT L	You like to see I LEAN, UNC MENT. IT I ET COMMER 10N; DESTI	KOWE (E) STNETE WOOL OEN	LREE OF A WEL OF A VELOPELS	LL THE OF	OR LESS, THE WAY 11 F COMMERCIAL ZARK WHES, PLEASE INTO A CONDO/RESO E WATERFRONT AND
111001 11111	Bull Shoals Lake DRTANT & WI NOS, QUIET	e is most imp TER QUAL	ortant to you	? What is the	least important to you? (ESNO(285, LRCK OF
L&N57 /M	PORTANT: PO	UBLIC AGO	ESS AREK	5	
What change "CAGRR CREATE	C116 /115	you like to s	ee at the lake	NO NEED	PORTHE NOISE THEY
REGULA PLESSE	emments on the CONTROL AS TIONS, BUT ENSURE W PUN IN	NEWTION NEKANS EALL GET	DED NOOVE DE DOES DAMPLE	NOT	TIES TO VIEW REVIEW
Comments Environments	ai bi ancii, Pianning	and Environmer	ital, USACE, Littl	t website with a e Rock District, P asterPlan@usace	ttention to: Dana Coburn, Chief, .O. Box 867, Little Rock, AR 72203.
4.30		Website	e: http://go.usa.	gov/5hGF	
Written o	comments must be	postmarked, e-r	nailed, faxed, or	otherwise subm	itted by September 30, 2014.
Age optional)	18 – 29	30 – 40	41-50	51-64	65 and older



Please use this form to respond to the following three questions that will be asked in this workshop. You may also use this form to provide additional comments about how you would like to see the Bull Shoals Lake Master Plan revised or on the issues that should be studied before a decision is made on Master Plan revisions.

Your Na P	vacy A	ct of	1974,	5 U.S	S.C. § 552a
E-mail:					
How would yo	u like to see Bu	ıll Shoals Lak	e in 20 years	?	
What about B	ull Shoals Lake	is most impo	ortant to you?	What is the I	east important to you?
What changes	i, if any, would	you like to se	ee at the lake	more To THIER	tonside RATION Docks
Additional con	nments on the	Master Plan I	Revision or ab	oout issues th	at should be studied:
	Branch, Planning	and Environmen		Rock District, P.	tention to: Dana Coburn, Chief, O. Box 867, Little Rock, AR 72203. Larmy.mil
Written co	omments must be		e: http://go.usa.p mailed, faxed, or		itted by September 30, 2014.
Age (optional)	18 – 29	30 – 40	41-50	51 - 64	65 and older



Please use this form to respond to the following three questions that will be asked in this workshop. You may also use this form to provide additional comments about how you would like to see the Bull Shoals Lake Master Plan revised or on the issues that should be studied before a decision is made on Master Plan revisions.

Feel free	VACV A	ct of	1071	511	202	5522
Your N	vacy A		19/4	, 5 U.	S.C. §	<b>332a</b>
Addres						
E-mail:						
100						
	u like to see Bu					
	hope +	hat it	retains	its na	tural loo	K. The
quality	of the	water	nceds t	o be r	naintained	
A 30.00	CONTINUE DOUBLE	S. S. Sandara	. Francisco de la	C. COMMINGS	Salar Salar Salar	10000
What about B	ull Shoals Lake	is most impo	rtant to you?	What is the l	east important to	you?
+tim	Valet a	04. 1	1.1.t.	2 0	t0 la	10
#1-110	uintain qu	acing of	water	and na	tural los	
Trastz	Develop	ment of	comme	eigl or	high end	resorts et
		1			1	
What changes	, if any, would	vou like to se	e at the lake	,		
Allo	w dock	owners	to driv	e ATV	vehicles	to dock
if they	stay on	the al	ested +	rail per	mit area	
7	d			1		
Additional cor	nments on the	Master Plan F	Revision or ab	out issues th	at should be stud	ied:
	very this				Support	a fresh
water.	fishery.	1 1 Suc	ch ab	main Yair	~ stable	lake
lovel	during of	fish SI	samen pe	riod		
	3	Tranky	on to	· seek	ing my	ash X
Sto Valle		11	- //		1	angui,
					tention to: Dana Cob O. Box 867, Little Roo	
Environmenta				sterPlan@usace		CK, AN 72203.
	1 400 (0.00		: http://go.usa.	Constitution of the second		
Mritton	omments must be				itted by September 3	0 2014
written	omments must be	postiliai keu, e-i	naneu, raxeu, or	outer wise subili	accord september 5	0, 2017.
Age	18 – 29	30 - 40	41-50	51 - 64	65 and older	
(optional)						



Please use this form to respond to the following three questions that will be asked in this workshop. You may also use this form to provide additional comments about how you would like to see the Bull Shoals Lake Master Plan revised or on the issues that should be studied before a decision is made on Master Plan revisions.

	extru junii una sena ie		_ A A	110	
four Na	zacv Ad	ct of 1	974	5 U S	.C. § 552a
	racy / ii	<b>J. J.</b> .	<b>O</b> , .		101 3 00 <u>1</u> a
Addres					
E-mail:					
				0	
How would you	u like to see Bull	Shoals Lake	in 20 years?		end AS TODAY
M. CLEA	NER. N	OT OVE	The lot me	TED AS	MANY OTHER
ANICANIA	IA Kes		DO NEW	U B16	BOAT DOUGS
& Reso					2
Au	Arens Are	md bm	buc + P	MINATE	FUDATING WAYE FONES
FAC	JUITTES SA	tours Re			
What about Bu	COFFIAN CO	most impor	tant to you? V	What is the le	ast important to you?
Par T	PE WAT	EV. P	POPLATE	Trobe	-1C, MINIMAL
HARGE	6	,			1
In const					
	5.50 - 50 - 57		t the lebes	Decas	EASED WIDE
What changes	, if any, would y	ou like to see	e at the laker	TE CE	ENS THAT WE
DAMARIC	179 OF W	ALEIC C	" ALLA	50 1100	MON LAKE!
END W!	SCING THE	Dunging	CO COVER	UN I EUI	Theth LAKE!
AS THEY 1	MINTAIN	More us	FIL HAEM	DE LEUR	
Additional con	nments on the M	Aaster Plan R	evision or ab	out issues the	cheek Strong
TH	e hiring	LUSE A	nE up	SISTERS	Cheek SHOUD
Be	- ALLELTE	0 10	MARAINA	en mily	SENSITIO
	ere is pr	a way	MR LAK	e ACCES	STOIT.
					a to give
Comments	may be submitted v	ia mail, email, f	ax or the project	website with at	tention to: Dana Coburn, Chief,
Environmenta	I Branch Planning	and Environment	tal, USACE, Little	ROCK DISTRICT, P.	O. BOX 807, LITTLE HOCK, AN 72205.
	Fax: (501		ail: CESWL-BSMa		.army.mii
			: http://go.usa.g		v de la companya de l
Written	comments must be	postmarked, e-n	nailed, faxed, or	otherwise subm	itted by September 30, 2014.
66.777,707.3					
Age	18 - 29	30 - 40	41 - 50	51 - 64	65 and older
(optional)					$\infty$
Val. Savera			$\sim$		1.



Please use this form to respond to the following three questions that will be asked in this workshop. You may also use this form to provide additional comments about how you would like to see the Bull Shoals Lake Master Plan revised or on the issues that should be studied before a decision is made on Master Plan revisions.

Drive ov Act of 1071 ELLC C S EEO

	acy A	Ct OI	19/4	5 U.S	$\mathbf{S}$ . $\mathbf{C}$ . $\mathbf{S}$ $\mathbf{S}$
Addre					
E-mail					
2 /1101					
How would you	like to see Bu	ıll Shoals Lak	e in 20 year	s?	
What about Bull	Shoals Lake	is most impo	rtant to you	? What is the I	east important to you?
-					
What shares i	6 mary	unu liba ka sa	a at the late		
what changes, i	r any, would	you like to se	e at the lak	er	
A distribute a line		Maratan Diam I			un un contra no un carcar
Additional comm	nents on the	master Plan i	Revision or a	Dout Issues tn	at should be studied:
BeTTER	Access	TO BONT	Pocks	FOR DISAL	led of ElderLy
And .					
					tention to: Dana Coburn, Chief, .O. Box 867, Little Rock, AR 72203.
Life in on interital bi				lasterPlan@usace	
			e: http://go.usa		
Written com	ments must be	postmarked, e-r	nailed, faxed, c	r otherwise subm	itted by September 30, 2014.
Age	18 – 29	30 – 40	41-50	51-64	65 and older
(optional)					$\otimes$



Please use this form to respond to the following three questions that will be asked in this workshop. You may also use this form to provide additional comments about how you would like to see the Bull Shoals Lake Master Plan revised or on the issues that should

Your Na Address	vacy i		1017	, 0 0	.S.C. §	<b>002</b> u
Addi CS.						
E-mail:						
				1000	Polluti	1
How would you	like to see Bul	Shoals Lake	in 20 years?	1ES	1 - 011017	014 -
1/0 /	1 N. 0 18	VING	IN Th	· wa	eter-W	hat
do the	y do	vith:	Thise	Source	1 1 1	0
t wh	S PO 11	Ce 1	7 - Ha	TOV WOL	COV W-SMA	H heats
IN MICO	S / / Ku O /	a Huy	tant to you?	What is the l	east important to	/ou?
What about Bu	II Shoals Lake I	s most impor	tant to you?	what is the i	east important to y	
FISHI	vg FOR	Eatio	16/e 0	Takko	Fish	
VISTIA	g WITH	Frie	NOS FO	Modela	TIVES 11	<u> </u>
The p	apres					
Least	) wat	u SKI	Mg ING	- HA	AW, 83	
What changes	if any, would y	ou like to see	e at the lake?	14/07-	+ beller	
Opport	-Ualty	8 600	L 11/1/	17/TYC	do this kind	ra For
Food	nather	THON F	-UNITH	ey ofte	H get Stuci	E 18the A
Additional con	ments on the I	Master Plan R	evision or ab	out issues th	at should be studie	ed:
THI	we last	4 400	ins It	10 00 S	RONTHO POI	1/UT/ON has
Dobek	getal	17 + b	otto,	0312C	sed for	eal
With to	he INVI	ONME	xitai C	OrdiNo	stor thou	/
QNYON	1 2/51			1 1/ 1/ 1/	u - t'- s t- s Dana Cabu	en Chiof
	nay be submitted	via mail, email, fa	ax or the project	Rock District, P	ttention to: Dana Cobu .O. Box 867, Little Rock	AR 72203.
Chmments	Branch Planning	and Environment	Lai, OUNCE, LILLIC			,,,,,,,
Chmments	Branch, Planning	and Environment .) 324-5605, <b>Em</b> a	ail: CESWL-BSMa	sterPlan@usace	e.army.mil	,,,,,,,,,,,,,,,,,,,,,,,,,,,,,,,,,,,,,,,
Comments r Environmental	Branch, Planning a Fax: (501	) 324-5605, Ema Website	ail: <u>CESWL-BSMa</u> e: http://go.usa.g	sterPlan@usace gov/5hGF	e.army.mil	
Comments r Environmental	Branch, Planning a Fax: (501	) 324-5605, Ema Website	ail: <u>CESWL-BSMa</u> e: http://go.usa.g	sterPlan@usace gov/5hGF	e.army.mil nitted by September 30	
Comments r Environmental	Branch, Planning a Fax: (501	) 324-5605, Ema Website	ail: <u>CESWL-BSMa</u> e: http://go.usa.g	sterPlan@usace gov/5hGF	e.army.mil	), 2014.



Please use this form to respond to the following three questions that will be asked in this workshop. You may also use this form to provide additional comments about how you would like to see the Bull Shoals Lake Master Plan revised or on the issues that should be studied before a decision is made on Master Plan revisions.

Your Na	vacv A	ct of	1974.	. 5 U.S	S.C. § 552a
Address	<i>y</i> .				3
E-mail:					
How would yo	u like to see Bu	II Shoals Lak	e in 20 years	?	
The neod	uster (	ver ,	is the	about "	ingortact, we unter gunty"
What about Bu	ıll Shoals Lake	is most impo	rtant to you?	What is the le	east important to you?
I have the first constant of Live Court of Live Court of	ing in the state of the state o	at capi	the on	time we deste of the new of	L Am thinking hear my wife the Lists by persting other
More	ACCess	to +1	he Labe	fon '	Cardonnees
					at should be studied:
15504 Trieo	a graso		its now	, ,	be howested
	Branch, Planning	and Environmen ) 324-5605, <b>Em</b>	tal, USACE, Little ail: <u>CESWL-BSM</u> a	Rock District, P. sterPlan@usace	tention to: Dana Coburn, Chief, O. Box 867, Little Rock, AR 72203.
\A/=i++==	mmante must be		e: http://go.usa.g	Vanish of the second	itted by Santamber 20, 2014
written co	omments must be	postmarked, e-n	nailed, taxed, or	otnerwise submi	itted by September 30, 2014.
Age (optional)	18 - 29	30 – 40	41-50	51-64	65 and older



Please use this form to respond to the following three questions that will be asked in this workshop. You may also use this form to provide additional comments about how you would like to see the Bull Shoals Lake Master Plan revised or on the issues that should be studied before a decision is made on Master Plan revisions.

Ad E-r	acy Ac	l OF 13	374, C	) U.S.	C. 9 552a
	u like to see Bu		E THE	PRISTI	ACT.
SURPRISE DUST	MPORTA	A COL	PARSEL CAKES ON FORE	Y POPUL F Alsolia	east important to you?
	, if any, would			e os t	FLU AS POSSIBLE
Additional con CHANGE MANIAGE RAPID NEVEN	15 14	LEUTINAB LEET	ie, ili	out issues that	
	Branch, Planning	and Environmen	tal, USACE, Little		ention to: Dana Coburn, Chief, D. Box 867, Little Rock, AR 72203. army.mil
111111			e: http://go.usa.g	A STATE OF THE STATE OF	ttad by Santambar 20, 2014
Written co	omments must be	postmarked, e-n	nailed, taxed, or	otnerwise submit	tted by September 30, 2014,
Age (optional)	18-29	30 – 40	41-50	51-64	65 and older



Please use this form to respond to the following three questions that will be asked in this workshop. You may also use this form to provide additional comments about how you would like to see the Bull Shoals Lake Master Plan revised or on the issues that should be studied before a decision is made on Master Plan revisions.

Your N. Dr	vacy A	Act of	1974	, 5 U.	S.C. § 55	2a
7.47						
E-mail:						
	ou like to see Bu		그런 하는데 아이를 꾸어지었다.		Same No	_
	Dealle a			2-7-	while out wh	to
	J ruf. tu			1.1 ct	- al 25-4.	
I gas	so it i	10 to 6100	SeG1.	in do	nat to sha	. 27
What about D	ull Cheele Lake			Mihat ia tha i	and immediate to usu2	_
	atura Doc		Trant to you?	The second secon	east important to you?	rom
P (	0	ille true		-	grace it nee	al
mare	excter	7	nt won	K.PP3	It rease are	
ma fa	+ I Fisov	mingo o	t Predi	e 01 24	e. The Ica	20
Importa	A are to	ather or	T 200	herea	perfect Und o	4.2
lake or	a perfe	et page	lody -	sof a	Yake-	
What changes	s, if any, would	vou like to se	e at the lake	I qui	Fred P. 12	A
	be mad	1			Campacons	20
					DEC WISTERM	DV
The Arts	addo on-			1		81)
1					at should be studied:	
	Keep the				ont let mo	ny
	7 People	-		1.	lake Show	Per
Well-	7,00					
1						
Comments	may be submitted	via mail, email, f	ax or the project	website with at	tention to: Dana Coburn, Chie	ef,
Environmenta					O. Box 867, Little Rock, AR 72	203.
	Fax: (501	l) 324-5605, <b>Em</b> a	ail: CESWL-BSMa	sterPlan@usace	.army.mil	
		Website	: http://go.usa.	gov/5hGF		
Written o	comments must be	postmarked, e-n	nailed, faxed, or	otherwise subm	itted by September 30, 2014.	
Age	18 – 29	30 – 40	41 – 50	51 – 64	65 and older	
(optional)	13-23	30-40	<u> </u>		O and older	



Please use this form to respond to the following three questions that will be asked in this workshop. You may also use this form to provide additional comments about how you would like to see the Bull Shoals Lake Master Plan revised or on the issues that should be studied before a decision is made on Master Plan revisions.

28.7	25,000	a seria it back by	September 30, 201	4, to USACE at th	ne addresses below.
Your Name	Privacy	Act c	f 107	151	J.S.C. § 552a
Addres	iivacy		/ 13 <i>1</i>	+, J C	7.0.0. 3 332a
E-mail:					
Henry					
accovi	d you like to see	Bull Shoals	Lake in 20 ye	ars? J	UST Like it is NOW
	- 1 1- Y 1 () Y 1	1111 100 000	1 - 4 11 4		USI Like IT is NOU
Svom	The publ	ic or i	eple) T	heir ar	e area
			- ausivy	10 14	e area
	v.800a				
What abou	t Bull Shoals La	ke is most im	portant to yo	u? What is t	he least important to you?
WeTh	1 Import	ANT is 7	GAT The	ere is st	he least important to you?
regul	& people	To USE	, 515h, d	hunT 1	without Choking
	Ation SV	om gove	vment		TIOUT CHURING
There	15 110 1				
	is NO Le	east imp	PORTANT	Tome	
What chang	no 16 1	Committee of			
US Arm	es, ii any, would	d you like to	see at the lak	e?#//	Land of the
Should	he less	ENGIN-00	VS ThAT	is CLO	LAND OF THE Used or iNACTIVE MENT OF PrivATE
inTere	ct to	ed 10 M	e LOCA	L govern	nent on Disut
- Tere	21 10 FE	vive i	T for u	le The	nent or Private Deople Activities
Additional co	omments on the	Master Plan	Revision or a	h =	Spic ACTIVITIES
Your 5	Tudys are	Veryo	NE SILO	bout issues	that should be studied:
Sense 7	The white +	Won RI.	37000	( Your wig	-
HUKANSA	95 Gamets	ish want	e take	4/er she	2 miles of our rivers
AND US	Army Carl	is a force	STAREC	ver 193	miles of our rivers
This	should be	1 . 0	- W	17/2/10	Take over our Lakes
Comments	may be submitted	via man'il	COSLAS	10 A11	The people
Environmenta	al Branch, Planning	via mail, email,	fax or the projec	t website with a	The people attention to: Dana Coburn, Chief, P.O. Box 867, Little Rock, AR 72203.
	Fax: (50	1) 324 EGOS F	ntal, USACE, Littl	e Rock District,	P.O. Box 867. Little Rock AR 72202
	- un (50.			and the training my ac	e.army.mil
14/-:++-		Websit	P. http://go.usa	/51	
written	comments must be	postmarked, e-r	nailed, faxed, or	otherwise sub-	nitted by September 30, 2014.
A					of the day september 30, 2014.
Age	18 - 29	30 - 40	41-50	51 54	
optional)			- 30	51 - 64	65 and older



Please use this form to respond to the following three questions that will be asked in this workshop. You may also use this form to provide additional comments about how you would like to see the Bull Shoals Lake Master Plan revised or on the issues that should be studied before a decision is made on Master Plan revisions.

Your I	vacy <i>P</i>	ct of	1974,	, 5 U.S	S.C. § 552a
E-mai					
Inf	ou like to see B cove flo La	unching 1	Romp at H		K
1. Fishing of 2. Water Landing Please	a waterly ! W	out use le are don , Forsith a ssure on t	UNSFREAM 1 NULL 10 M	from Silverillian Toller	least important to you? er bollar city, Branson lets flushed every days rellance the Rules o
What change	s, if any, would	you like to se	ee at the lake	? See #	142.
Additional con	- 1				nat should be studied:
	may be submitted	via mail, email, f	fax or the project	t website with a	ttention to: Dana Coburn, Chief, 2.O. Box 867, Little Rock, AR 72203.
Liiviioiiiileiita		L) 324-5605, <b>Em</b>	ail: CESWL-BSMa e: http://go.usa.g	asterPlan@usace	
Written c	comments must be				nitted by September 30, 2014.
Age (optional)	18 – 29	30 – 40	41 – 50	51-64	65 and older



Please use this form to respond to the following three questions that will be asked in this workshop. You may also use this form to provide additional comments about how you would like to see the Bull Shoals Lake Master Plan revised or on the issues that should be studied before a decision is made on Master Plan revisions.

Peel free to take an	ACV A	ct of	974	5 1 5	S.C. § 552a
	acy / i		,		7.01 3 002a
Addre					
E-ma					
How would yo	u like to see Ru	II Shoals Lake	e in 20 years?	CMALL	L GROWTH -
	HIGH RISI				
What about Bu	ull Shoals Lake	is most impo	rtant to you?	What is the le	east important to you?
MOSIT	MPORTANT			AFFIC	
		-UN	17077 1702		
				N. C. Charles St. 192	
What changes	, if any, would	you like to se	e at the lake?	LESS RI	ESTRICTION ON WATE DOCK OWNERS
		PB	THS, E.IC.	FOR FIC	WHITE DOCK CHOPEN
			4		
Additional con	nments on the I	Master Plan R	evision or ab	out issues th	at should be studied:
		10.00			
					PRIVATE DOCK HAVING TROUBLE
	WIVERSO		THE HIL		PHYTOC TROUBLE
Comments	may be submitted	via mail, email, f	ax or the project	website with at	tention to: Dana Coburn, Chief, O. Box 867, Little Rock, AR 72203.
Environmental				sterPlan@usace	
			: http://go.usa.g		
Written c	omments must be	postmarked, e-n	nailed, faxed, or	otherwise subm	itted by September 30, 2014.
	10 20	20 40	41 – 50	51 – 64	65 and older
Age (optional)	18 - 29	30 – 40	41-50	51-64	os and older
Coptional					



Please use this form to respond to the following three questions that will be asked in this workshop. You may also use this form to provide additional comments about how you would like to see the Bull Shoals Lake Master Plan revised or on the issues that should be studied before a decision is made on Master Plan revisions.

Your 1 Pri	vacy A	ct of '	1974,	5 U.S	S.C. § 552a	a
Addre						
E-mail						
	ou like to see Bu ou put in				mps with broken	U
What about B	ull Shoals Lake e most is least i	is most impo aportary of Ado	rtant to you?	What is the l	east important to you? _ queltness of cf	
	ps				semoned of the	e
Additional cor		Master Plan R		out issues th	at should be studied:	
Environmenta	Branch, Planning a Fax: (501	and Environmen ) 324-5605, Ema Website	tal, USACE, Little ail: <u>CESWL-BSMa</u> :: http://go.usa.g	Rock District, P. sterPlan@usace gov/5hGF	tention to: Dana Coburn, Chief O. Box 867, Little Rock, AR 722 .army.mil itted by September 30, 2014.	
Age (optional)	18 - 29	30-40	41-50	51-64	65 and older	



Please use this form to respond to the following three questions that will be asked in this workshop. You may also use this form to provide additional comments about how you would like to see the Bull Shoals Lake Master Plan revised or on the issues that should be studied before a decision is made on Master Plan revisions.

Priv	vacy A	ct of 1	974	5 U S	.C. § 552a
	racy ru		Ο <i>1</i> ¬,	0.0.0	.o. 3 002a
Addres					
E-mail:					
	1			100	1.31.5
How would yo	u like to see Bu	I Shoals Lake	in 20 years?		
Like	17 15	Now			
	u el - l- I - l- l		tout to you?	What is the le	east important to you?
					east important to you?
BOAT	TRAFT	10			
What changes	, if any, would y	ou like to se	e at the lake?		
San San Fat Vicini	1 100 2 7 7 20	No. 125.4	11.0	·	a abanda ba abadada
Additional con	nments on the M	4aster Plan R	evision or ab	out issues the	at should be studied:
A					
BE AA		RIDE		CART	OR UTV to
BE AA		7			OR UTV to
BE AB	OAT DO	C.K.	OLD AG	E CAN	
BE AA	MAT DO	via mail, email, fa	ax or the project	website with at	tention to: Dana Coburn, Chief,
BE AA	may be submitted of Branch, Planning a	via mail, email, fa	ax or the project	website with at	tention to: Dana Coburn, Chief, O. Box 867, Little Rock, AR 72203.
BE AB OUL B  Comments Environmenta	may be submitted vill Branch, Planning a Fax: (501	via mail, email, fa and Environment ) 324-5605, Ema Website	ax or the project tal, USACE, Little ail: CESWL-BSMa	website with at Rock District, P. ssterPlan@usace	tention to: Dana Coburn, Chief, O. Box 867, Little Rock, AR 72203. .army.mil
Comments Environmenta	may be submitted vill Branch, Planning a Fax: (501	via mail, email, fa and Environment ) 324-5605, Ema Website	ax or the project tal, USACE, Little ail: CESWL-BSMa	website with at Rock District, P. ssterPlan@usace	tention to: Dana Coburn, Chief, O. Box 867, Little Rock, AR 72203.
BE AB OUL B  Comments Environmenta	may be submitted vill Branch, Planning a Fax: (501	via mail, email, fa and Environment ) 324-5605, Ema Website	ax or the project tal, USACE, Little ail: CESWL-BSMa	website with at Rock District, P. ssterPlan@usace	tention to: Dana Coburn, Chief, O. Box 867, Little Rock, AR 72203. .army.mil



Please use this form to respond to the following three questions that will be asked in this workshop. You may also use this form to provide additional comments about how you would like to see the Bull Shoals Lake Master Plan revised or on the issues that should be studied before a decision is made on Master Plan revisions.

Your Na	vacv A	ct of 1	974.	5 U.S.	C. § 552a
Address	racy r	<b>Ot 0</b> 1 .	<b>O</b> ,		0. 3 00 <u>1</u> a
E-mail:					
How would you	like to see Bul	I Shoals Lake	in 20 years?		
	further a		ment		
- No	nore of	ower bo	oats than	are pre	sent now-orles
	wild life		32.118		
			owner all A 4		
What about Bu	Il Shoals Lake i	s most impor	tant to you?	what is the lea	est important to you?
Limited	developm	ents.	, cica	0970	7
	1000				
Quiet					
Quiet					
What changes	if any would y	you like to see	e at the lake?	· boats	
What changes	if any, would y	no mot	e at the lake?	· boats	
What changes	if any, would y	no mot	Drised	o boats	
What changes  Arec  Bett  Hik	if any, would y is with er fishin ing trails	no mot	p prope	out issues that	t should be studied:
What changes  Arec  Bett  Hik	if any, would y is with er fishin ing trails	no mot	p prope	out issues that	t should be studied:
What changes, Area Bett Hik  Additional con	if any, would y is with er fishin ing trails	no mot	p prope	out issues that	t should be studied:
What changes, Area Bett Hik  Additional con	if any, would y  s with  er fishin  ing trails  ments on the l	no mot	p prope	out issues that	t should be studied:
What changes, Area Bett Hik  Additional con	if any, would y  s with  er fishin  ing trails  ments on the l	no mot	p prope	out issues that	t should be studied:
What changes  Area  Bett  Hik  Additional con  How t  kaya	if any, would y  is with  ing trails  ments on the l  o encoura  k trai	no mot	P Prope Revision or ab Motoria	out issues that	ention to: Dana Coburn, Chief,
What changes  Area  Bett  Hik  Additional con  How t  k aya	if any, would y  s with  er fishin  ing trails  ments on the l  o encove  k trai  may be submitted w  Branch, Planning a	no mot	P Prope Revision or ab Motoria	out issues that	ention to: Dana Coburn, Chief, D. Box 867, Little Rock, AR 72203.
What changes  Area  Bett  Hik  Additional con  How t  k aya	if any, would y  s with  er fishin  ing trails  ments on the l  o encove  k trai  may be submitted w  Branch, Planning a	Master Plan R  ge less  via mail, email, fr  and Environment  324-5605, Ema	evision or ab  Motoria  ax or the project tal, USACE, Little	out issues that ed active website with atter Rock District, P.C. esterPlan@usace.a	ention to: Dana Coburn, Chief, D. Box 867, Little Rock, AR 72203.
What changes  Arec  Bett  Hik  Additional con  How t  kaya  Comments r  Environmental	if any, would y  is with  ing trails  ments on the l  o encove  k trai  may be submitted w  Branch, Planning a  Fax: (501	Master Plan R  ge less  via mail, email, fa and Environment 324-5605, Ema	exision or ab  Mo for it  ax or the project tal, USACE, Little ail: CESWL-BSMa	out issues that ed action website with atternation action action website with atternation action act	ention to: Dana Coburn, Chief, D. Box 867, Little Rock, AR 72203.
What changes  Area  Bett  Hik  Additional con  How t  k aya  Comments r  Environmental	if any, would y  is with  ing trails  ments on the l  o encove  k trai  may be submitted w  Branch, Planning a  Fax: (501	Master Plan R  ge less  via mail, email, fa and Environment 324-5605, Ema	exision or ab  Mo for it  ax or the project tal, USACE, Little ail: CESWL-BSMa	out issues that ed action website with atternation action action website with atternation action act	ention to: Dana Coburn, Chief, D. Box 867, Little Rock, AR 72203.
What changes  Area  Bett  Hik  Additional con  How t  k aya  Comments r  Environmental	if any, would y  is with  ing trails  ments on the l  o encove  k trai  may be submitted w  Branch, Planning a  Fax: (501	Master Plan R  ge less  via mail, email, fa and Environment 324-5605, Ema	exision or ab  Mo for it  ax or the project tal, USACE, Little ail: CESWL-BSMa	out issues that ed action website with atternation action action website with atternation action act	ention to: Dana Coburn, Chief, D. Box 867, Little Rock, AR 72203.



Please use this form to respond to the following three questions that will be asked in this workshop. You may also use this form to provide additional comments about how you would like to see the Bull Shoals Lake Master Plan revised or on the issues that should be studied before a decision is made on Master Plan revisions.

and send it back by September 30, 2014, to USACE at the addresses below. vacy Act of 1974, 5 U.S.C. § 552a Your Addr E-ma How would you like to see Bull Shoals Lake in 20 years? CONSCRUTTION MEWT What about Bull Shoals Lake is most important to you? What is the least important to you? _ DEVELOPE MENT What changes, if any, would you like to see at the lake? CONSORVATION ARONS Additional comments on the Master Plan Revision or about issues that should be studied: Comments may be submitted via mail, email, fax or the project website with attention to: Dana Coburn, Chief, Environmental Branch, Planning and Environmental, USACE, Little Rock District, P.O. Box 867, Little Rock, AR 72203. Fax: (501) 324-5605, Email: CESWL-BSMasterPlan@usace.army.mil Website: http://go.usa.gov/5hGF Written comments must be postmarked, e-mailed, faxed, or otherwise submitted by September 30, 2014. 65 and older 30 - 40Age (optional)



Please use this form to respond to the following three questions that will be asked in this workshop. You may also use this form to provide additional comments about how you would like to see the Bull Shoals Lake Master Plan revised or on the issues that should be studied before a decision is made on Master Plan revisions.

Feel free to take an extra form and send it back by September 30, 2014, to USACE at the addresses below vacy Act of 1974, 5 U.S.C. § 552a Addres E-mail: How would you like to see Bull Shoals Lake in 20 years? ttle Planer, Well Stocked What about Bull Shoals Lake is most important to you? What is the least important to you? _____ What changes, if any, would you like to see at the lake? Thece Additional comments on the Master Plan Revision or about issues that should be studied: Comments may be submitted via mail, email, fax or the project website with attention to: Dana Coburn, Chief, Environmental Branch, Planning and Environmental, USACE, Little Rock District, P.O. Box 867, Little Rock, AR 72203. Fax: (501) 324-5605, Email: CESWL-BSMasterPlan@usace.army.mil Website: http://go.usa.gov/5hGF Written comments must be postmarked, e-mailed, faxed, or otherwise submitted by September 30, 2014. Age (optional)



Please use this form to respond to the following three questions that will be asked in this workshop. You may also use this form to provide additional comments about how you would like to see the Bull Shoals Lake Master Plan revised or on the issues that should be studied before a decision is made on Master Plan revisions.

Your Nai	ivacy <i>F</i>	Act of	1974,	5 U.S	S.C. § 552a
E-mail:					
- N -	ou like to see Bu	bA.s.			ans/seminar/.
than en As a Inched & What changes	the world to go the world er to have fisherenses by discipliness, if any, would	hoals for becomes will will be to se	more usl remote yn seld rather Suous oz e at the lake?	benefit is fores	east important to you? my favority places  more important  al places to go.  y has keep shoreline,  t throw a steal dock  backed by condor.  house at hury K  access  at should be studied:
Environmental	Branch, Planning a Fax: (501	and Environmen ) 324-5605, <b>Em</b> a <b>Website</b>	tal, USACE, Little ail: <u>CESWL-BSMa</u> e: http://go.usa.g	Rock District, P. sterPlan@usace gov/5hGF	tention to: Dana Coburn, Chief, O. Box 867, Little Rock, AR 72203army.mil
Age (optional)	18 – 29	30 – 40	41 - 50	51-64	65 and older



Please use this form to respond to the following three questions that will be asked in this workshop. You may also use this form to provide additional comments about how you would like to see the Bull Shoals Lake Master Plan revised or on the issues that should be studied before a decision is made on Master Plan revisions.

Your N D r	vacy A	ct of	1974,	5 U.S	S.C. §	552a
E-mail						
How would yo	ou like to see Bu	Ill Shoals Lak	e in 20 years	Bo 4	TO 16	EON
What about B	Sull Shoals Lake	is most impo	ACCE		east important	
LEST 11 THEY	MPORTA	TRAS	MITIVE	LAND A	C, VISITI	NG PUBL
What changes	s, if any, would	you like to se	e at the lake	PRIM	ITIVE I	BOAT RAI
Additional co	mments on the			out issues th		udied:
BOST	RAMPS	DISAT TR	SLED AUS	PERSO	N/C PF	ARKING,
	may be submitted il Branch, Planning : Fax: (501	and Environmen	tal, USACE, Little		O. Box 867, Little F	
print and			e: http://go.usa.			- 20, 2014
Written	comments must be	postmarked, e-n	nailed, faxed, or	otherwise subm	itted by Septembe	7 30, 2014.
Age (optional)	18-29	30 - 40	41 – 50	51 – 64	65 and older	



Please use this form to respond to the following three questions that will be asked in this workshop. You may also use this form to provide additional comments about how you would like to see the Bull Shoals Lake Master Plan revised or on the issues that should be studied before a decision is made on Master Plan revisions.

Feel free to take an extra form and send it back by September 30, 2014, to USACE at the addresses below. vacy Act of 1974, 5 U.S.C. § 552a Addres E-mail: How would you like to see Bull Shoals Lake in 20 years? What about Bull Shoals Lake is most important to you? What is the least important to you? Electricity is th What changes, if any, would you like to see at the lake? 5 and vary Wildlife Additional comments on the Master Plan Revision or about issues that should be studied: Comments may be submitted via mail, email, fax or the project website with attention to: Dana Coburn, Chief, Environmental Branch, Planning and Environmental, USACE, Little Rock District, P.O. Box 867, Little Rock, AR 72203. Fax: (501) 324-5605, Email: CESWL-BSMasterPlan@usace.army.mil Website: http://go.usa.gov/5hGF Written comments must be postmarked, e-mailed, faxed, or otherwise submitted by September 30, 2014. 30 - 4065 and older Age 18 - 2941 - 5051 - 64(optional)



Please use this form to respond to the following three questions that will be asked in this workshop. You may also use this form to provide additional comments about how you would like to see the Bull Shoals Lake Master Plan revised or on the issues that should be studied before a decision is made on Master Plan revisions.

Your Na Dri	vacy A	ct of 1	974	5 U.S	.C. § 552a
Address	vacy / i		011,	0.0.0	.c. 3 002a
Addi Cs.					
E-mail:		/			
How would vo	u like to see Bu	II Shoals Lake	in 20 years?	ZISAC	E. what we
how would yo	nature	at it's	best 17	wa alea	a blue water
Cates o	and twe			jerse I	can not see,
how bin		-	d UN-		ed development
enula	ever in	arove ,	what N	ature.	has given the
	akes are			201111111	
What about Bu	ull Shoals Lake i	s most impor	tant to you?	What is the le	east important to you?
Norte	ne Q its	best. 1	lenv Ch	ear wi	oter!
Privat	e docks	Mrt jus	1 /PING	14-13	ey are maintained
Hydre	-plane	rades	No pro	6/2m - 1	
	Activity Events				
			-	01	11.
What changes	, if any, would	you like to se	e at the lake?	Terkap.	s more Dublic
Camp	ing to su	ummenla	areas	, L don	Think we weed
18-40/4	toolf e	ourses, o,	44-100	n hotels	to tels etc.
	Tille me		/		1673.
Additional cor	nments on the				at should be studied:
Bevery	1 carefu	1 Vou	use 9	wardla	N.S Of Something
That lis	dissape	ning in	Jun /	count	1. 1. 1. 1. 1.
Kerpa	well or	The Te	LAKEY, P	of PARI	100 STACKEL
down	hilly lak	p a /00	KAT	Privacy Act of 197	4, 5 U.S.C. § 552a
Calmanana	way ha submitted	via mail email f	ay or the project	website with at	ention to: Dana Coburn, Chief,
Environmenta	l Branch, Planning	and Environmen	tal, USACE, Little	Rock District, P.	O. Box 867, Little Rock, AR 72203.
Zilvii Olilli Cilia	Fax: (501	) 324-5605, Ema	ail: CESWL-BSMa	sterPlan@usace	army.mil
		Website	: http://go.usa.g	gov/5hGF	
Written o	comments must be	postmarked, e-n	nailed, faxed, or	otherwise subm	itted by September 30, 2014.
Age	18 - 29	30 - 40	41 – 50	51 – 64	65 and older
(optional)					$\sim$



Please use this form to respond to the following three questions that will be asked in this workshop. You may also use this form to provide additional comments about how you would like to see the Bull Shoals Lake Master Plan revised or on the issues that should be studied before a decision is made on Master Plan revisions.

Privacy Act of 1974, 5 U.S.C. § 552a
Address
E-mail:
How would you like to see Bull Shoals Lake in 20 years? I would like for my grand childen to see the sane lake I seen in 1965. I that's not possiable, Keep all Land to the take line the has always been. Limit Docks that Pevelopment. Let's pave at lease one lake, on the white River chair
What about Bull Shoals Lake is most important to you? What is the least important to you?  The water quality. I have lived hunted and Fished  His Lake 50 xrs, I take nothing
We have been Blessed Help us keep it was Is
What changes, if any, would you like to see at the lake? There are greas Marked high Deusity Recreation, that should be down graded to Low Dens, to Recreation, with out Boat Pocks Mc Vey hollow being one of them.
Additional comments on the Master Plan Revision or about issues that should be studied:  Hause Boats and large Caben Crugers show be look at and not allowed because of there sewage holdeng tonks, I sear for accident our Intimetor dumpting, these type of boats also cause bank erosion by there have wake
Comments may be submitted via mail, email, fax or the project website with attention to: Dana Coburn, Chief, Environmental Branch, Planning and Environmental, USACE, Little Rock District, P.O. Box 867, Little Rock, AR 72203.  Fax: (501) 324-5605, Email: CESWL-BSMasterPlan@usace.army.mil
Website: http://go.usa.gov/5hGF
Written comments must be postmarked, e-mailed, faxed, or otherwise submitted by September 30, 2014.
Age 18 – 29 30 – 40 41 – 50 51 – 64 65 and older (optional)



Please use this form to respond to the following three questions that will be asked in this workshop. You may also use this form to provide additional comments about how you would like to see the Bull Shoals Lake Master Plan revised or on the Issues that should be studied before a decision is made on Master Plan revisions.

rivacy Act of 1974, 5 U.S.C. § 552a

Addres					
10.00					
E-mail					
How would yo	ou like to see Bu	III Shoals Lak	e in 20 years	GOOL	FISHING/SAILING
					mivaTe & demmercial
DOCKS .	*	- 57			
					rp Line.
					MANAGE CARE
				CONTRACTOR OF THE	ACKENT PROPERTIES
					east important to you?
Quie	Tluen	SF	Bhinb	-/swin	nmma
_ BOAT	ina/can	njoenh			<del></del>
					-
ALL D	s, if any, would 10CKS S	shounds	1 have	A "N	DAINTED TREES
Additional cor	mments on the	Master Plan F	Revision or ab	out issues th	at should be studied:
	-				AND MAINTAIN
FROM TI	veir TAK	e Line"	TO WA	Ten. De	velop Gaides
for ch	earing W	uden go	io wthind	epa Ben	ash with Proper
restn.	eTrone o	N SIZY	od Tr	ers Al	loved To remove
					THAN POLICE LANDON
	l Branch, Planning	and Environmen		Rock District, P.	tention to: Dana Coburn, Chief, O. Box 867, Little Rock, AR 72203. .army.mil
		Website	e: http://go.usa.g	ov/5hGF	
Written o	comments must be				itted by September 30, 2014.
Age	18 – 29	30 – 40	41 – 50	51 – 64	65 and older
(optional)					$\infty$



Please use this form to respond to the following three questions that will be asked in this workshop. You may also use this form to provide additional comments about how you would like to see the Bull Shoals Lake Master Plan revised or on the issues that should be studied before a decision is made on Master Plan revisions.

	an extra form and sen				
Your N D	ivacy A	ct of	1974	5 U S	S.C. § 552a
Addres	rvacy r		,		10. 3 00Za
Addres					
E-mail:					
		10-222			
How would y	ou like to see B	ull Shoals Lal	ke in 20 years	? Iwou	ILD LIKE BULL SHOPLS
LAKE TO	STRY IN 7	HA PRASA	NT CLRAN	CONDITION	ALSO DONOT
	TTHE LAKE			CKS.	
MORK	FISH COURT	HERAS-			
	Maria de la compansión de				
What about I	Bull Shoals Lake	is most impo	ortant to you?	What is the I	east important to you?
KERDIN	& THE MAK	RIN TITA	PRKSTI	VI CONDI	TION. DO NOTLAT
SEWER.	SYTEM PUL	ITIND U	UATERIN	THE LAK	7-
MAINTA	INING TH	1 LAKEN &	AT THE	MRAN LIEU	IEL DF \$59'
Total Control	727 5				
What change	s, if any, would	you like to se	ee at the lake	? Accas	S TO THE DIKE
13000 W	OCKS 124	MATHS 1	Lhowen i	FOR GOLF	CART RTA. THIS
work.	BR VRKY	17.1 La L	U FOR	SENIEL SJ	ſ
-					
					at should be studied:
DO NOT	Tollow 1	MAJUK 1	HOTALS, 1	noTRES TO	CONSTRUCT
AREAS 6	ON THE HI	a WIE	DONOTU	ANT BULL	LSHOKS TO BR
A MAKR	OF THE O	ZAUCICS &	OR CONV	RETRO L	IKA TABLA ROCK
NAKIZ					11 -11 -11 -11 -11 -11
					tention to: Dana Coburn, Chief,
Environmenta					O. Box 867, Little Rock, AR 72203.
	Fax: (50)			asterPlan@usace	.army.mii
10000			e: http://go.usa.		
Written	comments must be	postmarked, e-r	mailed, faxed, or	otherwise subm	itted by September 30, 2014.
	40.00	20. 12	14.00	44 44	
Age (optional)	18 – 29	30 – 40	41 – 50	51 – 64	65 and older
(optional)	( )	( )	( )	( )	



Please use this form to respond to the following three questions that will be asked in this workshop. You may also use this form to provide additional comments about how you would like to see the Bull Shoals Lake Master Plan revised or on the issues that should be studied before a decision is made on Master Plan revisions.

Your N Addres	vacy A	ct of '	19/4,	5 U.S	.C. § 55	2a
E-mail:						В.
DU HIVI	u like to see Bu THING TO WHAT EV	11111111	- AM	NY INTI	WON'T HA	S, DON'T PRY, YOU
SEEING -	MO IS TH	5 mowe	D AND	MAINTAI	east important to	ARK AT
SNAKES .	AWAY . DON	T FINE T	THOSE THA	T DO THA	COPLE THAT O THEIR DOC TITE YOU F	ive some
Additional con	nments on the	Master Plan F	Revision or ab	out issues th	at should be studi しんみんと。THE	ed: We
	Branch, Planning a	and Environmen ) 324-5605, <b>Em</b>	tal, USACE, Little	Rock District, P. sterPlan@usace	tention to: Dana Cobu O. Box 867, Little Rock .army.mil	
Written co	omments must be	postmarked, e-r	mailed, faxed, or	otherwise subm	itted by September 30	, 2014.
Age (optional)	18-29	30 – 40	41 – 50	51-64	65 and older	



Please use this form to respond to the following three questions that will be asked in this workshop. You may also use this form to provide additional comments about how you would like to see the Bull Shoals Lake Master Plan revised or on the issues that should be studied before a decision is made on Master Plan revisions.

Feel free to take an	extra form and send	of of	O 7	SACE at the addr	.C. § 552a
Your N	vacy A		314,	J U.S	.c. 8 332a
Addres					
E-mail					
Roads	ANK, We	Ltor Pu	Blic 4	se / 71	ee hate Maintailed ox provision to losed to be
What about B	ull Shoals Lake		rtant to you?		east important to you?  Electricity general
ARA	In port	could	Ber M	end Te Bh	is etc from
What changes RARKS R W AIKIN	i, if any, would	you like to se RAd, T	e at the lake	OK BOT	5- Vehileles +
	A SECTION OF THE RESIDENCE OF THE PARTY OF T	v Range	ato of	elly une	at should be studied: lustana conditions be antique area,
	Branch, Planning	and Environmen 1) 324-5605, <b>Em</b>	tal, USACE, Little ail: CESWL-BSM	Rock District, P. sterPlan@usace	tention to: Dana Coburn, Chief, O. Box 867, Little Rock, AR 72203.
Written co	omments must be		e: http://go.usa. nailed, faxed, or		itted by September 30, 2014.
Age	18 – 29	30 – 40	41 – 50	51 – 64	65 and older
(optional)					



Please use this form to respond to the following three questions that will be asked in this workshop. You may also use this form to provide additional comments about how you would like to see the Bull Shoals Lake Master Plan revised or on the issues that should be studied before a decision is made on Master Plan revisions.

Your Na Pri	vacy A	ct of	1974,	5 U.S	.C. § 552a	
E-mail:						
How would you	ou like to see Bu	ill Shoals Lak	e in 20 years Well M	euntaines		
Reopen	Flood C Closed	PARK	Needs Weeds	RATION	east important to you?	
What changes	if any, would Reoperated	you like to se - لىعد	e at the lake	ed ARE	As-Readsop	- e w
	RANGER		Ne The	To 3	at should be studied:  KNOWAABK  ALL OWN The	
	Branch, Planning	and Environmen ) 324-5605, <b>Em</b>	tal, USACE, Little ail: CESWL-BSMa	Rock District, PasterPlan@usace	tention to: Dana Coburn, Chief, O. Box 867, Little Rock, AR 72203. .army.mil	
Written c	omments must be		e: http://go.usa.g nailed, faxed, or	A CONTRACTOR OF THE PROPERTY O	itted by September 30, 2014.	
Age (optional)	18 - 29	30 - 40	41-50	51 - 64	65 and older	



Please use this form to respond to the following three questions that will be asked in this workshop. You may also use this form to provide additional comments about how you would like to see the Bull Shoals Lake Master Plan revised or on the issues that should be studied before a decision is made on Master Plan revisions.

Your Na Address	ivacy A	ct of	1974,	5 U.S	S.C. § 552a
E-mail:					
How would you force of the collection	e. Ope	-	S Y(Grou	1 0 1	an banks red where r Water sport atrolled at the
What about B			control	0 - 1	east important to you? at the, Wishes
That ( 15 don What changes that	e from b, if any, would have be	A /	ds of Mi e at the lake Sed	Reope	,
100	7.5.5	Master Plan F			at should be studied:
Environmenta	Branch, Planning a Fax: (501	and Environmen ) 324-5605, <b>Em</b> a Website	tal, USACE, Little ail: <u>CESWL-BSMa</u> e: http://go.usa.g	Rock District, P. sterPlan@usace gov/5hGF	
Age	18 – 29	30 – 40	41 – 50	51 – 64	itted by September 30, 2014. 65 and older
(optional)					



Please use this form to respond to the following three questions that will be asked in this workshop. You may also use this form to provide additional comments about how you would like to see the Bull Shoals Lake Master Plan revised or on the issues that should be studied before a decision is made on Master Plan revisions.

Address	vacy / t		1011,	0.0.0	. o. 3 002a	
E-mail:						
				0	1 10 00 10	The
4 11	-		to 1		rved, So our Chi	
					un we have ha	
he'ma you	SPONSI	dain a	1/2000	SI Reno	n the Closed	Darke
Keep a					e bank for ou	
Children	Programme and the second secon		each all			Th
Trash He					east important to you?	ers.
					sintended.	
	he tist					u/
	learly Spri				Then the Crou	1
have ret			ties and		Lakes and fish	can
restfre	M the Ple	asure lo	pats, SK	ers ye	tc., Keeping	acces
/	ish from b			1-11-11-11-11-11-11-11-11-11-11-11-11-1	ors to the Lake	1.0
What changes,	, if any, would	you like to se	e at the lake?	Totry	to keep the F	146E
1 1	boats de		/ L	^ ^	r Water. We	are
	ting the o				that used to s	oto
the Brans	ion area. '	The boot	s go into	Shallou	Water, not To	121
Additional com	ments on the I	Master Plan F	Revision or ab	out issues th	nge7:/ at should be studied:	
					can be done u	ithout
distur	bing oth			ake use		
We are					responsible f	or
the way	They do	The US	10.	7-1-11-1	mal aress.	
Comments	nay be submitted a	ia mail amail f	o sed	website with at	tention to: Dana Coburn, Chief	
					O. Box 867, Little Rock, AR 722	
			il: CESWL-BSMa			
		Website	: http://go.usa.g	ov/5hGF		
Written co	omments must be p	postmarked, e-n	nailed, faxed, or	otherwise subm	itted by September 30, 2014.	
Age	18 - 29	30 - 40	41 - 50	51 – 64	65 and older	
(optional)						
				_		



Please use this form to respond to the following three questions that will be asked in this workshop. You may also use this form to provide additional comments about how you would like to see the Bull Shoals Lake Master Plan revised or on the issues that should be studied before a decision is made on Master Plan revisions.

Drivoov Act of 1071 5119 C 8 5520

Your N	acy Ac	COLI	314,	<i>)</i> U.S.	C. 8 332a
Addre					
F 11					
E-mail					
How would you	like to see Rul	I Shoals Lake	in 20 years?	MUCH L	IKE IT IS TODAY.
OF THE L	-AKES IN	THIS R	EGION, C	ONE SHOU	LD BE KEPT AS
PRISTIN	E AS Pos	SIBLE.	FUTURE	SENERATIO	ONS SHOULD BE ABLE TO
FUJOY THE	QUIET BE	AUTY OF	A CLEA	N BODY	OF WATER SURROUNDED
BY A SHOP	RELINE OF	TOREST	SA BLO	FFS. TA	ELESS CLEARING, THE
LESS COM	MERCIALI	ZATTON,	THE BE	TTER. N	NOT LIKE TABLE ROCK.
What about Bu	II Shoals Lake i	s most impor	rtant to you?	What is the le	east important to you?
THE NATUR	LAL BEAUT	Y AND T	RANGUILI	THAT !	currenty offers
A REFUGI	E FROM T	HE OUTS!	DE WORL	Ď,	
FISHING.	TOURNAM	IRNTS.			
					The state of the s
What changes,	if any, would y	ou like to se	e at the lake?	AFEDE	RAL OR STATE
	TON TO C				
	ATS HAVE				TO BY PASS THE
MUFFLER	SYSTEM	AND CAU	SE EXCE	SSIVE NO	ISE, BOAT NOISE SHOOLD
Additional com	ments on the	Master Plan R	Revision or ab	out issues the	at should be studied:
EVERYONE	WITH WHO	n I HAV	E SPOKEN	15 DEEL	PLY SUSPICIOUS THAT
THE REVISI	A CONTRACTOR OF THE PARTY OF TH	MASTER P	LAN IS D	RIVEN BY	CLANDESTINE FORCES,
	REVISED PL				
	15 AME				BLIC. FOR THE MOST
PART, IS	SHARE THY	HT VIEW.	WE W.	LL BE W	
Comments r Environmental	Branch, Planning a	nd Environmen	ax or the project tal, USACE, Little ail: CESWL-BSMa	Rock District, P.	tention to: Dana Coburn, Chief, O. Box 867, Little Rock, AR 72203army.mil
	i uni (501		: http://go.usa.g		
Written co	omments must be p				itted by September 30, 2014.
Ago	10 20	30 – 40	41 – 50	51 – 64	65 and older
Age (optional)	18 – 29	30-40	71 30		(\$)
(optional)					<b>XX</b>



Please use this form to respond to the following three questions that will be asked in this workshop. You may also use this form to provide additional comments about how you would like to see the Bull Shoals Lake Master Plan revised or on the issues that should be studied before a decision is made on Master Plan revisions.

Your Nat P	ivacy <i>F</i>	ct of	1974,	5 U.S	S.C. § 552a
E-mail:					
How would you	ou like to see Bu 2014 C Lt st my gra		e in 20 years:		stal years. Hope so njoy "
	sull Shoals Lake as wate mmal, its lac		etty,	siter	east important to you? ine with center to the lake!
	s, if any, would bleng aroun	The state of the s		more of the	ferry boats
Additional co	mments on the	Master Plan F	Revision or ab	out issues th	at should be studied:
Environmenta	Branch, Planning Fax: (50)	and Environmen 1) 324-5605, <b>Em</b> Website	tal, USACE, Little ail: <u>CESWL-BSMa</u> e: http://go.usa.g	Rock District, P. esterPlan@usace gov/5hGF	
					itted by September 30, 2014.  65 and older
Age (optional)	18 - 29	30 – 40	41-50	51-64	os and older



Please use this form to respond to the following three questions that will be asked in this workshop. You may also use this form to provide additional comments about how you would like to see the Bull Shoals Lake Master Plan revised or on the issues that should be studied before a decision is made on Master Plan revisions.

Feel free to take a	vacy A	ct of	1974	5115	.C. § 552a	
Your N	vacy /		1017,	J U.U	.o. 3 002a	
Addres						
E-mail:						
			VII. 3.5E3 /1. V.	00		
How would yo	ou like to see B	ıll Shoalş Lak	e in 20 years	?	Lamber	_
	CXII	nju	U TM	WAIT	13.	_
	S. S. W. V.		Salvara anti-A	Z. Aug. to positive		_
What about B	Bull Shoals Lake		rtant to you?	0 1-	east important to you?	2.00
DENOV	TIDIA GLA	DISPER	) Can	- Paroun	na supre a	e)WI
	1001	CHIOI	7 (1.1)	1		
- lea	For tan	hing-				
		-				
WELL STATE OF		and the same	WS7. 275 U. D. S	0	50.00.00	20.00
What change	s, if any, would	you like to se	e at the lake	( Am	paybuna ope	2000
Dit.	Las a	wh c	1	1 4 14	3119 712 2914	0
	Vati	Buck C	real.			
Additional co	mments on the	Master Plan I	Revision or at	out issues th	at should be studied:	
	11 112 12 12 11 11		The sales			
						_
			the second second second second second second		tention to: Dana Coburn, Chief	
Environmenta			The second secon	Rock District, P. asterPlan@usace	O. Box 867, Little Rock, AR 722	.03.
	Pax. (50.		e: http://go.usa.		iotniyami.	
Written	comments must be				itted by September 30, 2014.	
	40 00	20. 40	44 50	F4 F4	CF 4 -1 de	
Age (optional)	18 - 29	30 – 40	41-50	51-64	65 and older	
and the following the second of the second		1	\	1		



Please use this form to respond to the following three questions that will be asked in this workshop. You may also use this form to provide additional comments about how you would like to see the Bull Shoals Lake Master Plan revised or on the issues that should be studied before a decision is made on Master Plan revisions.

Your Na O	ivacy A	ct of 1	1974,	5 U.S	.C. § 552a	
E-mail:						
the wo	you like to see Bu ould love. I as possik as possible	de, few	the lake		as close to the	
What about I Most 1 There . U Minimu	niportant	15-the		quiet w	east important to you?_ e_enjoy_while there_is	
	es, if any, would d Boat Ra				a dock to the	200
Additional co	omments on the	Master Plan R	Revision or at	oout issues th	at should be studied:	
	al Branch, Planning	and Environmen ) 324-5605, <b>Em</b> a	tal, USACE, Little ail: CESWL-BSMa	Rock District, P. asterPlan@usace	tention to: Dana Coburn, Chie O. Box 867, Little Rock, AR 722 army.mil	
Written	comments must be		e: http://go.usa.g nailed, faxed, or		itted by September 30, 2014.	
Age (optional)	18-29	30 – 40	41 – 50	51-64	65 and older	



Please use this form to respond to the following three questions that will be asked in this workshop. You may also use this form to provide additional comments about how you would like to see the Bull Shoals Lake Master Plan revised or on the issues that should be studied before a decision is made on Master Plan revisions.

Your Na Address	ivacy <i>P</i>	ct of	1974,	5 U.S	S.C. § 552a
E-mail:					
	ou like to see Bu		e in 20 years		Hhound
	ull Shoals Lake	4 - D. C. A. C.			least important to you?
maint	aining L	ate le	uzt et	659.1	NSTRUM OF 654
What changes	s, if any, would	you like to se	e at the lake	BET Rid	OF ZeBra Mussle
Additional cor	mments on the	Master Plan F	Revision or ab	out issues th	at should be studied:
	l Branch, Planning	and Environmen		Rock District, P	ttention to: Dana Coburn, Chief, O. Box 867, Little Rock, AR 72203.
		Website	: http://go.usa.g	gov/5hGF	
Written o	comments must be	postmarked, e-r	nailed, faxed, or	otherwise subm	itted by September 30, 2014.
Age	18 – 29	30 – 40	41 – 50	51 – 64	65 and older
(optional)					



Please use this form to respond to the following three questions that will be asked in this workshop. You may also use this form to provide additional comments about how you would like to see the Bull Shoals Lake Master Plan revised or on the issues that should be studied before a decision is made on Master Plan revisions.

Pn	vacy <i>F</i>	ACT Of	1974	, 5 U.	S.C. § 552a
Your N				,	9 1 1
Addres					
E-mail:					
			- 77-77		
How would yo	u like to see Bu	1 11	e in 20 years	? Ju	it the it is
no more	legat	docks		· · ·	
1					
What about Bu	III Shoals Lake	is most impo	rtant to you?	What is the	least important to you?
popula			y roon		
1/	11 1	7	<i>y</i>		
a good	labe to re	elax on			
210 7110	ne Centry	ential	bui nes	ie oto	a exerciste douber
	re Johe				
		,			on crote lanching Ray
	nolands		me at y		
-	7		. 0		
Memora	of Gras	sel at he	wan cree	1 - Cour	test dock at Rivar Rus
Additional com	ments on the		- //		at should be studied:
leape	il at	u	please	2/.	/
000000	leave The	Yaho	06/ 11	654	The people in The
terrette	area enso	or lishes	no Brown	The bank	on the sealth
sill of	the lok	to below	Pauler	te dans	for walleyle
					ttention to: Dana Coburn, Chief,
Environmental	A		tal, USACE, Little ail: CESWL-BSMa		O. Box 867, Little Rock, AR 72203.
			: http://go.usa.j		
Written co	omments must be				nitted by September 30, 2014.
		A-41 0.00000 CO			The same of the sa
Age	18-29	30 – 40	41-50	51-64	65 and older
(optional)	$\bigcirc$	$\bigcirc$	$\bigcirc$	$\bigcirc$	80 years floods

US Army Corps of Engineers

Please use this form to respond to the following three questions that will be asked in this workshop. You may also use this form to provide additional comments about how you would like to see the Bull Shoals Lake Master Plan revised or on the issues that should be studied before a decision is made on Master Plan revisions.

rivacy Act of 1974, 5 U.S.C. § 552a

Feel free to take an extra form and send it back by September 30, 2014, to USACE at the addresses below.

Address

How would y	ou like to see B	ull Shoals Lak	e in 20 years	In	20 years from
1					of the Long Cre
e) area co	//				become Unappeal
However	by working	in with T	aney Cou	nty, a ro	adsystem from 1
65 to av	d'accross				Lantern) war Ce
Creek W	ould ease	use on	Table Rock	tintha	tarea and cre
What about	tunities a	along the	MO-ARK	What is the	east important to you?
A ~ 1.	resposho		to never		WY (To the ENE) W
- 11	emendous		11 /1 /	to the	Hizens of Tan
Count	0	pliment	1	ady or	plazino Holliste
Didacdo	Le acea.	1 01	take	7	to Consider th
idea T	nank 400		11		lic Waters and
1 1 1	the time	to prov	11111	Corun	
				-	
What change	s, if any, would	you like to se	e at the lake	?	
Additional co	mments on the	Master Plan F	Revision or ab	out issues th	at should be studied:
Additional co	mments on the	Master Plan F	Revision or ab	out issues th	at should be studied:
Additional co	mments on the	Master Plan F	Revision or ab	out issues th	at should be studied:
Additional co	mments on the	Master Plan F	Revision or ab	out issues th	at should be studied:
Additional co	mments on the	Master Plan F	Revision or ab	out issues th	at should be studied:
Additional co	mments on the	Master Plan F	Revision or ab	out issues th	at should be studied:
Comments	may be submitted	via mail, email, f	ax or the project	website with at	tention to: Dana Coburn, Chief,
Comments	may be submitted al Branch, Planning	via mail, email, f	ax or the project	website with at	tention to: Dana Coburn, Chief,
Comments	may be submitted al Branch, Planning	via mail, email, f and Environmen 1) 324-5605, Ema	ax or the project	website with at Rock District, P	



Please use this form to respond to the following three questions that will be asked in this workshop. You may also use this form to provide additional comments about how you would like to see the Bull Shoals Lake Master Plan revised or on the issues that should be studied before a decision is made on Master Plan revisions.

Your Na Dr	vacy A	ct of	1974,	5 U.S	.C. § 552a
E-mail:					
BOAT		CREA	TE 510	2/MM/	E PRIVATE NG BEACHES,
	ull Shoals Lake レルAT』			What is the I	east important to you?
LET :	THE DEA	DIRFS	ALON	G ACC	TE BOAT DOCK ESS AREAS ATE FRE LOCODA
	nments on the	Master Plan F	Revision or all	oout issues th	at should be studied:
	Branch, Planning	and Environmen ) 324-5605, <b>Em</b> a	tal, USACE, Little ail: CESWL-BSMa	Rock District, P. esterPlan@usace	tention to: Dana Coburn, Chief, O. Box 867, Little Rock, AR 72203.
Written co	omments must be		e: http://go.usa.g nailed, faxed, or		itted by September 30, 2014.
Age (optional)	18-29	30 – 40	41-50	51-64	65 and older



Please use this form to respond to the following three questions that will be asked in this workshop. You may also use this form to provide additional comments about how you would like to see the Bull Shoals Lake Master Plan revised or on the issues that should be studied before a decision is made on Master Plan revisions.

Feel free to take an extra	a form and send it	back by Septemb	ber 30, 2014, to U.	SACE at the addres	ses below.	
Priva	acv Ad	ct of 1	974	5 U S	C. § 552a	
Your Na	acy / it			<i>.</i>	0.30020	
Addres						6
E-mail:						9 J
How would you li	ke to see Bul	Shoals Lake	in 20 years?	AS	NICE, C'LE	MN
B EN	JOYABL	E AS	NOW.			
				ALC: VICA.	- In coll in Company of the 2014	
What about Bull 9	Shoals Lake is	s most impor	tant to you?	What is the le	ast important to you?	
			= 300	ACACI	TYICK SO	THE
T LIVE	E ON B	S CAK	VERY	1 M A O A	1	JISH
DOE OF	AF TH	476 13	45451	1111		
THE	BAST	MOULD	BE	FISHIA	JG, AS I	
TONT	FISH	THE	LAKE			
	and the second second	eu like te se	a at the lake?	T ()	JISH SOME	OF
What changes, it	any, would y	UT FAT	PRED	DOCKS	WOULD BE	=
CLEANE	DIE		OR TO	SUOMS	D.	
CCCARCO	15 0.	1 41 0 4				
The man of the last		Anaton Dian D	lovision or ah	out issues th	at should be studied:_	
Additional comm	ents on the r	daster Plati N	CEVISION OF BE	out issues the		
Comments may	y be submitted v	ria mail, email, f	ax or the project	website with at	tention to: Dana Coburn, Ch	niet,
Environmental Bra	anch, Planning a	nd Environmen	tal, USACE, Little	Rock District, P. asterPlan@usace	O. Box 867, Little Rock, AR	12203
	Fax: (501				.at my.mm	
			: http://go.usa.		the descent to the contempor 20, 201	1
Written com	ments must be	oostmarked, e-r	nailed, faxed, or	otherwise subm	itted by September 30, 201	4.
.V.s	24 44	20 40	41 50	51 – 64	65 and older	
Age (ontional)	18-29	30 – 40	41 - 50	31-04		



Please use this form to respond to the following three questions that will be asked in this workshop. You may also use this form to provide additional comments about how you would like to see the Bull Shoals Lake Master Plan revised or on the issues that should be studied before a decision is made on Master Plan revisions.

Your Na	vacy A	ct of	1974,	5 U.S	S.C. § 552a
Address					
E-mail:					
How would yo	u like to see Bu	II Shoals Lak	e in 20 years	?	
	more	, ni	ce sur	immin	g areas
ina	nel aros	end th	e Jem	my creek	area
011-	n	Maria A	- day	1 7.	and Ht det
ano				THE WORLD'S	areas that don't
What about B	ull Shoals Lake	is most impo	ortant to you?	What is the	least important to you?
	100	n it	Means	- da	t allow
nean	le to	build	to Ci	lose 7	to the water
Kely	Bull	Thoals	con	tamin	art free
- 1					0
	V 1 1 1 1 1 1 1 1 1 1 1 1 1 1 1 1 1 1 1				
What changes	, if any, would	you like to se	ee at the lake	?	
	more	bast	Dansch	area	. 2
	more	N- Wal	fanger !	una	
Additional con	nments on the I	Master Plan I	Revision or at	oout issues th	at should be studied:
	Branch, Planning a	and Environmen		Rock District, P	tention to: Dana Coburn, Chief, O. Box 867, Little Rock, AR 72203.
	1411 (301		e: http://go.usa.		
Written co	omments must be				itted by September 30, 2014.
Age	18 – 29	30 – 40	41 – 50	51 - 64	65 and older
(optional)					0



Please use this form to respond to the following three questions that will be asked in this workshop. You may also use this form to provide additional comments about how you would like to see the Bull Shoals Lake Master Plan revised or on the issues that should be studied before a decision is made on Master Plan revisions.

Feel free to take an extra form and send it back by September 30, 2014, to USACE at the addresses below. vacy Act of 1974, 5 U.S.C. § 552a Address E-mail: How would you like to see Bull Shoals Lake in 20 years? What about Bull Shoals Lake is most important to you? What is the least important to you? ____ ake aesthetics - most What changes, if any, would you like to see at the lake? Additional comments on the Master Plan Revision or about issues that should be studied: develop a realistic sustains ble and fair Donde or Comments may be submitted via mail, email, fax or the project website with attention to: Dana Coburn, Chief, Environmental Branch, Planning and Environmental, USACE, Little Rock District, P.O. Box 867, Little Rock, AR 72203. Fax: (501) 324-5605, Email: CESWL-BSMasterPlan@usace.army.mil Website: http://go.usa.gov/5hGF Written comments must be postmarked, e-mailed, faxed, or otherwise submitted by September 30, 2014. 65 and older 41 - 5051 - 6418 - 29Age (ontional)



Please use this form to respond to the following three questions that will be asked in this workshop. You may also use this form to provide additional comments about how you would like to see the Bull Shoals Lake Master Plan revised or on the issues that should be studied before a decision is made on Master Plan revisions.

Your Nar	ivacy A	Act of	1974,	5 U.S	.C. § 552a
E-mail:					
	ou like to see B offuted as				lear and galong its shores.
mustbe	ull Shoals Lake  Left M  noting =	npolluted			least important to you?
	s, if any, would			? None of	thistime
		0		oout issues th	nat should be studied:
	Branch, Planning	and Environmen 1) 324-5605, <b>Em</b>	ital, USACE, Little ail: <u>CESWL-BSM</u>	Rock District, PasterPlan@usace	ttention to: Dana Coburn, Chief, C.O. Box 867, Little Rock, AR 72203. e.army.mil
Written	omments must be		e: http://go.usa.p		nitted by September 30, 2014.
witten	omments must be	postmarked, e-r	naneu, raxeu, or	otherwise subm	nitied by September 30, 2014.
Age (optional)	18 – 29	30 – 40	41 – 50	51-64	65 and older



Please use this form to respond to the following three questions that will be asked in this workshop. You may also use this form to provide additional comments about how you would like to see the Bull Shoals Lake Master Plan revised or on the issues that should be studied before a decision is made on Master Plan revisions.

Your Na Address	Ivacy A	CT OF	19/4,	5 U.S	.C. § 552a
Address					
E-mail:					
How would yo	ou like to see Bu	ill Shoals Lak	e in 20 years	?	
hope Fully	it remain	es clean s	t natural		
What about B	ull Shoals Lake	is most impo	rtant to you?	What is the le	east important to you?
That per	ople stop po	olluting the	waters		
of shore	s, if any, would line be revi their boats	ised so tha	- private	? We wou property or	ld like the use uners that border it
We have	lived here in	Privacy Act	of 1974, 5 U.S	s.C. § 552a 24	at should be studied:
anker a b	you but no a	red. When	we wante	dragged by a	some one out indu the where
Comments	may be submitted I Branch, Planning	o <i>90 yrs Olo</i> via mail, email, i and Environmen	fax or the projectal, USACE, Little	t website with at Rock District, P.	tention to: Dana Coburn, Chief, O. Box 867, Little Rock, AR 72203.
	Fax: (50)		ail: CESWL-BSM e: http://go.usa.	asterPlan@usace	ne area would be great
Written c	comments must be				itted by September 30, 2014.
Age	18 – 29	30 – 40	41 – 50	51 – 64	65 and older
(optional)		0	0		$\bowtie$

Please use this form to respond to the following three questions that will be asked in this workshop. You may provide additional comments about how you would like to see the Bull Shoals Lake Master Plan revised or on the be studied before a decision is made on Master Plan revisions.

Feel free to take an extra form and send it back by September 30, 2014, to USACE at the addresses below.

rivacy Act of 1974, 5 U.S.C. § 552a Address E-mail: How would you like to see Bull Shoals Lake in 20 years? What about Bull Shoals Lake is most important to you? What is the least important to you? What changes, if any, would you like to see at the lake? Additional comments on the Master Plan Revision or about issues that should be studied:



Please use this form to respond to the following three questions that will be asked in this workshop. You may also use this form to provide additional comments about how you would like to see the Bull Shoals Lake Master Plan revised or on the issues that should be studied before a decision is made on Master Plan revisions.

Your Na Driv	vacy A	ct of 1	974,	5 U.S.	.C. § 552a
E-mail:					
					turned by people.
THE most		or aspect	of the	lake 15 it	east important to you?
What changes	, if any, would	you like to se	e at the lake	None	
The sho	re Line a	cround Li	ch Creek	as wild	at should be studied:  EX and the RED WOLF  INCE management  Cot the Environment
	Branch, Planning	and Environmen 1) 324-5605, <b>Em</b> a	tal, USACE, Little	Rock District, P. esterPlan@usace	tention to: Dana Coburn, Chief, O. Box 867, Little Rock, AR 72203 army.mil
Written co	omments must be	postmarked, e-n	nailed, faxed, or	otherwise subm	itted by September 30, 2014.
Age (optional)	18 – 29	30 – 40	41-50	51-64	65 and older



Please use this form to respond to the following three questions that will be asked in this workshop. You may also use this form to provide additional comments about how you would like to see the Bull Shoals Lake Master Plan revised or on the issues that should be studied before a decision is made on Master Plan revisions.

The second second	ivacy A	ct of	1974,	5 U.S	.C. § 552a
Address					
E-mail:				4	
How would yo	ou like to see Bi	ıll Shoals Lak	e in 20 years	? Lep	le if like
tin	Vin Pin	land the		55 M	
-13 20	Serie Just	we suc	- ASSE	J. J. Ja	<i>t</i>
What about B	ull Shoals Lake	is most impo	ortant to you?	What is the	east important to you?
-h1			, ,	1 1	A
- Not s	a mary	people	e or by	oat do	bs. you con
Rish 1	without	being	bothere	1 ly à	the boots.
-					
- //	s, if any, would	no hong		? One	the upper
On sp	Shirt C	real to	Spann	Long of	with survel 11 %
Additional cor	nments on the	Master Plan I	Revision or al	oout issues th	at should be studied:
	l Branch, Planning	and Environmen	the control of the co	Rock District, P	tention to: Dana Coburn, Chief, O. Box 867, Little Rock, AR 7220 carmy.mil
			e: http://go.usa.g		
Written c	comments must be	postmarked, e-r	mailed, faxed, or	otherwise subm	itted by September 30, 2014.
Age	18 – 29	30 – 40	41 – 50	51 – 64	65 and older
(optional)					



Please use this form to respond to the following three questions that will be asked in this workshop. You may also use this form to provide additional comments about how you would like to see the Bull Shoals Lake Master Plan revised or on the issues that should be studied before a decision is made on Master Plan revisions.

Your Na	vacv A	ct of 1	1974.	5 U.S.	.C. § 552a
Address	J		,		
E-mail:					
				1	1.4
How would yo	u like to see Bu	II Shoals Lak	e in 20 years	? being	able to have
ABBESS	to lake	Where	you h	ave be	at dock + parking
out + ha	re more t	han one	Person	With	each bootdock
What about B	ull Shoals Lake	is most impo	rtant to you?	What is the l	east important to you?
Keeping	our Wate	ers clea	n and S	afe, m	ost important havin
space +	b back	and ge	t to b	part dock	d +trimmed
Clean as	cound Doa	+ dock	area	4 MOWE	d +trimmed
Chough	tos Shah	ed Doa	T dock	DWITER	s to Stay out of a from their Kehi
Other De	opie park	eing 4	ran de	mn are	a From Flori Ten
What changes	s, if any, would	you like to se	e at the lake	?	
Additional cor	mments on the l	Master Plan F	Revision or ab	out issues th	at should be studied:
-					
Comments	may be submitted s	/ia mail, email, f	ax or the project	t website with at	tention to: Dana Coburn, Chief,
Environmenta					O. Box 867, Little Rock, AR 72203.
	Fax: (501			isterPlan@usace	army mil
1000000	55. 2.55.45		e: http://go.usa.		
Written o	omments must be	postmarked, e-r	nailed, faxed, or	otherwise subm	itted by September 30, 2014.
Age	18-29	30 - 40	41-50	51-64	65 and older
(optional)					



Please use this form to respond to the following three questions that will be asked in this workshop. You may also use this form to provide additional comments about how you would like to see the Bull Shoals Lake Master Plan revised or on the issues that should be studied before a decision is made on Master Plan revisions.

	ganization	iivacv <i>f</i>	ACL OLLI	9/4. O	U.S.C. § 552a
Address:		,			<b>5.131.31.3</b>
E-mail:					
How would yo	u like to see Bu	ull Shoals Lak	e in 20 years	?	
1-001-	200 library	-110000			SCHOOLSE COMMEN
What about Bu	ıll Shoals Lake	is most impo	ortant to you?	What is the	east important to you?
What changes,	, if any, would	you like to se	e at the lake	?	
Additional com  After this legasement on my property when the agreement on a pay	ments on the ast flood period I hoperty down to his e water level of the yment of \$XX.00 p	Master Plan F ad to rework my dock. How is the Lake is above 67 er foot of water d	Revision or aborivate drive dow Corps of Engr's 70 because of water	oout issues the note my dock, \$70 going to handle the retention in floor of w	
Additional com  After this la easement on my pr poroperty when th agreement on a pay 2011. In 2011 there Comments on	ast flood period I have been properly down to his e water level of the present of \$XX.00 per were a couple ment of \$AX.00 per were a	Master Plan I ad to rework my dock. How is the Lake is above 67 er foot of water d onths when the lal via mail, email, f	Revision or aboreviste drive down Corps of Engr's 70 because of water the per month? We level had water ax or the project	pout issues the name to my dock, \$70 going to handle the retention in floor of well foot of we depth on my protocol website with at a Rock District, P	at should be studied:
Additional com  After this la easement on my pr poroperty when th agreement on a pay 2011. In 2011 there Comments on	ast flood period I have been properly down to his e water level of the present of \$XX.00 per were a couple ment of \$AX.00 per were a	Master Plan I ad to rework my dock. How is the Lake is above 67 er foot of water d onths when the lal via mail, email, f and Environmen 1) 324-5605, Email	Revision or aboreverse drive down Corps of Engr's 70 because of water the per month? We level had water ax or the project tal, USACE, Little	Poout issues the state of the s	at should be studied:
Additional com  After this legasement on my proporty when the agreement on a pay 2011. In 2011 there comments in Environmental	ast flood period I has operty down to his e water level of the yment of \$XX.00 perion was be submitted as the submitted as th	Master Plan F ad to rework my dock. How is the Lake is above 67 er foot of water d onths when the lal via mail, email, f and Environmen 1) 324-5605, Ema	Revision or aborivate drive down Corps of Engr's 70 because of water that water tal, USACE, Little ail: CESWL-BSMate: http://go.usa.go	pout issues the note my dock, \$70 going to handle the retention in floor of wer depth on my protect website with at a Rock District, PasterPlan@usacegov/5hGF	at should be studied:
Additional com  After this legasement on my proporty when the agreement on a pay 2011. In 2011 there comments in Environmental	ast flood period I has operty down to his e water level of the yment of \$XX.00 perion was be submitted as the submitted as th	Master Plan F ad to rework my dock. How is the Lake is above 67 er foot of water d onths when the lal via mail, email, f and Environmen 1) 324-5605, Ema	Revision or aborivate drive down Corps of Engr's 70 because of water that water tal, USACE, Little ail: CESWL-BSMate: http://go.usa.go	pout issues the note my dock, \$70 going to handle the retention in floor of wer depth on my protect website with at a Rock District, PasterPlan@usacegov/5hGF	at should be studied:  00.00, to keep my neighbor happy with his problem of Corps use of private boding conditions? Could there be an atter depth for one full month as of, Jan 1 operty from 670695.  tention to: Dana Coburn, Chief, O. Box 867, Little Rock, AR 72203.



Please use this form to respond to the following three questions that will be asked in this workshop. You may also use this form to provide additional comments about how you would like to see the Bull Shoals Lake Master Plan revised or on the issues that should be studied before a decision is made on Master Plan revisions.

Your Na Dr	vacv A	ct of 1	974.	5 U.S.	C. § 552a
Address			· · · · ·		0.5000
E-mail:					0.0
How would yo	u like to see Bu	II Shoals Lake	in 20 years?	Keep 11	- Like it is
What about Bu	ull Shoals Lake / - chear	is most impoi	tant to you?	What is the le	east important to you?
		A. Anthon	January 1		
What changes	, if any, would	you like to se	e at the lake?		
ALL The h	.gh clensit.	1 design	ated ak	eas Not cu	it should be studied:
Dack.					
Comments	Branch, Planning	via mail, email, f and Environmen	ax or the project tal, USACE, Little	website with at Rock District, P.	tention to: Dana Coburn, Chief, O. Box 867, Little Rock, AR 72203.
	1 431 1303		: http://go.usa.g		
Written o	comments must be	postmarked, e-n	nailed, faxed, or	otherwise subm	itted by September 30, 2014.
Age	18 – 29	30 – 40	41 – 50	51 – 64	65 and older
(optional)		$\bigcirc$		$\bigcirc$	



Please use this form to respond to the following three questions that will be asked in this workshop. You may also use this form to provide additional comments about how you would like to see the Bull Shoals Lake Master Plan revised or on the issues that should be studied before a decision is made on Master Plan revisions.

	n extra form and send				
Your Na	ivacy A	ct of '	1974,	5 U.S.	C. § 552a
Address			•		
					-0
E-mail:					40
	ou like to see Bu				of THE WAY IT
CLEAN	o Lim	ITED AC	CESS I	10 SILY	NATURAL & TAIRL
E. 17 F. 2 V. 3					
What about P	ull Shools Lake	is most impo	etant to you?	What is the l	east important to you? THE
FISHERY					WOULD USEALL
THEY H	ARVEST IT	would		AIR THA	
would	BE SELF		FINING		
BOAT	THE, WAT	ERSK	iNGE	PERSON F	AL WATER CRAFT
AcTIVIT	IES THE	Y SEEM	TO COL	TRADIC	THE NATURAL
STATE .	of THING	5			
What changes	s, if any, would	you like to se	e at the lake	MORE	NO WAKE AREAS
OR AT	LEAST	MORE K	ESTRIC	TED AR	BAS THAT ALLOW O
NATURA	L SPOR		TIVITIE		F I UNDERSTAND
THE NEEL	DFOR HEA	WY USE	AREAS "	TWOULD	SEEM THEY WOULD
BEST A	TACENTTE	Mactor Plan	R POPUL	ATIONS	at should be studied:
Additional Col	ininents on the	Master Flatt	cevision or at	out issues til	at siloulu be studied
-					
Comments	may be submitted	via mail, email, f	ax or the project	website with at	tention to: Dana Coburn, Chief,
Environmenta	l Branch, Planning	and Environmen	tal, USACE, Little	Rock District, P.	O. Box 867, Little Rock, AR 72203.
	Fax: (50)	l) 324-5605, Em	ail: CESWL-BSMa	isterPlan@usace	.army.mil
		Website	: http://go.usa.	gov/5hGF	
Written o	comments must be	postmarked, e-r	nailed, faxed, or	otherwise subm	itted by September 30, 2014.
Age	18-29	30 – 40	41-50	51 – 64	65 and older
(optional)					$\bigotimes$



Please use this form to respond to the following three questions that will be asked in this workshop. You may also use this form to provide additional comments about how you would like to see the Bull Shoals Lake Master Plan revised or on the issues that should be studied before a decision is made on Master Plan revisions.

The second secon	an extra form and ser			USACE at the adds	C. § 552a	
Your N	ivacy A		314,	<i>J</i> U.S.	C. 3 332a	
Addres					-	
~					-	
E-mail:					-	
How would y	ou like to see B	ull Shoals Lak	e in 20 years	? The	same, but	
better	boat d	ack ac	ess f	or se	NOIRS	
What about I	Bull Shoals Lake	is most impo	rtant to you?	What is the I	east important to you? _	
That u	se prot	ect the	e beau	ty of	our lake	
of the	t getting	n like	TAble	- fock	or Lake	
	es, if any, would				old gradel fatt	ner la
	ina sho		e don		9 Apart -	
		C 101 15	0 ,010.1		•	
					at should be studied:	
was the	ed her	ful la	LIREG	and th	e DNIY to re	aso N
		3-12-14	A C			
					tention to: Dana Coburn, Chief	
Environment	And the second s	and Environmen 1) 324-5605, Ema			O. Box 867, Little Rock, AR 722 army.mil	203.
		Website	e: http://go.usa.g	gov/5hGF		
Written	comments must be	postmarked, e-n	nailed, faxed, or	otherwise subm	itted by September 30, 2014.	
Age	18-29	30 – 40	41 – 50	51 - 64	65 and older	

(optional)



Please use this form to respond to the following three questions that will be asked in this workshop. You may also use this form to provide additional comments about how you would like to see the Bull Shoals Lake Master Plan revised or on the issues that should be studied before a decision is made on Master Plan revisions.

Address	ivacy A	Ct of	1974,	5 U.S.	.C. § 552a
E-mail:			- Control of	7.4	
How would you	WE DON	T NEE	D ANOIG	IER LAG	LIKE IT 15 KE OF OZARKS
What about B	ull Shoals Lake	is most impo	rtant to you?	What is the le	east important to you?
MONITO	RCIALIZ	ING IT	PLUS	ENSURIA	AGE INTO THE
EVERY TO BE	THING IN	VOLVINI	G THE	LAKE IS	IMPORTANT & NO OT OF A GREAT LAKE
	s, if any, would				EVERYONE
Additional co	mments on the	Master Plan F	Revision or ab	out issues th	at should be studied:
I WOL	OSSIBLE.	ECIATE	A Cory	OFTHE	E MASTER PLAN
					tention to: Dana Coburn, Chief,
Environmenta			tal, USACE, Little ail: <u>CESWL-BSM</u> a		O. Box 867, Little Rock, AR 72203. .army.mil
		Website	e: http://go.usa.g	gov/5hGF	
Written	comments must be	postmarked, e-r	nailed, faxed, or	otherwise subm	itted by September 30, 2014.
Age (optional)	18 – 29	30 – 40	41 – 50	51-64	65 and older



Please use this form to respond to the following three questions that will be asked in this workshop. You may also use this form to provide additional comments about how you would like to see the Bull Shoals Lake Moster Plan revised or on the issues that should be studied before a decision is made on Master Plan revisions.

reeifice to take air co	no granti sine same			- /	1 1	1
Your Na	vacy A	ct of	1974	, 5 U.	S.C. § 5	552a
E-mail:						
	er not	Charle Lako	in 20 years?	Basic	Ma she SA	HE AS
How would you	I I t is b	enat ful	clean 9	Well-ma	To Jenes	Privacy Act of 1974, 5 U.S.C. § 5
Privacy Act of 1974, 5 U.S.C.	S 5522 1 1/ 1/2	Soull	wo how	10 NOUPS	e been sold	4. 1/2
ALE VER	y well ple	need wis	A Bull S	had has	ke. It bea	ks no
Comparis	by to hiske	ot The	Bar 10		t to the state of the tree	2
What about Bu	II Shoals Lake i	s most impor	tant to you?	What is the le	ast important to yo	
Clenw.	oune, or	e AWAI	ere or	eed for	ishing, bon	4119
Sking, +	recarti	10	15+- 7	The Car	15 receptation	work
ARIS CAN	mosites, a	public 5	wing in wa	we so	wat use; he	westery
Aller Da	ale do A	VA Turo	uld NOT	WANT The	COL ACENSO	atta
Diway. For	El for Mo	anutary H	We com	DENCE W	DUSINCES TOP	-
What changes	if any, would y	ou like to see	at the lake?	MARE 1	heat decking	ramps
what changes,	while he	lo. Mor	E Availe	ship sit	es to buy	assolister
il cont	Le . Cay	Congs 7	egally so	IL appol	ine to pot	inte -
bonters	9151+10	wille to	KAVE the	csi4eson	the Caket	
Additional com	ments on the M	Master Plan R		out issues the	at should be studie	d:
Good reso	was from	Privacy I	Act of 197	74, 5 U.S.	C. § 552a # h	ent of
Canas Di	tation to	not Tree	rived is	12012	h policed the	gutit
000/12	pool thi	5 citat	Dal - 1	Aif he	Wante Visi	rmy,
DOLLAY !!	noncorto	Corpui	druce s	& viola	trais to agre	1. I have
Tout my	Terovesta	IN West	wa to A	Privacy Ac	t of 1974, 5 U.S.C. § 552a	see.
Comments	may be submitted	ia mail, email, fa	ax or the project	website with at	tention to: Dana Coburr	n, Chief,
Environmental	Branch, Planning a	and Environment	al, USACE, Little	ROCK DISTRICT, P.	O. BOX 867, LITTLE ROCK,	AR 72203.
324,000	Fax: (501	) 324-5605, Ema	il: CESWL-BSMa	sterPlan@usace	.army.mil	
			: http://go.usa.g			
Written co	omments must be	postmarked, e-n	nailed, faxed, or	otherwise subm	itted by September 30,	2014.
Age	18 – 29	30 – 40	41 – 50	51 – 64	65 and older	
(optional)						
'abarara'						



Please use this form to respond to the following three questions that will be asked in this workshop. You may also use this form to provide additional comments about how you would like to see the Bull Shoals Lake Master Plan revised or on the issues that should be studied before a decision is made on Master Plan revisions.

	acv A				C. § 552a	
Address	acy it		<b>0.</b> 1, <b>0</b>		J. 3 J. L.	
E-mail:						
and om lifem	he lake's na	tural beau	that rui	not permit	anged. shoreline developmental scenery, I Table Rock Lak	ike_
What about Bul Most impor	I Shoals Lake i tant: the p	is most impor	tant to you?	What is the le	east important to you? Shore lines.	
Least Impor	tant Cleast	desireable	): commerc	ial develo	pment.	
Drastically re Curtail the Additional com	as Environi duce the pro 1ssuance of ments on the 1	portion designated boat dock  Master Plan R  hiking t	ensitive Are unated High permits. evision or ab rails for t	out issues the	triple the Corps and Wildlife Manag Density Recreation at should be studied: to enjoy and exice	ement (a
Comments m Environmental	Branch, Planning a	and Environmen .) 324-5605, Ema	tal, USACE, Little	Rock District, P. sterPlan@usace	tention to: Dana Coburn, Ch O. Box 867, Little Rock, AR 7 .army.mil	ief, 2203.
Written co	mments must be	postmarked, e-n	nailed, faxed, or	otherwise subm	itted by September 30, 2014	l.,
Age (optional)	18 - 29	30 - 40	41-50	51 – 64	65 and older	



Please use this form to respond to the following three questions that will be asked in this workshop. You may also use this form to provide additional comments about how you would like to see the Bull Shoals Lake Master Plan revised or on the issues that should be studied before a decision is made on Master Plan revisions.

Feel free to Pr	acv A	ct of 1	974	SACE at the address	C. § 552a
Your Na		<b>.</b>	· ., ·		0. 5 00±a
Address					
E-mail:					
for His Cl	er water, er water, e for it t	good fish	ing and u	nespulation	asts love this lake ad will broats. We see it stocked
IMPORTANT:	II Shoals Lake i Clear water Wildlife M	12, 900d f	TShing,	STABLE la	east important to you?
What changes,	if any, would y	ou like to se	e at the lake?	MOREFI	ish Stocked.
Additional com	nments on the I	Master Plan R	evision or ab	out issues th	at should be studied:
		التنسر الديد ك	ay ar the project	wahsita with at	tention to: Dana Coburn, Chief.
Comments n Environmental	Branch, Planning a	and Environment	ax or the project tal, USACE, Little ail: <u>CESWL-BSM</u> a	Rock District, P.	tention to: Dana Coburn, Chief, O. Box 867, Little Rock, AR 72203. e.army.mil
		Website	: http://go.usa.g	gov/5hGF	
Written co	omments must be	postmarked, e-n	nailed, faxed, or	otherwise subm	itted by September 30, 2014.
Age (optional)	18 – 29	30 – 40	41 - 50	51 – 64 <b>X</b>	65 and older



Please use this form to respond to the following three questions that will be asked in this workshop. You may also use this form to provide additional comments about how you would like to see the Bull Shoals Lake Master Plan revised or on the issues that should be studied before a decision is made on Master Plan revisions.

Your N Pri	acy A	ct of 1	974,	5 U.S.	.C. § 552a	
E-mail						
use (com	a partme	s) area	5. Defin	? A Few ately do oint, like lear and	not wont motels, e Table Rock has. I clean.	
					east important to you?	2 4 4 4 4
Maintain		preline	, with	n reaso	openty owners to D. It property erosion they usable.	1
We would	rivacy Act of 1 cy Act of 1974, 5	Priva 974, 5 U.S.	cy Act of 19 re e Valu C. § 552a	174, 5 U.S.C	t one time thep	0
	Branch, Planning	and Environmen ) 324-5605, <b>Em</b>	tal, USACE, Little ail: CESWL-BSM	e Rock District, P. asterPlan@usace	tention to: Dana Coburn, Chief, O. Box 867, Little Rock, AR 72203. .army.mil	
Written co	omments must be		e: http://go.usa. mailed, faxed, or		itted by September 30, 2014.	
Age (optional)	18 - 29	30 - 40	41-50	51 – 64	65 and older	



Please use this form to respond to the following three questions that will be asked in this workshop. You may also use this form to provide additional comments about how you would like to see the Bull Shoals Lake Master Plan revised or on the issues that should be studied before a decision is made on Master Plan revisions.

Feel free to take an extra form and send it back by September 30, 2014, to USACE at the addresses below. vacy Act of 1974, 5 U.S.C. § 552a Addre E-ma How would you like to see Bull Shoals Lake in 20 years? What about Bull Shoals Lake is most important to you? What is the least important to you? ___ What changes, if any, would you like to see at the lake?__ Additional comm Mensity Recreation area Comments may be submitted via mail, email, fax or the project website with attention to: Dana Coburn, Chief, Environmental Branch, Planning and Environmental, USACE, Little Rock District, P.O. Box 867, Little Rock, AR 72203. Fax: (501) 324-5605, Email: CESWL-BSMasterPlan@usace.army.mil Website: http://go.usa.gov/5hGF Written comments must be postmarked, e-mailed, faxed, or otherwise submitted by September 30, 2014. 41 - 5030 - 4051 - 6465 and older 18 - 29Age (optional)



Please use this form to respond to the following three questions that will be asked in this workshop. You may also use this form to provide additional comments about how you would like to see the Bull Shoals Lake Master Plan revised or on the issues that should be studied before a decision is made on Master Plan revisions.

Addı	acy Ac	ct of 1	974,	5 U.S.	C. § 552a
How would yo	ou like to see Bu	ull Shoals Lak	e in 20 years	? Stow	fishing ! Lots
What about B	ull Shoals Lake	is most impo	ertant to you?	What is the lo	east important to you?
What changes	s, if any, would	1	ee at the lake	a Cas	Sino Tourist
Additional cor Privacy Ac	t of 1974, 5 U	Master Plan I S.C. § 552	Revision or at a there is	out issues the	at should be studied:  + railer + hat  at in the roater
	l Branch, Planning a	and Environmen .) 324-5605, <b>Em</b>	tal, USACE, Little	Rock District, P. sterPlan@usace	tention to: Dana Coburn, Chief, O. Box 867, Little Rock, AR 72203. army.mil
Written c	omments must be				tted by September 30, 2014.
Age	18 – 29	30 – 40	41 – 50	51-64	65 and older



Please use this form to respond to the following three questions that will be asked in this workshop. You may also use this form to provide additional comments about how you would like to see the Bull Shoals Lake Master Plan revised or on the issues that should be studied before a decision is made on Master Plan revisions.

How would you like to see Bull Shoals Lake in 20 years? To be main any that will control nun-off & debris infinite any way to maintain the lake as it is Not sure the needed to control zebra mussels think the	tained in
How would you like to see Bull Shoals Lake in 20 years? To be main a way + Gat will control run-off & debris infi and way to maintain the lake as it is Not sure	tained in
How would you like to see Bull Shoals Lake in 20 years? To be main a way + hat will control run-off & debris infi and way to maintain the lake as it is Not sure	tained in
any way to maintain the lake as it is Not sure	tained in
The fire the control of the fire the fi	what would
becoming serious.	
What about Bull Shoals Lake is most important to you? What is the least important in you? I want is	ortant to you?
What changes, if any, would you like to see at the lake? In the area to us there are some very under rable place live, close to the lake, not sure they really ab	s where peop
ideals we docencerning property management.	
Additional comments on the Master Plan Revision or about issues that should	d be studied:
Comments may be submitted via mail, email, fax or the project website with attention to Environmental Branch, Planning and Environmental, USACE, Little Rock District, P.O. Box 867.  Fax: (501) 324-5605, Email: CESWL-BSMasterPlan@usace.army.mil	: Dana Coburn, Chief, 7, Little Rock, AR 72203.
Website: http://go.usa.gov/5hGF	an alva a seriende
Written comments must be postmarked, e-mailed, faxed, or otherwise submitted by Se	eptember 30, 2014.
Age 18-29 30-40 41-50 51-64 65 and (optional)	d older



Please use this form to respond to the following three questions that will be asked in this workshop. You may also use this form to provide additional comments about how you would like to see the Bull Shoals Lake Master Plan revised or on the issues that should be studied before a decision is made on Master Plan revisions.

Your N Pri	vacy A	ct of 1	974, 5	5 U.S.	C. § 552a
Addres	,		,		
E-mail:					4
How would you	like to see Bu	un in	e in 20 years?	Clean	I guen water
What about B	ull Shoals Lake	is most impor	rtant to you?	What is the le	east important to you?
some larger to pape	afthera	there so	mael bi	water in	cost in the cores
to laws	s, if any, would nech boo	you like to se	e at the lake?	a fundame	more places licap people to
Additional con attitus Not an answe belan	mments on the le where impa	a ye	but of		at should be studied: The to the office want and
Comments Environmenta	Branch, Planning	and Environmen	tal, USACE, Little	website with at Rock District, P. sterPlan@usace	tention to: Dana Coburn, Chief, O. Box 867, Little Rock, AR 72203. .army.mil
			e: http://go.usa.g		W. J. C. Amber 20 2014
Written	comments must be	postmarked, e-n	nailed, faxed, or	otherwise subm	itted by September 30, 2014.
Age (optional)	18 – 29	30 – 40	41-50	51 - 64	65 and older



Please use this form to respond to the following three questions that will be asked in this workshop. You may also use this form to provide additional comments about how you would like to see the Bull Shoals Lake Master Plan revised or on the issues that should be studied before a decision is made on Master Plan revisions.

Va Driv (O O)	$\Lambda$ of $1074$	FILCO	S EEO
Privacy	Act of 1974,	5 U.S.C.	3 225S

How would w	ou like to see B	ull Shools Lal	ro in 20 voors	2 614	LONIE THE	SIME
18 - W	LINEVELDA		MERCIALL		LOVE THE	FALS
T164T 1	T HASNIT	REEN	DEVELD	1	ALOT OF	ACCESS
POINTS	COMMER	CIAL V	Expired		COTELS, COND	08,
CLVBS	RISTAUR	ALTS, K	LESONIS	ETC -	ALL OF WHI	c1+
would	BRING MO	RE TRA	FRIC TO	THE AR	DA & KISHING	PRESSURE
What about B	Bull Shoals Lake	is most impo	ortant to you?	What is the	east important to y	ou? _ 47
FAR FI	15HING - I	60 A	roves 7	-8 TIMES	A MONTH -	IM
AWED 1	BY THE N	ATURAL	SONUCTVI	RE OF 1	HE LAKE AX	us tow
REMOTE	AND UNDE	EVELOYEN	17 15 E	www AFT	ER GOT YEAR	5-
50 THE	LEAST IM	PONTANI	CHANC	E work	D BE WEN	BUSUESSE
LIKE K	RESORTS, F	WIELS,	RESTAURAN	UTS, COND	0'S, STORES,	DR ANYTH
THUT WI	mgo BRI	No Mon	E MAGA	C/PRESS	SURE TO THE	LIKE
What changes	s, if any, would	you like to se	ee at the lake	? coun	res y NOCK	(D)
77HE TI	그런 없다. 그런데 그런 '뭐 ~ 그리다다다.'			AMO - 6	WITH THE RO	CKS ON EAR
DE 1T 15	VERY DIG	CICULT	70 /Au	IXH MY	BOAT SY	MYSELF
w/0 A D	DOCK - MY	2 10 10 10 10 10 10 10 10 10 10 10 10 10	COMES ST	SETATE TO	MILER -7 RICH	HILVE
Additional con	ROCKS	Mactor Dian	Davisian ar al	aut leaves th	at should be studied	4.
FUTDY		EENUL 1	1 1/4		VOUT INFORM	14711E
DFD 4420 S	C ARREN		TER DIA		EVISED AND U	VALTO
You can	2 /10mil 0	T THE	Lorus Laur		DEMINON AND	DIE
Awn Ac	CESS SHOW	ELLIK MI	ANGEMEN			vew
HOME THE		ARVIRE	PERMITS		IVANE DOCKS	1000
			1		tention to: Dana Coburn	Chief
					O. Box 867, Little Rock,	
				sterPlan@usace		1.15
		Website	e: http://go.usa.j	gov/5hGF	/ Na	via
Written c	comments must be				itted by September 30, 2	2014.
	10. 20	20 40	44 50			
Age (optional)	18 – 29	30 – 40	41-50	51 – 64	65 and older	
(optional)						



Please use this form to respond to the following three questions that will be asked in this workshop. You may also use this form to provide additional comments about how you would like to see the Bull Shoals Lake Master Plan revised or on the issues that should be studied before a decision is made on Master Plan revisions.

₽ri∖	zacv Ad	ct of 1	974.5	JU.S.	C. § 552a
	acy i is		· ., ·		01 3 00 2 6
Addres					-
E-mail					2
How would yo	u like to see Bu	II Shoals Lake	e in 20 years?	Mu	ch as it is today!
undadan	1 Shor line	: Clean w	nata.		
EM PHASI	s on Fishi	y and he	moting on C	card dens	Kies.
		is most impo	rtant to you?	What is the l	east important to you?
	lear water				water sports suns
	ish Habitut				skiing, etc
to rise to	659' Man	VOF Ke	"undowloped	" boat la	the lake has been allowed asked to be . Ease rules to make
possible			N. Caralla		
	nments on the l				at should be studied:
Comments Environmental	I Branch, Planning a	and Environmen .) 324-5605, <b>Em</b> a	tal, USACE, Little ail: <u>CESWL-BSM</u> a	Rock District, P. sterPlan@usace	tention to: Dana Coburn, Chief, O. Box 867, Little Rock, AR 72203. .army.mil
		Website	: http://go.usa.g	gov/5hGF	
Written c	omments must be	postmarked, e-n	nailed, faxed, or	otherwise subm	itted by September 30, 2014.
Age	18 – 29	30 - 40	41 – 50	51 - 64	65 and older
(optional)					



Please use this form to respond to the following three questions that will be asked in this workshop. You may also use this form to provide additional comments about how you would like to see the Bull Shoals Lake Master Plan revised or on the issues that should be studied before a decision is made on Master Plan revisions.

Your Name/O	rganizatio	vacy A	ct of 19	74, 5 U	.S.C. § 552a
Address:					<b>-</b>
E-mail:					
How would yo	ou like to see Bu	ıll Shoals Lak	e in 20 years	?	
2	TUST LIKE	11/15	TOOAY -	YMDEVEL	OPED SHORE LINE
					least important to you?
PLEAT	Y INATER	L		HIGH.	POWER BOATING
FISH	NG ,				
WILD	LIFE HABO	TAT			
22.0	1/2000 0000 VA				
What changes	s, if any, would	you like to se	e at the lake	DUSLIE	RS ON LAKE
	4 Access	ion He	TELLINE	ounce	NO ON WILL
Additional cor	mments on the	Master Plan I	Revision or ab	out issues th	at should be studied:
	1/41/-11-10/16/1-11-1		The state of		
-					
	Branch, Planning	and Environmen		Rock District, P	ttention to: Dana Coburn, Chief, .O. Box 867, Little Rock, AR 72203.
	1		e: http://go.usa.g	3323	
Written o	omments must be				nitted by September 30, 2014.
Age	18 – 29	30 – 40	41 – 50	51-64	65 and older
(optional)					(A)



Please use this form to respond to the following three questions that will be asked in this workshop. You may also use this form to provide additional comments about how you would like to see the Bull Shoals Lake Master Plan revised or on the issues that should be studied before a decision is made on Master Plan revisions.

	vacy A				C. § 552a
Addres					
E-mail					
How would yo	u like to see Bu	II Shoals Lake	e in 20 years?	_Eltogn	and short line
What about Bu	ull Shoals Lake	s most impo	rtant to you?	What is the le	east important to you?
Comence	1196 BOAT	Docks	& TURMI	nent Fis	HING
What changes	s, if any, would	ou like to se	e at the lake?	I WO	uld Like TO SEE
THE PEC	OPIE THAT	DUN 1	Land & De	OCKS ON	THE LAKE BE
ABLE TO	USE THE	m WITH	LIMITE	d REST	MICTIONS
Additional con	nments on the l	Master Plan R	Pevision or ab	out issues th	at should be studied:
T would	Sucaret	THAY TH	ECORD 1	SSUE PER	MITS, ANNULLY OR
BIANNOL	IN TO PROX	conte ou	NORS OVE	n 65 T	O DRIVE TO THEER
Decrs.	AT NOMAN	AL FRE	THIS WOL	ild Give	THE CORP A NEW
SNUNDE C	OF REVENUE	- AND GIV	F THE ME	FTIREFS A	N OPPORTUNITY 10
USE THIE	A REMAN	ling VER	ASSINUE	-5 mont	AT THE LAKES
Comments	may be submitted to I Branch, Planning a	via mall, email, f and Environmen	ax or the project	website with at Rock District, P.	tention to: Dana Coburn, Chief, O. Box 867, Little Rock, AR 72203.
	Tuni (502		e: http://go.usa.g		
Written o	comments must be			and the second second second	itted by September 30, 2014.
400		20. 10	44 50	E1 . C4	65 and older
Age	18 – 29	30 - 40	41 - 50	51 – 64	65 and older
(optional)		0			



Please use this form to respond to the following three questions that will be asked in this workshop. You may also use this form to provide additional comments about how you would like to see the Bull Shoals Lake Master Plan revised or on the issues that should be studied before a decision is made on Master Plan revisions.

Feel free to take an extra form and send it back by September 30, 2014, to USACE at the addresses below.

(optional)

Your Na Pr	ivacy A	ct of '	1974,	5 U.S.	C. § 552a	
Address			•		-	
					- 1	
E-mail:					_	
Land that the excessi pinuided by	has no reserve the brush to be the down ava Hunting being	removed as	back to le buing better cal residents	acess to we at a lower co	equilated by reverting the Hes monicused by allow there. Make the energy st instead & solling it to s' such as point 13. And	
					being fined by park ronger	_
least impol	Hord - Corps of	Engineers d	lietatoiship in	attabling to	range and misso hange	1
the lake being show	Making a path susception band due to a	to the water to reside appear ment a master Plan	s and picking ints. Pay po whership of ex Revision or all communities, tou	operty texts operated seessive parcels to makings and se	ding take lines, fining so Restore ownership of the communities that are of load surrounding take, at should be studied:  hads due to unrecessary	
	al Branch, Planning a	and Environment 1) 324-5605, Em	ntal, USACE, Little nail: CESWL-BSM	e Rock District, P. asterPlan@usace	tention to: Dana Coburn, Chief, O. Box 867, Little Rock, AR 72203 .army.mil	
Written	comments must be		e: http://go.usa. mailed, faxed, or		itted by September 30, 2014.	
Age	18 – 29	30 – 40	41-50	51 – 64	65 and older	



Please use this form to respond to the following three questions that will be asked in this workshop. You may also use this form to provide additional comments about how you would like to see the Bull Shoals Lake Master Plan revised or on the issues that should be studied before a decision is made on Master Plan revisions.

Your Nar Priv Address:	acy A	Act of	1974,	5 U.S	S.C. § 552a
E-mail:					
How would you like	ce to see Bu	ıll Shoals Lak	e in 20 years	· Jus	T like it is
F This	h the		rheir faci		er Plan is lenty of
What about Bull S	hoals Lake	is most impo	rtant to you?	What is the le	east important to you?
Most i Fishing genera	mport	ant is recr ability	The eation	clean and )	Water for To Power
What changes, if a	any, would	you like to se	e at the lake	No	changes-
Just	leav	e it	as 17	15	
Additional comme	ents on the	Master Plan F	Revision or ab	out issues tha	at should be studied:
	nch, Planning a	and Environmen	tal, USACE, Little	Rock District, P.	tention to: Dana Coburn, Chief, O. Box 867, Little Rock, AR 72203.
	Fax: (501		e: http://go.usa.g	sterPlan@usace gov/5hGF	.army.mii
Written comm	ents must be			The state of the s	itted by September 30, 2014.
Age	18 – 29	30 – 40	41 – 50	51 – 64	65 and older



Please use this form to respond to the following three questions that will be asked in this workshop. You may also use this form to provide additional comments about how you would like to see the Bull Shoals Lake Master Plan revised or on the issues that should be studied before a decision is made on Master Plan revisions.

Your Na	vacy A	ct of '	1974,	5 U.S	.C. § 552a
Address			•		J
E-mail:					
Separate dr Post	privite py S ALONE) For USAge	Also N	Spor Co	p. Land	
Public Acc	ull Shoals Lake ess any who system,	iere on L	ake Br b	oy was res	east important to you?
Less imp	cotant - P	rivately o	uned floa	ting stalls	- TOO MANY
Until sea	s / drives to	8 Cou	struct n	lose All	AT A DISASTRE WAY.
Additional con	nments on the	Master Plan I	Revision or at	out issues th	at should be studied:
Comments i Environmental	Branch, Planning	and Environmen	tal, USACE, Little	t website with at Rock District, P. asterPlan@usace	tention to: Dana Coburn, Chief, O. Box 867, Little Rock, AR 72203. .army.mil
		Website	e: http://go.usa.	gov/5hGF	
Written c	omments must be	postmarked, e-r	mailed, faxed, or	otherwise subm	itted by September 30, 2014.
Age	18 – 29	30 – 40	41 - 50	51 – 64	65 and older
(optional)					



Please use this form to respond to the following three questions that will be asked in this workshop. You may also use this form to provide additional comments about how you would like to see the Bull Shoals Lake Master Plan revised or on the issues that should be studied before a decision is made on Master Plan revisions.

Feel free to take an extra form and send it back by September 30, 2014, to USACE at the addresses below. rivacy Act of 1974, 5 U.S.C. § 552a Address: E-mail: he same. How would you like to see Bull Shoals Lake in 20 years? What about Bull Shoals Lake is most important to you? What is the least important to you? What changes, if any, would you like to see at the lake?_ Additional comments on the Master Plan Revision or about issues that should be studied:

Dana Coburn, Chief Environmental Branch, Planning and Environmental Little Rock district, U.S. Army Corps of Engineers P.O. Box 867 Little Rock, AR 72203

#### **Bull Shoals Lake Master Plan Revision and Environmental Assessment**

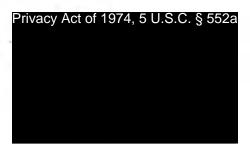
Ms. Coburn:

We have visited Bull Shoals Lake (BSL) now for the past 30 years. Although we live in our plan has always been to retire and settle in Arkansas for our next 30 years. In our opinion, the beauty of the land, wildlife, and lake surpasses many areas by far. I must say, it was a startling sight when the post-card came to us in the mail concerning the above mentioned meeting. It saddens us to think that BSL may someday turn into another "Lake of the Ozarks".

I think you know as well as we do that as soon as you allow more business, homes, roads, and docks on the lake (if that's the plan) that's exactly what you will have, another "Lake of the Ozarks". Dirty, disgusting, filthy water and even with all the chaos there is still only seasonal money to be made. Mankind has an uncanny knack for destroying and disrespecting beautiful creations such as BSL. Therefore, you MUST stand firm on the current restrictions. It has, and always will be, any one person's choice to live in any given area. If it's a matter of revenue, well then, you shouldn't live there. Don't destroy one of the few remaining sanctuary's left in the Midwest, please.

I'm sure the people wanting to challenge the restrictions could care less about anything other than making a profit off of the lake. Dollar signs are all they see. Don't give in to greed. BSL is a gem, keep it that way.

I have highlighted "Lake of the Ozarks" so when you read this letter that cesspool stands out and reminds you of what may be to come. Money has always been the root of all evil and it continues to be so. Find another way to create revenue for the residents and businesses on or near this area.





Please use this form to respond to the following three questions that will be asked in this workshop. You may also use this form to provide additional comments about how you would like to see the Bull Shoals Lake Master Plan revised or on the issues that should be studied before a decision is made on Master Plan revisions.

Feel free to take an extra form and send it back by September 30, 2014, to USACE at the addresses below.

Privacy Act of 1974

Addres	vacy A		Ю <i>Т</i> т,		.O. 3 002a
E-mail:					
How would v	ou like to see B	uli Shoals Lak	ce in 20 years	2 11101111	LIKE TO SEE
	D BOAT		and the same of th	The second secon	
A CONTRACT OF THE PARTY OF THE	IP. STYR			1	
		-1			
C.C. C. 30 C.	Cartar Tourist	5.5.5.5.5.5.5	or Success		The married and the second
					least important to you?
	LIVE TO				AREAS.
	MNE	0000	Marco	benen	HILLEN 9.
	MPOR TAN				
leve Sen	DOM FILL	THE BEF	AUTIFUL C	ones lus	E HAVE NOW,
					ICESS TO BEAT
					SENIOR CITIZENS
TO TAKE	S ATUIS	TO TH	IEIR DO	CKS, CAR	PYING HEAVY CANS OF
SASOLINE	ETC. BE	SCOMIN &	MORE	# MORE	PIFFICULT. PERHAPS A OR OVER 65 at should be studied:
Additional co	mments on the	Master Plan I	Revision or al	ogut issues th	at should be studied:
Enjoy			at the		111:1
Very a	well are	sentobl	and d	lelight	but helpful
person	ned to sy	uiale el	s and	andered	riall of our
Questi	ons. O				0
-0-				0.0000000000000000000000000000000000000	
		all and the second seco	THE RESERVE OF THE PROPERTY OF		tention to: Dana Coburn, Chief,
Environmenta	~ ~ ~ ~ ~ ~ ~ ~ ~ ~ ~ ~ ~ ~ ~ ~ ~ ~ ~			sterPlan@usace	O. Box 867, Little Rock, AR 72203
	100.		: http://go.usa.		
Written	comments must be		A., 147, 245 B 124.4.		itted by September 30, 2014.
William C	Seminated must be	posulidi Keu, e-i	nuncu, rakeu, or	OTHER WIDE BUDIT	race by September 30, 2014.
Age	18 - 29	30-40	41 - 50	51 - 64	65 and older
(optional)					



Rease use this form to respond to the following three questions that will be asked in this workshop. You may also use this form to provide additional comments about how you would like to see the Bull Shoals Lake Master Plan revised or on the issues that should be studied before a decision is made on Master Plan revisions.

1-11	vacy A				.C. § 552a
E-ma					
How would y	you like to see B	ull Shoals Lak	ke in 20 years	? MOR	E PUBLIC MCGESS.
	Bull Shoals Lake				least important to you?
	es, if any, would				e Per grave lat
Additional co	mments on the	Master Plan I	Revision or al	oout issues th	at should be studied:
Environmenta	al Branch, Planning Fax: (50°	and Environmen 1) 324-5605, Em Website	tal, USACE, Little ail: <u>CESWL-BSMa</u> e: http://go.usa.ç	e Rock District, P. aster Plan@usace gov/5hGF	ttention to: Dana Oburn, Chief, 20. Box 867, Little Rock, AR 72203. e.army.mil
Age	18-29	30-40	41-50	51 – 64	65 and older

Subject: Date:	[EXTERNAL] Bull Shoals master plan comments Friday, August 29, 2014 2:58:28 PM
Dana Caburn	Chiof
Dana Coburn,	
Environmental	Branch
CESWL-BSMas	terPlan@usace.army.mil
August 29, 201	14
Dear Ms. Cobu	rn:
	ting you at the public meeting in Theodosia. In addition to my previous comments nat meeting, I have two additional comments.
riparian corrido	rederally endangered bat species from Tumbling Creek Cave forage heavily over the or lands along the Big Creek Arm of Bull Shoals. In view of this use I recommend that all his area be classified as "Environmentally Sensitive".
Hollow downst overlie the spri to designated (	ACE lands on the west side of Big Creek from approximately the mouth of Hampton ream to a point about 1,200 feet downstream of the Highway U bridge over Big Creek ng system that drains Tumbling Creek Cave. These lands are also immediately adjacent Critical Habitat for the federally endangered Tumbling Creek Cavesnail (Antrobia culveri). sould be managed in such a manner as to recognize that they provide presumptive habitat ail.
Thank you.	
Sincerely,	
Privacy Act of 1974, 5 l	

From:

To:

CESWL-BS Master Plan

Privacy Act of 1974, 5 U.S.C. § 552a	

 From:
 Privacy Act of 1974, 5 U.S.C. § 552a

 To:
 CESWL-BS Master Plan

Subject: [EXTERNAL] Bull Shoals Master Plan

Date: Friday, August 29, 2014 5:18:12 PM

Hello,

Privacy Act of 1974, 5 U.S.C. § 552a on Bull Shoals Lake. What has attracted us to Bull Shoals is the peaceful water that people like to enjoy without the issues of over crowding. From being on Table Rock we believe that the added pollution, noise, building etc would bring the same element to the lake. The prestine waters of Bull Shoals is like none other in the area. Though the added advertisement would somewhat benefit our resort, mom and pop run resorts, as seen on Indian Point at Table Rock, sit in the shadows of the condiminiums and struggle for guests. Once the lake is opened for more docks and building, the peaceful element will soon be gone. Its nice to be in the Ozarks, on a lake, and still have that being in the "Wilderness" feeling without parties, big boats, rough waters, etc. People ran from Lake of the Ozarks to Table Rock. Now they're running from Table Rock to Stockton Lake and Bull Shoals. I think that these are the signs of what NOT to do. There are small resorts on Lake of the Ozarks that the owners are having a hard time giving away. Take a look at a satalite pic of Lake of the Ozarks and Indian Point. I don't think you want your shoreline to be wall to wall docks........... I sure don't.

Thanks for your time and hope to be down there soon!





Please use this form to respond to the following three questions that will be asked in this workshop. You may also use this form to provide additional comments about how you would like to see the Bull Shoals Lake Master Plan revised or on the issues that should be studied before a decision is made on Master Plan revisions.

Feel free to take ar	n extra form and ser	nd it back by Sente	mber 30, 2014, to	USACE at the addr	esses below.	
Your N Pri	vacv A	Act of	1974	. 5 U	.S.C. §	552
				.,		
Addre						
E-mail						
					(	
How would yo	ou like to see B	ull Shoals La	ce in 20 years	? Natu	al sesou	ass
P. Janens	red. A	deliona	JAGAR Y	ation	4 up gra	des
tocan	marga	- Enser	expan	210	shole to	Mou
ascas.	,		,			
What about B	ull Shoals Lake	is most impo	ortant to you?	What is the l	east important to	you?
Profee	Tinch	on sti	Terral	ROCER	as along	1
Tion	server	route	×	,		1
						-
						-
-						
					1-1	
What changes	s, if any, would				wildle	26
Marras	Lugary	in la	may !	ranty		
	1			7		
Additional cor	nments on the	Master Plan	Revision or ab	out issues th	at should be studi	ed:
Comments	may be submitted	via mail, email,	fax or the project	t website with at	tention to: Dana Cobu	rn, Chief,
Environmenta					O. Box 867, Little Rock	k, AR 72203.
	Fax: (50		ail: CESWL-BSMa		.army.mii	
			e: http://go.usa.g			
Written c	omments must be	postmarked, e-	mailed, faxed, or	otherwise subm	tted by September 30	), 2014.
	40. 30	20 40	41 50	E1 <i>CA</i>	65 and older	
Age	18 – 29	30 – 40	41 – 50	51 – 64	65 and older	
(optional)		$\bigcirc$	$\bigcirc$		$\bigcirc$	



Please use this form to respond to the following three questions that will be asked in this workshop. You may also use this form to provide additional comments about how you would like to see the Bull Shoals Lake Master Plan revised or on the issues that should be studied before a decision is made on Master Plan revisions.

Addres	vacy A	ct of	1974,	5 U.S	S.C. § 552a	
ridares						
E-mail:						
How would yo	ou like to see B	ull Shoals Lak	ce in 20 years	?		
I would	o like no next	AHE BL VI	LAKE FrSITI	TO PR	ALBAIN ASA	9~
What about B	ull Shoals Lake	is most impo	ortant to you?	What is the I	east important to you? _	
KELL	0 14 1	J NAT	unal	AV IT	15.	
12010	1100192	wit	o Do	NUT R.	SED BY ESPECT NAT Y MONY BOATS	LA
					VE .	
						=
Additional cor	nments on the	Master Plan I	Revision or ab	out issues th	at should be studied:	
						=
	Branch, Planning	and Environmen		Rock District, P.	tention to: Dana Coburn, Chief, O. Box 867, Little Rock, AR 722 army.mil	
		Website	e: http://go.usa.g	gov/5hGF		
Written co	omments must be	postmarked, e-r	mailed, faxed, or	otherwise subm	itted by September 30, 2014.	
Age (optional)	18-29	30 – 40	41 – 50	51 - 64	65 and older	



Please use this form to respond to the following three questions that will be asked in this workshop. You may also use this form to provide additional comments about how you would like to see the Bull Shoals Lake Master Plan revised or on the issues that should be studied before a decision is made on Master Plan revisions.

reel free	vacy F	Act of	19/4	, 5 U.	S.C. § 552a
Your N					
Addres					
E-mail					
	ou like to see B		//	4	1 2
	CREEK	. 11		LLShoo	els Remain
THE S	same w	DO	exception	TV'S DE	mitted
	-9. 7		pingos	tope +	Rimmings -
att	histime 1		7	u shine	Lance Man Road
				RCREE	least important to you?
/M P	orTANT-	Retur	ortant to you?	what is the	least important to you?
		r c proje	NAAR	C rane	-ishing,
CHISA	- prove of	water	s PRO	m Bul	L. Shools 9
	2				ty water cit,
				Departr	
	(She	uld be	regula	te close	ely)
What change	s, if any, would	vou like to se	e at the lake	?	J
Kee	ep the	LAKE C	leara	delive.	
	,		0		
Additional cor	mments on the	Master Plan I	Revision or al	out issues th	at should be studied:
LEA	ve the	BEAR	Preek	aRea	presten
Kee	ptreeh	ugers C	out.		,
	1	1			
Comments	may be submitted	via mail, email, f	ax or the project	t website with at	tention to: Dana Coburn, Chief,
Environmenta					O. Box 867, Little Rock, AR 72203.
	Fax: (50)			sterPlan@usace	e.army.mil
WW. 422.7.7. 6	an Markey and Are		: http://go.usa.		
Written c	comments must be	postmarked, e-r	nailed, faxed, or	otherwise subm	itted by September 30, 2014.
Age	18 – 29	30 – 40	41 – 50	F1 - C4	CE and older
(optional)	10-25	30-40	41-30	51-64	65 and older
A DECEMBER					



Please use this form to respond to the following three questions that will be asked in this workshop. You may also use this form to provide additional comments about how you would like to see the Bull Shoals Lake Master Plan revised or on the issues that should be studied before a decision is made on Master Plan revisions.

Your Na Dri	vacy A	ct of 1	974,	5 U.S.	C. § 552a
E-mail:					
	ou like to see Bu ไร กงาม - PR				ally like it
I like	how it is c	lean and nu Roads me	toxal, 014	hough it wo	least important to you? WHL IF WORLD GO DOUR VEHICHLES.
SWAM Aud S	and fool	Sofe curts to us.  Master Plan I	Revision or al	close to	at should be studied:
	designational be		and the second s		so we can scula
Environmental	Branch, Planning Fax: (503	and Environmen 1) 324-5605, Em Website	tal, USACE, Little ail: CESWL-BSM e: http://go.usa.	e Rock District, P asterPlan@usace gov/5hGF	ttention to: Dana Coburn, Chief, O. Box 867, Little Rock, AR 72203. a.army.mil
Age (optional)	18 - 29	30 – 40	41 – 50	51 – 64	65 and older



Please use this form to respond to the following three questions that will be asked in this workshop. You may also use this form to provide additional comments about how you would like to see the Bull Shoals Lake Master Plan revised or on the issues that should be studied before a decision is made on Master Plan revisions.

	vacy <i>F</i>	ACT OT	1974,	5 U.S.	.C. § 552a
Address:					
E-mail:		.,			
How would you	u like to see Bu	ıll Shoals Lak	e in 20 years	700	TACIFIC
			7037		
What about Bu	III Shoals Lake	is most impo	rtant to you?	What is the I	east important to you?
Clea	10 XXX	nter :	2 8-50	SP NTIN	3
			7	Carles Co	3
NON	Ye -				
1000					
What changes,	if any, would	you like to se	e at the lake	?	
- 400	COCUTA	JE NO	) rock	e Cor	nee In correc
Additional com	ments on the	Master Plan F	Revision or ab	out issues th	at should be studied:
	****	9/2 2/4			
12000	to la	sec pa	DATS O	in the	- water
Crest	dua bi	la Lun	Les. Mi	We We	worke zones
New	- long ret	Doch	15.		
					tention to: Dana Coburn, Chief, O. Box 867, Little Rock, AR 72203.
				sterPlan@usace	
			e: http://go.usa.g		
Written co	mments must be	postmarked, e-n	nailed, faxed, or	otherwise subm	itted by September 30, 2014.
Age	18 – 29	30 – 40	41 – 50	51 – 64	65 and older
(optional)					



Please use this form to respond to the following three questions that will be asked in this workshop. You may also use this form to provide additional comments about how you would like to see the Bull Shoals Lake Master Plan revised or on the issues that should be studied before a decision is made on Master Plan revisions.

Your Na P	vacy A	ct of '	1974,	5 U.S.	C. § 552a
E-mail:					
How would yo	ou like to see B	ull Shoals Lak	ke in 20 years	7 A E	V.ROM MENTAL
KEEP 1	LAKE A	s into	URAL B	13 TT 13	east important to you?
					cor SPATS Eci
What changes	s, if any, would Tures	you like to se	ee at the lake	7_Add	MORE FISH
Additional cor	mments on the	Master Plan I	Revision or al	oout issues th	at should be studied:
	Branch, Planning	and Environmen	tal, USACE, Little		tention to: Dana Coburn, Chief, O. Box 867, Little Rock, AR 72203.
Written c	omments must be		e: http://go.usa. mailed, faxed, or		itted by September 30, 2014.
Age (optional)	18-29	30 – 40	41-50	51 - 64	65 and older



Please use this form to respond to the following three questions that will be asked in this workshop. You may also use this form to provide additional comments about how you would like to see the Bull Shoals Lake Master Plan revised or on the issues that should be studied before a decision is made on Master Plan revisions.

Drivoov Act of 1071 FILE C & FEOD

Address:	acy A	Ct Oi i	1974,	0 U.S.	C. 8 552a	
E-mail:						
How would you lentire R. I want able to	like to see Bul	I Shoals Lake als Lake and kids	in 20 years?	presery	ld like to see ned as it is host Tive been	the
inst was	d for co	ale Va	no Keint	Clean.	east important to you? I like the terr a bridge built st manage who	4
What changes, i	fany, would y	ou like to see	e at the lake?	What u	ore new po	arks
wish the Owners. I unnecessar Red wolf	Corp of Fear of Stress Park bu	Land gri	alos to sidents. rather	d stop build pe	scaring properly (KS ) has can net want a he land reclass	ded
Comments ma Environmental B	y be submitted v ranch, Planning a	ria mail, email, fa and Environment ) 324-5605, <b>Em</b> a	ax or the project tal, USACE, Little ail: <u>CESWL-BSM</u> a	Rock District, P. esterPlan@usace	tention to: Dana Coburn, Cl O. Box 867, Little Rock, AR army.mil	nief, 72203.
Written con	nments must be		: http://go.usa.p nailed, faxed, or		itted by September 30, 201	4.
Age (optional)	18-29	30 - 40	41-50	51 – 64	65 and older	



Please use this form to respond to the following three questions that will be asked in this workshop. You may also use this form to provide additional comments about how you would like to see the Bull Shoals Lake Master Plan revised or on the issues that should be studied before a decision is made on Master Plan revisions.

Your Nat	ivacv A	<pre>\ct of '</pre>	1974.	5 U.S	.C. § 552	2a
Address:	<i>J</i>		- ,			
naaress.						
E-mail:						
E-IIIdii.						
How would vo	u like to see Bu	III Shoals Lak	e in 20 years	? Cles	en water	
UNSPOIL	ed Shove	INC :	2ccess +	7		/
Pretty	much 25	+15 NOU	J. No-	like	zke of the C	Derks.
movita	y pollutio	N (yom	BRANSO	U AND A	ISINSE SAES	s into
12KC	Pallotie	140	-1-11/00-		3	
Control of the Control	ull Shoals Lake	is most impo	rtant to you?	What is the l	east important to y	ou?
The second secon	portent.				ing Sefety	(ishing
UNSPOIL	led shore	live.	0 '		- 11	.1
Lesst im	portent -	More M	24112'5	12496	Camparounds	
closting		-		1 , 1	.12.	*
What changes	if any. would	vou like to se	e at the lake	Marina	is collowing	rules
				monitore.	to Keep hou	sebozls
gng Jun		11 11		1	IN ONE Part.	Noise
check o	N BOZTS	with lov	d or no	shaus	t mossier.	
Additional con					at should be studie	ed;
Buildin	Czmpgro		et ere	ents of		new not
	1 1 1 2 2 2	cess.	mote p	4.20	telle in	
Would like			1 chicken	Operatio	us Checken Sc	ov clean
water co	mplizace	15 NEEV	12 Ke.		3	
					tention to: Dana Cobur	
Environmental				sterPlan@usace	O. Box 867, Little Rock, .army.mil	, AR 72205.
	2400.42.50		: http://go.usa.	33		
Written co	omments must be				itted by September 30,	2014.
Age	18 - 29	30 – 40	41 – 50	51 – 64	65 and older	
(optional)						



Please use this form to respond to the following three questions that will be asked in this workshop. You may also use this form to provide additional comments about how you would like to see the Bull Shoals Lake Master Plan revised or on the issues that should be studied before a decision is made on Master Plan revisions.

Your Na Address	vacy A	ct of '	1974,	5 U.S	.C. § 552a
E-mail:					-1
	ou like to see B the lake will				s to begin the food chain.
What about B	ull Shoals Lake er: 1. The fi 2. Water	sheries - bo	ortant to you?	What is the land White Ri	least important to you? ver
	3. Peak d	emand electr	icity		
	s, if any, would hard to impro				awning season when possible
Additional cor	mments on the	Master Plan I	Revision or al	out issues th	at should be studied:
	Branch, Planning	and Environmen		Rock District, P.	tention to: Dana Coburn, Chief, O. Box 867, Little Rock, AR 72203. .army.mil
411			e: http://go.usa.g		
Written c	omments must be	postmarked, e-r	nailed, faxed, or	otherwise subm	itted by September 30, 2014.
Age (optional)	18 – 29	30 – 40	41 – 50	51-64	65 and older



Please use this form to respond to the following three questions that will be asked in this workshop. You may also use this form to provide additional comments about how you would like to see the Bull Shoals Lake Master Plan revised or on the issues that should be studied before a decision is made on Master Plan revisions.

Your N. Or Addres	vacy A	ct of 1	974, 5	5 U.S.	C. § 552a
E-mail:					<del>-</del> ○-
How would you	u like to see Bu	ıll Shoals Lak	e in 20 years	CKERN	WATER
Contract the second of the second	ull Shoals Lake		rtant to you?	What is the I	east important to you?
What changes,	, if any, would	you like to se	e at the lake	, Lower	normal pool back
A DOMESTIC AND STREET,	se of pool	changed		o some	at should be studied: permitted docks. Spring
	Branch, Planning	and Environmen 1) 324-5605, <b>Em</b> a	tal, USACE, Little ail: CESWL-BSMa	Rock District, PasterPlan@usace	tention to: Dana Coburn, Chief, O. Box 867, Little Rock, AR 72203.
Written co	omments must be		e: http://go.usa.g mailed, faxed, or		itted by September 30, 2014.
Age (optional)	18 - 29	30 - 40	41-50	51 – 64	65 and older



Please use this form to respond to the following three questions that will be asked in this workshop. You may also use this form to provide additional comments about how you would like to see the Bull Shoals Lake Master Plan revised or on the issues that should be studied before a decision is made on Master Plan revisions.

Your N. Dr	vacv A	ct of 1	974.	5 U.S.	C. § 552a	
Addres			· · · · ·		0.500_0	
Addres						
E-mail:						
L-man.						
How would yo						
_	CLEAN	WATER	2			_
						_
What about B	ull Shoals Lake	is most impo	rtant to you?	What is the l	east important to you?	_
						_
What change	s, if any, would	you like to se	e at the lake?	Nou	PAKE BONY	
TAKE	LAKE	BACK	TO 65	4	,	
Additional co.	mmonto on the	Master Blan F	Povision or ab	out issues th	at should be studied:	
	ot clos					
	Creek					
	2					-
	the control of the co		And the state of the control of the		tention to: Dana Coburn, Chief,	
Environmenta				Rock District, P. sterPlan@usace	O. Box 867, Little Rock, AR 7220 army mil	J3.
			: http://go.usa.g			
Written	comments must be	postmarked, e-n	nailed, faxed, or	otherwise subm	itted by September 30, 2014.	
Age	18 – 29	30 – 40	41-50	51 – 64	65 and older	
(optional)	( )				Ø	
			-			



Please use this form to respond to the following three questions that will be asked in this workshop. You may also use this form to provide additional comments about how you would like to see the Bull Shoals Lake Master Plan revised or on the issues that should be studied before a decision is made on Master Plan revisions.

Address	vacy A	ct of 1	1974,	5 U.S.	C. § 552a
How would yo	y like to see Bu	ill Shoals Lak	e in 20 years:	abou:	t the same a
that it	ull Shoals Lake Lalen' notusal	t get	over P	opulate	east important to you?
What changes	, if any, would	you like to se	e at the lake?	Reclas	ified Red Wolf
Additional con Change	ments on the	Master Plan F Wolf &	Revision or ab	out issues the	at should be studied:  a Willlife Manag
	Branch, Planning	and Environmen L) 324-5605, <b>Em</b> a	tal, USACE, Little ail: <u>CESWL-BSM</u> a	Rock District, P. esterPlan@usace	tention to: Dana Coburn, Chief, O. Box 867, Little Rock, AR 72203. .army.mil
Written co	omments must be		e: http://go.usa.g nailed, faxed, or		itted by September 30, 2014.
Age (optional)	18 – 29	30 - 40	41 - 50	51-64	65 and older



Please use this form to respond to the following three questions that will be asked in this workshop. You may also use this form to provide additional comments about how you would like to see the Bull Shoals Lake Master Plan revised or on the issues that should be studied before a decision is made on Master Plan revisions.

	acy Ac	ct of 1	974, 5	JU.S.	C. § 552a
Addr					
E-ma					
LAKE AND	SHORELIN	E MAINTA	INED IN	TT'S NAT	LD LIKE TO SEE THE KRAL STATE. ANY D WIDDLIFE IN THE
LAKEAN	DSURROUN	DINUSH	ORE ACRI	AUE	
BULL SH DZARKS	LAKES, TH	IE HIDDEN	N JEWEL IMPORTAGE	AMONGS OT GOAL	east important to you?  I THE OTHER  IS TO MAINTAIN ITS ING FUTURE
DEVELOR	MENT.				
NO CHA	NGES AN	RECLASS	IFYING !	EVELOPA FUTURE	LD LIKE TUSEE MENTS, THE PLAW HIGH DENSITY AREAS
					at should be studied:
					E RECLASSIFIED
PARK A	CCESS A	SED AN	DEVELOPE	DENTOF"	SEVERAL OTHER RED WOLF" WOULD
BE A GIZ	655 WAST	EOFTA	X DOLLAR	5 AND RU	IN THE BIG CREEK AR
	Branch, Planning	and Environmen		Rock District, P	tention to: Dana Coburn, Chief, O. Box 867, Little Rock, AR 72203.
		Website	e: http://go.usa.	gov/5hGF	
Written co	omments must be	postmarked, e-r	mailed, faxed, or	otherwise subm	itted by September 30, 2014.
Age (optional)	18-29	30 – 40	41-50	51 – 64	65 and older



Please use this form to respond to the following three questions that will be asked in this workshop. You may also use this form to provide additional comments about how you would like to see the Bull Shoals Lake Master Plan revised or on the issues that should be studied before a decision is made on Master Plan revisions.

Your Na Pri	vacy A	ct of 1	1974,	5 U.S	.C. § 552a	
E-mail:	,					
scenic v	the size	woke as	e a hor	t ma	cause . The provenent.	2
most	importas	t ton	re iva	uld be	east important to you? _ the fishing carp. property	=
Contral.	- (doldhy	tomuc	h wat	in bill	e the flood vegetation	
What changes	if any, would	you like to se he and elop th	e at the lake the b is hab	More ach eno	care given to les creek air	
individe	lal it be	plant		llow of	at should be studied:	or
	Branch, Planning a	and Environmen	tal, USACE, Little		tention to: Dana Coburn, Chiel O. Box 867, Little Rock, AR 722 .army.mil	
Written co	omments must be		e: http://go.usa. nailed, faxed, or	The second second second	itted by September 30, 2014.	
Age (optional)	18 – 29	30 – 40	41 – 50	51 - 64	65 and older	



Please use this form to respond to the following three questions that will be asked in this workshop. You may also use this form to provide additional comments about how you would like to see the Bull Shoals Lake Master Plan revised or on the issues that should be studied before a decision is made on Master Plan revisions.

Your	acy Ac	Corre	J $+$ , $J$	0.0.0	J. 3 JJZa
Addr					4.0
					2,00
E-ma		7			
				41.1.24	+ THE SAME
How would you	like to see Bul	Shoals Lake	in 20 years?	Much	SETTLE CORPS
KS 11 1	s Now.	1 000	uld LIA	£ 70	Talia will Arest
PELAX IT	5 RULES	S DN CC	111100	BRUSH	DE PERMITTED
LAKESIE	E HOME	S DR CA	FERRIS 3	HOULD	POR WANTED BURN
TO SEE.	THE LAKE	E. I AL	SO WISH	THE CO	MATE DALVE SUICE
100 1000	KS WHE	PE 111	ERE I	E FRIO	BRIARS ARE A PROP
What about Ru	III Shoals Lake is	s most impor	tant to you?	What is the le	east important to you?
1)45-	III Should Lake I				
CONTINUE	CD FNJO	YMENT	OF MY	FLOAT	THE CABIN.
EstiNA	+ Huw	TINE			
10111109	/ //				
VAZO -	CANTTH	TWE OF	ANTTH	116-	
More of	, if any, would y	ION BY	The C	DRPS &	REFL TO CREATE
FISH	TRUCTU	THE + R	URNINE	E 011. H	THE DUCKOWNERS
THAT	IN41817	HE AL	2000	1190	
Additional con	nments on the	Master Plan R	evision or ab	out issues the	at should be studied:
Addicional con	111111111111111111111111111111111111111		,		
THA	WE YOU	FOR	WELCON	UNG D	ur INTU
				- / .	1/1 1/1
AND	> THANK	You +	DR THE	ELAK	E. Il TIMS POOR
AN	INDORTA	WI PAR	TOFK	17 4/1	
Comments	may be submitted v	via mail, email, f	ax or the project	website with at	tention to: Dana Coburn, Chief,
Environmenta	Branch Planning a	and Environment	tal, USACE, Little	ROCK DISTRICT, P.	U. BOX 667, LITTLE ROCK, AR 72203.
	Fax: (501	) 324-5605, Ema	ail: CESWL-BSMa	sterPlan@usace	e.army.mil
			: http://go.usa.g		
Written o	comments must be	postmarked, e-n	nailed, faxed, or	otherwise subm	itted by September 30, 2014.
Age	18 - 29	30 - 40	41 - 50	51 – 64	65 and older
(optional)					
		_			



Priv					sses below.	
our N	acy A	ct of 1	9/4,	5 U.S.	C. § 552	2a
			,			
dres						
mail						
			. UT SALTHE S		11 10	
w would you	like to see Bu	III Shoals Lake	e in 20 years?	2 Hust	Cante of	21
Cup	Pollutate	in du	wan V	unsoler)	till din	21
1 ont le	t onefins	ere fus	he / UK)	ACC T X	my fine	
Mull	my new	+ CO VOL	ėį.			
	Table T. St.	Francis Confe		What is the le	act important to vo	1112
hat about Bul			rtant to your	Wind is the le	east important to yo	Bow
Jant 1	importa	wa	of a the	ne Con	y ly with	Un
- Nach	awner	1 interest	talled	Bush	whit co	don
rules.	Must	Mupa	10 . 10	in think	/1Dould	hus
Suping	4 14 B	n way	Courses.	is france	- CVA	
the gr	shing a	Luch	me			
	/			18-0-	7	
hat changes,	if any, would	net not	Went o	- Toler	the of the	Bou
- 17					0	0_
chere					9	
here					A - L - I d ha about a	
here	ments on the	Master Plan R	Revision or ab	out issues tha	it should be studied	1:
here	ments on the	Master Plan F	Revision or ab Privacy Act of 1974	out issues tha ,5 U.S.C. § 552a	t should be studied	i: The
here	ments on the	Master Plan R	Privacy Act of 1974	out issues that 5 U.S.C. § 552a	rise to Premi	they
here	ments on the	Master Plan F	Revision or ab Privacy Act of 1974	out issues tha 5 U.S.C. § 552a	ine to Phone	That a
here	t gun	At to Be	up. When	out issues that 5 U.S.C. § 552a Let The Telescope of the Section	rise to Premary	that all
ditional come in teles	t guns	Alto Be	niceras	ed to The Te	ise to Phone caffic We	ald eld
ditional come in les	Lepe for	of to Be	huerel	website with att	ention to: Dana Coburn	ald eld lib
ditional come in les	at glassing a granch Planning	via mail, email, f	ax or the project	website with att	ention to: Dana Coburn D. Box 867, Little Rock,	ald eld lib
ditional come in les	at glassing a granch Planning	via mail, email, f	ax or the project	website with att	ention to: Dana Coburn D. Box 867, Little Rock,	ald eld lib
Iditional com En les les acres increas it is	at glassing a granch Planning	via mail, email, f and Environmen 1) 324-5605, Email	fax or the project tal, USACE, Little	website with att Rock District, P.	ention to: Dana Coburn D. Box 867, Little Rock,	ald eld lib
Iditional come is teller as the second as th	nay be submitted saranch, Planning a Fax: (501	via mail, email, f and Environmen 1) 324-5605, Ema	fax or the project tal, USACE, Little ail: CESWL BSMa	website with att Rock District, P.ster Plan@usace.	ention to: Dana Coburn D. Box 867, Little Rock, army.mil	(Chief, AR 72203.
Iditional come is teller as a series of the comments of the commental Environmental En	nay be submitted saranch, Planning a Fax: (501	via mail, email, f and Environmen 1) 324-5605, Ema	fax or the project tal, USACE, Little ail: CESWL BSMa	website with att Rock District, P.ster Plan@usace.	ention to: Dana Coburn D. Box 867, Little Rock,	(Chief, AR 72203.
Additional come of the least of	nay be submitted a Fax: (501)	via mail, email, f and Environmen 1) 324-5605, Ema	fax or the project tal, USACE, Little ail: CESWL BSMa	website with att Rock District, P.ster Plan@usace.	ention to: Dana Coburn D. Box 867, Little Rock, army.mil	(Chief, AR 72203.
Iditional come is les les les les les les les les les le	nay be submitted saranch, Planning a Fax: (501	via mail, email, f and Environmen 1) 324-5605, Ema Website postmarked, e-r	fax or the project tal, USACE, Little ail: CESWL BSMae: http://go.usa.gmailed, faxed, or	website with att Rock District, P. ster Plan@usace. gov/5hGF otherwise submi	ention to: Dana Coburn D. Box 867, Little Rock, army.mil	(Chief, AR 72203.
Iditional complete Complete Comments mental Environmental	nay be submitted to Fax: (501)	via mail, email, f and Environmen 1) 324-5605, Ema Website postmarked, e-r	fax or the project tal, USACE, Little ail: CESWL BSMae: http://go.usa.gmailed, faxed, or	website with att Rock District, P. ster Plan@usace ov/5hGF otherwise submi	ention to: Dana Coburn  D. Box 867, Little Rock,  army.mil  tted by September 30,	Chief, AR 72203.
dditional come of the second s	nay be submitted a Fax: (501)	via mail, email, f and Environmen 1) 324-5605, Ema Website postmarked, e-r	fax or the project tal, USACE, Little ail: CESWL BSMa e: http://go.usa.gmailed, faxed, or	website with att Rock District, P. ster Plan@usace ov/5hGF otherwise submi	ention to: Dana Coburn  D. Box 867, Little Rock,  army.mil  tted by September 30,	Chief, AR 72203.



Feel free to take a	n extra form and sen	d it back by Septe	mber 30, 2014, to	USACE at the add	resses below.	
Your Na	ivacy <i>i</i>	Act of	19 <i>14</i>	4,5U	.S.C. §	552a
Address						
E-mail:						
2 1110111	, , , , ,	1	3-1	7,	1 1 1 11	
How would yo	ou like to see B	ull Shoals Lak	e in 20 years	? Nouls	like the	Meter
Mary a	ind Clean	y and	the Op	preline	The Dar	ve.
fream	tiful t	tellin	elak	e it	IS MOUT	which
Means	I MO	Renes	rught	onthe	water,	
			-0			
What shout D	ull Charle Late	le mark lines	Marie de Line	What is the		
What about B	Du Mon Flit	f - ///	for ant to you:	Mat is the	east important to y	USA 1111
me	euse le	ands) x	a de	dant-s	11/10/10	RAKO
Onark	South	nowhere	took	ar pe	NI	0
De de V	2	e M.		700000	1 6. 1	2
Delet C	MARTAN	1 9 nar	uas -6	ceause	ye go from	oneyn
genpe ti	mound	CF give	nigag	The state of	Jan Grand	acher
What changes	s, if any, would	you like to se	e at the lake	? A SPEC	SCHAP OCKO	PAROLOGICA
in word	many section	Post Hour	La Gene	Swellan.	far XUV	en lillon
The Part	A to the	4) daso	a are	y g car	CAL VIVE	Theyer
Additional cou	mmonts on the	Master Plan	Povision or al	nout issues th	at should be studie	d.
11 Soules	Lee as	7 6	Open th	e) Const	A SO AMBA	2884
			1		1	
				0	V	
	and the submittee of	.t		a constructa o cota lo co	1	Chief
	경기 가게 되어 다시 나타를 하다 하다.				tention to: Dana Coburr O. Box 867, Little Rock,	
300-00-00				asterPlan@usace		
		Website	e: http://go.usa.	gov/5hGF		
Written c	comments must be	postmarked, e-r	mailed, faxed, or	otherwise subm	itted by September 30,	2014.
Age	18 – 29	30 – 40	41-50	51 – 64	65 and older	
(optional)						



Please use this form to respond to the following three questions that will be asked in this workshop. You may also use this form to provide additional comments about how you would like to see the Bull Shoals Lake Master Plan revised or on the issues that should be studied before a decision is made on Master Plan revisions.

Privacy Act of 1974, 5 U.S.C. § 552a
E-mail:
How would you like to see Bull Shoals Lake in 20 years? Keep it the same as it is now. We are lucky to have one of the finest lakes in the state. Presently we have many roads and parks to the lake. Keep our area free of none needed parks or new roads into the lake.
What about Bull Shoals Lake is most important to you? What is the least important to you?  Keeping the lake and areas around the lake pristine and natural. It moved to this area because the lake is well managed and so Private. Least important would be more parks on the lake. Over the post couple of teams humarous roads to the lake and parks have been closed what develope new porks when welcan't manage what we have what changes, if any, would you like to see at the lake? As a land owner. I would like to keep it as it is. Bull Shoals hake is a few as it is. I don't feel we need a the Real Wolf park. There is no need for this park. We can't keep open additional comments on the Master Plan Revision or about issues that should be studied: Mast of the property that the Roposed Red Wolf Park area would develop is a cliff at the water edge.  Whost of the land isn't switable for a Park. A park road through our area is not acceptable or needed.
Comments may be submitted via mail, email, fax or the project website with attention to: Dana Coburn, Chief, Environmental Branch, Planning and Environmental, USACE, Little Rock District, P.O. Box 867, Little Rock, AR 72203.  Fax: (501) 324-5605, Email: CESWL-BSMasterPlan@usace.army.mil

Age (optional) 18-29

Feel free to take an extra form and send it back by Sent

30 - 40

41-50

Website: http://go.usa.gov/5hGF
Written comments must be postmarked, e-mailed, faxed, or otherwise submitted by September 30, 2014.

51 - 64

65 and older





Your Na	vacy A	Ct Of	1974,	5 U.S	o.C. § 552a
Address					
E-mail:					
Ago WA PLACE De 15 To		DR RATED  DE DE  DE AT  LATED  SIS MOST IMPO	THER TA	Privacy  What is the I	east important to you?
SPRING	- up A	WAUT.		Comm	ercial establishments
PROD	if any, would y	nore	WETER		- We have Too MADY
De. G KAISE PROVIS COCK	Doutd About Le INCRE CASIER	Love To T 20 Person To	See Feet 1 DWPR CCESS,	The Works	ON + MAKE OUR
Comments n	nay be submitted v Branch, Planning a	ia mail, email, fa nd Environment	ax or the project	website with at Rock District, P.	tention to: Dana Coburn, Chief, O. Box 867, Little Rock, AR 72203.
		Website	: http://go.usa.g	gov/5hGF	
Written co	mments must be p	oostmarked, e-n	nailed, faxed, or	otherwise subm	itted by September 30, 2014.
Age (optional)	18 – 29	30 – 40	41-50	51 - 64	65 and older



Please use this form to respond to the following three questions that will be asked in this workshop. You may also use this form to provide additional comments about how you would like to see the Bull Shoals Lake Master Plan revised or on the issues that should be studied before a decision is made on Master Plan revisions.

Privacy Act of 1974, 5 U.S.C. § 552a	1
Your N	
Addres	
E-mail:	
How would you like to see Bull Shoals Lake in 20 years? Recretional	
71	
What about Bull Shoals Lake is most important to you? What is the least important to you?	_
Fishing, Bigting, Docks	
What changes, if any, would you like to see at the lake? More docks	
Better gilless to docks.	
Additional comments on the Master Plan Revision or about issues that should be studied:	
Should be golf to ride glus to DOCKS	
Comments may be submitted via mail, email, fax or the project website with attention to: Dana Coburn, Chic	ef,
Environmental Branch, Planning and Environmental, USACE, Little Rock District, P.O. Box 867, Little Rock, AR 72	1203.
Fax: (501) 324-5605, Email: <a href="mailto:CESWL-BSMasterPlan@usace.army.mil">CESWL-BSMasterPlan@usace.army.mil</a> Website: http://go.usa.gov/5hGF	
Written comments must be postmarked, e-mailed, faxed, or otherwise submitted by September 30, 2014.	

41 - 50

51 - 64

65 and older

Age

(optional)

18 - 29



Please use this form to respond to the following three questions that will be asked in this workshop. You may also use this form to provide additional comments about how you would like to see the Bull Shoals Lake Master Plan revised or on the issues that should be studied before a decision is made on Master Plan revisions.

Not of 1071 FILE C S FEDO

	/acy A	CLOI	1974,	5 U.S	.C. 8 352a	
Addres						
E-mail						
	u like to see B				6 DATES	_
		ovo ver		Line m	Chance from	_
brese		Dro ber	7	K ( NO IN	Canege 11	_
-						_
					east important to you?	_
- Clea	T, CleA	R UA	1EVL -	Mess 1 (1	mportant,	_
more	develo	men!	-6-48	inapor	TAT	_
					1.	
What changes	, if any, would	you like to se	e at the lake	, New	flow level) LA	Ka
revel		AX of		NOT 69		
	BOATS			SIONT	COCK GAMAGE	_
	TIN CHAN			oves.		_
					at should be studied:	_
A110				surec .	STSIGNS	-
1 /-	emine or				our deck + sh	1
	- 75 NO		leave AS			105
			the new		evel.	
					tention to: Dana Coburn, Chief,	_
					O. Box 867, Little Rock, AR 7220	3.
	Fax: (501	) 324-5605, Em	ail: CESWL-BSMa	sterPlan@usace	.army.mil	
		Website	e: http://go.usa.g	gov/5hGF		
Written co	mments must be	postmarked, e-r	nailed, faxed, or	otherwise subm	itted by September 30, 2014.	
Age	18 – 29	30 – 40	41 – 50	51 – 64	65 and older	
(optional)	0	30-40	41-30	31-64	65 and older	
0.520 0.2240	$\bigcirc$					



Please use this form to respond to the following three questions that will be asked in this workshop. You may also use this form to provide additional comments about how you would like to see the Bull Shoals Lake Master Plan revised or on the issues that should be studied before a decision is made on Master Plan revisions.

be studied before a decision is made on Master Plan revisions.

Feel free to take an extra form and send it back by September 30, 2014, to USACE at the addresses below.

Your Na Address	ivacy <i>P</i>	ct of	1974,	5 U.S	i.C. § 552a
E-mail:					
How would yo	ou like to see Bu	Ill Shoals Lak	e in 20 years out the	2 AS C	LEAN AS IT LS MUSSIES,
What about B	ull Shoals Lake ピタル 人み火	is most impo	ortant to you?	What is the I	east important to you?
	i, if any, would touk AND get		0 /		By woodnoted
		XCEPT			at should be studied:
	Branch, Planning	and Environmen ) 324-5605, <b>Em</b>	tal, USACE, Little	e Rock District, P. esterPlan@usace	tention to: Dana Coburn, Chief, O. Box 867, Little Rock, AR 72203.
Written co	omments must be				itted by September 30, 2014.
Age (optional)	18 – 29	30 – 40	41 – 50	51 – 64	65 and older



Please use this form to respond to the following three questions that will be asked in this workshop. You may also use this form to provide additional comments about how you would like to see the Bull Shoals Lake Master Plan revised or on the issues that should be studied before a decision is made on Master Plan revisions.

VauriDri	Vacy	1 ct of	f 107	151	J.S.C. § 55	9
Your	vacy /			$+, \cup$	J.O.C. 8 JJ	4
Addre						
E-mai						
How would yo	ou like to see Bu	III Shoals Lak	e in 20 years	CleAR	WATER, NO Building	
					of the OZARKS or	
TABLE RO	ck.					
					INTAIN. COPP NUEDS	
TO MAINTAI	N OZARK IS	Le INSTER	OF DAKL	AND MARIA	VA. NOT KEPT UP TO	
PAR.					- Don't	1
- What about B	ull Shoals Lake	is most impo	rtant to you?	What is the I	east important to you? Night	if
BOATING	Fishing, SI	uimming,	CLEAN WATE	r (IMPORTI	107)	
(Being ABL	e to get to	o dock in	ThouT WA	LKING 42	5 mile on steep	
	Main. Co					1
					to walk down & up.	
					I due to POAD Being	
Shocked.					WATER due to Septic TANK	
					ke to see Ozark Is.	Le
BACK TO	full funci	LON & mo	INTAINED	The WAY	it use to Be.	
-						
					at should be studied:	
					eir dock By Vehicle,	
ATV OR UTV	1. IF NEED	Be, Charg	€ 825.00	a year for	or ZOR 3 PASSES TO AUT	
					nunity. ALLOW only.	
Vehicles, ca	er, sur, inuch,	AIVORUI	V NO CON	properly	Toget To Dock IT 15	
					tention to: Dana Coburn, Chief,	
					O. Box 867, Little Rock, AR 72203.	
z,mi omnema		) 324-5605, Ema				
		Website	: http://go.usa.g	gov/5hGF		
Written o	comments must be	postmarked, e-n	nailed, faxed, or	otherwise subm	itted by September 30, 2014.	
Age	18 – 29	30 – 40	41-50	51 – 64	65 and older	
Age (optional)	10-29	30-40	41-30	31-04	os and older	
A Language						



Please use this form to respond to the following three questions that will be asked in this workshop. You may also use this form to provide additional comments about how you would like to see the Bull Shoals Lake Master Plan revised or on the issues that should be studied before a decision is made on Master Plan revisions.

Your Na	ıvacy <i>A</i>	Ct of '	1974,	5 U.S	.C. § 552a	
Address						
E-mail:	J					
How would v	ou like to see B	ull Shools Lal	ro in 20 vones	2		
the same of the sa	ran - User	72 11			ng tomorinates	
Campan	under open -	- Wan Sitz			ba's pice & sife & plea	m,
- more u	salking trails			VAKEU, 2	~ Com largia mana.	
What about B	Bull Shoals Lake	is most impo	ortant to you?	What is the	east important to you?	_
	weed clean			Windt io the		
	veed Access	bo lave E.				
						_
			least -	sandy bouch.		
				. /		
What change	s, if any, would	you like to se	ee at the lake	?		
Stocic	BASS , Allo	in resorts	to mow a	puth down	no laws for gurets to	500
Not corgo	e his h coo	y tome a	mallwa.	line people	Just 1. K. 6 00, 10000.	_
Additional co	mments on the	Master Plan	Revision or at	out issues th	at should be studied:	
					vit seems losti	
	11					
The That	more flow a	Il go into H	itelliter - 2	The town		_
					tention to: Dana Coburn, Chief,	
Environmenta			ail: CESWL-BSMa		O. Box 867, Little Rock, AR 7220 army.mil	3.
			e: http://go.usa.g			
Written	comments must be	postmarked, e-r	mailed, faxed, or	otherwise subm	itted by September 30, 2014.	
Age	18-29	30 – 40	41-50	51 – 64	65 and older	
(optional)			0	Ø		



Please use this form to respond to the following three questions that will be asked in this workshop. You may also use this form to provide additional comments about how you would like to see the Bull Shoals Lake Master Plan revised or on the issues that should be studied before a decision is made on Master Plan revisions.

Feel free to take an extra form and send it back by September 30, 2014, to USACE at the addresses below.

va Drivocy Act of 107/

(optional)



Please use this form to respond to the following three questions that will be asked in this workshop. You may also use this form to provide additional comments about how you would like to see the Bull Shoals Lake Master Plan revised or on the issues that should be studied before a decision is made on Master Plan revisions.

Your Na Dr	vacy A	ct of	1974,	5 U.S	.C. § 552a	
E-mail:						
SEE CLEAR BEGO	IT STA	VER C	ECALL ROWDE COMM	Y THE D, SCI ERCEAL	ULD LIKE SAME. IT ENIC. FF I IZED YOU	-15 T
OF T.	TY OF HE BE	THE W ST LA IZED	ATER KES.	MAKE IF IT	east important to you?_ STHIS ONE 15 TOO 14 1 2 2 ES C	
HAU BEI	E TO	CHAN L LAK	GEZ KE TH	ITIS 1	DOES ET ELREADY Q SHERMENA	
Additional co				bout issues th	at should be studied: のルモ!	
	Branch, Planning	and Environmen 1) 324-5605, <b>Em</b>	tal, USACE, Little	e Rock District, P asterPlan@usace	tention to: Dana Coburn, Chie O. Box 867, Little Rock, AR 722 army.mil	
Written c	omments must be				itted by September 30, 2014.	
Age (optional)	18-29	30 – 40	41 – 50	51 – 64	65 and older	



Please use this form to respond to the following three questions that will be asked in this workshop. You may also use this form to provide additional comments about how you would like to see the Bull Shoals Lake Master Plan revised or on the issues that should

be studied Provided Feel free t	acy A	ct of 1	974,	5 U.S.	C. § 55	52a
Your Na			•			
Address						
71441						
E-mail:						7. 753
Control of the Control	7.6	1		11.	n) nac	25
How would you	like to see Bull	Shoals Lake	in 20 years?	dea	may Co	301/6)
All I	is pag	milina	nat)	1	francisco Com	
DEFY) U	1 0	A. A	No.	9	note 1	20
	Moneon	04000	ne goi	our s	fret	Danieles
LUT Cles	1 the	use to	respon	Albah ia tha la	act important to	vous (serge
What about Bul	Il Shoals Lake is	s most import	tant to you?	what is the le	ast important to	15
hus	been	Post.		- Or	0,01	7 .
	Topy &	spend	mon	cher to	Sig !	ause
way	190	1. nen	1 6	walk	ine pati	0-
far)	TUDECAL	g s	200	,	0,	,
What changes	if any, would y	ou like to see	at the lake?	Mater	as as	boye.
Our che	usel,	WERR	ingo, S	fells	Joseph .	they
Dagino	partel	100	y De	o Name	WIN DO	steel -
all m	eds the	Anaton Dian D	ovicion or ah	out issues the	at should be stu	ned:
Additional com	ments on the	haster Plan K	1999	Tex Con	ed suris	190
Pound	mes t	lost,	In tus	praco-	- Elle line	40 CD
DUT YUS	the May	1 Wet	Conson	10/000	at - while	* Busht
Coal o	1) some	JE WE	Exars	Eith	in 57	40
Comments n	nay be submitted v	mail, email, f	or the project	website with at	tention to: Dana Col	burn, Chief,
Environmental	Branch Planning a	ind Environment	tal, USACE, Little	Rock District, P. esterPlan@usace	U. BUX BUY, LITTLE THE	CK, AN 72203.
	Fax. (301		: http://go.usa.g			
Written co	omments must be	postmarked, e-m	nailed, faxed, or	otherwise subm	itted by September	30, 2014.
					65 and older	/
Age	18-29	30 - 40	41 - 50	51-64	65 and older	
(optional)	$\circ$	$\circ$			4	1
Lodsa	Juste	ng Da	Cl - Re	yes A	Ø	



Please use this form to respond to the following three questions that will be asked in this workshop. You may also use this form to provide additional comments about how you would like to see the Bull Shoals Lake Master Plan revised or on the issues that should be studied before a decision is made on Master Plan revisions.

Your Na	ivacy <i>F</i>	Act of	1974,	5 U.S	.C. § 552a
E-mail:					
How would yo	ou like to see B	ull Shoals La	ke in 20 years	?	
	Hopeful	LY THE	SAME	as it is	NOW IN 2014
					least important to you?
Most	Look	I IS TH	& BEAUTY	OF THE	hake + THE NATION
Sof.	LFA9	13 WWW	ATTURN IN	processi	THE LAKE HAS TO IT BITHE LAKE
Additional cor	nments on the	Master Plan	Revision or al	oout issues th	at should be studied:
Environmental	Branch, Planning a Fax: (501	and Environmen ) 324-5605, Em Website	tal, USACE, Little ail: <u>CESWL-BSM</u> e: http://go.usa.	Rock District, PasterPlan@usace gov/5hGF	
Age (optional)	18 – 29	30 – 40	41 – 50	51 – 64	itted by September 30, 2014. 65 and older



Please use this form to respond to the following three questions that will be asked in this workshop. You may also use this form to provide additional comments about how you would like to see the Bull Shoals Lake Master Plan revised or on the issues that should be studied before a decision is made on Master Plan revisions.

Your Na	vacy A	Ct of '	1974,	5 U.S	.C. § 552a
Addres					
E-mail:					
How would vo	u like to see Bu	ıll Shoals Lak	e in 20 years	,	
	- Rame a				
					east important to you?
Most is	not over	2 how all	con and	natural	the lake is, and
N 12	me over	crowded			
What aboves	if any would	vou like to se	o ot the lake		
wnat changes	s, if any, would	you like to se	e at the lake	Vone	
Market Land					
Additional cor	nments on the	Master Plan I	Revision or ab	out issues th	at should be studied:
polluter	n of our	Boster a	nd Shore	line	Pake Could cause
1	-0				
					tention to: Dana Coburn, Chief,
Environmenta			tal, USACE, Little ail: CESWL-BSMa		O. Box 867, Little Rock, AR 72203.
	1 dx. (50)		e: http://go.usa.g		
Written c	omments must be				itted by September 30, 2014.
Ann	19 20	30 – 40	41 – 50	51-64	65 and older
Age (optional)	18 - 29	30-40	41-50	51-64	63 and older



Please use this form to respond to the following three questions that will be asked in this workshop. You may also use this form to provide additional comments about how you would like to see the Bull Shoals Lake Master Plan revised or on the issues that should be studied before a decision is made on Master Plan revisions.

Your Na Address	ivacy <i>P</i>	CT OT	1974,	5 U.S	.C. § 552a
E-mail:					
2.3000		SPACES			
How would yo	ou like to see Br	ílí Shoals Lak	e in 20 years	? 15 to	st two w
					water with
	autis.				
What about B	tull Shoals Lake	is most impo	rtant to you?	What is the l	east important to you?
	en wat				
What change	s, if any, would	you like to se	e at the lake	mare	(15 h20%) mme
		7			Lors of Engineer
1 inti					moter GASTONS.
june		0			
					at should be studied:
-,					2 by Marsiel
to 659	ewell -	of chy			Hooding Bull
Short		roted'		-	fromy succe
2000	2 100	roue	2002	nis !	
Comments	may be submitted	via mail email f	av or the project	t website with at	ttention to: Dana Coburn, Chief,
					O. Box 867, Little Rock, AR 72203.
			ail: CESWL-BSMa		
		Website	e: http://go.usa.g	gov/5hGF	
Written	comments must be				nitted by September 30, 2014.
Trincell (					
Age	18 – 29	30 - 40	41 - 50	51 – 64	65 and older
(optional)					



Please use this form to respond to the following three questions that will be asked in this workshop. You may also use this form to provide additional comments about how you would like to see the Bull Shoals Lake Master Plan revised or on the issues that should be studied before a decision is made on Master Plan revisions.

Your N Pri	vacy A	ct of 1	974	5 U.S.	C. § 552a
Addres		J. J	· · · · ·		0. 3 00 <u>–</u> a
3.35. 2.36.					
E-mail					
2000					
How would yo	u like to see Bu	II Shoals Lake	in 20 years?	, preser	we the Naturo
environ	nent as	Nature	intended		
What about Br	ull Shoals Lake	is most impor	tant to you?	What is the le	ast important to you?
It is a	great Lake	e tor 1	War H.	Lake it	a wildlife room
and It y	ou have	Lies our	1 helpma	one anoth	er. Young people
2 1 21 il	duein art	to be PXE	present to	another.	form of enjoyment
other the	in day tod	ay. Bull	Shoals Lo	cho differ	is from other take
in the as	rea Becau	we it is	Not so	commer	cialized - its Great
What changes	if any would	you like to se	e at the lake?	possible	improvements to
Some o	of the exis	ting lau	nch pad	5 SINCE	the Lake level
was the	reased; :	some ar	e under	water	Now.
	,				
Additional cor	mments on the	Master Plan R	Revision or ab	out issues tha	t should be studied:
	npoluted	and clea	in		
-					
Comments	may be submitted	via mail, email, f	ax or the project	website with att	ention to: Dana Coburn, Chief,
Environmenta	Branch, Planning	and Environmen	tal, USACE, Little	Rock District, P.O. sterPlan@usace.	O. Box 867, Little Rock, AR 72203.
	Fax: (50)		e: http://go.usa.g		STITUY THE
Written	comments must be				tted by September 30, 2014.
11,110,1711.1	and the second				
Age	18 – 29	30 – 40	41-50	51-64	65 and older
(optional)	$\bigcirc$	$\bigcirc$		0	$\bigcirc$



Please use this form to respond to the following three questions that will be asked in this workshop. You may also use this form to provide additional comments about how you would like to see the Bull Shoals Lake Master Plan revised or on the issues that should be studied before a decision is made on Master Plan revisions.

Priv	acv Ac	et of 1	974 !	5US	C. § 552	
Addre	aby / ic		· , ·		0.3002	
Addre						-
2.00						
E-mai						h.,
	9	0		2 0	e lave deck ma	
How would you	like to see Bul	I Shoals Lake	in 20 years?	BULL SHOP	S LAKE NEEDS MORE	2
DEVELOPMENT	C BUSINESSES.	17 COULD	BE USED, K	ESPONSIBLY,	TO CREATE JOBS	VE 71/1
					UT OF BEING ONE	
POUREST STI	ATES IN THE	COUNTRY (	PUT POPL	KANKED 48/	SO IN WIKIPEDIA)	
CONSERVATION	I EFFORTS HE	LOVELY,	but reoru	E 6 0000 1	VEED TO BE FIRST	•
	u charle Lake i	- west langu	tant to you?	What is the le	east important to you	12
what about Bu	Datais Lake I	THE LOVE A	e A Tours	T DON T	F DONE PESPONSIL	210
DOVEL DENDI	TOUTHE OF	E COULD !	RE A HUGE	BOW TO 7	HE LOCAL ECONOM	14
WHICH WILL	CENTED OTE	THE MICH	NEEDED	TAX DOLLAR	S TO PROPERLY	,
MAINTAIN 7	HE INVES (A	AND THE PARK	S. FTC ) A	N ADDITION	TO JOBS, ETC.	
LEAST THIS	S MAY SOUND	A BIT HAN	SH BUT	FRANKLY, I	F WE WERE TO THE	K ABOU
DESTRICTING A	MESS/USE OF	AN ADEA &	BECAUSE OF	CONCERNS	OVER AN EDANGE	ERED
SPIDER OR RE	EPTILE, I WO	ULD HAVE	TO ANSWER	THAT THIS W	OUER AN EDANIG	PORTAL
What changes,	, if any, would y	ou like to se	e at the lake	no Das	15 Cours Pr OF	ALCON E
ENOUGH TOU	RISM & TAX I	OUTION GE	NEKATED 3	DANIE THE	COULD BE OPE	O. VATE
PROPERLY MA	INTAINED.	MORE / BE III	ER PUBLIC	RAMES. II	ICENTIVES FOR P	CIMIC
	TO LEASE 7				A TOTAL STATE OF	
Additional com	ments on the f	Master Plan R	levision or ab	out issues th	at should be studied:	
THERE ARE	CURRENT "P	ED ZONES"	THAT WELL	NEVER CON	MERCIALLY DEVELO	PED
FIGURE OUT	T HOW TO G	ET THEM	DEVELOPEL	. I Do b	SELLEVE, ALTHOUGH	THIS
MAY BE A	BIT OFF-TOPI	C. THAT I	POLLUTION C	ONTROL EN	TERING THE LAKE	OR
THE RIVER F	FOR THAT MATTE	R BEING	DOWN STREET	AM OF ALL	FIT) NEEDS TO E	SE
ALWAYS IN TH	E FOREFRONT	OF ANY NEW	W EFFORTS	OR CHANGES	S IT ALL TAKES M	DNEY.
Comments n	nay be submitted v	ria mail, email, fa	ax or the project	website with at	tention to: Dana Coburn,	Chief,
Environmental	Branch, Planning a	nd Environment	tal, USACE, Little	Rock District, P.	O. Box 867, Little Rock, A	R 72203.
	Fax: (501	) 324-5605, <b>Em</b> a	il: CESWL-BSM	asterPlan@usace	.army.mil	
		Website	: http://go.usa.	gov/5hGF		
Written co	omments must be p	oostmarked, e-n	nailed, faxed, or	otherwise subm	tted by September 30, 20	)14.
	40. 22	20. 40	41 50	51-64	65 and older	
Age	18 – 29	30 - 40	41-50	51-64	OJ and older	
(optional)	$\bigcirc$		W.			



Please use this form to respond to the following three questions that will be asked in this workshop. You may also use this form to provide additional comments about how you would like to see the Bull Shoals Lake Master Plan revised or on the issues that should be studied before a decision is made on Master Plan revisions.

be studied before a decision is made on Master Plan revisions. Feel free to take an extra form and send it back by September 30, 2014, to USACE at the addresses below. vacy Act of 1974, 5 U.S.C. § 552a Address E-mail: How would you like to see Bull Shoals Lake in 20 years? What about Bull Shoals Lake is most important to you? What is the least important to you? What changes, if any, would you like to see at the lake? I won Additional comments on the Master Plan Revision or about issues that should be studied: Corps of SNGNEERS could really assist + implementation of

Comments may be submitted via mail, email, fax or the project website with attention to: Dana Coburn, Chief, Environmental Branch, Planning and Environmental, USACE, Little Rock District, P.O. Box 867, Little Rock, AR 72203.

Fax: (501) 324-5605, Email: CESWL-BSMasterPlan@usace.army.mil

Website: http://go.usa.gov/5hGF

Written comments must be postmarked, e-mailed, faxed, or otherwise submitted by September 30, 2014.

Age	18-29	30 - 40	41-50	51 - 64	65 and older
(optional)				X	



Peel free to take an	vacv A	ct of 1	974	5US	C. § 552a
	vacy i		011,		3 3 3 3 2 a
Addres					
W					
E-mail:					
How would yo	u like to see Bu	II Shoals Lak	e in 20 years?	Low	lensity Mcreatic
				* * *	<u> </u>
	A Sult Leaves	¥ 10.1 - 0.0 11.1	67.00	.W . S W .u	7. 02 (100 and 120 and
What about B					east important to you?
are ima	rtant.	71 3700	2 00/11	1000	Woond
		11 - 1			
Don't	want to see	dhis t	oke co	mmercial	ized - with
- NORCES	- high	ises, i	131 Mucho	~	
What changes	s, if any, would	you like to se	e at the lake	None	
Additional cor	mments on the	Master Plan F	Revision or ab	out issues th	at should be studied:
	orlopmes			100.100.000	
	1				
			Salitan Lee		
					tention to: Dana Coburn, Chief, O. Box 867, Little Rock, AR 7220
Liviloriilonto			ail: CESWL-BSM		
			e: http://go.usa.g		
Written	comments must be	postmarked, e-r	mailed, faxed, or	otherwise subm	itted by September 30, 2014.
Age	18-29	30-40	41-50	51-64	65 and older
(optional)					



Please use this form to respond to the following three questions that will be asked in this workshop. You may also use this form to provide additional comments about how you would like to see the Bull Shoals Lake Master Plan revised or on the issues that should be studied before a decision is made on Master Plan revisions.

Feel free to take an extra form and send it back by September 30, 2014, to USACE at the addresses below. rivacy Act of 1974, 5 U.S.C. <u>§ 552</u>a Address E-mail: How would you like to see Bull Shoals Lake in 20 years? What about Bull Shoals Lake is most important to you? What is the least important to you? What changes, if any, would you like to see at the lake?_ ess Additional comments on the Master Plan Revision or about issues that should be studied: Comments may be submitted via mail, email, fax or the project website with attention to: Dana Coburn, Chief, Environmental Branch, Planning and Environmental, USACE, Little Rock District, P.O. Box 867, Little Rock, AR 72203. Fax: (501) 324-5605, Email: CESWL-BSMasterPlan@usace.army.mil Website: http://go.usa.gov/5hGF Written comments must be postmarked, e-mailed, faxed, or otherwise submitted by September 30, 2014. 65 and older 41 - 5051 - 64Age 18 - 2930 - 40(optional)



Your Nai	ıvacy	Act o	ot 197	4, 5	U.S.C	5. § 552
E-mail:	e e		Com			
How would you safe for mode	fishermen e people	ingo	mae find na find na find t + en	Stocked the The	to be in wir	thered +
What about Bu The When The la The la The la	clean l looking & Ke We wig the lo	alle Wa at it, we for	and the	comfert he family outro ml	fun us	nerias
	if any, would y System as aly the me	you like to se	e at the lake?	Lakevie of the Par	envision	rent to
Additional com Please unattend dodes to	do NOT a	Master Plan R Llow Mi that the			do not be st	udied:4
Comments n	may be submitted Branch, Planning a	via mail, email, f and Environmen ) 324-5605, <b>Em</b> a	ax or the project	website with at Rock District, P. sterPlan@usace	tention to: Dana C O. Box 867, Little	oburn, Chief, Rock, AR 72203.
Written co	omments must be				itted by Septembe	er 30, 2014.
Age (optional)	18-29	30 - 40	41 - 50	51 - 64	65 and older	



Please use this form to respond to the following three questions that will be asked in this workshop. You may also use this form to provide additional comments about how you would like to see the Bull Shoals Lake Master Plan revised or on the issues that should be studied before a decision is made on Master Plan revisions.

Feel free to take an extra form and send it back by September 30, 2014, to USACE at the addresses below.

Privacy Act of 1974, 5 U.S.C. § 552a
Address
Address
E-mail:
How would you like to see Bull Shoals Lake in 20 years? Very much as it is right now
now would you like to see bull Shouls take in 20 years:
No more approval for developments in Red Areas, if not already developed, like a Big Cedar Resort
Maintain the water quality and clarity
No big performance boats or big crusiers, too noisy and too big of wakes
Maintain the beauty of the shore line
What about Bull Shoals Lake is most important to you? What is the least important to you?
We love the peace and quiet of the lake as it is today
Least important is any further commercial develoment
What changes, if any, would you like to see at the lake?
As a property owner, would like to very selectively clear some downed and dead vegetation from the Corp land, for
fire control lanes and safety. We are concerned about our home in fire situation. This would also help in controlling
tick disease both to wild life and humans. Permits for a walking path so proprety owners can walk to lake.
Additional comments on the Master Plan Revision or about issues that should be studied:
Develope a few A.T.V. trails in already approved areas.

Comments may be submitted via mail, email, fax or the project website with attention to: Dana Coburn, Chief, Environmental Branch, Planning and Environmental, USACE, Little Rock District, P.O. Box 867, Little Rock, AR 72203.

Fax: (501) 324-5605, Email: CESWL-BSMasterPlan@usace.army.mii

Website: http://go.usa.gov/5hGF

Written comments must be postmarked, e-mailed, faxed, or otherwise submitted by September 30, 2014.



Your Na	Vacy A	Ct Of	1974	5 S	S.C. § 55	<b>2</b> a
Address	ivacy i		1011,			724
Addiess						
E-mail:						
	, (			- 1	1 3	- ( )
	u like to see Bu				as Dego	4.701
1204 50	Many	boats	Stay	ing of	od Sishin	59,5
Sine.	1			c /		
What about B	ull Shoals Lake	is most impo	rtant to you?	What is the I	east important to y	ou?
Most in	portant	is h	ow we	11 Mais	tained it i	51
	hing abo				anything	275
usign	vind and	30 ( 1,70	11 21400	13 15	wbo an	
What changes	s, if any, would	vou like to co	o at the lake	2 1/20 1/2	ster to he	charle
					s ago, keer	
tround T	he hake	Toa	Very L	on Mil	- 1 arimor	
A diditional con		Master Dies I	Davidska as at	autionus th	at about the atualia	
					at should be studie	
				4		1,
					tention to: Dana Cobur O. Box 867, Little Rock,	
Livioninenta				asterPlan@usace		711 72203.
			e: http://go.usa.			
Written c	omments must be	postmarked, e-r	mailed, faxed, or	otherwise subm	itted by September 30,	2014.
Age	18 – 29	30 – 40	41 – 50	51 – 64	65 and older	
(optional)						



Please use this form to respond to the following three questions that will be asked in this workshop. You may also use this form to provide additional comments about how you would like to see the Bull Shoals Lake Master Plan revised or on the issues that should be studied before a decision is made on Master Plan revisions.

Your Na	vacy A	ct of 1	974	5 U S	.C. § 552a
Address	racy r		,		101 3 00 <u>2</u> a
E-mail:					
L man					
How would yo	u like to see Bu	II Shoals Lak	e in 20 years	2 I WAN	T BULL SHOALS LAKE
					ONDITION. I PREFE
THE COR	RPS TO MA	INTAIN	LIMITA	NG BOAT	DOCKS.
What about B	ull Shoals Lake	is most impo	rtant to you?	What is the I	east important to you?
					IS MOST MIPORTANT.
LEAST IN	I PORTANT I	S THE G	ENERATI	DN OF I	ELECTRICITY THAT
DOES N	OT BENE	FIT OUF	2 LOCAL	AREA-	
Δ.				and the second s	IES THERE IS A
					TER'S SURFACE.
					IC DRAINAGE
Additional cor	mments on the	Master Plan F	Revision or al	out issues th	at should be studied:
					ALL THE STATE OF T
Comments	man ha auhmittad i	is mail amail f	inu or the projec	wahsita with at	tention to: Dana Cohurn, Chief
					tention to: Dana Coburn, Chief, O. Box 867, Little Rock, AR 72203.
	Fax: (501	) 324-5605, Ema	ail: CESWL-BSM	sterPlan@usace	army.mil
			e: http://go.usa.		
Written c	omments must be	postmarked, e-r	nailed, faxed, or	otherwise subm	itted by September 30, 2014.
Age	18 – 29	30 – 40	41 - 50	51-64	65 and older
(optional)				0	



was a second of the second of	ecision is made on IVIO		20 2014 4- 115	ACE at the address	es helow.	
Feel free t Priv	acy Ac	et of 1	974, 5	5 U.S.	C. § 552a	
Your Na						
Addres						
F						
E-mail:						1
	like to see Bull	Shoale Lake	in 20 years?	Clean	+ uncluttered;	
	sustem	Privacy Act of 1974, 5	U.S.C. § 552a	Keen	water chan	_
1. Sewage	- SHE STOCK	lad to	increa	se lich	ino	_
2. 11000 F	-1514 STUCI	parking	* park	activity	,7	
3. Detrer	MINING	1100	· Par th	2 mai	ings we have be	V.
-they v	reed more	activity	- F15/4	STOCKE	will bring all	wity
		7	ant to you?	What is the le	ast important to you?	
		most import	tant to you!	TPS.	ast important to you?	
* clean	liness +	1210160		an hat	6	
* EISHI	100 4 100	ATTWO	ndill de		e as they are	
100/		rease 1	raroron	a book	7	
_ por	taken C	are of				3
- 11 1	MACHAEL	+ resort	he he	noma l	n Journaments	
Help	Marines			7	Privacy Act of 1974,	5 U.S.C.
What changes	, if any, would y	ou like to see	at the lake?	Sousage	System	
+ mor		ocked.				
	0					_
						_
Additional con	nments on the M	laster Plan R	evision or ab	out issues tha	t should be studied:	- 1
Additional Con	so Keen	t alm	an Y	lour al	our piner a	beks
- 1110	se segui	. /			/	-1.
100 /	nue our	Vake!	Keep 1	+ Safe.	need fish ST	velle
- WAA		DANT F	ISHING Y	- Tolerno	ments	
prom		1	/			
Comments	may be submitted y	ia mail, email, fa	ax or the project	website with at	ention to: Dana Coburn, Chief,	
Environmenta	Branch Planning a	nd Environment	al, USACE, LITTIE	ROCK DISTITUT, F.	O. Box Bor, Little Moelly	<b>š.</b>
Environmenta	Fax: (501	324-5605, Ema	il: CESWL-BSMa	sterPlan@usace	.army.mil	
	250000		: http://go.usa.g			
Written c	comments must be p	ostmarked, e-n	nailed, faxed, or	otherwise subm	itted by September 30, 2014.	
	500 500		44 - 50	51 - 64	65 and older	
Age	18 – 29	30-40	41 - 50	51-04		
(ontional)		( )	( )			



Please use this form to respond to the following three questions that will be asked in this workshop. You may also use this form to provide additional comments about how you would like to see the Bull Shoals Lake Master Plan revised or on the issues that should be studied before a decision is made on Master Plan revisions.

Dr	NOON A	ot of 1	074	FILC	$C \in S = S = S = S = S = S = S = S = S = S$	
Your Na	vacy A		1974,	3 U.S.	.C. § 552a	
Addres						
22,400,400						
E-mail:						
						_
SAME	AS IT	5 NOW	(SEPT	EMBER 17	z, 2014) ONLY	-
			FLUCT	MATION	IN LAKE LEVEL	-
WHEN	IEVER POSS	BLE.			EXACTLY THE  BER 12, 2014) ONLY  TION IN LAKE LEVEL  It is the least important to you?  SHORE LINE  MERCIAL DEVELOPEMENT  R AND UN POLLUTED.  TING", WHICH I BECIEVE  ENTIAL AREAS AND ALONG  BOATING OR FISHING.  SSUES THAT SHOULD BE STATE  ALLOWED TO  DEMENT AND  ite with attention to: Dana Coburn, Chief, District, P.O. Box 867, Little Rock, AR 72203.  an@usace.army.mil  IGF  wise submitted by September 30, 2014.	
						_
						-
What about B	ull Shoals Lake	s most impo	rtant to you?	What is the le	east important to you?	
						t
AND						
LEAST	MPORTANT	TO ME	15 " HO	INTING"	WHICH I BECIEVE	6
TO BE	A DANGER	OUS SPOR	T IN RE.	BE BOA	TING OR FISHING.	6
What changes	s, if any, would y	ou like to se	e at the lake			-
ELIM	INATE HU	NTING	WITHIN	3,000 F	CET OF	-
					NO SHOOTINE	_
ANYU	UHERE ON C	DR NEAT	2 THE W	ATER		_
Additional con	mments on the f	Master Plan F	Revision or ab	out issues the	at should be studied:	
REMAIL	V. AS WE	LC AS	THE IM	PROVEMEN	T AND	
	EP THERE					
Comments	may be submitted v	ia mail, email, f	ax or the project	t website with at	tention to: Dana Coburn, Chief,	
	al Branch, Planning a	nd Environmen	tal, USACE, Little	Rock District, P.	O. Box 867, Little Rock, AR 72203.	
	Fax: (501	) 324-5605, Ema	ail: CESWL-BSMa	asterPlan@usace	army.mil	
		Website	: http://go.usa.g	gov/5hGF		
Written	comments must be p	oostmarked, e-r	nailed, faxed, or	otherwise subm	itted by September 30, 2014.	
Age	18 – 29	30 – 40	41-50	51-64	65 and older	
(optional)	C	0				
The state of the s		1	1	1 -1		



Please use this form to respond to the following three questions that will be asked in this workshop. You may also use this form to provide additional comments about how you would like to see the Bull Shoals Lake Master Plan revised or on the issues that should be studied before a decision is made on Master Plan revisions.

Your Na Dr Address	ivacy A	ct of	1974,	5 U.S.	.C. § 55	2a-
F						4
E-mail:						-
How would yo	ou like to see Bu	ıll Shoals Lak	e in 20 years	?		
		ame as			th more	
					a water 1	evel,
		Add no	4 boco +	nout		
most	Important	1			least important t	176.703.00
That:	I am al	ole to	Keep n	my little	2 Stell be	at dock
and be	able to	continu	e to po	pair /mo	aintain et	and lok
replac	ce it with	new IT	/when	needed,		
What changes	s, if any, would	vou like to se	e at the lake	?		
					edded to	the
Lake	like the	y did	in the	70'5. 7	He water	at the
bottom is	cold enou	gh forth	em to th	hnive.		
Additional cor	mments on the	Master Plan I	Revision or al	out issues th	at should be stu	died:
	cking rac				re	
Comments	may be submitted	via mail, email, f	ax or the projec	t website with a	ttention to: Dana Col	ourn, Chief,
	I Branch, Planning	and Environmen	tal, USACE, Little		O. Box 867, Little Ro	
		Website	e: http://go.usa.	gov/5hGF		
Written c	comments must be	postmarked, e-r	mailed, faxed, or	otherwise subn	nitted by September	30, 2014.
Age	18 – 29	30 – 40	41 – 50	51 – 64	65 and older	
(optional)						



Please use this form to respond to the following three questions that will be asked in this workshop. You may also use this form to provide additional comments about how you would like to see the Bull Shoals Lake Master Plan revised or on the issues that should be studied before a decision is made on Master Plan revisions.

Your Na	vacv A	ct of 1	974.	5 U.S.	C. § 552a
Address	<i>J</i>		,		3
E-mail:					.3.
	perty no	ull Shoals Lak cintainle commerc	e in 20 years	? More docks	private boat doc replaced or update
	ports/ Fiz				east important to you?
What changes	, if any, would	you like to se	e at the lake	Designa	ted in note zones
pennitted	to cut	dead tree	es in t	the mains	a, wente zone,
Additional cor	nments on the	Master Plan F	Revision or al	oout issues th	at should be studied:
	Branch, Planning	and Environmen	tal, USACE, Little		tention to: Dana Coburn, Chief, O. Box 867, Little Rock, AR 72203. army.mil
	0 500000		: http://go.usa.	Authorita intro	
Written o	omments must be	postmarked, e-r	nailed, faxed, or	otherwise subm	itted by September 30, 2014.
Age	18 – 29	30 – 40	41 – 50	51 – 64	65 and older
(optional)					



Please use this form to respond to the following three questions that will be asked in this workshop. You may also use this form to provide additional comments about how you would like to see the Bull Shoals Lake Master Plan revised or on the issues that should be studied before a decision is made on Master Plan revisions.

Your Nan Address:	vacy A	ct of 1	9/4,	o U.S.	C. § 552a
E-mail: .					
How would you BANKS	like to see Bull WITHOU	Shoals Lake	in 20 years?	WEL 10 CLU	L MANAGED
What about Bu	II Shoals Lake is	s most impor	tant to you?	What is the le	ast important to you?
	MARINA			RTANT	
What changes,	if any, would y しんしい 「	ou like to see	at the lake?	GROOM	IED SHORE LINE
1 4000	DEAR ALL	D FALL	EN) /RE	ES SH	out should be studied:
	BEE	DRE SD	DINGE	L001)/N	NAVIGATION
11	C				TIME LIMITS
and the state of t	may be submitted v	ria mail, email, fa and Environment ) 324-5605, <b>Em</b> a	ax or the project tal, USACE, Little ail: <u>CESWL-BSM</u> a	Rock District, P. sterPlan@usace	O. Box 867, Little Rock, AR 72203.
Maissa -	omments must be	Website	: http://go.usa.pailed, faxed, or	gov/5hGF otherwise subm	itted by September 30, 2014.
written c	omments must be	position new/ = 1	motor mode a		
Age (optional)	18 – 29	30 - 40	41 – 50	51 - 64	65 and older



Feel free to take an e	xtra form and send it	back by Septemb	er 30, 2014, to US	ACE at the address	ses below.
Your Na	vacy Ad	ct of 1	9/4, 5	0.5.0	C. § 552a
Address					60
E-mail:					
	. like to see Rull	Shoals Lake	in 20 years?	Good	accessibility to
Always 4	get boat	in the L	AKE, GC	T on the	COCK, TION CITY
Shore line	s, not beu	shy, du	e to h	igh LAKE	Levels.
What about Bu	II Shoals Lake is	s most impor	tant to you?	What is the le	ast important to you?
Masi m	anatant to	1 me 15	again	being a	BLE to gain weress
	LAKE, eith	er by p	utting Do	2+ 1n - 7	to using the dock,
again L	AKE LEVE	is com	P 17140	play her	
	A CONTRACTOR OF	ou like to se	at the lake?	Keepin	g low density areas
() 0	K	oslon No	00 0	Marks a	Inna Shorts and itesuit
TROM CI	1 1 1 1	ande his	PPORLEN	in thes	if areas. Arous Dung in
Pronom	11 to this	area. b	ut can't	when LAK	E Levels are high. Tours
					at should be studied:
	and the same of th	1.01	lave let's	Keen it	that way. Keep low dens.
Bull Sho	pals is a be	TOUE AN	ee of 5	hopeline	by Kreping it clean, free
0 1.1.	1.	sac has	e appro	accessia	ilitu. Lets make it a las
- 10	11 1 1 1 de de	- nome h	Ank the a	nd tok 1	people to want to he
0 11 0 10	is wanted la	- heine En	AMSELV DAM	ilated w	in low densing the com
A CONTRACTOR OF THE PARTY OF TH	be submitted .	in mail email f	ay or the project	website with at	tention to. Dana coburn, chief,
Environmental	Branch Planning a	nd Environmen	tal, USACE, Little	Rock District, P.	
Elivirolinie	Fax: (501	) 324-5605, Em	ail: CESWL-BSMa	sterPlan@usace	army.mil Hopfully we can ke
		Website	e: http://go.usa.g	gov/5hGF	
Written c	omments must be	postmarked, e-r	mailed, faxed, or	otherwise subm	itted by September 30, 2014.
	10 20	30 – 40	41 – 50	51 – 64	65 and older
Age	18 – 29	30-40			
(optional)					



Please use this form to respond to the following three questions that will be asked in this workshop. You may also use this form to provide additional comments about how you would like to see the Bull Shoals Lake Master Plan revised or on the issues that should be studied before a decision is made on Master Plan revisions.

our Na Pr	acy A	ct of 1	974. 5	U.S.	C. § 552a
Address					
E-mail:					
How would you ALL ARO FARCAM	WIND I AV	HING, H	AWIDENS	ITY RE	CLEAR SHORELING
What about Bu Fiらみ i N	III Shoals Lake is	s most impor	tant to you? \ FROM	What is the le	ast important to you? + BANK*
a- WYDD	, if any, would y カELECTRI がERATIN	C TO F	RETIVLE	DEPENDE	PRACTICAL USE
			17		at should be studied:
Comments Environmental	Branch Planning a	and Environment ) 324-5605, <b>Em</b> a	tal, USACE, Little ail: <u>CESWL-BSM</u> a	sterPlan@usace	tention to: Dana Coburn, Chief, O. Box 867, Little Rock, AR 72203. .army.mil
Written	omments must be		e: http://go.usa.g nailed, faxed, or		itted by September 30, 2014.
written					65 and older
Age (optional)	18 – 29	30 – 40	41-50	51 - 64	OS and older

## Bull Shoals Lake Master Plan Revision and Environmental Assessment



Please use this form to respond to the following three questions that will be asked in this workshop. You may also use this form to provide additional comments about how you would like to see the Bull Shoals Lake Master Plan revised or on the issues that should be studied before a decision is made on Master Plan revisions.

Feel free to take an extra form and send it back by September 30, 2014, to USACE at the addresses below. ivacy Act of 1974, 5 U.S.C. § 552a Address E-mail: How would you like to see Bull Shoals Lake in 20 years? What about Bull Shoals Lake is most important to you? What is the least important to you? What changes, if any, would you like to see at the lake? Additional comments on the Master Plan Revision or about issues that should be studied: SAME SHOULD BE MORE Comments may be submitted via mail, email, fax or the project website with attention to: Dana Coburn, Chief, Environmental Branch, Planning and Environmental, USACE, Little Rock District, P.O. Box 867, Little Rock, AR 72203. Fax: (501) 324-5605, Email: CESWL-BSMasterPlan@usace.army.mil Website: http://go.usa.gov/5hGF Written comments must be postmarked, e-mailed, faxed, or otherwise submitted by September 30, 2014. 65 and older 41 - 5018 - 29Age (optional)

See attached

## Bull Shoals Lake Master Plan Revision and Environmental Assessment



Please use this form to respond to the following three questions that will be asked in this workshop. You may also use this form to provide additional comments about how you would like to see the Bull Shoals Lake Master Plan revised or on the issues that should be studied before a decision is made on Master Plan revisions.

Feel free to take an extra form and send it back by September 30, 2014, to USACE at the addresses below.

Your Nam Address:	rivacy A	Act of	1974,	5 U.S	S.C. § 552a
E-mail: _					
How would yo	ou like to see Bu	ıll Shoals Lak	e in 20 years	?	
What about B	ull Shoals Lake	is most impo	rtant to you?	What is the I	east important to you?
What changes	s, if any, would	you like to se	ee at the lake	7	
Additional cor	nments on the	Master Plan I	Revision or al	oout issues th	at should be studied:
	Branch, Planning	and Environmen	tal, USACE, Little		tention to: Dana Coburn, Chief, O. Box 867, Little Rock, AR 72203.
		Website	e: http://go.usa.	gov/5hGF	
Written c	omments must be	postmarked, e-r	nailed, faxed, or	otherwise subm	itted by September 30, 2014.
Age (optional)	18-29	30 - 40	41-50	51-64	65 and older

Name: Privacy Act of 1974, 5 U.S.C. § 552a Addres E-mail: Phone:

How would you like to see Bull Shoals Lake in 20 years? Have an alternate way to cross lake with a bridge. I would like to see a state owned restaurant and hotel located close to the Dam on the east side. I would like to see the trees cleared out by the Dam on the east side of the Dam in the park where you can see the lake better and with a gazebo for parties, weddings, etc.

What about Bull Shoals Lake is most important to you? What is the least important to you? Most important-to keep lake clean and stocked. Least important-is minimum flow.

What changes, if any, would you like to see at the lake? Have poultry/pig operations treat and disclose where they put their waste/manure and make them have a treatment plant before allowing runoff into a stream. Have septics inspected if they are close to the lake.

Additional comments on the Master Plan Revision or about issues that should be studied: For a time, the Corp. office on Beaver and Tablerock Lakes would issue a permit for tree trimming on Corp. property for trees 2 inches and smaller with a permit and inspection. I wish you would consider this on Bull Shoals.

On boat dock zoning-Bull Shoals is so big-many of us are too far away to go to a marina, and a boat dock is the only choice. Getting a boat dock is too hard to achieve. Even in a boat dock zoned area, you have to have a corp. road, 200 foot distance with an elevation of 254 feet. If you have boat dock zoning, you should be able to have a dock without adding a A, B, C part to it When you add all of that up, it makes it almost impossible. If in the new master shore plan, if you are in a cove that has existing boat dock zoning and then you place that same area into a new heading as being (environmentally sensitive), it would seem that this would totally eliminate any future boat docks. It seems your goal is to force us into a marina. If the corp. does not want any more individual boat docks, they should just say so and build some on their own, a 4 or 8 stall, and let the people buy one or rent one and pay an annual fee for upkeep.

I wish that every local corp. office could have some leeway in interpreting the rules in a reasonable manor for Bull Shoals Lake instead of all decisions coming from Little Rock and/or Washington D.C. The local corp. office knows more about Bull Shoals than anyone else. Anytime there is a new master plan, it usually means there are more regulations, more power for the government and less say for the people it serves. Please keep this thought in mind when making any changes. Please write any new changes in plain English and use a diagram, if needed.

I wish we could have a public meeting every two years, where people could come and talk to the corp. over a microphone and have the corp. come and listen and respond over a microphone so that everyone can hear the questions, comments and answers from both sides. The recent workshops, were not set up that way, and I wish you would consider a change.

I think you did the people on Bull Shoals Lake a disservice by halting any shoreline management requests from 5/23/14 thru 12/31/15(release 35-14). I think you should have continued to issue requests until your new plan was in place. The people of the United States own that lake. The corp. is the caretaker.

In closing, the corp. does many good things such as providing electricity from the dams and flood control. If there were no corp. of engineers, there would be no city of New Orleans without their levies and pumps.

Thanks for letting us respond. My age group is 51 to 64.

# Bull Shoals Lake Master Plan Revision and Environmental Assessment



Please use this form to respond to the following three questions that will be asked in this workshop. You may also use this form to provide additional comments about how you would like to see the Bull Shoals Lake Master Plan revised or on the issues that should be studied before a decision is made on Master Plan revisions.

Feel free to take an extra form and send it back by September 30, 2014, to USACE at the addresses below.

Your Na Pri	vacy A	ct of 1	974,	5 U.S.	C. § 5	52a
Address			•			
11000						
E-mail:						
How would you	like to see Bull	Shoals Lake	in 20 years?	Bucc	SHOALS	WOULD
AF A B	EAUTIEN	1 - 166	ANI PI	BLIC RE	CREATIO	NAC
LAKE. TH	TAT MAIN	TAINS	AKALA	NCE AS	H FLOOR	CONTROL
AND FOW	ER GENE	RAIN	G LAKE.	DE-TE	R THAN	TOTAL.
CLEAN A	NO CLEAR	WATE	REVER			COURTY.
	BUALITY &					
What about Bu	II Shoals Lake is	most impor	tant to you?	What is the le	ast important	to you?
- MOST IM	PORTANY	15 THA	T,"IT IS	MANAGE	O TO BE	H
PUBLIC	RESOURC	E FOR	BENERA	TIBAS TO	101Me, 31	MY MS
	LOREN A		S CAN EN	JOY THE	HAKE AS	MUCH NO
WE ALL	DO TODAY		-1- (10.1	EV 17 CH	NEPATES	TO FUND
- LEAST	MPORTANT DERAL SPEA	15 451	MG MON	LUMERSTON	A IS CURFE	NT POLICY
OTHER FE	DERAL SPER	ODING.	WHICH 3 I	IN 4CR STOPP	u is core	1 00000
What changes,	, if any, would y	ou like to see	at the lake	MOKE A	TTENTION	GIVEN
TO PUBLI	C USE: B	ETTER K	AMPS, IN	14 KOUED	SIGNAGE	MOKO
CAMPING	MORE COM	MERCIAL	AOCKS,	MOREE	UPHASIS	ON
RECKEAT	TIONAL US	SE,				
Additional con	ments on the M	laster Plan R	evision or ab	out issues tha	t should be st	udied:
T KNO	W SOHE	WOULD .	SAY THA	TINCKER	ISED REC	REALIGNAL
USE WOUL	O DEBRADE	= WATER	QUALIT	y, I DON	I'T FEEL	7415 15
TRUE IF	PROPERLY	MANAG	EA. REC	REATIONA	L USE GE	NERATES
MONEY	AND IT A	LSO MAK	CES THE	LAKES	BUACITY	MORE
IMPORTE	ANT TO	THOSE	USING	IT.		
Comments r	may be submitted v	ia mail, email, fa	ax or the project	website with att	ention to: Dana C	oburn, Chief,
Environmental	Branch, Planning a	nd Environment	tal, USACE, Little	sterPlan@usace	army mil	10CK, AR 72203.
	Fax: (501)				dittry.titt	
			: http://go.usa.			- 20 2014
Written co	omments must be p	ostmarked, e-n	nailed, faxed, or	otherwise subm	tted by Septembe	er 30, 2014.
Ann	18 – 29	30 – 40	41 - 50	51-64	65 and older	
Age (optional)	16-29	30 40			$\propto$	
(optional)					X	

I AM INTERESTED IN BEING ON A FOCUS GROUP ON THIS ISSUE.

Privacy Act of 1974, 5 U.S.C. § 552a

Ĭ.

## Bull Shoals Lake Master Plan Revision and Environmental Assessment



Please use this form to respond to the following three questions that will be asked in this workshop. You may also use this form to provide additional comments about how you would like to see the Bull Shoals Lake Master Plan revised or on the issues that should be studied before a decision is made on Master Plan revisions.

. Pri	vacv A	ct of 1	1974	5 U.S.	.C. § 552a
Tour me	<i>J</i>		- ,		5 0 1 1
Address					
E-mail:					2
				1 1	a hoped for
Dr. C.	ou like to see Bu	II Shoals Lak	e in 20 years	? Uncho	anged a hope lad
tuture -					
What about P	ull Chaola Laka	is most impo	stant to you?	What is the I	east important to you?
	an clear			1	
					Shouls then at
	the other				
	will Shoals				
1 1	5. Having A	TANK TANKS	and the same of the	e lake in	and the second section of the section o
	e that th				
			1		The state of the s
What changes	, if any, would	you like to se	e at the lake?	Larger	Swim beach at
Lakeview	- boat rai	mps tait	ner away	trom Su	oim beaches,
Additional con	nments on the	Master Plan F	Revision or ab	out issues th	at should be studied:
The close	ure of P	arks,	It is und	erstood to	hat due to budget
and staff	Cing issues	that so	me parks	have to be	closed I also
					much as expected
A					cates a need for
better publ	licity about	Carps	Parks.		
				website with at	tention to: Dana Coburn, Chief,
Environmental	l Branch, Planning a	and Environmen	tal, USACE, Little	Rock District, P.	O. Box 867, Little Rock, AR 72203.
	Fax: (501	) 324-5605, Ema	ail: CESWL-BSMa	sterPlan@usace	army.mil
		Website	e: http://go.usa.g	gov/5hGF	
Written co	omments must be	postmarked, e-r	mailed, faxed, or	otherwise subm	itted by September 30, 2014.
Age	18 – 29	30 – 40	41 – 50	51 – 64	65 and older
(optional)	10-25	30-40	71 - 30	04	and black
(-passing)					



Your feedback will help shape the vision for Bull Shoals Lake in the future.



How would you like to see Bull Shoals Lake in 20 years?

SWLUSACE ARMY MIL | BY LITTLE ROCK DISTRICT

14,976 people reached

See Results

Like Comment Share

Privacy Act of 1974, 5 U.S.C. § 552a and 41 others like

Top Comments +

this.

6 shares



Write a comment.





Little Rock District, U.S. Army Corps of Engineers These are all great comments. Please make sure you fill out a comment card. You may also use this form to provide additional comments about how you would like to see the Bull Shoals Lake Master Plan revised or on the issues that should be studied before a decision is made on Master Plan revisions. Comment cards are here: http://go.usa.gov/5JcF



Little Rock District > Missions > Planning > Bull Shoals Lake Master Plan Revision

The official public website of the Little Rock District, U.S....

SWL USAGE ARMY MIL | BY LITTLE ROCK DISTRICT

Like Reply - Remove Preview - Commented on by Jay Townsend (?) - August 21 at 12:40pm

I want you to stop shutting down the long-established ampgrounds that allow convenient public access to the lake. No reason for it.

Like Reply 4 - August 19 at 9:54pm

Without you involved

Like Reply 2 - August 19 at 6:26pm vacy Act of 1974, 5 U.S.C. § 552a h Clean

Like - Reply 1 1 - August 21 at 12:51am

rivacy Act of 1974, 5 U.S.C. § 5<u>52</u>a r leave it alone its fine the way it is

Like - Reply 1 - August 20 at 9:23am

Privacy Act of 1974, 5 U.S.C. § 552a Without you involved Like Reply 2 August 19 at 6,25pm Privacy Act of 1974, 5 U.S.C. § 552a Clean Like Reply 1 August 21 at 12:51am Privacy Act of 1974, 5 U.S.C. § 552a leave it alone its fine the way it is Like Reply L August 20 at 9:23am Privacy Act of 1974, 5 U.S.C. § 552a The same as it is today! Reply 1 - August 20 at 7:27am 1974, 5 U.S.C. § 552a Quit changing lake levels... my favorite fishing holes are under water and have been for almost 2 years. Like - Reply - August 21 at 4:46pm vacy Act of 1974, 5 U.S.C. § 552a I don't about Bull Shoals but on Greers Ferry you need to let the landowners clean up the property below the white line dead trees and thorns aren't pretty . Like - Reply - August 21 at 3:44pm Privacy Act of 1974, 5 U.S.C. § 552a Propane customers!!! Like - Reply - August 21 at 3:25pm ct of 1974, 5 U.S.C. § 552a Leave the stripers outta this theyre great eatin mountain home nas grown so much the lakes are good the way they are Like Reply August 21 at 9:23am. Privacy Act of 1974, 5 U.S.C. § 552a. Left alone. Unless you figure out how to kill stripers. Like Reply August 21 at 2:14am ivacy Act of 1974, 5 U.S.C. § 552a Empty Like Reply - August 20 at 4:34pm Privacy Act of 1974, 5 U.S.C. § 552a Like everything else, less government and more nature. You guys have wasted tax dollars every year on reworked parking and boat ramps and closing and removing campgrounds. Don't develop and stop trying to fix what's not broken! Like - Reply - August 20 at 4:27pm Privacy Act of 1974, 5 U.S.C. § 552a | agree with the restaurants and night life. We do have a great restaurant on the lake now "just Jackie's." But I would love to see more. Like Reply August 20 at 1:43pm Privacy Act of 1974, 5 U.S.C. § 552a Some restaurants and night life. I would also like to have a house and dock on the lake. Like - Reply - August 20 at 12:04pm Privacy Act of 1974, 5 U.S.C. § 552a A big bass fishery. Like - Reply - August 20 at 8:21am Privacy Act of 1974, 5 U.S.C. § 552a Every day! Like - Reply - August 19 at 8:36pm Act of 1974, 5 U.S.C. § 552a Develop Like Reply August 19 at 6:01pm



From:

To: <u>CESWL-BS Master Plan</u>

Subject: [EXTERNAL] ATTN: Master Plan Revision Comments

**Date:** Monday, September 29, 2014 9:49:22 PM

Dana Coburn, Chief, Environmental Branch, USACE, Little Rock District

In 20 years I would like to see Bull Shoals Lake remain largely undeveloped. I know that some development is inevitable, but except for some more docks and some more homes the lake has not changed that much since I was a child. I think that if people want a highly developed area Table Rock Lake is right next door. Keeping Bull Shoals Lake undeveloped provides a unique recreational experience that is difficult to find and hard to beat.

I have been coming to Bull Shoals lake since I was a young child. I have made many great memories over the years. I now own property on the lake and bring my family to enjoy the paradise that it is. Bull Shoals is unique and wonderful in that it has a "wilderness" feel. It provides for an amazing recreational experience to visitors. Preserving this experience is what is most important to me. Least important to me is further development. I think that there are many resorts and parks which are in decline that could be developed to their potential before further development would be desired or required.

As far as changes, I would like to see a decrease in the land zoned for high density recreation, and more land zoned for environmentally sensitive area or low density recreation. Specifically, I would like to see MUSIC CREEK PARK - FUTURE changed to an environmentally sensitive area. This is a remote and difficult area to get to by land, and I know that people who live in this area would like to see the option for development of MUSIC CREEK PARK removed. I think that there are plenty of other areas nearby that are also currently zoned high density recreation that would provide for easier access for people to enjoy the lake.

In conclusion, I love Bull Shoals lake because of the memories I have created with friends and family over the years. I hope that the new master plan allows this unique experience to be enjoyed by future generations. Thank you for the opportunity to voice my opinion.

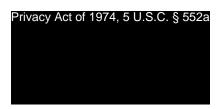


From:

To: CESWL-BS Master Plan

Subject: [EXTERNAL] Bull Shoals Lake Master Plan Revision

**Date:** Monday, September 29, 2014 7:47:55 PM



After 20 years I would like to see Bull Shoals Lake as Clean and Pristine as it is now.

Clean and clear water is of most importance to me but everything about Bull Shoals Lake is important.

The one change that I would make is to create a ATV Trail Fee so that an ATV could reach all

Docks. We have a four slip dock in which two of the owners because of the terrain and climb

do not go to their dock. All four of the owners have a fear of an accident and there being no easy access to the dock or any dock near by. I personally have young grandchildren. It is very difficult to

get them to the dock. In 5 to 10 years it will be difficult for me to get to the dock. With a trail fee and regulations on how the trail would be maintained, access could be made safer and easier for all the owners and their friends and family.

I am located near the music creek park area in old plan. This area could be converted to WILDLIFE MANAGEMENT AREA or LOW DENSITY RECREATION. Because of funding it is hard for the Corp.

to maintain what parks we already have.

Thank you for this opportunity to express our opinion about the lake we love.

ivacy Act of 1974, 5 U.S.C. § 552a From: CESWL-BS Master Plan To: Subject: [EXTERNAL] Bull Shoals master plan comments Friday, August 29, 2014 2:58:28 PM Date: Dana Coburn, Chief **Environmental Branch** CESWL-BSMasterPlan@usace.army.mil August 29, 2014 Dear Ms. Coburn: I enjoyed meeting you at the public meeting in Theodosia. In addition to my previous comments submitted at that meeting, I have two additional comments. Comment 1. Federally endangered bat species from Tumbling Creek Cave forage heavily over the riparian corridor lands along the Big Creek Arm of Bull Shoals. In view of this use I recommend that all ACE lands in this area be classified as "Environmentally Sensitive". Comment 2. ACE lands on the west side of Big Creek from approximately the mouth of Hampton Hollow downstream to a point about 1,200 feet downstream of the Highway U bridge over Big Creek overlie the spring system that drains Tumbling Creek Cave. These lands are also immediately adjacent to designated Critical Habitat for the federally endangered Tumbling Creek Cavesnail (Antrobia culveri). These lands should be managed in such a manner as to recognize that they provide presumptive habitat for the Cavesnail. Thank you.

Sincerely,

Privacy Act of 1974, 5 U.S.C. § 552a	

From:

To: CESWL-BS Master Plan

Subject:[EXTERNAL] Bull shoals master planDate:Monday, August 25, 2014 10:05:41 AM

I apologize for not using the form but I was unable to print it or edit it to send. My name is and I live My family and I have been using Bull Shoals Lake for recreation as long as I can remember. I like the lake as it is with the exception of the closing of campgrounds. Yes resorts are nice and I know they contribute to the local economy but there are many low income families in these areas that can't afford to stay in a resort and camping is their only vacation. We use the lake year round. My husband and sons fish fall, winter and spring. In the summer we swim, ski, and tube and just enjoy boating. We do not want to see the kind of commercialization that has taken place on Table Rock and Lake of the Ozarks. We want the lake to be available to our grandchildren to use when they have children.

Thank you,



From: Privacy Act of 1974, 5 U.S.C. \$

To: CESWL-BS Master Plan

Subject: [EXTERNAL] Bull Shoals Master Plan Revision

Date: Monday, September 29, 2014 8:46:23 PM

Ms. Coburn:

Pertaining to the guestions listed on the Master Plan our responses are as follows:



Our primary interests are with specific Army Corp camp grounds, namely Beaver Creek Marina. Campers were led to believe that a year ago a number of improvements were going to be made to this area. We were disappointed to learn of the minor improvements that occurred. A 50 amp service option at ALL campsites is strongly encouraged. This would allow larger campers to have a better selection. Currently, the 50 amp service sites are located in an area that is difficult for larger campers to enter, exit and turn around. Doesn't seem feasible to install 50 amp service to sites that only small campers can utilize. Smaller campers don't typically have dual AC units in which they would need 50 amp service for.

In addition, due to the proximity of camp sites to the bathroom it would be helpful to install another air conditioned, 4-stall family bathroom on the lower road. I would think this would be a marketing strategy and assist in generating more revenue for this campground. During holidays and summer months, 4 bathrooms for a sold out campground of this size is not practical.

A clearly marked swim area for families and children away from the boat launch is much needed. It has become a safety issue since the best access for swimming is at the boat launch. No swimming signs are being ignored simply because it is easier for families to keep track of their little ones in this clearly visible area. Marketing more family friendly amenities will encourage more quality, loyal customers.

The mowing service schedule should be adjusted prior to high volume dates. Obviously, holidays attract more customers. It would be helpful to all campers, tent campers especially, if the grounds were maintained prior to their stay. This would also assist in preventing unwanted guests (wildlife) and bugs from taking over. I have witnessed a number of campers, myself included, mowing their own campsite for the reason previously mentioned.

A decent Dock store or café would also attract more customers. Specifically one that was supervised and maintained in a consistent way that people could rely on that service. Rarely do we purchase fuel at the current dock store simply for the fact that management is never on site.

Finally, better management of lake levels. As lake levels rise and fall, management of the docks at access points are preferred.

Should the Army corp ever consider to privatize Beaver Creek marina or consider leasing campsites to individuals a number of regular campers would be very interested.

Thank you for the opportunity to provide my suggestions/input.

Sincerely,

Privacy Act of 1974, 5 U.S.C. § 552a

 From:
 Privacy Act of 1974, 5 U.S.C. § 552a

 To:
 CESWL-BS Master Plan

Subject: [EXTERNAL] Bull Shoals Master Plan Update Comments

Date: Thursday, September 25, 2014 12:58:56 PM

Dana Coburn,
Chief, Environmental Branch,
USACE, Little Rock District,
P.O. Box 867, Little Rock, AR 72203
CESWL-BSMasterPlan@usace.army.mil < mailto:CESWL-BSMasterPlan@usace.army.mil >

I appreciate the opportunity to comment on the update to the Bull Shoals Lake master plan. Although I have not personally used the lake as a recreational area, because Privacy Act of 1974, 5 U.S.C. § 552a Privacy Act of 1974, 5 U.S.C. § 552a we often are asked about various recreational facilities and things to do in Arkansas by guests and others seeking information on the regional attractions. I am a strong Privacy Act of 1974, 5 U.S.C. § 552a focused on preserving Arkansas' surface and ground water quality. I am also extremely concerned about the ongoing depletion of our aquifers in eastern and southern Arkansas with essentially no plan to protect or replenish this critical water resource. Springs and storm water are of coursed the source for our surface waters and, replenishment of our aquifers. Bull Shoals represents much more than a means for controlling flood waters and power generation. It also presents a great recreational opportunity for the public and a source of high quality drinking water for municipal water systems.

With regard to Bull Shoals Lake and the update to the Master Plan, I believe there is a balance which can be struck between conserving the majority of the existing and pristine environment which currently surrounds Bull Shoals Lake, protecting the lakes water quality and its sources and, increased opportunities for development of the lands within COE control. Protecting the natural environment which provides necessary filtering of stormwater runoff and wildlife habitat is extremely important to the long term health of the lake, wildlife and the esthetic beauty of the area for future generations. I also believe the lake use for public recreation has been underutilized as a resource for Arkansans and the Nation. Obviously recreational development will necessarily include not only campgrounds and swimming beaches, but requires other commercial facilities such as short term rental units, boat launching ramps, boat docks and fuel stations for marine vessels.

I firmly believes we as a Nation and a State need to protect our forests, wildlife and waters from the rape which has and continues to be common across the U.S.. However, I also believe that business, industry and environmentalists can work together to reach solutions that protect the environment and allow business to prosper. Practices such as clear-cutting which is apparently the timber industry standard and pollution of our waters by industry, developers, ranchers and farmers must be curtailed. Bull Shoals Lake is not immune from the pollution which results from the lack of adequate land protection practices. The COE and State Environmental Protection Agencies have often failed in their missions to protect the surface waters of our Nation as evidenced by the declining surface water quality across Arkansas.

I feel it is extremely important that the Bull Shoals Master Plan update address the specific regional issues which are causing the decline in the water quality of the lake and streams which feed the lake. Also, I feel it is critical that this Master Plan concurrently address the issue of septic, other waste treatment system pollution and stormwater borne chemical contaminants from other operations which affects the lake water quality.

High levels of turbidity result from erosion due to the destruction of reparian buffers along waterways, clear cutting of timber and the failure of developers to provide or maintain stormwater pollution prevention devices and State/County road maintenance crews to follow best management practices when repairing unimproved roadways are all contributors to deteriorating water quality. Also, excess nutrients from stormwater borne fertilizers from farmland, failed private septic systems near waterways, permitted livestock access to waterways are big contributors to our deteriorating water quality. And, of course stormwater also carries pollutants from city and development paved surfaces. I believe the COE

not only shares in the responsibility to protect our waters but should be proactive in assuring our constructed lakes are also protected from the sources of pollution above.

So I offer the following suggestions relative to the Bullshoals Master Plan update:

I agree with many others in the surrounding lake region that Bull Shoals Lake and its surrounding area are an underutilized Arkansas resource. I would propose consideration being given to designating two or three additional areas of shoreline with an appropriate supporting area of land surrounding this shoreline for further "recreational development such as campgrounds, RV parking, daytime picnic and swimming areas. These areas should be spaced relatively the same distance apart from one another and opened such that the public access to the lake and recreationally related supporting businesses such as boat rentals, marine fuel, campgrounds is increased. Hotels, motels, RV parks and private campgrounds with supporting restaurants and other businesses should be encouraged on privately held lands above the lake. I believe this would draw both National and Arkansas visitors which would help the local economy by providing jobs and the expanded service businesses which could provide additional opportunities to grow the local population. I feel that in conjunction with these large resorts, the tourist draw would ultimately increase the number of surrounding business that would include home (private and rental units) and other construction necessary to support this tourist and local services population. It of course would be critical that during construction and afterward the lake is well protected from pollutants.

I believe some additional shoreline development can be accomplished without endangering the overall surrounding environment and water quality only if other COE controlled lands around the lake are permanently set aside as nature reserves and, if coupled with regulations and local ordinances enacted to support green building and proper waste disposal could actually improve the lakes overall water quality. Hiking trails, riding stables, boat rentals, swimming areas and fishing opportunities would certainly grow as Bull Shoals began to draw more visitors.

Coupled with this increased development, I believe that the areas dedicated to wildlife habitat, forested and grass lands should be permanently established, including water surface and shoreline areas for waterfowl migration, breeding and fish spawning. This may mean closing off some shoreline and cove areas to the public, but I believe would be in the best long term interest of preserving the pristine and natural settings surrounding the lake while preserving the esthetic and pristine nature of the lake.

This master plan update must not be taken lightly and I feel it is extremely important that the general public, government, conservation and environmental groups come together to address issues and differences which arise as a result of the inputs the COE will be receiving. The plan update will likely require multiple reviews if it is to be effective and must not be dominated by one group.

I thank you for the opportunity to comment and sincerely hope my suggestions are found constructive.



 From:
 Privacy Act of 1974, 5 U.S.C. § 552a

 To:
 CESWL-BS Master Plan

Subject:[EXTERNAL] Bull Shoals Master PlanDate:Friday, August 29, 2014 5:18:12 PM

Hello,

are in Privacy Act of 1974, 5 U.S.C. § 552a Bull Shoals Lake. What has attracted us to Bull Shoals is the peaceful water that people like to enjoy without the issues of over crowding. From being on Table Rock we believe that the added pollution, noise, building etc would bring the same element to the lake. The prestine waters of Bull Shoals is like none other in the area. Though the added advertisement would somewhat benefit our resort, mom and pop run resorts, as seen on Indian Point at Table Rock, sit in the shadows of the condiminiums and struggle for guests. Once the lake is opened for more docks and building, the peaceful element will soon be gone. Its nice to be in the Ozarks, on a lake, and still have that being in the "Wilderness" feeling without parties, big boats, rough waters, etc. People ran from Lake of the Ozarks to Table Rock. Now they're running from Table Rock to Stockton Lake and Bull Shoals. I think that these are the signs of what NOT to do. There are small resorts on Lake of the Ozarks that the owners are having a hard time giving away. Take a look at a satalite pic of Lake of the Ozarks and Indian Point. I don't think you want your shoreline to be wall to wall docks..........I sure don't.

Thanks for your time and hope to be down there soon!



From:

To: <u>CESWL-BS Master Plan</u>

Subject: [EXTERNAL] Comments on Bull Shoals Master Plan

**Date:** Friday, August 29, 2014 2:27:35 PM

#### Sir:

For the most part, I would not like to see any changes to the way Bull Shoals Lake is managed with the exceptions below:

- 1. No additional restrictions of any type.
- 2. Removal of all gates and barriers restricting the access to the lake for the poorer people unable to afford marinas and pay to park areas. The argument that erosion will take place is a smoke screen to hide the increase in government control of people and their activities.
- 3. Reversal of policies designed to funnel lake access to just a few locations.

What is most important to me is that we, the people, are allowed to use our lakes and streams. What is least important to me is well manicured public access areas.



From:

Privacy Act of 1974, 5 U.S.C. § 55

CESWL-BS Master Plan

Subject: [EXTERNAL] Comments regarding Scoping Activity for Revised Bull Shoals Master Plan

**Date:** Wednesday, August 13, 2014 11:05:56 AM

Thank you for the opportunity to submit comments during the Scoping phase of the Bull Shoals Master Plan revision.

The questions you have raised in your comment sheet are somewhat tangential to my primary concern...

#### Primary Concern

Bull Shoals Lake is located in a primarily rural area. It is an important driver of economic activity since agricultural and mineral extraction interests are now secondary. The local communities have now become enclaves for older (senior) residents. The younger residents in the communities with children face the prospect of watching the best and brightest of those children move away for job/career reasons. One of the management goals should be the creation of industries or opportunities for economic expansion in areas not related to senior focused service industries such as food service, medical care or care giving. Only with a vibrant and growing local economy can families grow and watch their children become contributing members of the local economy.

I believe that a management goal should be supporting an economic environment that would sustain multiple-generation family units from birth to latter years.

#### 20 Year View

My view of the lake in 20 years is more 'developed'. The resort paradigm of the past is no longer viable. Most likely what is needed are changes that focus on individual ownership and the associated activity which will improve the economic activity in this area.

#### Importance of Bull Shoals

The fact of the lake and its views and recreation are important. Of equal importance is the consequence of the current regional economic isolation.

#### Changes in lake

Recognize that local economic activity is focused on better opportunities and expanded use and appreciation of the lake values and associated environs. Keeping a 97 mile long lake in a state of isolation and regulatory restriction penalizes the local community and its residents.

From:

To:

CESWL-BS Master Plan

Subject: [EXTERNAL] Lake Use Master Plan

Date: Tuesday, August 26, 2014 12:02:20 PM

Q. How would I like to see Bull Shoals Lake in 20 years?

A. If possible, I would prefer it to return to the more primitive state it was in its early days. That would mean fewer private docks.

Q. What is most and least important?

A. Water quality is most important. Least would be availabity for expanding commercial enterprises.

Q. What changes would I like to see?

- A. 1. A restriction on additional private docks and a more stringent assessment on docks that remain in disrepair.
- 2. Improve or add to the launch areas so people would no longer launch from the gravel shores. A perfect example of this is at Buck Creek Park where the only usable launch at the present lake level is a one lane launch with the courtesy ramp occupying the second lane. The west ramp is too flat for safe launching but just west of that ramp is an area with a slope ideal for launching at most lake levels but is all gravel. Also, a 5 or 6 lanes launch would easily fit in this location. Has no one ever looked at this alternative spot? Perhaps consideration should be given to having someone function to reevaluate the possible launch areas in the parks.
  - 3. I believe the recreational aspects, particularly the fishery industry, should be given serious consideration. I've seen the lake level drawn down at a time when the fish's spawning beds were left without water, thus killing untold numbers of fish. Also, it would be a dream for the Corps and Game & Fish to work co-operatively in reducing the number of carp and gar. The carp, alone, cause the death of millions of Bass and Crappie every year by

eating all the eggs in the spawning nests. This was a problem in Lake

Carlyle in Illinois until the state allowed a controlled netting of the carp with the result that it brought back the major game fish. I know there is a vast difference between the features of the two lakes but a partial solution is possible if the powers that be will only ask.

4. Additional comments.....

My wife and I owned and operated the and I owned and operated the and during that time, we had a good working relationship with the Corps but it was explained to us by in the Little Rock office at the time we first bought the dock that our agreement with the Corps stipulated, for our business protection, that no one was allowed to establish a commercial slip rental business within 6 shore miles of our marina. However, in the early 90's, the

Corps allowed Lakewoods Resort to put in covered dock slips for their guest who paid an additional \$5.00 above their room rate for the slips. We paid a percentage of our gross income as part of our concessionaire's agreement to

the Corps while the resort paid nothing from their rental income. I saw this as a flagrant disregard for one of your concessionaires. When did the rules change? This was a shame on you!!

I am 74 years old

From:

To: <u>CESWL-BS Master Plan</u>

Subject: [EXTERNAL] land use plan Bull Shoals - page 1

Date: Monday, September 29, 2014 9:09:52 AM

Hi - I am writing so you will have my input regarding your future plans for Bull Shoals Lake. The following are my concerns and thoughts based perhaps on common sense, life experiences, and property rights. I realize that this is long, but each section does have a valid point or observation. For you information I am not anti corp and I had given in years past the corp of engineers rep verbal access to walk my land so he could check the corp property that runs along my lake property near Fayetteville, AR. This was done as a friendly gesture on my part - as in letting someone visit you.

As you read this - think on what government rights are and what peoples rights are. Sometimes a group gets thinking in the mind set that what is yours is theirs.

Think of fracking - a gas resource - but how would you view it if it was under your land? My daugher had to go to the fracking fields and was told my a landowner that a big gas company offered them an x amount of money for their fracking easments(rights). They then told them that if they did not sign the agreement within x amount of days then they would take them to court and that they would win because really they had no rights. I told her that was an example of big business behind big money.

Common sense tells me that you do need a dam, there will be population shifts in case of long droughts, fracking is necessary (but more studies of environmental impact is needed) and you don't send Arkansas water to Texas so they can grow corn crops to fuel cars. ha

#### Life experience part:

Years ago a group asked my father for an easement so they could use a strip of his land so they could measure a water meter along the wet/dry river behind his house. I was surprised when he said no. They wanted something in writing recorded. My father had a nice driveway/parking area where they could easily park their truck. It wasn't an issue of them crossing his land to get to the river - the river had plenty of places for access a few feet away from where they wanted the access, they had in the past walked on my fathers property to get to the river, they just wanted a place to park. There were places to park, just across the street. Easy access and parking aside, they wanted easement. My father then explained to me how EASEMENTS are FOREVER, and I realized that he was protecting his future use of the land. His past experience also included power companies putting lines across the middle of his property instead long fence lines - I've even had phone companies run lines without my easement consent.

Over the years I have seen where local, county, federal and utility companies come into an area and bulldoze a person's rights. The terms "good for the growth" are used. Some are used more for personal gain - "friends of friends". Some examples are when a city decides it wants to place "nicer" growth along an older established seaside village. You take out the smaller homes and put in resorts. My thoughts are mixed on this. Marietta, GA has reclaimed a poor section where most of the homes are rentals. As the tenants leases are up they are not renewed, the house torn down, and new homes put up and sold to wealthy folks. If I was an owner of one of the homes I would be happy unless they forced me to sell when the market was low, as a tenant it would cause undo hardship with the added cost of moving expenses to find other low cost housing.

I believe government (county and federal) needs to offer funding for growth. I understand your need to do a updated land use plan for future growth so you can get funding. However while watching the video I noticed some wording which overflowed your plans onto my private property. It stated in the video that some of these programs were not used along our lake, but it concerns me and raised some questions.

What if I keep my oak trees on my lake property and then you decide that the current deer population needs my oak trees? If you see my home, I am the one person in our GA neighborhood that has keep their trees. This is where things get dicey. I feel I have the right to do whatever I want with my oak trees - it is on my land. I plan to move out to the lake one day - my family has been in the area before the Civil War. My family and relatives have fought in American Wars to protect their rights and future generations rights along with YOUR rights. Now if my tree falls on your land (corp property) You have the right to ask me to remove it. If deer are an endangered species than I am open minded.

So where is the balance? I grew up during the time when the Buffalo River National Park developed. We lost our swing on our tree because of Park rules. I can live with that, it makes me sad though. Recently they say we can't jump off the bluffs along the lake. I know a good jumping bluff that my future grandkids will not be able to have the thrill of. That makes me sad. I recently camped at a state park with a nice lake in GA - you could fish, motor and canoe on the lake - BUT you could only swim in their beach area. So who made that stupid rule? Again things get dicey. My wants may not be your wants and visa versa.

Sorry I have to go here - will continue with part 2 later. It would be great with talking face to face - so much is lost in text.

From: Privacy Act of 1974, 5 U.S.C.

To: CESWL-BS Master Plan

Subject: [EXTERNAL] Master Plan Revision

Date: Wednesday, August 27, 2014 9:27:57 AM

Q: How would you like to see Bull Shoals in 20 years?

A: With no more private docks than it has now-even fewer if those here are not maintained well. I feel the public boat docks should be given the ability to grow as needed to accommodate the increase in boat owners. I do think there should be more public boat launches established so people don't use the shore lines to launch.

Q:What about Bull Shoals is most important to you?

A: The water quality and asthetic natural beauty. The maintaining of the fish population and habitat would score a very close 2nd. This means getting rid of the large number of carp, gar and now ZEBRA Mussels!! I would also like to see the established Corps Parks remain open for longer periods of time. No need to build new ones because the old ones are not being used to their potential.

Q: What is the least important? That's a hard question for me to answer because it seems to me the things that are most important all inter-relate. One action reflects on another, so all in all, everything is important.

Q: What changes, if any, would you like to see at the lake?

A: 1) Fewer or no Professional bass tournaments. Putting money on chatching fish changes the personalities of most of the people participating. They get really rude. It also opens up the lake to foreign species such as the zebra mussels which now coat the bottom of this mid-lake section.

- 2) Consideration of the fish spawns.
- 3) All septic tanks be in code with water quality.

Additional Comments: No foreign species of plants , fish, etc. should be introduced or maintained. For instance: Strippers. It seems to me that every time there is a "stocking" of strippers, the crappie and bass populations drop off.

I am 70 years old. We have been a part of Bull Shoals since 1981 when we purchased the The complexion of the waters and shore line have changed greatly in that time - not for the better. Thank you for the opportunity to "sound off".

From:

To: CESWL-BS Master Plan

Subject: [EXTERNAL] Master Plan Survey

Date: Monday, September 29, 2014 8:41:23 PM



Camp at TUCKER HOLLOW around 10 times a year.

#### Lake in 20 years:

Pretty much the same. Anything to do for water quality and better fishing.

#### What I like most:

Low level of traffic, clean water, fishing, beauty of lake, not houses everywhere.

#### What I like least:

Snakes, ha, debris in lake when lake has risen, and the awful water tower.

#### Changes:

Would love to have hiking trails! Wildlife management is always great. Love the eagles.

More low level density areas for availability for boat docks for residents.

Do not need any more high density areas.

Would like recreation areas maintained, open longer, full hookup would be great.

Thank you for allowing us to be apart of this revision for the lake I love. Plans are to move to lake as soon as we can.



Sent from my iPad

From: Privacy Act of 1974,

To: <u>CESWL-BS Master Plan</u>
Subject: [EXTERNAL] Master Plan

Date: Monday, September 29, 2014 2:53:02 PM

Dear Ms. Coburn,

Twenty years ago we bought our property, we required two things we wanted several acres and we wanted a dock approved cove. We found what we wanted and were willing to pay extra for it. We feel that it is very unfair that we will loose our right to put in a dock because of the new Master Plan. It will hurt us financially and I believe it is morally wrong under the Grandfather laws of this country.

We believe that it is only fair that we retain our dock approved cove and our right to a path to have access to it. The property is surrounded on three sides by the lake we own sixty eight acres, with the new zone it will virtually make the lake inaccessible to us.

I hope you will take this into consideration, before the final decision is made.

Thank you for your time



Our property is located on Privacy Act of 1974, 5 U.S.C. § 552a(b)

 From:
 Privacy Act of 1974, 5 U.S.C. § 5522(b)

 To:
 CESWL-BS Master Plan

 Subject:
 [EXTERNAL] My suggestion

 Date:
 Friday, August 22, 2014 9:43:45 AM

I moved here in 1998 and have seen some very damaging things happen to this lake since then. The biggest is the runoff of septic systems into the lake, which is most obvious in the winter after the vegetation has died off. This lake was crystal clear from early winter up until late Aug or Sept know it is green with slim almost all year round. It won't be long until this lake will be like the Lake of the Ozarks. Unfit to swim in.

The second problem that needs to be fix is the rules the Corp. lay down. Rules are good. We need them to keep things on an equal playing field, so to speak. The problem is that doesn't happen. The Corp. lay out a rule and give people the time needed to fix there violation then turn around and either give out extensions or does nothing to those who are still violating the rules. Example boat dock's. Resorts have had plenty of time to replace there flotation devises and are obviously not going do do so. You make idle threats and they ignore them. Rules that are not backup with consequences have no meaning. You seem to have two separate set of rule. One for the average person who has a dock and one for the resorts who ignore your rules. You even have a rule that the average person ignores. The one that say's you cannot have more than a two slip dock unless it is a community dock. There is one in Howard Creek that has been there since before I moved here and has been threaten many times and nothing has been done. This is a 8 boat dock slit that is owned by one person and doesn't even have a boat in it most of the time. It still has the Styrofoam floatation devices. I wonder how he got the permit in the first place? So you see what I am getting at all the work you are planning to do will have no meaning if you don't enforce the Corp. own rules in a timely manor.

Third why are you spending the money to put ponds in for deer to drink when there is a lake so close? This is a very poor use of taxpayers money. Now I understand that the Corp. is putting in feed plots of the deer? I hope this is false. Please tell me that it isn't true. The locals feed the deer and the population is booming. No need for feed plot's.

Please don't do the corporate bailout thing when it comes the resorts. I have heard how tuff it is to run a resort from so many of them that it makes me sick. They drive around in new cars and go to Wal Mart and spend there profits instead of putting it back into the business as any good business man would do. Besides the resorts have already received there bailout in a form of water bailout by HUD.

Thank You Privacy Act of 1974, 5 U.S.C. § 552a(b)

### Bull Shoals Lake Master Plan Revision and Environmental Assessment



Please use this form to respond to the following three questions that will be asked in this workshop. You may also use this form to provide additional comments about how you would like to see the Bull Shoals Lake Master Plan revised or on the issues that should be studied before a decision is made on Master Plan revisions.

Feel free to take an extra form and send it back by September 30, 2014, to USACE at the addresses below.

Your Name/Orga Address: _Privacy Address	anization: ct of 1974, 5 U.S.C. § :	Privacy 552a(b)	Act of	1974, 5	U.S.C. § 552	a(b)
E-mail: $\underline{\mathcal{I}}$						
How would you I as it is a some what want this	t protec	lite the	e way t	hat I for	much the so oundry. I would reas of Lake of	
What about Bull	Shoals Lake	is most impo	rtant to you?	What is the le	east important to you?	
The war	her clarit	y for bo	atins and	swimmi.	s is important	1 me
What changes, if	fany, would	you like to se	e at the lake	Possibi	y to improve s	some
What are					et should be studied:_	ie
Environmental Br	anch, Planning a Fax: (501	and Environment ) 324-5605, Ema Website	tal, USACE, Little ail: <u>CESWL-BSMa</u> :: http://go.usa.p	Rock District, P. esterPlan@usace gov/5hGF	ention to: Dana Coburn, Ch D. Box 867, Little Rock, AR 7 army.mil tted by September 30, 2014	72203.
Age (optional)	18 - 29	30 - 40	41-50	51 - 64	65 and older	

# Bull Shoals Lake Master Plan Revision and Environmental Assessment



Please use this form to respond to the following three questions that will be asked in this workshop. You may also use this form to provide additional comments about how you would like to see the Bull Shoals Lake Master Plan revised or on the issues that should be studied before a decision is made on Master Plan revisions.

Feel free to take o	an extra form and send	d it back by Septer	mber 30, 2014, to L	JSACE at the addi	resses below.	
Your N						
Addres						
Addi C						
E-mail						
How would y	ou like to see Bu	ıll Shoals Lak	ce in 20 years?	· Malu	sagurage. Las	5
RECERGE	med. Ac	Ediana	Saera V	ation	& up grade	<b>D</b>
tocas	2 parian	- ense			1 0 1	Cupi
cases	(					
				- The state of the		
What about E	Bull Shoals Lake	is most impo	ortant to you?	What is the	east important to you	?
Proter	Lina, i	an 22	Tenal	BORRE	cas along	
tion	source	Lion				
	7				7	
What change	s, if any, would	you like to se	ee at the lake?	Marc	10 il Sted	
Marra			may Ca			
	3			4		
Additional as	www.cooks.cookbo	Master Dlan I	Dovicion or ab	out iccurs th	at should be studied:	
Additional Co	mments on the	Master Plan i	Revision of an	out issues til	at should be studied:_	
-		-11			<del></del>	
Comments	may be submitted	via mail email f	fay or the project	website with at	tention to: Dana Coburn, Cl	nief.
					O. Box 867, Little Rock, AR	
Ziivii Oiii i ciic			ail: CESWL-BSMa			
		Website	e: http://go.usa.g	ov/5hGF		
Written	comments must be				itted by September 30, 201	4.
Age	18 – 29	30 – 40	41 – 50	51 – 64	65 and older	
(optional)		55 40				

## **Bull Shoals Lake Master Plan Revision** and Environmental Assessment



Please use this form to respond to the following three questions that will be asked in this workshop. You moy also use this form to provide additional comments about how you would like to see the Bull Shools Loke Master Plan revised or on the issues that should be studied before a decision is made on Master Plan revisions.

Feel free to toke an extra form and send it back by September 30, 2014, to USACE at the addresses below.

		ν.	
Privacy	Act of 1974	I, 5 U.S.C.	§ 552a(b)

:						
How would you!		- ıli Shoals Lak	e in 20 years?	· Unspo	iled, just like	
17 (3 10a	ag					
					11-1-1-1-1-1-1-1-1-1-1-1-1-1-1-1-1-1-1	
-		• •				,
What about Bull	Shoals Lake	is most impo	rtant to you?	What is the l	east important to you?	
distance b	etween a	ccess point	s make e	wern trip	ed shoreline and a great experience	
<u> </u>						
What changes, in	any, would	you like to se	e at the lake?	More	control of lake	
levels to a	Mon work	<u>shorelin</u>	e cover to	c Horned o	f the year fish	
				-		
Additional comm	ents on the	Master Plan F	Revision or ab	out issues th	at should be studied:	
	anch, Planning	and Environmen		Rock District, P	tention to: Dana Coburn, Chie! .O. Box 867, Little Rock, AR 722 .army.mil	
		Website	e: http://go.usa.g	ov/5hGF		
Written com	ments must <b>b</b> e	postmarked, e-r	mailed, faxed, or	otherwise subm	itted by September 30, 2014.	
Age (optional)	18 – 29	30 – 40	41 – 50	51 – 64	65 and older	

## **Bull Shoals Lake Master Plan Revision** and Environmental Assessment



Please use this form to respond to the following three questions that will be asked in this workshop. You may also use this form to provide additional comments about how you would like to see the Bull Shoals Lake Master Plan revised or on the issues that should be studied before a decision is made on Master Plan revisions.

Feel free to take an extra form and send it back by September 30, 2014, to USACE at the addresses below.

# Privacy Act of 1974, 5 U.S.C. § 552a(b)

How would you like to see Bull Shoals Lake in 20 years? I like it is w/ little development. Fenjoy is would the to see more broatersusing	rature, but
What about Bull Shoals Lake is most important to you? What is the let he beceres of enjoying time w/ my of two will be seen to see the stay classe of starting own family.	Sanily.
What changes, if any, would you like to see at the lake? MOLE P	ivate boat
	he located @
for private boot docts.	roperty zoned
Comments may be submitted via mail, email, fax or the project website with attended Environmental Branch, Planning and Environmental, USACE, Little Rock District, P.O. Fax: (501) 324-5605, Email: <a href="mailto:ceswl-BSMasterPlan@usace.a">CESWL-BSMasterPlan@usace.a</a>	D. Box 867, Little Rock, AR 72203.
Website: http://go.usa.gov/5hGF	tad by Cantagalay 20, 2014
Written comments must be postmarked, e-mailed, faxed, or otherwise submit	ted by September 30, 2014.
Age 18-29 30-40 41-50 51-64 (optional)	65 and older

		Postage Required

Dana Coburn, Chief Environmental Branch, Planning and Environmental Little Rock District, U.S. Army Corps of Engineers P.O. Box 867 Little Rock, AR 72203

Tape ends before mailing

## **Bull Shoals Lake Master Plan Revision and Environmental Assessment**



Please use this form to respond to the following three questions that will be asked in this workshop. You may also use this form to provide additional comments about how you would like to see the Bull Shoals Lake Master Plan revised or on the issues that should be studied before a decision is made on Master Plan revisions.

Feel free to take an extra form and send it back by September 30, 2014, to USACE at the addresses below.

## Privacy Act of 1974, 5 U.S.C. § 552a(b)

-	u like to see Bu ゲールo LAR		-		LOT OF DEVELOPMENT
Company of the Compan				,	USING THE LAKE
		FISHI	NG, Gos		east important to you? JATER & A NUE
What changes	, if any, would y	you like to se	e at the lake	more p	RIVATE BOAT Docks
Additional com	ments on the I	Master Plan R	Revision or al	out issues tha	at should be studied:
1					LAKE LOCATED &
DIGOSE FOR					1 CORPS OF ENGINEERS
REVISES T		ZONE W	6 would		PROPERTY ZONES
Comments m	nay be submitted v Branch, Planning a	ria mail, email, fa nd Environment	ax or the project tal, USACE, Little		tention to: Dana Coburn, Chief, O. Box 867, Little Rock, AR 72203. .army.mil
		Website	: http://go.usa.	gov/5hGF	
Written co	mments must be p	oostmarked, e-m	nailed, faxed, or	otherwise submi	tted by September 30, 2014.
Age (optional)	18 – 29	30 – 40	41 – 50	51-64	65 and older

		Postage Required

Dana Coburn, Chief Environmental Branch, Planning and Environmental Little Rock District, U.S. Army Corps of Engineers P.O. Box 867 Little Rock, AR 72203

------Fold Here------

Tape ends before mailing



Please use this form to respond to the following three questions that will be asked in this workshop. You may also use this form to provide additional comments about how you would like to see the Bull Shoals Lake Master Plan revised or on the issues that should be studied before a decision is made on Master Plan revisions.

Privacy Act of 1974, 5 U.S.C. § 552a(b)

Feel free to take an extra form and send it back by September 30, 2014, to USACE at the addresses below.

Α

Privacy Act of 197					
				. I love the	lake as it is now for the most part
_	ou like to see Bu		-		·
_			any commerc	<u>ial developme</u>	ent in the red areas.
	vel, and clairity a	•			
	•				
					lead trees and select trees to keep
their lake vie	ws. Also, I think	<del>current privat</del>	<del>e dock owners</del>	should be al	ble to extend an existing dock
What about I	Bull Shoals Lake	is most impo	rtant to you?	What is the I	least important to you?
The natual b	peauty and quiten	ess of the lak	ke are most im	portant.	
_Commercial	l development is l	east importar	nt		
What change	es, if any, would	you like to se	e at the lake?	See comm	ents above and maintain boat ramps
				better	
Additional co	mments on the l	Master Plan R	Revision or ab	out issues th	at should be studied:
	to be used in sele		CVISION OF UD	out issues th	at should be studied.
7.11.017.71.7.0	10 DO GOOG III OOIG				
Comments	s may be submitted v	via mail. email. f	ax or the project	website with at	tention to: Dana Coburn, Chief,
	•	•			.O. Box 867, Little Rock, AR 72203.
	<b>Fax:</b> (501	) 324-5605, <b>Em</b> a	ail: <u>CESWL-BSMa</u>	sterPlan@usace	e.army.mil
		Website	: http://go.usa.g	ov/5hGF	
Written	comments must be p	oostmarked, e-n	nailed, faxed, or	otherwise subm	itted by September 30, 2014.
Age	18 – 29	30 – 40	41 – 50	51 – 64	65 and older
(optional)		<u> </u>	71 30	J1 04	
,					



Please use this form to respond to the following three questions that will be asked in this workshop. You may also use this form to provide additional comments about how you would like to see the Bull Shoals Lake Master Plan revised or on the issues that should be studied before a decision is made on Master Plan revisions.

APrivacy Act of 1974, 5 U.S.C. § 552a(b) S.C. § 552a(b)

Feel free to take an extra form and send it back by September 30, 2014, to USACE at the addresses below.

Yo

Ad					
E-mail:	Privarivacy Act of 1974, 5 U.S.C. § 552a(b)			Privacyacy Act of 1974, 5 U.S.C. § 55:	
How wo	ould you like to see Bul	II Shoals Lake	e in 20 years?	yld be meene een	an anound of the manufactor hiliana
					np grounds & rv parks or hiking been closed for several years and
the state	or federal government wi	III otte campgi	the funds to fix	or repair so the	at it can be re-opened. We would
					& there are enough marina on
	h side of the lake already.		are arready tries	te taken care or	or there are enough marma on
	bout Bull Shoals Lake i reciate how clean the wate				east important to you?e.
\//ba+ al	hommon if any viscilal v	·a lika ta aa			
	hanges, if any, would y				ng of the area & higher fines for
	no break the rules. We w				
	nentally Sensitive so that n				
		10 11mmig, 111 v	trans or earry	ground are au	<u></u>
	nal comments on the N				
					ally sensative as well as Dry
Music. V	We do not want any camp	grounds, park	s or trails in ou	r area.	
	•				ention to: Dana Coburn, Chief, O. Box 867, Little Rock, AR 72203.
2	_			sterPlan@usace.	
	,		: http://go.usa.g		<del></del>
W	ritten comments must be p				tted by September 30, 2014.
Age	18 – 29	30 – 40	41 – 50	51 – 64	65 and older
(optional					
	_				

	Postage Required
Dana Coburn, Chief	
Environmental Branch, Planning and Environmental	
Little Rock District, U.S. Army Corps of Engineers	
P.O. Box 867	
Little Rock, AR 72203	
LILLIE NOCK, AN 72205	

Tape ends before mailing



Please use this form to respond to the following three questions that will be asked in this workshop. You may also use this form to provide additional comments about how you would like to see the Bull Shoals Lake Master Plan revised or on the issues that should be studied before a decision is made on Master Plan revisions.

Feel free to take an extra form and send it back by September 30, 2014, to USACE at the addresses below.

## Privacy Act of 1974, 5 U.S.C. § 552a(b)

How would you like to see Bull Shoals Lake in 20 years? MONE BEAUTIFU	_
ON AT LEAST AS CLEAN AS NOW!	_
What about Bull Shoals Lake is most important to you? What is the least important to you?	
FLOUD CONTROLL - HABITAT FOR ANIM	IAZ
AND PLS	4
EAST - POWER GENERATION	
- COMMERCIAL DEVELOPMENT	
- HOUSING	
What changes, if any, would you like to see at the lake? NATURAL SETTING	5
FOR CAMPING, HIKING - EZIMINATE ANY	
DEVELOPMENT WITHIN A MILE OF SHORE	5
LINE - LIMIT BOAT DOCKSTOBUSTINGWITH N	0
Additional comments on the Master Plan Revision or about issues that should be studied:	
FISH SPECIES AND COUNTS	
WATER CLEAN LINESS STANDARDS	
METHODS to ELIMINATE POLLYTION PROM 120AT	2
AND USENS OF THE LAKE	
ANIMAL SPECIES SYNNOUNDING THE LAKE AND TO	120
Comments may be submitted via mail, email, fax or the project website with attention to Dana Colours, Chief,	47
Environmental Branch, Planning and Environmental, USACE, Little Rock District, P.O. Box 867, Little Rock, AR 7220  Fax: (501) 324-5605, Email: <a href="mailto:cesswl-BSMasterPlan@usace.army.mil">CESWL-BSMasterPlan@usace.army.mil</a>	)3.
Website: http://go.usa.gov/5hGF	

Written comments must be postmarked, e-mailed, faxed, or otherwise submitted by September 30, 2014.

65 and older

Age

(optional)

#### How we would like to see Bull Shoals Lake in 20 years?

Much the way it is now. We don't desire any more commercial locations than those already developed. The undeveloped commercial (red) locations that are marked on your lake map should be re-zoned to prohibit development. The other lakes in this area are generally more developed. Can't we have just one lake that is mostly natural and undeveloped?

## What about Bull Shoals Lake is most important to you? What is least important to you?

Most important is the preserved natural look. The feel of remoteness. Least important: None

#### What changes, if any, would you like to see at the lake?

Property owners that live on the lake (on the Corps line) should be able to have a meandering trail to the water. The arbitrary limit of 250 feet is a huge sore point for everyone we know. It shouldn't matter how far the water level is to the Corps line. We have heard that the reason for the 250 foot trail length limit is that the USACE believes longer trails are too much of a temptation for ATV owners. There is an easy way to prevent motorized abuse of trails. Merely limiting the width of the trails to two feet makes it impossible for ATVs to pass. Trails would still need to be approved and permitted as they are for boat dock trails. A small number of approved volunteers could assist with this program if the USACE is personnel limited. Please contact Todd Boyers if you would like my ideas.

#### **Additional comments:** None

Household of two, between the ages of 51-64



65 and older

Please use this form to respond to the following three questions that will be asked in this workshop. You may also use this form to provide additional comments about how you would like to see the Bull Shoals Lake Master Plan revised or on the issues that should be studied before a decision is made on Master Plan revisions.

Feel free to take an extra form and send it back by September 30, 2014, to USACE at the addresses below.

# Privacy Act of 1974, 5 U.S.C. § 552a(b)

How would you like to see Bull Shoals Lake in 20 years? I LIKE THE PERKETULNESS & LOW TRAFFIC THE LAVE (WETENTLY OFFICES. I WOULD LIKE TO SEE CONTINUED CONTROL ON DOCK PERMITS & LUATING FRONT PROPERTIES !  DEVELOPMENTS TO KERY IT THAT WAS. HOWEVER, I WHILD LIKE TO SEE IMPROVEMENTS TO PECENTLY ADDED BOAT RAMPS. SAME ADDED PROMITY ARE GRAVEL & I WOULD LIKE TO SEE MORE PAVENNENT.  What about Bull Shoals Lake is most important to you? What is the least important to you?  [KEEVING THE PERCETULNESS & SECLUSION 15 MUST IMPORTANT TO
ME. KEEPING FISH STOCKING PROGRAMS IS ALSO IMPORTANT.  COMMUNICIPAL DEVELOPMENT IS LEAST IMPORTANT, (EXCEPT IMPROVING  EXISTING FACILITIES)
What changes, if any, would you like to see at the lake? I WOWD UKE TO SEE MOTE PIDAT TRAMPS PAUGO. I WOWD AUD UKE TOSEE MOTE SPECIES STOCKED IN THE LAKE, SICH AS STRIPEYES OR HYBRIOS.
Additional comments on the Master Plan Revision or about issues that should be studied:  WE SHOWD STUDY ADMIT ADDING OTHER FISH SPECIES IN THE LAKE TO  MAKE SURE WE PROTECT THE BASS & WALLEYE POPULATIONS.
Comments may be submitted via mail, email, fax or the project website with attention to: Dana Coburn, Chief, Environmental Branch, Planning and Environmental, USACE, Little Rock District, P.O. Box 867, Little Rock, AR 72203.  Fax: (501) 324-5605, Email: CESWL-BSMasterPlan@usace.army.mil
Website: http://go.usa.gov/5hGF
Written comments must be postmarked, e-mailed, faxed, or otherwise submitted by September 30, 2014.

Age (optional)

#### **Bull Shoals Master Plan Revision**

### Privacy Act of 1974, 5 U.S.C. § 552a(b)

#### How would you like to see Bull Shoals Lake in 20 years?

There have not been many changes in the past 50+ years as far as I can tell. Growth in this area has been slow which has allowed the lake to remain healthy...a good thing!

The health of the lake should stay a top priority.

I would love to see some controls placed on noise levels, as well as size of motors allowed. Fishing tournaments are great money-makers for this area. However, before this activity grows and creates a nuisance, some limits should be set that will protect permanent residents, as well as maintain safe and friendly boating conditions.

Concerns for boats bringing harmful invasive species into our lake might make it beneficial to install, at major launch sites, some way for boats to be cleaned before entering the lake. Pressurized water? Chemical sprays?

Are water usage plans already on the books? Does the Corps have long term plans in place for sharing water with towns? Are the locations for accessing water for towns already mapped? Are safeguards in place to monitor water quality that is entering Lake Bull Shoals, both from up stream lakes and from local streams? If not, this must be a part of a long term plan.

### Improvements wanted.....

There are swim areas near Bull Shoals and Lakeview, but for people who live west and north of the Jimmy Creek Access, there are no improved swimming areas. Some improvements, that would be beneficial to the public, would be parking, public docks, port-a-pottys that are well serviced, and picnic tables with shade at boat launch areas and at primitive lake access points. Campgrounds would not be necessary.

Mainly, I am thinking about the boat launch at Jimmy Creek, off MC 8050 and the launch area at Yokum Bend, both of which serve as swimming areas where families, often with small children, come.

#### Improved Technology....

Along with fishing, interest in hiking and kayaking are growing. A user-friendly website with information for "dummies" on real time water levels on the White River, at successive launch and take out points, would be useful.

Clearer maps showing locations for launch and take out for kayaks, as well as info on miles and time from one point to another and photos of the launch and take out spots, would help newcomers feel more confident about recognizing the desired <u>take out</u> location as they float down river, a major safety concern for persons in a boat with no motor!

For people with boat docks, there is info on lake level changes, but putting in some kind of automatic computerized system to "text" or email daily lake levels to the dock owners would be useful.

### As for hiking....

We have many beautiful places where old roads are already in place, but not maintained. Those areas could be improved with small parking areas and maintained hiking trails.

Horse trails along the edges of the lake would also be great.

Improved roads to lake access points, especially in Marion County, are badly needed.

I realize that much of what I have written would not be part of a Master Plan Revision, but maybe you can file my comments away under a proper heading of "hopes" for the future.

### Current designation of high use, vs. future designations.....

The peninsula that juts out into the water opposite Bull Shoals boat dock was shown on the map to be designated high use. That area is next to Thunder Ridge Ranch, an area that has stayed undeveloped since 1963, when land was bought by the Proposition of the peninsula that juts out into the water opposite Bull Shoals boat dock was shown on the map to be designated high use. That area is next to Thunder Ridge Ranch, an area that has stayed undeveloped since 1963, when land was bought by the

must be used to access the Corp land at the end of this peninsula is not well maintained or improved, so getting to the end of this peninsula would not be easy. High use is quite unlikely unless MC 8060 and MC 8088 both are vastly improved. Also, current family members are continuing to support limited access to their property, no subdividing, and only minimal hunting for trophy size deer. So, leaving this adjoining Corps land natural and undeveloped would be a better designation.

That said, the Corps chose to close off access to their portion of the CCC road, which was a public road and was ruled as such when the Garrisons tried to gate their portion of this peninsula off. No longer can anyone get onto the Corps property other than by foot. I'm not at all sure this was legal. I know I miss being able to reach the water at the end of that peninsula, as I was once able to do. What was once a county road can no longer have any maintenance, so an access that was already well built has been left to grow back into it's natural state. I think this was an error in long term planning judgement and should be revisited.



Please use this form to respond to the following three questions that will be asked in this workshop. You may also use this form to provide additional comments about how you would like to see the Bull Shoals Lake Master Plan revised or on the issues that should be studied before a decision is made on Master Plan revisions.

Privacy Act o	f 1974, 5	U.S.C.	§ 552a(b)

11/10/04/05						
How would you ho large poaters	devolopme	I Shoals Lake nt3. M lake	e in 20 years? Neve na	tural. L	too much d like to se	e more
What about Bu		s most impor	tant to you?	What is the le	east important to	you?
least:				1 - 62	ociveta 1	nent Joeks
What changes,	, it any, would y	ou like to se	e at the lake:	7000	private l	
Additional com my famul at Lou	Privacy Act of	Master Plan R 0 (	res on	out issues the he lake Planges	ease Keep (evises the	ied:
Comments r	Branch, Planning a	ind Environment	tal, USACE, Little	Rock District, P.	tention to: Dana Cobo	urn, Chief, k, AR 72203.
	Fax: (501	) 324-5605, <b>Em</b> a	ail: CESWL-BSMa	sterPlan@usace	.army.mil	
Written co	omments must be I		: http://go.usa. nailed, faxed, or		itted by September 3	0, 2014.
Age (optional)	18 – 29	30 – 40	41 – 50	51 – 64	65 and older	



Please use this form to respond to the following three questions that will be asked in this workshop. You may also use this form to provide additional comments about how you would like to see the Bull Shoals Lake Master Plan revised or on the issues that should be studied before a decision is made on Master Plan revisions.

Privacy Ac	t of 1974	, 5 U.S.C.	§ 552a(b)
		,	•

	_					
How would you	like to see Bu	II Shoals Lak	e in 20 years?	-		_
not	too me	CA OCI	mento	enl		
X00-	2 more	natu	al	,		
mo	he post	ers she	reld use	the la	ke	_
What about Bu		s most impo	rtant to you? Clean Fishin	Wate	east important to you?	
				)		_
	2					
What changes,	if any, would y	ou like to se	e at the lake?	More	private boat	Clocks
Additional com	ments on the M	Aaster Plan R	Revision or ab		at should be studied:	
me fan		approx			are located o	Da.
itati		ict of 1974	, 5 U.S.C.	3 552a(D)	The the SMP 2	eig .
we won	ed like o	un prop	erty zor	edfor a	a private boat	dock
	Branch, Planning a	nd Environmen		Rock District, P.	tention to: Dana Coburn, Chief, O. Box 867, Little Rock, AR 7220. .army.mil	3.
		Website	: http://go.usa.g	ov/5hGF		
Written co	mments must be p	oostmarked, e-n	nailed, faxed, or	otherwise subm	itted by September 30, 2014.	
Age	18 – 29	30 – 40	41 – 50	51 – 64	65 and older	
(optional)	$\bigcirc$					



Please use this form to respond to the following three questions that will be asked in this workshop. You may also use this form to provide additional comments about how you would like to see the Bull Shoals Lake Master Plan revised or on the issues that should be studied before a decision is made on Master Plan revisions.

Feel free to take an extra form and send it back by September 30, 2014, to USACE at the addresses below.

Privacy Act of 1974, 5 U.S.C. § 552a(b)
A 11 11 Vacy Act of 1314, 3 0.0.0. 3 332a(b)
E-
How would you like to see Bull Shoals Lake in 20 years?   THOPE THE LAKE  AND SHOPE LIKE PERMANES AS MIND AND MATHEMANY
AND SHORELINE REMAINS AS WILD AND NATURALLY RUGGED WITH ITS WATER AS CLEAR + CLEAN OR CLEANER
THAN TODAY.
What about Bull Shoals Lake is most important to you? What is the least important to you?  FLOOD CONTROL CONTINUED MINIMUM FLOW, POWER
GENERATION LOW DENSITY RECREATION - MOST IMPORTANT
SHORELINE DEVELPMENT - LEAST IMPORTANT
What changes, if any, would you like to see at the lake? <u>Maentain Low Deusiry</u>
Additional comments on the Master Plan Revision or about issues that should be studied:  FISIH + GAME MONITORING ALONG WITH POLUTION SOURCES FOUND
+ METHODS TO CONTROL OR ELIMINATE SAME FORMULATION
Comments may be submitted via mail, email, fax or the project website with attention to: Dana Coburn, Chief, Environmental Branch, Planning and Environmental, USACE, Little Rock District, P.O. Box 867, Little Rock, AR 72203.
Fav: (501) 324-5605 Fmail: CESWI BSMasterPlan@usass army mil

Age 18-29 30-40 41-50 51-64 65 and older (optional)

Website: http://go.usa.gov/5hGF
Written comments must be postmarked, e-mailed, faxed, or otherwise submitted by September 30, 2014.



Please use this form to respond to the following three questions that will be asked in this workshop. You may also use this form to provide additional comments about how you would like to see the Bull Shoals Lake Master Plan revised or on the issues that should be studied before a decision is made on Master Plan revisions.

Feel free to take an extra form and send it back by September 30, 2014, to USACE at the addresses below.

Your Name/Organiz	ation:
Address:	
E-mail:	Phone:
No more boa	to see Bull Shoals Lake in 20 years?  ts. Leave number of slips as is. Keep land surrounding lake
natural. Ad	ld sewer hook ups to campgrounds.
What about Bull Sho	oals Lake is most important to you? What is the least important to you?
Most important:	quietness, serenity, wildlife, natural/ undeveloped land
surrounding lak	te. Low amount of boats unlike Table Rock. Depth of lake.
Least importan	t: minimum flow.
What changes, if an	y, would you like to see at the lake?
Stop additiona	al boat slips and water supply intakes.
Additional comment	s on the Master Plan Revision or about issues that should be studied:
	submitted via mail, email, fax or the project website with attention to: Dana Coburn, Chief, Planning and Environmental, USACE, Little Rock District, P.O. Box 867, Little Rock, AR 72203.  Fax: (501) 324-5605, Email: CESWL-BSMasterPlan@usace.army.mil
	Website: http://go.usa.gov/5hGF

Age (optional)

18 - 29

30 – 40

41 – 50

Written comments must be postmarked, e-mailed, faxed, or otherwise submitted by September 30, 2014.

51 - 64

65 and older



Please use this form to respond to the following three questions that will be asked in this workshop. You may also use this form to provide additional comments about how you would like to see the Bull Shoals Lake Master Plan revised or on the issues that should be studied before a decision is made on Master Plan revisions.

Privac	y Act of 1972	1, 5 U.	S.C. §	552a(b)	
How would yo	u like to see Bull Shoals La	ke in 20 years	NO 1	BUNANCE	
What about Bu	ıll Shoals Lake is most impe	ortant to you?	What is the I	east important to	you?
What changes, CRSCK ARSA	FARK TO AN	ee at the lake EN VID	PERES DNIMED PECRES	IGNATE MY AC SENSI	USIC
Additional com	nments on the Master Plan	`			ed:
			The state of the s		Will what were
	nay be submitted via mail, email, Branch, Planning and Environmer Fax: (501) 324-5605, Em	ntal, USACE, Little	e Rock District, P.	O. Box 867, Little Rock	
		e: http://go.usa.			
Written co	mments must be postmarked, e-			itted by September 30	, 2014.
Age (optional)	18 – 29 30 – 40	41 – 50	51 – 64	65 and older	

 From:
 CESWL-PA SWL

 To:
 CESWL-BS Master Plan

Subject: FW: [EXTERNAL] Little Rock District Contact Form: Att, Dana Coburn / BS Master Plan Revision coments

(UNCLASSIFIED)

Date: Thursday, September 25, 2014 8:40:13 AM

Classification: UNCLASSIFIED

Caveats: NONE

This message regarding the BSMP was sent to the PAO inbox. See Below

----Original Message-----

From: noreply@dma.mil [mailto:noreply@dma.mil] Sent: Wednesday, September 24, 2014 3:24 PM To: CESWL-PA SWL; dburrows@filmfarms.com

Subject: [EXTERNAL] Little Rock District Contact Form: Att, Dana Coburn / BS Master Plan Revision

coments

This message was sent from the Little Rock District website.

#### Privacy Act of 1974, 5 U.S.C. § 552a(b)

Response requested: Yes

Message:

Hello,

My name is My wife and I own a house and 107 acres on Beaver Creek at the mouth of Bull Shoals. Our property is frontaged by roughly 138 acres of Army Corp of Engineers land which is currently classified as "Limited Use".

The addresses of my home and property are:



and



Regarding the revised Master Plan, I would very much like to see the 138 acres of Army Corp land fronting my property reclassified as " Environmentally Sensitive". It is quite a wide swath of low land that used to be good for growing hay but since the 5' elevation in water level a few years ago it's no longer fit for much besides wildlife habitat.

Thank you for your consideration.

Regards,

Classification: UNCLASSIFIED

Caveats: NONE



Please use this form to respond to the following three questions that will be asked in this workshop. You may also use this form to provide additional comments about how you would like to see the Bull Shoals Lake Master Plan revised or on the issues that should be studied before a decision is made on Master Plan revisions.

Feel free to take an extra form and send it back by September 30, 2014, to USACE at the addresses below.

## Privacy Act of 1974, 5 U.S.C. § 552a(b)

How would yo	ou like to see Bu	il Shoals Lake	e in 20 vears	? Ven	much like it is
0.750	Do not w				
ond/or				- boots	
		<u> </u>			
	<del>-</del>		•		
(*************************************					
What about B	uli Shoals Lake i	is most impor	tant to you?	What is the le	east important to you?
					it to access it
Plus T	be View L	ve have	Overlook	ina the la	ake are most
Import		· · · · · · · · · · · · · · · · · · ·		<u> </u>	
What changes	, if any, would y	you like to see	e at the lake:	Consid	ler Placina
	e budys				
are hea				at dock	
Additional con	nments on the I	Master Plan R	evision or ab	out issues tha	at should be studied:
	restain wh			_	
about.				lake one	
revision	on dope n	of chara	o oput	Sinn Suk	stantially
		,	U	J	
				· · · · · · · · · · · · · · · · · · ·	
					tention to: Dana Coburn, Chief,
Environmental					O. Box 867, Little Rock, AR 72203.
	Fax: (501			ister Plan @usace	.army.mil
			: http://go.usa.g		
Written co	omments must be p	oostmarked, e-m	ailed, faxed, or	otherwise submi	tted by September 30, 2014.
Age	18 – 29	30 – 40	41 – 50	51 – 64	65 and older
(optional)	$\bigcirc$	$\bigcirc$	$\bigcirc$	$\bigcirc$	$\bigcirc$



Please use this form to respond to the following three questions that will be asked in this workshop. You may also use this form to provide additional comments about how you would like to see the Bull Shoals Lake Master Plan revised or on the issues that should be studied before a decision is made on Master Plan revisions.

	y Act o	f 1974		.S.C.	§ 552a(b)- -	
How would you			Phone: _		for 10W density	1
Most im Not of Least 11	portant: av	ailable for el COMMI	r Dublic v ercialized	ecreation d	east important to you? with 10w density	4.
					at should be studied:	
Additional co	mments on the	Master Plan I	REVISION OF AL	out issues th	at should be studied:	
Comments	al Branch, Planning a	and Environmen ) 324-5605, Em	fax or the project stal, USACE, Little ail: CESWL-BSMa e: http://go.usa.g	Rock District, P. asterPlan@usaca	tention to: Dana Coburn, Chie O. Box 867, Little Rock, AR 72 army.mil	∍f, 203.
Written	comments must be				itted by September 30, 2014.	
Age (optional)	18-29	30-40	41-50	51-64	65 and older	

From: Privacy Act of 1974, 5 U.S.
To: CESWL-BS Master Plan

Date: Thursday, September 11, 2014 12:06:06 PM

I would like for you to leave the lake just as it is. nice and peaceful and not over crowed

Please use this form to respond to the following three questions that will be asked in this workshop. You may also use this form to provide additional comments about how you would like to see the Bull Shoals Lake Master Plan revised or on the issues that should be studied before a decision is made on Master Plan revisions.

Feel free to take an extra form and send it back by September 30, 2014, to USACE at the addresses below.

US Army Corps of Engineers % Utlle Rock District

Your Name/Organization:

Privacy Act of 1974, 5 U.S.C. § 552a(b)

Privacy Act of 1974, 5 U.S.C. § 552a(b)

Privacy Act of 1974, 5 U.S.C. § 552a(b)

#### How would you like to see Bull Shoals Lake in 20 years?

Just the way it is now. Clean water, not covered with boats making waves that erode our shorelines. More boats and boat traffic means more pollution into the lake.

We also do not need any more commercial property. No large hotels who flood the lake with summer people who do not know how to treat the lake. They don't know any better than to zip past our boat docks throwing large wakes causing the docks to shift and shake and strain at their moorings. We do not need any more summer traffic of people who throw their trash into the lake and have no respect for it.

#### What about Bull Shoals Lake is most important to you? What is the least important to you?

I never have to think about the water being clean and jump in for a swim any time I feel like doing so.

What changes, if any, would you like to see at the lake? I would like to see more "Designated No-Wake" zones established. We should have more "Fish and Wildlife Sanctuary" areas and less participation areas for the local government agencies. We should establish more "Low Density Recreation" land and prevent further commercial areas.

#### Additional comments on the Master Plan Revision or about issues that should be studied:

When I first visited the lake 16 years ago I thought it was the most wonderful place I had ever seen. It reminded me of my summers as a kid when the family would visit Lake Whitney or Lake Possum Kingdom in Texas. How open and inviting they were and how nice to get into your boat and hardly ever see anyone else around as you fished the day out.

With the world population growing the way it is we may never have another place like this to enjoy. Let's keep it just the way it is for our great grand kids to enjoy. It took me five years to find and purchase my little piece of heaven and I like it just like it is.

Comments may be submitted via mail, email, fax or the project website with attention to: Dana Coburn, Chief, Environmental Branch, Planning and Environmental, USACE, Little Rock District, P.O. Box 867, Little Rock, AR 72203.

Fax: (501) 324-5605, Email: CESWL-BSMasterPlan@usace.army.mil

Website: http://go.usa.gov/5hGF

Written comments must be postmarked, e-mailed, faxed, or otherwise submitted by September 30, 2014.



Please use this form to respond to the following three questions that will be asked in this workshop. You may also use this form to provide additional comments about how you would like to see the Bull Shoals Lake Master Plan revised or on the issues that should be studied before a decision is made on Master Plan revisions.

Privacy Act of 1974,	5 U.S.C. §	552a(b)
----------------------	------------	---------

How would you	u like to see Bu	II Shoals Lak	e in 20 years?	Same a	as now
What about Bu	ıll Shoals Lake	is most impo	rtant to you?	What is the le	east important to you?
The clear	water, B	courty of	= The La	ke, Peace	+ Quite, Access To
Lake Three	uch Path +	Maintained	Areas-	<b>J</b>	+ Quite, Access To
	-				
What changes	, if any, would	you like to se	e at the lake?	More hon	Tramps To Protect
Shere Ine	of lake Mo	re boat 57	orabe on 1	ake, (Alla	w Reserts on other
TO Allow BO	AT STORAGE	Nhon Mari	na's are	TOR PAY AL	VAY.)
Additional con	nments on the	Master Plan R	Revision or ab	out issues th	at should be studied:
				,	ned Areas. AS WAL
	al MASTER A				
					tention to: Dana Coburn, Chief,
Environmental			tal, USACE, Little ail: <u>CESWL-BSM</u> a		O. Box 867, Little Rock, AR 72203
	rax: (503	·			<u></u>
			e: http://go.usa.g		11 6
Written co	omments must be	postmarked, e-n	nailed, taxed, or	otnerwise subm	itted by September 30, 2014.
Age	18 – 29	30 – 40	41 – 50	51 – 64	65 and older
Age (optional)	10-23	30 - 40	71 - 30		
/- b /	$\bigcup$	$\bigcirc$			



Please use this form to respond to the following three questions that will be asked in this workshop. You may also use this form to provide additional comments about how you would like to see the Bull Shoals Lake Master Plan revised or on the issues that should be studied before a decision is made on Master Plan revisions.

Feel free to take an extra form and send it back by September 30, 2014, to USACE at the addresses below.

## Privacy Act of 1974, 5 U.S.C. § 552a(b)

This is	a heautin	171 /11	1	1		alized
					· · · · · · · · · · · · · · · · · · ·	
	ull Shoals Lake				east important to	you?_
Commercia	dization n	not as im,	portant		(	
				- 1	0 11	1
Vhat change	. 16 1.1	you like to con	at the lake?	F-vistin	a Marks a	d
	s, if any, would				3 141713 41	1.11
	Dints Kept				3 121113 91	2.0
access p	pints Kept	ppn a	nd mainta	rined.	at should be stud	lied:
access p	pints Kept	ppn a	nd mainta	rined.	9	lied:
access p	pints Kept	ppn a	nd mainta	rined.	9	lied:
access f	mments on the	Master Plan R	evision or ab	out issues th	at should be stud	
dditional col	mments on the I	Master Plan R	evision or about or the project al, USACE, Little	out issues the	at should be stud	urn, Chief,
dditional col	mments on the I	Master Plan R via mail, email, fa	evision or above or the project al, USACE, Little	website with at Rock District, P. sterPlan@usace	at should be stud	urn, Chief,
Comments Environmenta	may be submitted of Fax: (501	Master Plan Revia mail, farand Environment.) 324-5605, Email	evision or about or the project al, USACE, Little il: CESWL-BSMa: http://go.usa.g	website with at Rock District, P. sterPlan@usace	at should be stud	urn, Chief, ck, AR 7220
Additional con  Comments Environmenta	may be submitted of Fax: (501	Master Plan Revia mail, farand Environment.) 324-5605, Email	evision or about or the project al, USACE, Little il: CESWL-BSMa: http://go.usa.g	website with at Rock District, P. sterPlan@usace	tention to: Dana Cob O. Box 867, Little Roo .army.mil	urn, Chief, ck, AR 7220



Please use this form to respond to the following three questions that will be asked in this workshop. You may also use this form to provide additional comments about how you would like to see the Bull Shoals Lake Master Plan revised or on the issues that should be studied before a decision is made on Master Plan revisions.

Privacy Act of 1974, 5 U.S.C. § 552a(b)
-----------------------------------------

How would you	ou like to see Bu		e in 20 years? es visible		ch like it is right	VO M'
Cociffic	. 100 / 00	0		1,0,,,,,,,,,,,,,,,,,,,,,,,,,,,,,,,,,,,,	•	
	Bull Shoals Lake tant - to keep			What is the I	east important to you	u?
Tt						
1	portant:	ale build	around t	re lake		
10 3-2	c vigor e par	of C Towns	(2.000.00.)	-c right	•	
What change	s, if any, would	you like to se	e at the lake?	I would	like to see the	Corps be
					ong sectret. Makes	me that
Some thing	.0					ey are not
a political	group. they	should w	orle more	with the	people Than a	gainst the
Additional co		A			at should be studied:	
Under Stan	, 0	Sont went	1	ie docks	to everyone. I	
, ,	t where seem		savoritism i	^ .	info when the	egain-
happer	- esk for s	i i	r email	2 11	ers SD we can	Stan
Informe	d.	0 0				0
	•				tention to: Dana Coburn,	
Environmenta	_		tal, USACE, Little ail: CESWL-BSMa		O. Box 867, Little Rock, Al	₹ 72203.
	1 uni (501	•	: http://go.usa.g		.army.mi	
Written	comments must be				itted by September 30, 20	)14.
Age	18 – 29	30 – 40	41 – 50	51 – 64	65 and older	
(optional)	10 - 29	30-40	41-30	31-04	os and older	



Please use this form to respond to the following three questions that will be asked in this workshop. You may also use this form to provide additional comments about how you would like to see the Bull Shoals Lake Master Plan revised or on the issues that should be studied before a decision is made on Master Plan revisions.

Privacy Act of	1974	. 5 U.S.C.	§ 552a(b)
<b>-</b>			

	-					
	ou like to see Br			No Pure	ge duele	men B
						<b></b>
What about B	ull Shoals Lake	is most impo	rtant to you? Lean War	What is the I アピア	east important to	-
What changes	s, if any, would	you like to se	e at the lake?	more	private	boot do
	land at 1	Privacy A	Act of 1974	, 5 U.S.C.	at should be stud § 552a(b)	
2011,	Kind Tom	ed for pr	DOUR DE	2CK		
	.,					
	Branch, Planning	and Environmen		Rock District, P.	tention to: Dana Cob .O. Box 867, Little Ro army.mil	
	•	Website	: http://go.usa.g	ov/5hGF		
Written co	omments must be	postmarked, e-n	nailed, faxed, or	otherwise subm	itted by September 3	30, 2014.
Age	18 – 29	30 – 40	41 – 50	51 – 64	65 and older	
(optional)						



Please use this form to respond to the following three questions that will be asked in this workshop. You may also use this form to provide additional comments about how you would like to see the Bull Shoals Lake Master Plan revised or on the issues that should be studied before a decision is made on Master Plan revisions.

Priva	cy Act	of 19	74, 5	U.S.C	S. § 552a(b)
How would yo	ou like to see Br	ull Shoals Lak	te in 20 years	No las Norture	ge developmen B
	ull Shoals Lake				east important to you?
What changes	, if any, would	you like to se	ee at the lake	more	private boat o
Additional con	nments on the				at should be studied: please 552a(b) n Low Dens
	Branch, Planning	and Environmen L) 324-5605, <b>Em</b>	tal, USACE, Little ail: <u>CESWL-BSM</u> a	Rock District, P. sterPlan@usace	tention to: Dana Coburn, Chief, O. Box 867, Little Rock, AR 72203.
Written co	omments must be		e: http://go.usa.g nailed, faxed, or		itted by September 30, 2014.
Age (optional)	18-29	30 – 40	41-50	51-64	65 and older



Please use this form to respond to the following three questions that will be asked in this workshop. You may also use this form to provide additional comments about how you would like to see the Bull Shoals Lake Master Plan revised or on the issues that should be studied before a decision is made on Master Plan revisions.

be studied before of Feel free to take an	a decision is made on n extra form and send	Master Plan revis	ions. nber 30, 2014, to	USACE at the addr	esses below	DI Cal
						552a(
	ou like to see Bu				ike to s walleye	
	ike to sp se our bu					
We MOI	sull shoals Lake red here wost pr I have go	9 years	lake w	cause w	c felt bu	illshoals
I make	a good pour scr	art of n	my living	as a fi	shing gui	deard
recreat pristing We wou		be oper 1rd. _opporti	unity to	build ab	is the Hock	bordening
we Know	ments on the la like to	Master Plan R see les le temp oils the	Revision or ab 5 high-co orany in outsto	lensity v tensive inding c	recreation - use th woltibuo	n, because at of the lake
	may be submitted all Branch, Planning a	via mail, email, f and Environmen	ax or the project tal, USACE, Little	website with at	tention to: Dana ( O. Box 867, Little	
\4/-i++		Website	: http://go.usa.g	gov/5hGF	And the second s	20 2014
Age (optional)	18 – 29	oostmarked, e-n	41 – 50	otherwise subm	65 and older	er 30, 2014.



Please use this form to respond to the following three questions that will be asked in this workshop. You may also use this form to provide additional comments about how you would like to see the Bull Shoals Lake Master Plan revised or on the issues that the uld be studied before a decision is made on Master Plan revisions.

Feel free to take an extra form and send it back by September 30, 2014, to USACE at the addresses below.

## Privacy Act of 1974, 5 U.S.C. § 552a(b)

to	be Republished the compland in	
What about I	Bull Shoals Lake is most important to you? What is the least important to you	i
7 he r	nost is the Fishing & Exerss	
		- 1-1
urbak aba		
SAA O	es, if any, would you like to see at the lake? I have to file the	L 12.
Fenn	Environmentally sensitive to vegetitive	2 2 2
Additional co	omments on the Master Plan Revision or about issues that should be studied:	
Additional co	omments on the Master Plan Revision or about issues that should be studied:	:
Additional co	omments on the Master Plan Revision or about issues that should be studied:  1 And + hat borden 9200 feet of lake  1 Person I have found + hat this is 450	7
Additional co	omments on the Master Plan Revision or about issues that should be studied:  1 And + hat borden 9200 feet of lake  1 Person I have found + hat this is 450	7
Additional co	omments on the Master Plan Revision or about issues that should be studied:  It is that borden 9200 feet of lake  In I Person I have found that this is 4500  5 because of An old foundation located of  1 - A the trush A debeit At the lake Anners	7
Additional co I own The or Area i I clean a I wo	omments on the Master Plan Revision or about issues that should be studied:  1 And + hat borden 9200 feet of lake  1 And Person I have found that this is 450	7 4 4 1
Additional co I own The or Area in I clean 2 I wa Comments	omments on the Master Plan Revision or about issues that should be studied:  I And that benders 9200 feet of lake  I Pelson I have found that this is 4 to  5 because of An old foundation loward of  1 of the true A debeit At the lake Annual  Sound like to be Able to Figh the bank is 45 mg/s  so may be submitted via mail, email, fax or the project website with attention to: Dana Coburn, of  tal Branch, Planning and Environmental, USACE, Little Rock District, P.O. Box 867, Little Rock, AF	
Additional co I own The or Ance i I clean 2 I wa Comments	omments on the Master Plan Revision or about issues that should be studied:  I And I HAT BORDEM 9200 Feet of Inke  IN PERSON I have found that this is 4 500  S because of An eld Foundation lowated op  I A This Tank A debeis At the lake Anomore  I S be subject to be Able to Figh the bank in A 5 male  Is may be submitted via mail, email, fax or the project website with attention to: Dana Coburn, of  tal Branch, Planning and Environmental, USACE, Little Rock District, P.O. Box 867, Little Rock, AF  Fax: (501) 324-5605, Email: CESWL-BSMasterPlan@usace.army.mil	
Additional control of the control of	omments on the Master Plan Revision or about issues that should be studied:  It de that bonders 9200 feet of lake  It felson I have found that this is 4500  Secrete of An old foundation located op  Left the true of An old foundation located op  Left to be Able to Fighthe bank in A Small  s may be submitted via mail, email, fax or the project website with attention to: Dana Coburn, of tal Branch, Planning and Environmental, USACE, Little Rock District, P.O. Box 867, Little Rock, AR  Fax: (501) 324-5605, Email: CESWL-BSMasterPlan@usace.army.mil  Website: http://go.usa.gov/5hGF	
Additional control of the control of	omments on the Master Plan Revision or about issues that should be studied:  I And I HAT BORDEM 9200 Feet of Inke  IN PERSON I have found that this is 4 500  S because of An eld Foundation lowated op  I A This Tank A debeis At the lake Anomore  I S be subject to be Able to Figh the bank in A 5 male  Is may be submitted via mail, email, fax or the project website with attention to: Dana Coburn, of  tal Branch, Planning and Environmental, USACE, Little Rock District, P.O. Box 867, Little Rock, AF  Fax: (501) 324-5605, Email: CESWL-BSMasterPlan@usace.army.mil	
Additional con The Comments  Environments  Written	omments on the Master Plan Revision or about issues that should be studied:  It de that bonders 9200 feet of lake  It felson I have found that this is 4500  Secrete of An old foundation located op  Left the true of An old foundation located op  Left to be Able to Fighthe bank in A Small  s may be submitted via mail, email, fax or the project website with attention to: Dana Coburn, of tal Branch, Planning and Environmental, USACE, Little Rock District, P.O. Box 867, Little Rock, AR  Fax: (501) 324-5605, Email: CESWL-BSMasterPlan@usace.army.mil  Website: http://go.usa.gov/5hGF	
Additional control of the control of	omments on the Master Plan Revision or about issues that should be studied:  It is a that borders 9200 feet of lake  In least that borders 9200 feet of lake  In least that the found that this is 4500  Secure of An old foundation lowered op  In the truck A debeis At the lake Anness  s may be submitted via mail, email, fax or the project website with attention to: Dana Coburn, (stal Branch, Planning and Environmental, USACE, Little Rock District, P.O. Box 867, Little Rock, AR  Fax: (501) 324-5605, Email: CESWL-BSMasterPlan@usace.army.mil  Website: http://go.usa.gov/5hGF  comments must be postmarked, e-mailed, faxed, or otherwise submitted by September 30, 20	
Additional con I own Andrews in Comments Environments (Written optional)	omments on the Master Plan Revision or about issues that should be studied:  I And I HAT BORDERA 9200 Feet of Inkerial Secretary of Inkerial Secretary of Inkerial Secretary of An ald Foundation located special Inkertal Inkertal Special Inkertal Inkertal Special Inkertal Inkertal Special Inkertal Special Inkertal Inkertal Special Inkertal Inkertal Special Inkertal Inkertal Special Inkertal Inkerta	
Additional con I own Andrews in Comments Environments (Written optional)	omments on the Master Plan Revision or about issues that should be studied:  It is a that borders 9200 feet of lake  In least that borders 9200 feet of lake  In least that the found that this is 4500  Secure of An old foundation lowered op  In the truck A debeis At the lake Anness  s may be submitted via mail, email, fax or the project website with attention to: Dana Coburn, (stal Branch, Planning and Environmental, USACE, Little Rock District, P.O. Box 867, Little Rock, AR  Fax: (501) 324-5605, Email: CESWL-BSMasterPlan@usace.army.mil  Website: http://go.usa.gov/5hGF  comments must be postmarked, e-mailed, faxed, or otherwise submitted by September 30, 20	



Please use this form to respond to the following three questions that will be asked in this workshop. You may also use this form to provide additional comments about how you would like to see the Bull Shoals Lake Master Plan revised or on the issues that should be studied before a decision is made on Master Plan revisions.

Privacy Act of	1974, 5 U.S.C.	. § 552a(b)

11:11	FINTAI		AS 15		MPROVE	*	CURPE	1 1	
HIGH	DENS		AREAS.		SIEP I			ESTR4	3 MOTT
FOR		ENCE	S PESU	ETING 1	N Moi	re us	AGE O	F TH	E
LAKE	*								
What about	Bull Shoa	Is Lake i	s most imp	ortant to yo	u? What is	s the leas	st important	t to you	-
2	LAND			- RESI	DENTIAL				
-									
What change	e if any	would v	ou like to s	ee at the la	ka2 (	HANG	E LAN	O Cu	PRENTL
	es, il ally,	erouse y	OM HILL CO D	CC UL CIIC IU	KE:				
Chas	SIFIED	AS					S NOT B	EEN	
DEVEL	SIFIED	AS AS		DENSITY	THA	T HA	DENSIT'		
DEVEL	SIFIED - DED	AS AS	"HISH SUCH	DENSITY	THATO	T HA	DENSIT	411.	
DEVEL	SIFIED - DED	AS AS	"HISH SUCH	DENSITY	THATO	T HA	DENSIT	411.	
DEVEL	SIFIED - DED	AS AS	"HISH SUCH	DENSITY	THATO	T HA	DENSIT	411.	
DEVEL	SIFIED - DED	AS AS	"HISH SUCH	DENSITY	THATO	T HA	DENSIT	411.	
DEVEL	SIFIED - DED	AS AS	"HISH SUCH	DENSITY	THATO	T HA	DENSIT	411.	
DEVEL	SIFIED - DED	AS AS	"HISH SUCH	DENSITY	THATO	T HA	DENSIT	411.	
CLASS DEVEL  Additional co	SIFIED PED omments	AS on the M	"HISH SUCIT	Revision or	about issu	res that s	should be st	dudied:_	nief,
CLASS DEVEL  Additional co	May be sul	AS on the M	"HIGH SUCAT laster Plan	Revision or	about issu	vith attent	should be st	dudied:_	nief,
CLASS DEVEL  Additional co	May be sul	AS on the M	a mail, email, d Environmer 324-5605, Em	Revision or  fax or the projectal, USACE, Lital, USACE, US	about issued	vith attent	should be st	dudied:_	nief,
CLASS DEVEL  Additional co	May be sul	AS on the M	a mail, email, d Environmer 324-5605, Em	Revision or	about issued	vith attent	should be st	dudied:_	nief,
CAASS DEVEL Additional co	omments a may be sul	on the M	a mail, email, d Environmer 324-5605, Em	Revision or  fax or the projectal, USACE, Litail: CESWL-BS e: http://go.us	about issuettle Rock Dist	with attent	should be st	Coburn, Ch	nief, 72203.
Additional co	omments of may be sultant all Branch, P	on the M	a mail, email, d Environmer 324-5605, Em	Revision or  fax or the projectal, USACE, Litail: CESWL-BS e: http://go.us	about issuettle Rock Dist	with attent trict, P.O. B	ion to: Dana Cox 867, Little	Coburn, Ch	nief, 72203.



Please use this form to respond to the following three questions that will be asked in this workshap. You may also use this form to provide additional comments about how you would like to see the Bull Shoals Lake Master Plan revised or on the issues that should be studied before a decision is made on Master Plan revisions.

Feel free to take an extra form and send it back by September 30, 2014, to USACE at the addresses below.

# Privacy Act of 1974, 5 U.S.C. § 552a(b)

BLUE, C	like to see Bull	Shoals Lake i	n 20 years? P.Sa.CEE	THE SA	AME CLEAR
What about Bul	I Shoals Lake is	most import	ant to you? W	that is the lea	ast important to you?
					DRIVE GOLF LC DOCK RAMP.
Additional com	ments on the M	laster Plan Ro	evision or abo	out issues tha	t should be studied:
	La submitted V	io mail email fa	the project	waheite with at	tention to: Dana Coburn, Chief,
Environmental	Branch, Planning a Fax: (501)	) 324-5605, Ema	il: CESWL-BSMa	sterPlan@usace ov/5hGF	tention to: Dana Coburn, Chief, O. Box 867, Little Rock, AR 72203 .armv.mil itted by September 30, 2014.

Privacy Act of 1974, 5 U.S.C. § 552a(b)



Please use this farm to respond to the following three questions that will be asked in this workshop. You may also use this form to provide additional comments about how you would like to see the Bull Shoals Lake Master Plan revised or on the issues that should be studied before a decision is made on Master Plan revisions.

Privacy Act of 1974	, 5 U.S.C. §	§ 552a(b
---------------------	--------------	----------

E						
	ou like to see B			better	Fishing.	-A510
to con	yete as	a did	estinatu	in" WI	In Valle	Rock,
other	Bass La	Kes in	Texas,	Alaba	ma Ge	orgia
What about E MOST: C Fishe	LEAN W	is most impo ATER IV ESSIBIE	UNIMAL	What is the DEVELO	least important to PMENT, G AREAS	you?
LEAST:	POWER G	ENERAT	70N			
Like i	s, if any, would The C( mments on the	Ds = 7	O's	· · · · · · · · · · · · · · · · · · ·	at should be studi	ed:
MAILE	THE I	NON-LI	AS F	AIK 1	o the d	ock.
bwnes	3 who	happen	to be	in 4	Nem. So	iched /
	Branch, Planning	and Environmen ) 324-5605, Em	tal, USACE, Little ail: CESWL-BSM	Rock District, PasterPlan@usace	tention to: Dana Cobu .O. Box 867, Little Rock e.army.mil	
Written c	omments must be		e: http://go.usa.g nailed, faxed, or		itted by September 30	, 2014.
				4.		W-7-2-V
Age (optional)	18-29	30 - 40	41-50	51 - 64	65 and older	

In the past 30 years, the nature of the small resorts on Bull Shoals Lake has changed dramatically. This change has been largely driven by societal changes in the United States. Many of these changes are making it difficult, sometimes impossible, for small "Mom and Pop" resorts to stay in business. In order for these businesses to continue, they need some help from the USACE.

In the 60s, 70s and 80s, families usually went on vacation with their families for a week or more every summer. Very few families owned their own boats, and if they did, they were generally small boats, 20 ft. or less, with small outboard motors. According to historical records from Pontiac Cove Marina, the busiest times at the lake were in the spring and fall, with 65 john boats rented out every weekend in the spring and fall and huge stringers of fish on display. Summer business on the lake at this time was almost non-existant.

Over the past 30 years, resorts have seen their seasons become shorter and shorter, with less emphasis on fishing in spring and fall and much more emphasis on water sports and vacations in the summer. Most families own boats and the boats are much bigger than in the past. Waverunners and PWC's are prevalent.

In addition, there has been a marked reduction in "length of stay." In the 70s, 80s and 90s, one week stays, or longer, were the norm. It was unheard of to drive 250 miles from St. Louis to Bull Shoals Lake for a weekend. Today, two and three night stays are becoming the norm. People don't have as much vacation time, children are busier in the summer with organized sports and other activities, and many people won't stay a full week in the same location. The combination of the shorter season, from mid-June to early August, with just minimal business in the spring and fall, and the shorter stays, creating vacant cabins during the week, is putting great financial pressure on small resorts.

One additional trend we have noticed in the 20 years we have lived on Bull Shoals Lake is that many of the homes within 1-5 miles of the lake have been purchased by "weekenders" – people who live within 100 miles of the lake and have purchases a second home on or near the lake to use primarily on summer weekends. As a result, Spring Creek Park is packed with boaters and swimmers on

SEP-30-14 TUE 06:50 PM

Saturdays and Sundays in the summer. Other ramps on the lake are likely experiencing similar trends.

Many small resorts on Table Rock and other Corps lakes have gone private, much like condominiums. Cabins have been sold off individually and Owner's Associations formed to handle decision-making for the property. Currently, under the existing SMP (Shoreline Management Plan) resorts who have docks that are NOT in LDA's can NOT convert their dock leases from Resort Docks to Private Docks. This means the property cannot be sold off as individual units. This puts these resorts at a SIGNIFICANT competitive disadvantage when it comes to valuation of property and resale opportunities.

Resorts who happen to be in LDAs can add rental units to their resorts and slips to their boat docks, thereby expanding their businesses and improving their property values. Resorts which are not in LDAs cannot. This puts resorts who, by chance, happen to be outside of LDAs, at a serious competitive disadvantage.

- 1. One recommendation I have is to allow current Resort Leases to be converted to Private, Residential docks so that ALL Resorts have the option to go private like Lakepoint Resort (in Isabella, MO) did in the early 1990s. There is no reason NOT to allow this the docks will stay where they are and this would not create additional development on the lake.
- Continue to maintain the boat ramp at Spring Creek Park this is widely used by Ozark County residents and numerous resorts on HH Highway.
- 3. I would like to see Waverunners (PWCs) limited to the times of 10 a.m. 6 pm. during the summer months. Early morning and late evening should be times reserved for fishing and skiing.
- 4. I would like to see fishing restored to the way it was in the 1960s and 1970s. This would require cooperation between the USACE, Arkansas Fish & Game and Missouri Department of Conservation. This would increase use of the Lake in the spring, fall and winter.

 From:
 Coburn, Dana O SWL

 To:
 CESWL-BS Master Plan

 Cc:
 Porter, Tony SWL

Subject: Fw: BS Master Plan comment (UNCLASSIFIED)

Date: Tuesday, September 30, 2014 3:24:09 PM

---- Original Message -----From: Driver, Laurie SWL

Sent: Tuesday, September 30, 2014 03:09 PM Central Standard Time

To: Coburn, Dana O SWL

Subject: BS Master Plan comment (UNCLASSIFIED)

Classification: UNCLASSIFIED

Caveats: NONE

-----Original Message-----

Privacy Act of 1974, 5 U.S.C. § 552a(b)

Sent: Tuesday, September 30, 2014 3:09 PM

To: Driver, Laurie SWL

Subject: [EXTERNAL] Re: test (UNCLASSIFIED)

Ms. Driver, These CESWL addresses do not seem to operate. Please forward my input to the proper address. Thank you.

Thank you for accepting inputs for such an important project.

The things that are most important to me about the lake is the clean water, safe environment, and serenity.

My interest is primarily in the Music Creek area. I enjoy the level of activity that exists there now. I would support and would vote for the area and any proposed development be kept or changed to a low density level.

Thank you for the opportunity to participate in the process. I will continue to be in touch as the updated plan progresses.

Regards,

Privacy Act of 1974, 5 U.S.C. §

2014 3:06 PM, "Driver, Laurie SWL" <Laurie.T.Driver@usace.army.mil>

wrote:

Classification: UNCLASSIFIED

Caveats: NONE

Classification: UNCLASSIFIED

Caveats: NONE

9/17/2014

Dana Coburn


Re: Bull Shoals Lake Master Plan Revision

A major concern I have with the plan revision is the potential removal of private boat dock zones on this lake. In the past 5-10 years the siting requirement or rules have become so restrictive for permitting of private docks that it has almost become a moratorium on any new permits.

There may be the temptation from within the Corps that a number of these zones should be removed because of non-use or no applications for permits. It is my opinion that the siting requirements (200' from take line maximum) are way to restrictive and unreasonable considering the average distances of the take line to water's edge.

It is my suggestion that there be no removal of any dock zones and more flexibility be allowed in permitting. Consideration should be given to reasonable proposals to trade or modify zones that otherwise are unusable. I realize that some of my comments will be more applicable to the shoreline management plan, but still these are important points to make now.

Sincerely,





Please use this form to respond to the following three questions that will be asked in this workshop. You may also use this form to provide additional comments about how you would like to see the Bull Shoals Lake Master Plan revised or on the issues that should be studied before a decision is made on Master Plan revisions.

Feel free to take an extra form and send it back by September 30, 2014, to USACE at the addresses below.

How would you like to see Bull Shoals Lake in 20 years?

Privacy Act of 1974,	5 U.S.C. § 552a(b)
----------------------	--------------------

the sharelines. I want to see the lake Jas
natural as it is now.
What about Bull Shoals Lake is most important to you? What is the least important to you?  The most in present thing to me about Bull Shoals  Lake is the tremendous access to fishing and  funting and being able to enjoy these extentions  without crowds. The beautiful naturalness of  the lake is a luse to many who wish flore. The  least important thing about the lake is any further developed  what changes, if any, would you like to see at the lake? I would like to see Lakeniae  of city sewage. I feel all efforts should be made to ensure  that our waster angles, remain sure this lake takes on the
Additional comments on the Master Plan Revision or about issues that should be studied:
Pay attention to the trout fishing economy on the White
are effecting the fishing industry. Make sure that
Comments may be submitted via mail, email, fax or the project website with attention to: Dana Coburn, Chief, Environmental Branch, Planning and Environmental, USACE, Little Rock District, P.O. Box 867, Little Rock, AR 72203.  Fax: (501) 324-5605, Email: CESWL-BSMasterPlan@usace.army.mil
Website: http://go.usa.gov/5hGF
Written comments must be postmarked, e-mailed, faxed, or otherwise submitted by September 30, 2014.  S. Renember that when people come here they do do for Age  (optional)  O  O  O  O
the beautyand remoteress of the lake. Let's Keep



Please use this form to respond to the following three questions that will be asked in this workshop. You may also use this form to provide additional comments about how you would like to see the Bull Shoals Lake Master Plan revised or on the issues that should be studied before a decision is made on Master Plan revisions.

Feel free to take an extra form and send it back by September 30, 2014, to USACE at the addresses below.

Privacy Act of 1974	, 5 U.S.C. §	§ 552a(b)
---------------------	--------------	-----------

Clean	you like to see Bu as it is				live down here	
The cl					east important to you? _ utiful place to	
Least in	mportant wa	ould be t	he rules	+ regulat	ions of the Corp	5
Woodas	rd Park-	to be r	eworked	and raise	poat ramp at ed to be more toget rid of the rea of Moore Ben	e
Additional c	comments on the	Master Plan I	Revision or ab	out issues th	at should be studied:	
	ntal Branch, Planning	and Environmen		Rock District, P.	tention to: Dana Coburn, Chief, O. Box 867, Little Rock, AR 7220	
	, 4,,,, (50)		e: http://go.usa.g			
Writter	n comments must be				itted by September 30, 2014.	
Age	18-29	30 – 40	41 – 50	51 – 64	65 and older	

(optional)



Please use this form to respond to the following three questions that will be asked in this workshop. You may also use this form to provide additional comments about how you would like to see the Bull Shoals Lake Master Plan revised or on the issues that should be studied before a decision is made on Master Plan revisions.

D .		$0.7$ $\hat{A}$ $= 1$		
Privacy	Act of 19	974, 5 L	J.S.C. §	552a(b)

	00	0			
How would you But I wheeling	ou like to see B	ull Shoals Lak Ke to se s for	e in 20 years e more Free P	Basic places, minitiv	ally the same, areas to go 4- ecamping.
Not It the oth Not a p Mostly	is not so	lar + C acation al peop	ed as rowded or reserve	Table Res.	I Like that, it is where I go is oded.
our Boa	mments on the	e them.	More	olace's 7	at should be studied:
Comments	may be submitted	via mail, email, f	ax or the projec	t website with at	ttention to: Dana Coburn, Chief, .O. Box 867, Little Rock, AR 72203.
	Fax: (50	1) 324-5605, Em	100		e.army.mil
Written	omments must be		e: http://go.usa.		litted by September 30, 2014.
***********	Offilia indst be	because of a	manie a) (ames) of	and the contract of the contra	and the Colonian March and the production of the production of the second of the secon



Please use this form to respond to the following three questions that will be asked in this workshop. You may also use this form to provide additional comments about how you would like to see the Bull Shoals Lake Master Plan revised or on the issues that should be studied before a decision is made on Master Plan revisions.

Feel free to take an extra form and send it back by September 30, 2014, to USACE at the addresses below.

	4	ZZ-S (5 (8 (8 ) 8 )	W 4.50 - A	100	^	
How would you		L 0 - 1			user &	reandly
More ag	Rest BI	oints &	or wat	er + ca	mping it	se,
el would	like to	see the	corp S	urvey to	ic nocola	& desire
of the R	eople the	et uset	he lak	a. an	out of the	time
they jus	treemt	o be I	bothered	by p	cople.	
				What is the	east important to	you?
most in	rportan	tioth	at the.	land is	Mangy	ranaged
better	The car	p see	ms to	be in	are inter	rested
in Reop	le mana	gement	1 main	ly by	maret	nore
restric	tions)	0		0 0		
		in walle			2 22 . 22	2. to
What changes,			D () A D	more	access f	toins
opened	and m	anager	x bell	u.		
-		0	-			-
-						
Additional com	ments on the	Master Plan, F	Revision or ab	out issues th	at should be stud	lied:
Land m	anagemen	t upst	team fr	om the	lake, Co	pland
badly 1	roded.	Creek.	bede a	re not	kept cle	ant
the croe	be keep	cutting	newc	rannel	2. much	of the
old la	rm land	is no	wint	ie bott	om of the	lake
, 0					D	
Comments n	nay be submitted v	ia mail, email, f	ax or the project	website with a	tention to: Dana Cob	urn, Chief,
Environmental					O. Box 867, Little Roo	ck, AR 72203.
	Fax: (501	) 324-5605, Ema	il: CESWL-BSMa	sterPlan@usace	e.army.mil	
		Website	: http://go.usa.g	gov/5hGF		
Written co	mments must be	postmarked, e-n	nailed, faxed, or	otherwise subm	itted by September 3	0, 2014.
Age	18 – 29	30 – 40	41-50	51 – 64	65 and older	
(optional)						



Please use this form to respond to the following three questions that will be asked in this workshop. You may also use this form to provide additional comments about how you would like to see the Bull Shoals Lake Master Plan revised or on the issues that should be studied before a decision is made on Master Plan revisions.

Feel free to take an extra form and send it back by September 30, 2014, to USACE at the addresses below.

Privacy Act of 1974, 5 U.S.C. § 552a(b)
-----------------------------------------

				7	1 1:0 1 1
A	ou like to see Bu			1/1/5/	5 A Deputisul Take,
AND WE	1 1 1 1 1	0 throug	h the Wi	hole lake	and for the
MOST Pa	rt 175 616	earo.			
What about B	Bull Shoals Lake	is most impo	rtant to you?	What is the I	east important to you?
and the second second	samuals	A second of the		Camparoux	
for Fish	ing AND SW	imming.	Lo bove	+68 mos	t wonderful Jork
attenda	Uts that h	ove boen	here for	Sew years	5. They one helpful
and alu	Jays there	if you no	eed the	n. Weas	campers do our
part to	keep the pa	rkand	lake cle	an. This	is very important
to us. 1	Keep up th	e good	work!		
What change	s, if any, would y	ou like to se	e at the lake	would li	ke to see 50 AMA
Service 0	at this sigl	tolus o	Swimm	ing grea	would like to see
it open	earlierako	16/0se	later, I	believe i	we would use it
more 15	this were	to happ	ien,		
Additional co	mments on the M	Master Plan F	Revision or ab	out issues th	at should be studied:
					par
-					
***************************************					
	al Branch, Planning a	nd Environmen		Rock District, P.	tention to: Dana Coburn, Chief, O. Box 867, Little Rock, AR 72203.
			: http://go.usa.g		
Written	comments must be p				itted by September 30, 2014.
Age	18 - 29	30 - 40	41 - 50	51 - 64	65 and older

(optional)

Ball Shoals - army copps of engineers -

I write to tell you how much we appreciate the way the laheis, the way the woods are, the amount of care + concern put nowour natural resources, we love our I if of Self-Sustinary, I truly At hope there will be no Charge to the core line (who marks) or regulation about Cutting trees or more boat docks there are no need for more daks. This take is narrow is so many areas. lets Keeps things beaut. Inf thenho for mountine Privacy Act of 1974, 5 U.S.C. § 552a(b)



Please use this form to respond to the following three questions that will be asked in this workshop. You may also use this form to provide additional comments about how you would like to see the Bull Shoals Lake Master Plan revised or on the issues that should be studied before a decision is made on Master Plan revisions.

The second secon	n extra form and send	<u> </u>	/		
Privad	cy Act	of 19	74, 5	U.S.	C. § 552a(b
How would yo	ou like to see Bu	II Shoais Lak	e in 20 years:		
	Una	hanse	2		
What about B	ull Shoals Lake i	s most impo	rtant to you?	What is the I	east important to you?
	up the	share 1	line un	deve lap	ed
What changes	s, if any, would y	ou like to se	e at the lake?	?	
	More	Clean	electr	icity p	raduced,
Additional co	mments on the N	Aaster Plan F	Revision or ab	out issues th	at should be studied:
	l Branch, Planning a	nd Environmen		Rock District, P.	tention to: Dana Coburn, Chief, O. Box 867, Little Rock, AR 72203.
	1411 (302)		: http://go.usa.g		
Written o	comments must be p	ostmarked, e-r	nailed, faxed, or	otherwise subm	itted by September 30, 2014.
Age	18 – 29	30 - 40	41-50	51 – 64	65 and older
(optional)				B	



Please use this form to respond to the following three questions that will be asked in this workshop. You may also use this form to provide additional comments about how you would like to see the Bull Shoals Lake Master Plan revised or on the issues that should be studied before a decision is made on Master Plan revisions.

Feel free to take an extra form and send it back by September 30, 2014, to USACE at the addresses below.

Privacy	Act of 1974	, 5 U.S.C. §	552a(b)
			, ,

How would you like to see Bull Shoals Lake in 20 years? Much I. Kg; + is toda with low traffic and only a few businesses along the shoreline Access via private and public docks? I marrovements made to handle 695 level. Additional fish habitats
What about Bull Shoals Lake is most important to you? What is the least important to you?  Value quiet living on the lake with early access to  dark and water. Value great fishing. Wildland interface.
Least is more people traffic, and businesses.
What changes, if any, would you like to see at the lake? With Corps swport allowind individuals to help with control burns and forest management
Additional comments on the Master Plan Revision or about issues that should be studied:  Note: MC163: Sacress to Janes Point WMA as Well as  Many Citizens Aumos Ts a safety access issue.
Comments may be submitted via mail, email, fax or the project website with attention to: Dana Coburn, Chief, Environmental Branch, Planning and Environmental, USACE, Little Rock District, P.O. Box 867, Little Rock, AR 72203.  Fax: (501) 324-5605, Email: CESWL-BSMasterPlan@usace.army.mil
Website: http://go.usa.gov/5hGF

Written comments must be postmarked, e-mailed, faxed, or otherwise submitted by September 30, 2014.

41 - 50

51 - 64

65 and older

Age

(optional)

18 - 29

30 - 40



Please use this form to respond to the following three questions that will be asked in this workshop. You may also use this form to provide additional comments about how you would like to see the Bull Shoals Lake Master Plan revised or on the issues that should be studied before a decision is made on Master Plan revisions.

Feel free to take an extra form and send it back by September 30, 2014, to USACE at the addresses below.

Age

(optional)

18 - 29

# Privacy Act of 1974, 5 U.S.C. § 552a(b)

1	How would you like to see Bull Shoals Lake in 20 years? Presting less shoreline clutter, fewer private Doot docks. In order to accomplish these goals, Stop issue of any new private boot dock permits, as permit expire, should not be renewed unless docks meet new standards. Private docks need to be limited because it's probably a higher source of pollution-people carrying fuel, spilling it trying to fuel boots. Dock permits only should be transferable with the land transaction, otherwise resorts are selling talls & me have absenter owners that don't take care of the property as should be
	What about Bull Shoals Lake is most important to you? What is the least important to you?
1 1 1	Least important = generation of hydroelectric powder
1	What changes, if any, would you like to see at the lake? Those stated in the 1st item + would like to see free use of recreational areas launch & swim areas by residents (of all residents common hat adjoin the lake + reduce camping fees for the same They already pay a portion toward the use through higher property tax
-	Additional comments on the Master Plan Revision or about issues that should be studied:  No new rec. areas should be constructed until those that have been closed are re-opened and in use CIE Dozark Isle. Bull shouls park Engineer. When sites are re-built located parking areas above high water mark to avoid damage & help the folks get exercise
-	Comments may be submitted via mail, email, fax or the project website with attention to: Dana Coburn, Chief, Environmental Branch, Planning and Environmental, USACE, Little Rock District, P.O. Box 867, Little Rock, AR 72203, Fax: (501) 324-5605, Email: CESWL-BSMasterPlan@usace.army.mil
	Website: http://go.usa.gov/5hGF
	Written comments must be postmarked, e-mailed, faxed, or otherwise submitted by September 30, 2014.

65 and older

51 - 64



Please use this form to respond to the following three questions that will be asked in this workshop. You may also use this form to provide additional comments about how you would like to see the Bull Shoals Lake Master Plan revised or on the issues that should be studied before a decision is made on Master Plan revisions.

Privacy Act of 1971 5 11 9 C 8 552a(b)

Add. Ess.	loy Act	01 131	<del>т, о с</del>	.o.o.	3 33Za(b)
Privacy A	ct of 1974	., 5 U.S.(	C. § 552a	a(b)	
doc	now and kes so it	1 not	I let	of ada	
cle	an mat	ter, bea	entiful	slare	least important to you? line, the naiging it well zokerhment
Additional con	oullie.	(Noads)  Master Plan F	kept n	nous a	cciscibili for
Environmental	Branch, Planning a Fax: (501	and Environmen 1) 324-5605, Ema Website	tal, USACE, Little ail: <u>CESWL-BSMa</u> e: http://go.usa.g	Rock District, PasterPlan@usace gov/5hGF	ttention to: Dana Coburn, Chief, .O. Box 867, Little Rock, AR 72203. e.army.mil nitted by September 30, 2014.
Age (optional)	18 – 29	30 – 40	41 – 50	51 - 64	65 and older



Please use this form to respond to the following three questions that will be asked in this workshop. You may also use this form to provide additional comments about how you would like to see the Bull Shoals Lake Master Plan revised or on the issues that should be studied before a decision is made on Master Plan revisions.

Privac	y Act (	or 197	74, 5 l	J.S.C.	. § 552a(b)	)
Re-Jopen	and m compor	ounds (	rent trail	to on co		<u>:</u>
	and the second s				east important to you?	
is orgies	ted and	yeupict	11 11 11	uria been		z sol
Jan 26 m	ears, too	many	scope	dunt s	e bealise the	at
The Court	thing-		want i	to De	the Lake and 1	,
	KEEP the		line pri	texted!	THE ZURE OF THE T	
	e and a	nolity of	the wa	ter is d	e past 26 year	W.
	and cont				ecopic from por	eeu
			1		at should be studied:	
as Jours	ler of a h	iking on	oup-W	omes Ly	bing the Ozark	5-
Pison Cr	rate is the	e wors	t mark	ed - costu	sing master hat	was
	ng to help	but tel	I me je	de donit	want un supe	
					tention to: Dana Coburn, Chie	
		make a second of the second of the second			O. Box 867, Little Rock, AR 72	
	Fax: (501			sterPlan@usace	.army.mil	
111/111			http://go.usa.		thad by Cantambas 20, 2014	
written co	imments must be	postmarked, e-r	naneu, raxeu, or	otherwise subm	tted by September 30, 2014.	
Age	18 – 29	30 – 40	41 – 50	51 – 64	65 and older	
(optional)						



Please use this form to respond to the following three questions that will be asked in this workshop. You may also use this form to provide additional comments about how you would like to see the Bull Shoals Lake Master Plan revised or on the issues that should be studied before a decision is made on Master Plan revisions.

Feel free to take an extra form and send it back by September 30, 2014, to USACE at the addresses below.

Age

(optional)

18 - 29

30 - 40

41 - 50

65 and older

How would you like to see Bull Shoals Lake in 20 years? Prestine, fewer private boat dockpermits
ess shareline clutter. To accomplish these grass, stop issue of any new private hoat darkspurmits its permits expire - should not be renewed unless docks meet new standards (foam, solar). Private
locks need to be limited- it's probably a higher source of pollution People carrying fire & spilling trying
to fuel hours. Dock permits should be transferable with the land transaction - resorts now can sell
Individual stalls - we have absentee owners - don't take care of the property as should.
What about Bull Shoals Lake is most important to you? What is the least important to you?
least important - electricity
What changes, if any, would you like to see at the lake? - refer to the 1st question & answers. Also would like to see freuse of summareas & launch areas by residents of the counties that adjoin the lakes & reduce their camping fees. Those residents pay a pointion allready because of the higher property tax
Additional comments on the Master Plan Revision or about issues that should be studied:
No new rec areas until the ones that have been closed are re-opened +
in use For example Ozack Isle - Bull shouls engineer park (what an eye soil
damage & etc
Comments may be submitted via mail, email, fax or the project website with attention to: Dana Coburn, Chief,
Environmental Branch, Planning and Environmental, USACE, Little Rock District, P.O. Box 867, Little Rock, AR 72203.  Fax: (501) 324-5605, Email: CESWL-BSMasterPlan@usace.army.mil
Website: http://go.usa.gov/5hGF
Weitten comments must be protocolod a poiled found on abbouries or breitted by Control of 20, 2014



Please use this form to respond to the following three questions that will be asked in this workshop. You may also use this form to provide additional comments about how you would like to see the Bull Shoals Lake Master Plan revised or on the issues that should be studied before a decision is made on Master Plan revisions.

Feel free to take an extra form and send it back by September 30, 2014, to USACE at the addresses below.

11000000	DATIONS	· INVES	TMENG	INCENTI	VE3 WOULD BE
A BENE					
					east important to you?
PRISTIALL	SHORELI	ME & LAK	KE /BEA	UTY/L	AKE CLEANLINESS
			/		
HELOOP					= MND ECONOMIC = BIEEN BADLY
DAMAGE		SOCHE DI	USINESS	25/1/2	S OFER DAVE
Vinon GC					
CAMPGRO	DUND THE	BATAS	ROOMS A	RE NOT	ADEQUATE. THEY
GETTIE	PLIPWI	THPEOR	PLEDHOW	ERING	LIMITING ACCE
TOTOIL	E75				
	nments on the	and the contract of the contra	the second of th		at should be studied:
Additional con	ments on the	s Ove	ERALL.	PICNIC!	TABLES IS NEED
Additional con	nments on the	s Ove	ERALL.	PICNIC!	TABLES IS NEED
Additional con	nments on the 1	EYSHOU	ERALL.	PICNIC. BEENK	TABLES IS NEEDLE
Additional con CANCEL FOR SA WEVE C	AMPEDA:	CAKLAR	ERALL. WLDHAVE WO CAME	PICNIC. BEEN K.	TABLES IS NEED LE PACED.  ANNUALY SINCE
Additional con EANORI FOR SIG WEVE CA MUCH CA	AMPEDA:	ONKLAN	ERALL WLDHAVE WO CAME	PICNICE BEEN K GROUND 5 YRS, S	TABLES IS NEEDLE
Additional con  ANCEL  FOR SA  WEVE CA  MUCH CA  Comments of	AMPED A- may be submitted Branch, Planning	ONKLAN ONKLAN ONKLAN ONKLAN ONKLAN ON ONE ON Via mail, email, f and Environment	ER ALL ELD FIAVE ENT IN A fax or the project tal, USACE, Little	BEEN K.  GROUND  5 YR5. 5  website with at Rock District, P	ANNUALY SINCE  COME BAD MOVEST  ACTUAL OF THE STATE OF TH
Additional con  ANCEL  FOR SA  WEVE CA  MUCH CA  Comments of	AMPED A- may be submitted Branch, Planning	OAKLAN OAKLAN Via mail, email, f and Environment 1) 324-5605, Email	ER ALLO FLAVE  END CAME  ENT IN A  Fax or the project  tal, USACE, Little  ail: CESWL-BSMa	BEEN K.  GROUND  Website with at Rock District, Planeusace	ANNUALY SINCE  COME BAD MOVEST  ACTUAL OF THE STATE OF TH
Additional con  ANCEL  FOR SE  WEVE CO  MUCH COMMENTS I  Environmental	AMPED A: may be submitted branch, Planning a Fax: (501	OAKLAND OF TOAKLAND OF TOAKLAN	ER ALL END CAME ENT NA ENT	BEEN K.  GROUND  Website with at Rock District, PlasterPlan@usace  gov/5hGF	ANNUALY SINCE  COME BAD MOVES D  Itention to: Dana Coburn, Chief,  O. Box 867, Little Rock, AR 72203.
Additional con  ANCE  FOR SE  WEVE COMMENTS OF Environmental	AMPED A: may be submitted branch, Planning a Fax: (501	OAKLAND OF TOAKLAND OF TOAKLAN	ER ALL END CAME ENT NA ENT	BEEN K.  GROUND  Website with at Rock District, PlasterPlan@usace  gov/5hGF	ANNUALY SINCE  COME BAD MOVEST  ACTUAL OF THE STATE OF TH
Additional con  ANCE  FOR SE  WEVE COMMENTS OF Environmental	AMPED A: may be submitted branch, Planning a Fax: (501	OAKLAND OF TOAKLAND OF TOAKLAN	ER ALL END CAME ENT NA ENT	BEEN K.  GROUND  Website with at Rock District, PlasterPlan@usace  gov/5hGF	ANNUALY SINCE  COME BAD MOVES D  Itention to: Dana Coburn, Chief,  O. Box 867, Little Rock, AR 72203.



Please use this form to respond to the following three questions that will be asked in this workshop. You may also use this form to provide additional comments about how you would like to see the Bull Shoals Lake Master Plan revised or on the issues that should be studied before a decision is made on Master Plan revisions.

	^	1		
Privacy	Act of	1974, 5	U.S.C.	§ 552a(b)

-+11	a wito	terness	Take		
3/1/					
What about Bu	II Shoals Lake i	s most impor	tant to you?	What is the le	east important to you?
5 cenic	avality				
	2 1		/		
Α.	ist deli	clop min 1	1		
Comper	cial (VCV)	cy of many			
Occasion	al Patro	13 70 (	e at the lake?	700	rees
Perm ; +5 Additional con	to remo	ve dead Master Plan R	or discretision or ab	out issues the	at should be studied:
Permits Additional con	to remove	Master Plan R	evision or ab	out issues the	at should be studied:
Perm ; +5 Additional con	to remo	Ve Jead  Master Plan R	evision or ab	out issues the	at should be studied:
Permits  Additional con  Where their  Byed or	to removements on the Mandicappo	Master Plan R	evision or ab	out issues the	at should be studied:
Permits  Additional con  Where their  Byed or	to remove	Master Plan R  Ks 9, VC  A Deap	evision or above	out issues the	tention to: Dana Coburn, Chief,
Comments Environmenta	may be submitted of Branch, Planning a Fax: (501	Master Plan R  Ks 9, VC  A Deap  Via mail, email, for and Environment  1) 324-5605, Email  Website	ax or the project tal, USACE, Little ail: CESWL-BSMa e: http://go.usa.g	out issues the management of t	tention to: Dana Coburn, Chief, O. Box 867, Little Rock, AR 72203.
Comments Environmenta	may be submitted of Branch, Planning a Fax: (501	Master Plan R  Ks 9, VC  A Deap  Via mail, email, for and Environment  1) 324-5605, Email  Website	ax or the project tal, USACE, Little ail: CESWL-BSMa e: http://go.usa.g	out issues the management of the control of the con	tention to: Dana Coburn, Chief,
Perm +5 Additional con Where their Byed or Comments Environmental	may be submitted of Branch, Planning a Fax: (501	Master Plan R  Ks 9, VC  A Deap  Via mail, email, for and Environment  1) 324-5605, Email  Website	ax or the project tal, USACE, Little ail: CESWL-BSMa e: http://go.usa.g	out issues the management of the control of the con	tention to: Dana Coburn, Chief, O. Box 867, Little Rock, AR 72203.



Please use this form to respond to the following three questions that will be asked in this workshop. You may also use this form to provide additional comments about how you would like to see the Bull Shoals Lake Master Plan revised or on the issues that should be studied before a decision is made on Master Plan revisions.

Feel free to take an extra form and send it back by September 30, 2014, to USACE at the addresses below.

ow would you	ı like to see Bull	l Shoals Lake	in 20 years?	Dus	+ like it	18
Mat about Bu	III Shoals Lake is 2 - Wate septic tou	s most import	tant to you? I	What is the le	people use hecome mo	?
Camp	Grounds -	- Add +	o pollut	ion		
What changes	, if any, would y	ou like to see	ran p	Batter	lighting sys	g (coo
af Au	cker for	Master Plan R	evision or ab	out issues tha	at should be studied:	
af Au	cker for	Master Plan R	evision or ab	out issues tha	at should be studied:	
Additional con	ments on the N	Master Plan R	evision or about the project tal, USACE, Little	website with at Rock District, P. sterPlan@usace	tention to: Dana Coburn, O. Box 867, Little Rock, Al	Chief,
Comments Environmental	may be submitted via Branch, Planning a	via mail, email, fand Environment	evision or about the project tal, USACE, Little bill: CESWL-BSMa	website with at Rock District, P. sterPlan@usace	tention to: Dana Coburn, O. Box 867, Little Rock, Al	Chief, R 72203
Additional con Limit	may be submitted via Branch, Planning a	via mail, email, fand Environment	evision or about the project tal, USACE, Little bill: CESWL-BSMa	website with at Rock District, P. sterPlan@usace	tention to: Dana Coburn, O. Box 867, Little Rock, Al	Chief, R 72203



Please use this form to respond to the following three questions that will be asked in this workshop. You may also use this form to provide additional comments about how you would like to see the Bull Shoals Lake Master Plan revised or on the issues that should be studied before a decision is made on Master Plan revisions.

Feel free to take an extra form and send it back by September 30, 2014, to USACE at the addresses below.

Uld	u lika ta san Bu	II Shoole Lake	in 20 years	MILL	+ AS 18 63	Now
would you	и нке то ѕее ви	II Shoais Lake	in 20 years	7010	113 11 60	70-00
-						
What about Bu	ıll Shoals Lake i	s most impor	tant to you?	What is the	least important	to you?
PERREH AND	17/0N X	TO URISM PARODUTIO	1 AUT	HOUSH W	081/104814	Flood (de)
MUNICIDI	, if any, would y	rave Mo	Ney INC.	MARIOS IEN St	J COUNTRE	-1 other versy
				out issues th	nat should be st	udied:
				A CONTRACTOR	ew rupeo	
to MAR	rodo Econ	ony of r	CEAL EST	97e + 78	WEISM	
Comments n Environmental	Branch, Planning a	ria mail, email, fa nd Environment ) 324-5605, <b>Ema</b>	al, USACE, Little	Rock District, F	ttention to: Dana C 2.O. Box 867, Little e.army.mil	Coburn, Chief, Rock, AR 72203.
		Website	http://go.usa.	gov/5hGF		
Written co	omments must be p	oostmarked, e-m	ailed, faxed, or	otherwise subn	nitted by Septembe	er 30, 2014.
Age	18 – 29	30 – 40	41-50	51-64	65 and older	
(optional)	$\circ$	$\bigcirc$	$\bigcirc$	$\bigcirc$	$\bigcirc$	



Please use this form to respond to the following three questions that will be asked in this workshop. You may also use this form to provide additional comments about how you would like to see the Bull Shoals Lake Master Plan revised or on the issues that should be studied before a decision is made on Master Plan revisions.

Privacv	Act of 1	974.	5 U.S.C.	§ 552a(b)
i iivacy	/ (Ot OI	011,		3 0024(8)

Hat about BU	III Shoals Lake i	s most impor	tant to you?	What is the le	east important to you?
2110- 1	OMMECIAL	DEVELON	OMENT O	E LAVE	FRONT
EAST TO	WANTA	NOZER	LAKED	1-111	ZARKS WITH
WALL TO	WALL CO	NDOS.			
			5 5 7 TO V 5	المحادثات	· - DADINI
				12 20 1 1 1 1 1 1 1 1 1 1 1 1 1 1 1 1 1	4 C 12 1 1 146 16 15
hat changes	, if any, would y	ou like to see	e at the lake?	146 014	3 1 - 05 - 05
What changes	, if any, would y	veropin of A	e at the lake?	OLI ONES 3	HOULD BE RESTERED
Vhat changes	, if any, would y	you like to see	e at the lake?	OLI ONES S	HOULD BE RESTERED
Vhat changes	, if any, would y	ou like to see	e at the lake?	OLI ONES S	HOGED BE RESTERED
N EYESORE	FEFORE DE	VERDPING K	1 5/163 A	ely ones s	MOULD BE NOSTERED
N EYESORE	FEFORE DE	VERDPING K	1 5/163 A	ely ones s	HOULD BE RESTORED  at should be studied:
N EYESORE	FEFORE DE	VERDPING K	1 5/163 A	ely ones s	MOULD BE NOSTERED
N EYESORE	FEFORE DE	VERDPING K	1 5/163 A	ely ones s	MOULD BE NOSTERED
N EYESORE	FEFORE DE	VERDPING K	1 5/163 A	ely ones s	MOULD BE NOSTERED
Additional con	nments on the M	Master Plan R	evision or ab	out issues th	at should be studied:
Additional con	nments on the M	Master Plan R	evision or ab	out issues the	at should be studied:
Additional con	may be submitted v	Vaster Plan R	evision or ab	out issues the	at should be studied: tention to: Dana Coburn, Chief, O. Box 867, Little Rock, AR 7220
Additional con	may be submitted v	via mail, email, frand Environment	exision or ab	out issues the	at should be studied: tention to: Dana Coburn, Chief, O. Box 867, Little Rock, AR 7220
Comments Environmenta	may be submitted via Branch, Planning a Fax: (501	via mail, email, fand Environment ) 324-5605, Ema	ax or the project tal, USACE, Little ail: CESWL-BSMa	out issues the website with at Rock District, P. sterPlan@usace	at should be studied: tention to: Dana Coburn, Chief, .O. Box 867, Little Rock, AR 7220
Comments Environmenta	may be submitted via Branch, Planning a Fax: (501	via mail, email, fand Environment ) 324-5605, Ema	ax or the project tal, USACE, Little ail: CESWL-BSMa	out issues the website with at Rock District, P. sterPlan@usace	at should be studied: tention to: Dana Coburn, Chief, O. Box 867, Little Rock, AR 7220
Additional con  Comments Environmenta	may be submitted via Branch, Planning a Fax: (501	via mail, email, fand Environment ) 324-5605, Ema	ax or the project tal, USACE, Little ail: CESWL-BSMa	out issues the website with at Rock District, P. sterPlan@usace	at should be studied: tention to: Dana Coburn, Chief, .O. Box 867, Little Rock, AR 7220



Please use this form to respond to the following three questions that will be asked in this workshop. You may also use this form to provide additional comments about how you would like to see the Bull Shoals Lake Master Plan revised or on the issues that should be studied before a decision is made on Master Plan revisions.

Feel free to take ar	n extra form and sen	d it back by Septe	mber 30, 2014, to	USACE at the add	resses below.
<b>PLINA</b>	icy Ac	t of 1	974,	5 U.S	S.C. § 552a(b
A					
E					
15. No	LARGE I W BOAT	SUREDURES	NON	EW CAR	STAY THE WAY IT NEGROUNDS AND TEUL KEEP IT
PRESEN AREAS	TLY HA	DRTANI VE. TH RE VIS	E LEAS	RESERV TIMPO	least important to you?  //NG NHAT WE  CTANT IS INCREASING T'S CONSERVE, NO
ASIDE	> AREAS	OR WA	NO MO	RE BOA	TROCKS, SET HKE ROARDING AND
Additional con	nments on the	Master Plan F	Revision or al		at should be studied: (1) HEN
WATER	BECONK ARE CL	ESPECT	THEIR	BEAUTY PANS	THE ROADS AND THE WATERS AND
	Branch, Planning	and Environmen	tal, USACE, Little		tention to: Dana Coburn, Chief, O. Box 867, Little Rock, AR 72203.
	, 2 1003		: http://go.usa.g		CWITITY FILLI
Written co	omments must be	postmarked, e-n	nailed, faxed, or	otherwise subm	itted by September 30, 2014.
Age (optional)	18 – 29	30 – 40	41 – 50	51 - 64	65 and older



Please use this form to respond to the following three questions that will be asked in this workshop. You may also use this form to provide additional comments about how you would like to see the Bull Shoals Lake Master Plan revised or on the issues that should be studied before a decision is made on Master Plan revisions.

Feel free to take an extra form and send it back by September 30, 2014, to USACE at the addresses below.

	u like to see Bu	ii Silouis Luke	No d	HANGES	
					North Strong Control
/hat about B	ull Shoals Lake i	s most impor	tant to you?	What is the	east important to you?
	LEAST	IMPORT RESO	RTS DI	S DE	VEHR THE LIAKE
/hat changes	s, if any, would y	ou like to se	e at the lake?	PRIVATE	E DOCKS
dditional cor	mments on the M	Master Plan R	evision or ab	out issues th	nat should be studied:
dditional cor	nments on the M	Master Plan R	evision or ab	out issues th	nat should be studied:
Comments	may be submitted v I Branch, Planning a	ria mail, email, fa and Environment	ax or the project	website with a Rock District, F	ttention to: Dana Coburn, Chief, 2.O. Box 867, Little Rock, AR 72203.
Comments	may be submitted v I Branch, Planning a	ria mail, email, fa and Environment ) 324-5605, <b>Ema</b>	ax or the project	website with a Rock District, F sterPlan@usac	ttention to: Dana Coburn, Chief, 2.O. Box 867, Little Rock, AR 72203
Comments Environmenta	may be submitted v I Branch, Planning a Fax: (501	ria mail, email, fa ind Environment ) 324-5605, Ema Website	ax or the project cal, USACE, Little nil: CESWL-BSMa : http://go.usa.g	website with a Rock District, F sterPlan@usac ov/5hGF	ttention to: Dana Coburn, Chief, 2.O. Box 867, Little Rock, AR 72203
Comments Environmenta	may be submitted v I Branch, Planning a Fax: (501	ria mail, email, fa ind Environment ) 324-5605, Ema Website	ax or the project cal, USACE, Little nil: CESWL-BSMa : http://go.usa.g	website with a Rock District, F sterPlan@usac ov/5hGF	ttention to: Dana Coburn, Chief, P.O. Box 867, Little Rock, AR 72203 e.army.mil



Please use this form to respond to the following three questions that will be asked in this workshop. You may also use this form to provide additional comments about how you would like to see the Bull Shoals Lake Master Plan revised or on the issues that should be studied before a decision is made on Master Plan revisions.

Feel free to take an extra form and send it back by September 30, 2014, to USACE at the addresses below.

LAKE TO	TAKE YOUR CHILDREN. DULET and a good FAMILY FRIEN
QUIET,	
	TIMPORTANT TO ME IS NOTHING, I LOVE THE LAKE
Additional con	mments on the Master Plan Revision or about issues that should be studied:
Comments	may be submitted via mail, email, fax or the project website with attention to: Dana Coburn, Chief,
WATER (	QUALITY MID FLOOD PLAN
Comments Environmenta	may be submitted via mail, email, fax or the project website with attention to: Dana Coburn, Chief, I Branch, Planning and Environmental, USACE, Little Rock District, P.O. Box 867, Little Rock, AR 72203.  Fax: (501) 324-5605, Email: CESWL-BSMasterPlan@usace.army.mil  Website: http://go.usa.gov/5hGF
Comments Environmenta	may be submitted via mail, email, fax or the project website with attention to: Dana Coburn, Chief, I Branch, Planning and Environmental, USACE, Little Rock District, P.O. Box 867, Little Rock, AR 72203.  Fax: (501) 324-5605, Email: CESWL-BSMasterPlan@usace.army.mil



65 and older

Please use this form to respond to the following three questions that will be asked in this workshop. You may also use this form to provide additional comments about how you would like to see the Bull Shoals Lake Master Plan revised or on the issues that should be studied before a decision is made on Master Plan revisions.

Feel free to take an extra form and send it back by September 30, 2014, to USACE at the addresses below.

## Privacy Act of 1974, 5 U.S.C. § 552a(b)

	e to see Bull Shoals Lake in 20 years?
	o for apudos, massive docks and Party boat
risting w	
	ins on the shoreline - UNK
	noals Lake is most important to you? What is the least important to you?
Day not to	Siching & Sulimming
Least import	ant-lakelevels
	ny, would you like to see at the lake? Albus docks to be moved land owner if lake access available.
Closer to	land moner if lake access available.
closer to	nitaring Compoles & fires on holidays  nts on the Master Plan Revision or about issues that should be studied:
Closer to	nitaring Compets & fires on holidays  note the Master Plan Revision or about issues that should be studied:
Closer to	nitoring Campeles & fires on holidays  Into on the Master Plan Revision or about issues that should be studied:  Lake bodys  enforcement g Corp work closely regarding  we submitted via mail, email, fax or the project website with attention to: Dana Coburn, Chief, ch, Planning and Environmental, USACE, Little Rock District, P.O. Box 867, Little Rock, AR 72203

41 - 50

30 - 40

18 - 29

Age

(optional)



Privacy Act of 1974, 5 U.S.C. § 552a(b)

the state of the s	u like to see Bu	Ill Shoals Lak	e in 20 years		eline remain
or of	V	mercia	lden	lepmei	10 to the connes
Develo	4	1 2 1:	3 Corp	1/2	ground 1 Boat Dock
Ramps	between	9 125	1 Dai	n (eit	ler shove)
Develo	primit	we can	ping a	ea > b	out in only on upper
What about B	ull Shoals Lake	is most impo	rtant to you?	What is the	least important to you?
	point th	e show		indeve	CA THE STREET STREET
	10				, , , , , , , ,
n-4. P			000 154	- Mari	sol sol our for.
451 . 8	nowagu	y ala	Clowin	Chang	Titol de gou
John S. A. Land	and the least		8	00	1110000 - 11000
	, if any, would	Committee of the commit	the first of the second	1	liberal allowing
C . 1	areas a	llow in	1	odes to	Their proper 4
2xpand	de nevm	1.1	FSS we fo	w new	neverts eigh vew
Drawing	for new	nevmot	5 11/2c	9116 Fd	as etc.
011	· ·			0 /	at should be studied:
Allon	2/1	owner	5 70	deplay	no walke
500	ge willy	N 20-	30900	12,00	audes,
Corp	s & loca	l/ cont	-54to	lawer	forcement work.
Mon		dutorcu	4 laws	Vuler	re: Shoneline vull
			1	website with at	tention to: Dana Coburn, Chief,
					O. Box 867, Little Rock, AR 72203.
	Fax: (501	) 324-5605, Ema	ail: CESWL-BSMa	sterPlan@usace	e.army.mil
		Website	: http://go.usa.g	ov/5hGF	
	omments must be	postmarked, e-n	nailed, faxed, or	otherwise subm	itted by September 30, 2014.
Written c					
Written c	18 – 29	30 – 40	41 - 50	51 - 64	65 and older



Please use this form to respond to the following three questions that will be asked in this workshop. You may also use this form to provide additional comments about how you would like to see the Bull Shoals Lake Master Plan revised or on the issues that should be studied before a decision is made on Master Plan revisions.

Privac	cy Act	of 19	74, 5	U.S.C	C. § 552a(b)
How would you		all Shoals Lak ent Hea tis no	TS D4 "	then I has bee	will be well would like to many you
Most i	mpo Mant	is its	ratural Table 13	setting Korl	east important to you? . Not having the Ke of the Oral K. Would Say lake
for any	If any, would	It don	re proper	oat Sta	allowance for 13 no leason 11 to part their at should be studied:
Just	please e	examine	the p	rivate	dock issue
	Branch, Planning	and Environmen 1) 324-5605, <b>Em</b>	ital, USACE, Little ail: CESWL-BSM	e Rock District, PasterPlan@usace	tention to: Dana Coburn, Chief, O. Box 867, Little Rock, AR 72203 .army.mil
Written co	omments must be		e: http://go.usa. mailed, faxed, or	State of the same of the same of	itted by September 30, 2014.
Age (optional)	18-29	30 – 40	41 – 50	51 - 64	65 and older



Please use this form to respond to the following three questions that will be asked in this workshop. You may also use this form to provide additional comments about how you would like to see the Bull Shoals Lake Master Plan revised or on the issues that should be studied before a decision is made on Master Plan revisions.

Feel free to take an extra form and send it back by September 30, 2014, to USACE at the addresses below.

4 4	u like to see Bu	,		1	ed racing boo
with Ic	und engi	mes dio	turbing.	The ge	aceful lake.
	V		- '-		
Vhat about Bi Control Lake Not al		Jacks.	Not all	sung 1	east important to you?  Le become life Line beautifu Lake
What changes	, if any, would y	you like to see	e at the lake?		
					at should be studied:
					at should be studied:
Additional con	nments on the I	Master Plan R	evision or ab	out issues the	tention to: Dana Coburn, Chief, O. Box 867, Little Rock, AR 72203.
Comments Environmenta	may be submitted of Branch, Planning a Fax: (501	via mail, email, fand Environment 1) 324-5605, Ema	ax or the project tal, USACE, Little iil: CESWL-BSMa	website with at Rock District, P. esterPlan@usace	tention to: Dana Coburn, Chief, O. Box 867, Little Rock, AR 72203.
Comments Environmenta	may be submitted of Branch, Planning a Fax: (501	via mail, email, fand Environment 1) 324-5605, Ema	ax or the project tal, USACE, Little iil: CESWL-BSMa	website with at Rock District, P. esterPlan@usace	tention to: Dana Coburn, Chief, O. Box 867, Little Rock, AR 72203.
Additional cor Comments Environmenta	may be submitted of Branch, Planning a Fax: (501	via mail, email, fand Environment 1) 324-5605, Ema	ax or the project tal, USACE, Little iil: CESWL-BSMa	website with at Rock District, P. esterPlan@usace	tention to: Dana Coburn, Chief, O. Box 867, Little Rock, AR 72203.



Please use this form to respond to the following three questions that will be asked in this workshop. You may also use this form to provide additional comments about how you would like to see the Bull Shoals Lake Master Plan revised or on the issues that should be studied before a decision is made on Master Plan revisions.

Feel free to take an extra form and send it back by September 30, 2014, to USACE at the addresses below.

1						
How would you Keep it	like to see Bu	ill Shoals Lak	e in 20 years much a	s possibi	e,	
77						$\equiv$
most impor	tanti W	e Karak	and sai	small sa	east important to you boats (14') er quality, also	
	tanti at					
What changes,	if any, would				nen boat dock	S.
Keep use	FREE a	+ the s	pring Cre	ek Acces	at should be studied: s area on HH picnic/camping	Hwy area,
Watch for	pollution	especial	ly from t	he Branso	n area upstre	am.
	ranch, Planning	and Environmen	tal, USACE, Little		tention to: Dana Coburn, C O. Box 867, Little Rock, AR .army.mil	
			e: http://go.usa.			
Written con	nments must be	postmarked, e-r	mailed, faxed, or	otherwise subm	itted by September 30, 20	14.
Age (optional)	18 – 29	30 – 40	41 – 50	51 – 64	65 and older	



Please use this form to respond to the following three questions that will be asked in this workshop. You may also use this form to provide additional comments about how you would like to see the Bull Shoals Lake Master Plan revised or on the issues that should be studied before a decision is made on Master Plan revisions.

Privacy Act of 1974, 5 U.S.C.	§ 552a(b
-------------------------------	----------

			Car No.	1 1	
as 2nd	u like to see Bu "highest	ill Shoals Lak	e in 20 years	ranking	Maintain it's rank
2. Rem	ain a w Jet ski	ondersu 5, Fast	Boats, e	g lake,	not a" Play Lake"
	Importan		rould n	ot like t	east important to you?
What changes	, if any, would	you like to se	e at the lake	None	
		.00.000.200			(
FROSION					at should be studied: 501L lake waters sor cattle
	With many	trees bei	ng remove	d - event	ually drainage will sino
	othe lake;				
the Lat		2 2015	mest a	evelopme	ents sor protecting
Comments r	may be submitted Branch, Planning	and Environmen	tal, USACE, Little		tention to: Dana Coburn, Chief, O. Box 867, Little Rock, AR 72203.
		Website	: http://go.usa.	gov/5hGF	
Written co	omments must be	postmarked, e-n	nailed, faxed, or	otherwise subm	itted by September 30, 2014.
Age	18 – 29	30 – 40	41 – 50	51 – 64	65 and older
(optional)				0	



Please use this form to respond to the following three questions that will be asked in this workshop. You may also use this form to provide additional comments about how you would like to see the Bull Shoals Lake Master Plan revised or on the issues that should be studied before a decision is made on Master Plan revisions.

Privacy	Act of	1974, 5	JU.S.C.	§ 552a(b)
				$\mathbf{J} = \mathbf{J} - \mathbf{J} \cdot \mathbf{J} \cdot \mathbf{J}$

				14	aget ne priche	- + 0/02
	developed				east us pristing	y f gea
beautia	11/1		Kon the	- 1		lavo
-10	n water + na		utv- I /11	1/	take-line" and n	alkto
	most everya		1	eriste to	e unique heristy	pf-
Bull Shoa	Os Läke!	- June 1	any affi	CAGAZO II	and a sund	
	ull Shoals Lake Water · Nat			What is the	east important to you?	
	d.		1 11			
No	Commercial	Develop	ment th	at threa	tens Bull Shoal	5
Lat	Ke-especia	ally in th	e North L	ast Am	n in Missouri	
Pro-	tect the U		tural 13	eauty of	the lake	<u> </u>
Additional cor	mments on the	The second secon			at should be studied:	
Lake	the ozarks	- Table Re	ock setc.	- 134K S	heals Lake 15 UM	194c
because	e it has re	mained is	elatively	pristine	+ clean - Please	
have	the Vision	to keep	it protect	ed- The	ie 15 no going i	back
once lt	has been	built 'up	of over	develope	d + commercia	112001
	l Branch, Planning a	and Environment		Rock District, P	tention to: Dana Coburn, Chie O. Box 867, Little Rock, AR 72	
		Website	: http://go.usa.g	ov/5hGF	Trucky	011
Written c	omments must be	postmarked, e-n	nailed, faxed, or	otherwise subm	itted by September 30, 2014.	
Age	18 – 29	30 – 40	41 – 50	51 – 64	65 and older	
(optional)		0			O did older	
44.45.000						
(optional)		$\bigcirc$	$\bigcirc$			



Please use this form to respond to the following three questions that will be asked in this workshop. You may also use this form to provide additional comments about how you would like to see the Bull Shoals Lake Master Plan revised or on the issues that should be studied before a decision is made on Master Plan revisions.

rivacy Act of 1974, 5 U.S.C. § 552a(b)

*					
1					
How would ve	u like to see Ru	II Shoals Lak	e in 20 years	, T	Wlike to see it
	NEW PRAK				
The second secon	EE High	<b>\</b>	- 1		
	ossible,	/		and my	co a manual
4,11	Carrier,	AL ORDE			
What about B	ull Shools Lake	is most impo	rtant to you?	What is the I	east important to you? Mos.
					Exshed ARDUNG it
		/	And the second s		used for activitie
					diffe and
	IF MANAGE		4	VASAF	showd Wildlife
Spretus	-/	men.	Ca, Ra		
		of Denis	til Kenes	afinal i	s abhorent to me
	->		Action to the same		
					Id like to see
				FREAS	REZONED to NOL
Allow to	hem to	OVER be	buill		
				T	
Additional cor	mments on the	Master Plan F	Revision or ab	out issues th	at should be studied:
would like	€ 10 SEE C	illent i	ASI MEN	15 AROUNG	I the lake protects
ANDEXTE	welld. I	to NOT EL	ink not	ditional	bool dock's ox for
to pay bo	of dock 3	hould b	E built	. AS A A	stucolist and Wete
Qualitys	peciplist,	I an inte	cested in	the Sta	dy of woter gapliz
the war	treshed,	and Bull	Shools.	LAKE AS	a water supply.
					tention to: Dana Coburn, Chief,
Environmenta					O. Box 867, Little Rock, AR 72203.
	Fax: (501	.) 324-5605, <b>Em</b>	ail: CESWL-BSMa	asterPlan@usace	.army.mil
		Website	e: http://go.usa.	gov/5hGF	
Written c	comments must be	postmarked, e-r	nailed, faxed, or	otherwise subm	itted by September 30, 2014.
Age	18 – 29	30 – 40	41 – 50	51 - 64	65 and older
(optional)					



Please use this form to respond to the following three questions that will be asked in this workshop. You may also use this form to provide additional comments about how you would like to see the Bull Shoals Lake Master Plan revised or on the issues that should be studied before a decision is made on Master Plan revisions.

Privacy	Act of	1974, 5	U.S.C. §	§ 552a(	b)
		,		•	

More h	andicap ac	cess to Lak	e, Make	t friends	y for tourists, busines
Landowner	s + fislerman				
	ull Shoals Lake				east important to you?
What changes	, if any, would	you like to se	e at the lake?	NO EPA	I would Rather see
Lake wa	den State	Conservat	ION Dept.	than The	EPA
Additional cor		Master Plan F	Revision or ab	out issues th	at should be studied:
Additional cor	nments on the	Master Plan F	Revision or ab	out issues th	at should be studied:
Additional cor	ments on the	Master Plan F wke alow via mail, email, f and Environmen	Revision or ab	out issues the website with at Rock District, P	at should be studied: tention to: Dana Coburn, Chief, O. Box 867, Little Rock, AR 72203.
Additional cor	ments on the	Master Plan F	Revision or ab	website with at Rock District, P	at should be studied: tention to: Dana Coburn, Chief, O. Box 867, Little Rock, AR 72203.
Additional cor	may be submitted Fax: (50)	Master Plan F a Ke a Low via mail, email, f and Environment 1) 324-5605, Ema	Revision or ab	website with at Rock District, PosterPlan@usace	at should be studied: tention to: Dana Coburn, Chief, O. Box 867, Little Rock, AR 72203.
Additional cor	may be submitted Fax: (50)	Master Plan F a Ke a Low via mail, email, f and Environment 1) 324-5605, Ema	Revision or ab	website with at Rock District, PosterPlan@usace	at should be studied: tention to: Dana Coburn, Chief, O. Box 867, Little Rock, AR 72203.



Please use this form to respond to the following three questions that will be asked in this workshop. You may also use this form to provide additional comments about how you would like to see the Bull Shoals Lake Master Plan revised or on the issues that should be studied before a decision is made on Master Plan revisions.

Feel free to take an extra form and send it back by September 30, 2014, to USACE at the addresses below.

1 11vacy Act of 1914, 5 0.5.C. 3 552a(b)
How would you like to see Bull Shoals Lake in 20 years? I would like to see the lake as clean or cleaner than now with usage that supports a good economy but not so crowded enjoyment is diminished. Uncluttered shortine thealthy buffer zone.
What about Bull Shoals Lake is most important to you? What is the least important to you?
What changes, if any, would you like to see at the lake? Work with other fartners for a watershed plan that addresser issues like failing septic tanks to their problems that negatively impact Bull Sheals Lake
Additional comments on the Master Plan Revision or about issues that should be studied:  Continue to hold high standards for those leasing Corp land + managing facilities, contracting or leasing only to those viable entities that have a real flan and proven record.
Continue to well manage the buffer zone ground the lake
Comments may be submitted via mail, email, fax or the project website with attention to: Dana Coburn, Chief, Environmental Branch, Planning and Environmental, USACE, Little Rock District, P.O. Box 867, Little Rock, AR 72203.  Fax: (501) 324-5605, Email: CESWL-BSMasterPlan@usace.army.mil
Website: http://go.usa.gov/5hGF
Written comments must be postmarked, e-mailed, faxed, or otherwise submitted by September 30, 2014.

41 - 50

51 - 64

65 and older

Age

(optional)

18 - 29

30 - 40



Please use this form to respond to the following three questions that will be asked in this workshop. You may also use this form to provide additional comments about how you would like to see the Bull Shoals Lake Master Plan revised or on the issues that should be studied before a decision is made on Master Plan revisions.

Feel free to take an extra form and send it back by September 30, 2014, to USACE at the addresses below.

K 11 6 1 1-	1 st H.	II Shoals Lak	1 7		unty Regional Water
District 7		feels it			
to protect		ealth. We			
loost as an	das it is	now or b	-44		The state of the s
9			,,,,,,		
	ull Shoals Lake octant: Wate			What is the I	east important to you?
Vork with	, if any, would we other stake	you like to se helders a like failing	nd partn	ers to cre tanks and	ate a watershed plan other threats to
Nork with	other stake esses issues lity in Bull	holders a like faili Sheals Lat	nd parta ng septic le such a	ers to cre tanks and s Confined	Animal Feeding Operation
Nork with	other stake esses issues lity in Bull	holders a like faili Sheals Lat	nd parta ng septic le such a	ers to cre tanks and s Confined	eate a watershed plan other threats to Animal Feeding Operation hat should be studied:
Nork with	other stake esses issues lity in Bull	holders a like faili Sheals Lat	nd parta ng septic le such a	ers to cre tanks and s Confined	Animal Feeding Operation
Nork with	other stake esses issues lity in Bull	holders a like faili Sheals Lat	nd parta ng septic le such a	ers to cre tanks and s Confined	Animal Feeding Operation
Nork with	other stake esses issues lity in Bull	holders a like faili Sheals Lat	nd parta ng septic le such a	ers to cre tanks and s Confined	Animal Feeding Operation
Nork with hat addre yater guar has farms dditional con	other stake esses issues lity in Bull poultry barns nments on the 1	helders a like failing Sheals Lat etc) and p Master Plan R	end parting septices	ers to cre tanks and coutissues th	d other threats to Animal Feeding Operation nat should be studied:
Nork with	nay be submitted of Branch, Planning a	helders a like failing Sheals Lat etc) and p Master Plan R	ax or the project	ers to cre tanks and s Confined out issues the website with at Rock District, P	Animal Feeding Operation  at should be studied:  ttention to: Dana Coburn, Chief,  O. Box 867, Little Rock, AR 72203.
Nork with	nay be submitted of Branch, Planning a	via mail, email, fand Environmen	ax or the project	ers to cre tanks and s Confined sout issues the website with at Rock District, P	Animal Feeding Operation  at should be studied:  ttention to: Dana Coburn, Chief,  O. Box 867, Little Rock, AR 72203.
Comments i	may be submitted of Fax: (501	via mail, email, fand Environment	ax or the project tal, USACE, Little eil: CESWL-BSMa	website with an Rock District, Planter Book D	Animal Feeding Operation  at should be studied:  ttention to: Dana Coburn, Chief,  O. Box 867, Little Rock, AR 72203.
Comments i	may be submitted of Fax: (501	via mail, email, fand Environment	ax or the project tal, USACE, Little eil: CESWL-BSMa	website with an Rock District, Planter Book D	Animal Feeding Operation  at should be studied:  ttention to: Dana Coburn, Chief,  O. Box 867, Little Rock, AR 72203.  e.army.mil



Please use this form to respond to the following three questions that will be asked in this workshop. You may also use this form to provide additional comments about how you would like to see the Bull Shoals Lake Master Plan revised or on the issues that should be studied before a decision is made on Master Plan revisions.

Priva	cy Act	of 19	974, 5	U.S.	C. § 55	2a(b
How would you THE LAN CHRREN DEVELO	ou like to see Bu	Ill Shoals Lak	te in 20 years  IT 15.  LANCE WATURA	PETWEE SHORE	LD LIKE T EVE THERE N COMMER ELINE.	SES IS CIAL
What about B	ull Shoals Lake くり、BoATハ いつとひ・	is most impo	ertant to you?	What is the	east important to	you?
	RUALITIE		LD BE	LIMITE	D TO MAIN	TAIN
What changes	s, if any, would	you like to se	ee at the lake			
Additional cor	nments on the	Master Plan I	Revision or al	oout issues th	at should be studio	ed:
					tention to: Dana Cobu O. Box 867, Little Rock	
			ail: CESWL-BSMa	the state of the s	이동소() 1.1.1 - 시간 ( 1.1.2 - 1.1.1 ) 시간 ( 1.1.1 ) 시간 ( 1.1.1 )	
Section 1	al te al fall a de est		e: http://go.usa.g	- 10 mg		****
Written c	omments must be	postmarked, e-r	nailed, faxed, or	otherwise subm	itted by September 30	, 2014.
Age (optional)	18 – 29	30 - 40	41 – 50	51 – 64	65 and older	



Please use this form to respond to the following three questions that will be asked in this workshop. You may also use this form to provide additional comments about how you would like to see the Bull Shoals Lake Master Plan revised or on the issues that should be studied before a decision is made on Master Plan revisions.

Feel free to take an extra form and send it back by September 30, 2014, to USACE at the addresses below.

### Privacy Act of 1974, 5 U.S.C. § 552a(b)

	ou like to see Bull Shoals Lake in 20 years? I hope to see Bull Shoals Lake as it is now
	Bull Shoals Lake is most important to you? What is the least important to you?
	es, if any, would you like to see at the lake?
150	ee no need to enact changes.
7.1147	omments on the Master Plan Revision or about issues that should be studied:
7.1147	
Additional co	mments on the Master Plan Revision or about issues that should be studied:  s may be submitted via mail, email, fax or the project website with attention to: Dana Coburn, Chief, al Branch, Planning and Environmental, USACE, Little Rock District, P.O. Box 867, Little Rock, AR 72203
Additional co	omments on the Master Plan Revision or about issues that should be studied:  s may be submitted via mail, email, fax or the project website with attention to: Dana Coburn, Chief,

(optional)



Please use this form to respond to the following three questions that will be asked in this workshop. You may also use this form to provide additional comments about how you would like to see the Bull Shoals Lake Master Plan revised or on the issues that should be studied before a decision is made on Master Plan revisions.

Privac	y Act o	f 1974	·, 5 U.S	S.C. §	552a(b)
How would yo	u like to see Bu	ll Shoals Lake	e in 20 years?	The	Same
Most I Minima LEAST I	Shoals Lake  Aportont  Boat Tr  Aport Tr  Bull  I fany, would	Very shirt	Few Pec ik every to keep	ple, Pur thing is	east important to you? occ and quiet, important on way it is b
Additional con	nments on the	Master Plan R	Revision or ab	out issues th	at should be studied:
Environmental	Branch, Planning a Fax: (501	and Environmen 1) 324-5605, Ema Website	tal, USACE, Little ail: <u>CESWL-BSMa</u> e: http://go.usa.g	Rock District, P. sterPlan@usace gov/5hGF	tention to: Dana Coburn, Chief, O. Box 867, Little Rock, AR 72203. e.army.mil
Age (optional)	18 - 29	30 – 40	41 – 50	51 - 64	65 and older



Please use this form to respond to the following three questions that will be asked in this workshop. You may also use this form to provide additional comments about how you would like to see the Bull Shoals Lake Master Plan revised or on the issues that should be studied before a decision is made on Master Plan revisions.

Priva	cv Act	of 19	74.5	U.S.	C. § 552	a(b)
	<i>y</i> 1		, •		J J J J J	
1						
Haw would w	ou like to see Bu	ıll Choole Lak	o in 20 years	Trey	cy much	ame
now would ye		how.	e III 20 years	4.50	1	
				10 1 20 1		
What about B	ull Shoals Lake	is most impo	rtant to you?	What is the I	east important to yo	u?
Clean	- water	r ur	clubbo	red s	hore line.	
1	and In	in it.	VONN	ממו ליינים	1 spartun	
7	204 FG	MILLA	YELV	CONFICES	of other trains	7
Not 1	revy 118	Dogty 1	),			
What change	s, if any, would	you like to se	e at the lake	Lon	2	
Additional co	mments on the	Master Plan F	Revision or at	out issues th	at should be studied:	
						_
Comments	may be submitted	via mail, email, f	fax or the project	website with at	tention to: Dana Coburn,	Chief,
Environmenta			tal, USACE, Little ail: CESWL-BSMa		O. Box 867, Little Rock, Al	R 72203.
	Fax: (50)		e: http://go.usa.		Jarmy.tim	
Written	comments must be				itted by September 30, 20	014.
Ann	10 20	20 40	41 - 50	51-64	65 and older	
Age (optional)	18-29	30 – 40	41 - 50	51-64	os and older	



Please use this form to respond to the following three questions that will be asked in this workshop. You may also use this form to provide additional comments about how you would like to see the Bull Shoals Lake Master Plan revised or on the issues that should be studied before a decision is made on Master Plan revisions.

Privacy	Act of	1974,	5 U.S.	C. §	552a(b)
---------	--------	-------	--------	------	---------

How would yo	ou like to see Bu	ull Shoals, Lak	e in 20 years	2 Zebi	a Mussel Free	1
Kecogniz	ed as a mo	ajor dest	ination.	tor Famil	ies of protession	a/
events	•					
A Consi		ter Lev	el. Boa		east important to you? hes that can	
What change	s, if any, would	you like to se	e at the lake	An dare	ssive approach	-
to elem	inating Z	Zebra Mi	issels.	More Ca	upg tounds on	
Missouri	Side				70	
the state of the s					at should be studied:	
Liemin	ate the	OUT	event La	He stage	3.	
Set no	more the	n 2 Pow	ex Pool /	vels for	a Calender Year	
					0 0	,
	Boat Lounch					10
					tention to: Dana Coburn, Ch	
Environmenta				asterPlan@usace	O. Box 867, Little Rock, AR 7	2203.
	, and (22)		: http://go.usa.			
Written o	omments must be			The state of the same	itted by September 30, 2014	1
4.5		Ga. 10.		***	No. OVER STATE	
	40 00					
Age (optional)	18 – 29	30 – 40	41 – 50	51 - 64	65 and older	



Please use this form to respond to the following three questions that will be asked in this workshop. You may also use this form to provide additional comments about how you would like to see the Bull Shoals Lake Master Plan revised or on the issues that should be studied before a decision is made on Master Plan revisions.

Feel free to take an extra form and send it back by September 30, 2014, to USACE at the addresses below.

30 - 40

18 - 29

Age

(optional)

Drivocv	Act of 1974	FIISC 8	S 5520(h)
i iivacy		, 5 0.5.6.	z Joza(D)

BUATS	RAMIDSO WITH TIE UP DOCKS.
THE W	Il Shoals Lake is most important to you? What is the least important to you?
/hat changes	if any, would you like to see at the lake? Try TO KEEP  E WAY IT IS NOT LAKE OU ORANGS
MAPK  dditional con  NO  Ryrn	ments on the Master Plan Revision or about issues that should be studied:  NIEW PARKS ON BIG CREEK IT WOULD  IT IT'S CLOWDED NOW WITH BOATS From  TS A BOOK ON BOAT DOCK ROKES. TOO DIN
AS WH	nay be submitted via mail, email, fax or the project website with attention to: Dana Coburn, Chief,
Environmental	Branch, Planning and Environmental, USACE, Little Rock District, P.O. Box 867, Little Rock, AR 72203.  Fax: (501) 324-5605, Email: <a href="mailto:ceswl-BSMasterPlan@usace.army.mil">CESWL-BSMasterPlan@usace.army.mil</a> Website: http://go.usa.gov/5hGF
	amounts must be postmarked a mailed faved or otherwise submitted by September 30, 2014.

41 - 50

65 and older



65 and older

51 - 64

Please use this form to respond to the following three questions that will be asked in this workshop. You may also use this form to provide additional comments about how you would like to see the Bull Shoals Lake Master Plan revised or on the issues that should be studied before a decision is made on Master Plan revisions.

Feel free to take an extra form and send it back by September 30, 2014, to USACE at the addresses below.
Privacy Act of 1974, 5 U.S.C. § 552a(b)
How would you like to see Bull Shoals Lake in 20 years? I WOULD LIKE IT TO BE
THE WAY IT IS NOW. PUBLIC ACCESS & WASE THE SAME ON INCREMIED. SOME OF THE LAUNCH ACCESSES COULD USE
BIGGEN BETTEN PANKING AREAS. THE SWIM ANEAS AT
THE LAUNCH SITES QUID BE BIGGER, ALSO
What about Bull Shoals Lake is most important to you? What is the least important to you?
THAT THE LAKE ALWAYS BE ACCESSIBLE TO THE PUBLIC WHOSE TAXES SUPPORT IT. MOST IMPORTANT IS TO KEE THE EPA OUT OF ANY ACTIVITY CONCERNIN BULL SHOPES LAKE.
What changes, if any, would you like to see at the lake?
Additional comments on the Master Plan Revision or about issues that should be studied:
Comments may be submitted via mail, email, fax or the project website with attention to: Dana Coburn, Chief, Environmental Branch, Planning and Environmental, USACE, Little Rock District, P.O. Box 867, Little Rock, AR 72203.  Fax: (501) 324-5605, Email: CESWL-BSMasterPlan@usace.army.mil
Website: http://go.usa.gov/5hGF
Written comments must be postmarked, e-mailed, faxed, or otherwise submitted by September 30, 2014.

Age

(optional)

18 - 29

30 - 40



Please use this form to respond to the following three questions that will be asked in this workshop. You may also use this form to provide additional comments about how you would like to see the Bull Shoals Lake Master Plan revised or on the issues that should be studied before a decision is made on Master Plan revisions.

Privacy Act of 1974	5 U.S.C.	§ 552a(b)
---------------------	----------	-----------

The Charlet	and clean as	11 13 1	yacay .		
What about P	tull Shoals Lake i	s most impo	rtant to you?	What is the	least important to you?
Cleanlines	s most im os	tant C	and tions	of Roads	and accome by the
at put in	1 6 2nd 1	east ing	portal wa	uld be the	and accurability
-					
What change	r if any would w	ou like to co	a at the lake		
	s, if any, would y				hat HHO.t.
					g at HH put in
					g at HH put in
Mantax There ba	beentfoloxy	blir use	amas -	pantiules that	0
Mantax There is a	beentfoloxy	blir use	amas -	pantiules that	g at HH put in a ken at should be studied:
Mantax There is a	beentfoloxy	blir use	amas -	pantiules that	0
Mantax There is a	beentfoloxy	blir use	amas -	pantiules that	0
Mantax There is a	beentfoloxy	blir use	amas -	pantiules that	0
Mantan Thecase a	mments on the M	Alin usu Berning P. Master Plan F	arras -	pan huden	at should be studied:
Mantax Thecase and Additional con	mments on the M	Master Plan F	areas  Revision or ab	pan huded	at should be studied:
Mantax Thecase a	may be submitted vi	Master Plan R	Revision or ab	pan huded	tention to: Dana Coburn, Chie
Maintan Thecase a	may be submitted vi	Master Plan R	ax or the project	oout issues the Rock District, PasterPlan@usace	tention to: Dana Coburn, Chie
Comments Environmenta	may be submitted vial Branch, Planning ar	laster Plan F	ax or the project tal, USACE, Little iii: CESWL-BSMa	oout issues the website with at Rock District, PasterPlan@usace	tention to: Dana Coburn, Chie
Comments Environmenta	may be submitted vial Branch, Planning ar	laster Plan F	ax or the project tal, USACE, Little iii: CESWL-BSMa	oout issues the website with at Rock District, PasterPlan@usace	tention to: Dana Coburn, Chie .O. Box 867, Little Rock, AR 72



Please use this form to respond to the following three questions that will be asked in this workshop. You may also use this form to provide additional comments about how you would like to see the Bull Shoals Lake Master Plan revised or on the issues that should be studied before a decision is made on Master Plan revisions.

Feel free to take an extra form and send it back by September 30, 2014, to USACE at the addresses below.

# Privacy Act of 1974, 5 U.S.C. § 552a(b)

REOPEAT	DUAL AREA	S SHOULT	BE ST	BATEGICA	LLY PLACED	50 A
NOT 10 1	CREATE OV	ER - CROW!	DING	NIPO TON	NOT THE VENT	
What about B KEEPING MAIN TAI NEW ONE	M BEAU	TIFUL A	ND UNTO	- AREAS	east important to yo S POSSIBLE WITHOUT BU D BALANCE	LLDING
	s, if any, would	you like to se	e at the lake?			-
	CONGREGA				NHEREVER	
PEOPLE	CONGREGA	TE WITH	MUDIC	IAAL PIC		
PEOPLE	CONGREGA	TE WITH	MUDIC	IAAL PIC	K UPS	
Additional co	mments on the	Master Plan F	Revision or ab	out issues the	at should be studied tention to: Dana Coburn O. Box 867, Little Rock,	d:, Chief,
Additional co	mments on the	Master Plan F	Revision or ab	website with at Rock District, P. sterPlan@usace	at should be studied tention to: Dana Coburn O. Box 867, Little Rock,	d:, Chief,
Additional con  Comments Environmenta	mments on the may be submitted I Branch, Planning Fax: (50	via mail, email, f and Environmen 1) 324-5605, Email Website	Revision or above tal, USACE, Little ail: CESWL-BSMa	website with at Rock District, P. sterPlan@usace	at should be studied tention to: Dana Coburn O. Box 867, Little Rock,	, Chief, AR 72203.
Additional con  Comments Environmenta	mments on the may be submitted I Branch, Planning Fax: (50	via mail, email, f and Environmen 1) 324-5605, Email Website	Revision or above tal, USACE, Little ail: CESWL-BSMa	website with at Rock District, P. sterPlan@usace	tention to: Dana Coburn O. Box 867, Little Rock, A	, Chief, AR 72203.



Please use this form to respond to the following three questions that will be asked in this workshop. You may also use this form to provide additional comments about how you would like to see the Bull Shoals Lake Master Plan revised or on the issues that should be studied before a decision is made on Master Plan revisions.

Privacy Act of 1974, 5 U.S.C. § 552a(b)							
	Privacy	Act of	1974,	5 U.S	S.C. §	§ 552a(	<b>b</b> )

					COMMETCIAL.	
					commonumer	
The second secon					21734 HICLU	
TO IVENT	PERMITS.	SKI CO	URJEY - ET	c		
MOST 1		E GENIS	RATIN F	OK AREA	east important to you	?
LEMOT -	BLE IMPO	RANT				
					2 V/5ns - 13	240 K
a rimina di sana	and the second					
Additional con	nments on the N	Aaster Plan F	Revision or ab	out issues th	at should be studied:	
Comments r	nay be submitted v Branch, Planning a	ia mail, email, f nd Environmen	ax or the project	website with at Rock District, P.	ention to: Dana Coburn, C D. Box 867, Little Rock, AR	Chief,
Comments r	nay be submitted v Branch, Planning a	ia mail, email, f nd Environmen ) 324-5605, <b>Em</b> a	ax or the project	website with at Rock District, P. sterPlan@usace	ention to: Dana Coburn, C D. Box 867, Little Rock, AR	Chief,
Comments r Environmental	nay be submitted v Branch, Planning a <b>Fax:</b> (501)	ia mail, email, f nd Environmen 324-5605, <b>Em</b> a <b>Web</b> site	ax or the project tal, USACE, Little ail: CESWL-BSMa e: http://go.usa.g	website with at Rock District, P. sterPlan@usace gov/5hGF	ention to: Dana Coburn, C D. Box 867, Little Rock, AR	Chief, 72203.
Comments n Environmental	nay be submitted v Branch, Planning a <b>Fax:</b> (501)	ia mail, email, f nd Environmen 324-5605, <b>Em</b> a <b>Web</b> site	ax or the project tal, USACE, Little ail: CESWL-BSMa e: http://go.usa.g	website with at Rock District, P. sterPlan@usace gov/5hGF	ention to: Dana Coburn, C D. Box 867, Little Rock, AR army.mil	Chief, 72203.



Please use this form to respond to the following three questions that will be asked in this workshop. You may also use this form to provide additional comments about how you would like to see the Bull Shoals Lake Master Plan revised or on the issues that should be studied before a decision is made on Master Plan revisions.

Privacy Act of 1974,	5 U.S.C.	§ 552a(b)
----------------------	----------	-----------

+10	PROVE EXIS	STING FACI	LITIES			
	an LAUNG	CHING RAM	@ HWYK			
	Moore	E'S BEND (	LAMP FACIL	ITY (RE-C	PEN)	
1) WATE	R QUALITY -	WE ARE CITY H TH THAT	DOWNSTRE TOLLISTER, F	AM FROM E	east important to y BRANSON LANDIN LLL OF THE SEL	6,
(2) +1:	SHING, RECH	CEHILON, DO	ALINO			
yst C	OMMERCIAL	DEUFINO	MEDT WER	O GOVERN	MEUT / AND	
					Thursday, and the same of the	
	, if any, would					
1 1	DO BUT DOCAT	- E NOVETO	OL EXIC	MN6 FAL	HITLEC	
	PIZOVEINEIO	THE NEET	OFEAS	TINO TAL	ILII IV-3	
	(PROVEINE IO)	TRINCE	· · · · · · · · · · · · · · · · · · ·	7 TWO + AL	I LII I Sesa	
Additional con	nments on the I	Master Plan R H 10HAT IS via mail, email, f	Revision or ab	out issues th	at should be studie	n, Chief,
Additional con	ments on the I	Master Plan R H 10HAT IS via mail, email, f	Revision or ab	out issues the	at should be studie tention to: Dana Cobur O. Box 867, Little Rock	n, Chief,
Additional con	ments on the I	Master Plan R H 10HAT IS via mail, email, fo and Environment 1) 324-5605, Ema	Revision or ab	website with at Rock District, P	at should be studie tention to: Dana Cobur O. Box 867, Little Rock	n, Chief,
Additional con	may be submitted of Branch, Planning a	Master Plan R H 10HAT IS via mail, email, fo and Environment 1) 324-5605, Ema Website	ax or the project	website with at Rock District, PasterPlan@usace	at should be studie tention to: Dana Cobur O. Box 867, Little Rock	n, Chief, , AR 7220
Additional con SA  Comments in Environmental	may be submitted of Branch, Planning a Fax: (501	Master Plan R H 10HAT IS  via mail, email, for and Environment 1) 324-5605, Ema  Website postmarked, e-n	ax or the project tal, USACE, Little ail: CESWL-BSMa thttp://go.usa.g	website with at Rock District, P IsterPlan@usace gov/5hGF otherwise subm	at should be studied tention to: Dana Cobur O. Box 867, Little Rock e.army.mil	n, Chief, , AR 7220
Additional con	may be submitted of Branch, Planning a	Master Plan R H 10HAT IS via mail, email, fo and Environment 1) 324-5605, Ema Website	ax or the project	website with at Rock District, PasterPlan@usace	at should be studied etention to: Dana Cobur O. Box 867, Little Rock e.army.mil	n, Chief, , AR 7220



Please use this form to respond to the following three questions that will be asked in this workshop. You may also use this form to provide additional comments about how you would like to see the Bull Shoals Lake Master Plan revised or on the issues that should be studied before a decision is made on Master Plan revisions.

Privacy Act of 1974, 5 U.S.C. § 552a(b)

A						-
						-
E						-
				Muru	THE SAME AS	+
	h efforts			•	LANDS, INCLUDIN	11 1-
MENDED WITH	1	Estion bu	, , , , , ,		YET BEEN	9 mas
DEVELOP		conon, pu	Conich	TAVE NOT	YET DEEN	
- Everop	LANOS WOR	uld includ	DE LOKE	AND Short	ElINE.	
What about B	ull Shoals Lake	is most impo	rtant to you?	What is the l	east important to you	?
As Possibl		= PING I	ME MILEN	NO UNIC	Jucited by se	verger
LEAST :	it's All	MPORTANT	to ME.			
	, if any, would			-	REASE IN ET	torts
	IN PRESENT		NEDS THA	T ARE IN	NEED OF ATT	ENTID
without	INCREASING	user to	264.			
Additional cor	nments on the l	Master Plan R	Revision or al	out issues th	at should be studied:	
	ou ton con.			uput tros		us .
-/3.11	sting to L	AKE BU	111 - 11 4	S. A// 7	Future ofersi	Ton4/
	l Branch, Planning a	and Environmen	tal, USACE, Little		tention to: Dana Coburn, C O. Box 867, Little Rock, AR .army.mil	
		Website	: http://go.usa.	gov/5hGF		
Written c	comments must be	postmarked, e-n	nailed, faxed, or	otherwise subm	tted by September 30, 203	14.
Age	18 – 29	30 – 40	41 – 50	51-64	65 and older	
(optional)						




Please use this form to respond to the following three questions that will be asked in this workshop. You may also use this form to provide additional comments about how you would like to see the Bull Shoals Lake Master Plan revised or on the issues that should be studied before a decision is made on Master Plan revisions.

Feel free to take an extra form and send it back by September 30, 2014, to USACE at the addresses below.

# Privacy Act of 1974, 5 U.S.C. § 552a(b)

design successful see	u like to see Bu	II Shools Lake	o in 20 years	1 Mula	like it to
	ain as i		e iii 20 years		TIRE 11 10
What about Bo	ike the fa	act that	1+ 15	not con	1
7,3	1 1 1 1 1 1				
What changes		you like to se ewhat di remain	ependant	on rai	of that the lake of all, but I'd lin
₹Æ.			- 1	oout issues th	at should be studied:
	nments on the	Master Plan R	tevision or at		
Comments	may be submitted a	Master Plan R	<b>Revision or al</b> ax or the projectal, USACE, Little	t website with at 2 Rock District, P	tention to: Dana Coburn, Chief, O. Box 867, Little Rock, AR 7220
Comments	may be submitted a	Master Plan R via mail, email, fa and Environment 1) 324-5605, Ema	<b>Revision or al</b> ax or the projectal, USACE, Little	t website with at 2 Rock District, P 3 ssterPlan@usace	tention to: Dana Coburn, Chief, O. Box 867, Little Rock, AR 7220
Comments Environmenta	may be submitted to Fax: (501	Master Plan R via mail, email, fi and Environment 1) 324-5605, Ema Website	ax or the projectal, USACE, Little	t website with at e Rock District, P asterPlan@usace gov/5hGF	tention to: Dana Coburn, Chief, O. Box 867, Little Rock, AR 7220
Comments Environmenta	may be submitted to Fax: (501	Master Plan R via mail, email, fi and Environment 1) 324-5605, Ema Website	ax or the projectal, USACE, Little	t website with at e Rock District, P asterPlan@usace gov/5hGF	tention to: Dana Coburn, Chief, O. Box 867, Little Rock, AR 7220



#### How would you like to see Bull Shoals Lake in 20 years?

In 20 years, I hope the recreational usage of Bull Shoals Lake be increased dramatically with a proper balance of environmental protection. Right now the communities around the lake are very depressed economically. Encouraging lake recreational use will help the local economy through increased tourism. The Army Corp of Engineers should work closely with the local counties, communities and the State of Arkansas in determining what necessary steps in the Master Plan Revision will help the local economy. A strong economy around the lake is very important to the vitality of the lake.

What about Bull Shoals Lake is most important to you? What is least important to you? Most important is maintaining the beauty of the lake while allowing access to the lake for recreational use.

#### What changes, if any, would you like to see at the lake?

I want fewer restrictions to encourage a better economy in the communities around the lake. These restrictions I would like improved:

- 1. More docks
- 2. More boat ramps, particularly on the north side of the lake
- 3. Allow improvement on the corp line (take line) where docks and ramps have been approved. People need to be able to get to their docks. "Natural" is good but when the grass/weeds get so high and the trees get in the way of the docks it is no fun and very difficult to use the docks and ramps. Please allow individuals to improve the property around their docks.
- 4. Encourage development of the public and private use areas that have already been identified in the 1975 plan but have not been developed either by the Army Corp or privately.
- 5. Encourage development of private lands

Additional Comments of the Master Plan Revision or about issues that should be studied:

I attended the meeting in Theodosia on August 25, 2014. The average age of those attending that meeting was in the neighborhood of 75 years old. These people probably will not be alive in 20 years—neither will I. My sister and I own the detect of the Privacy Act of 1974, 5 U.S.C. § 552a(b)

My comments about improved economy would possibly help develop our property but I really am more interested in a healthy economy and so a younger more vital population have jobs and enjoy the lake with their families as well as providing a wonderful environment for people of all ages to visit and enjoy the lake. That would be exciting. This goal can be accomplished along with keeping the environmental priorities intact.

Privacy Act of 1974, 5 U.S.C. § 552a(b)

P.S. also e mailed this on Sup 21, 2014



Please use this form to respond to the following three questions that will be asked in this workshop. You may also use this form to provide additional comments about how you would like to see the Bull Shoals Lake Master Plan revised or on the issues that should be studied before a decision is made on Master Plan revisions.

Feel free to take an extra form and send it back by September 30, 2014, to USACE at the addresses below.

# Privacy Act of 1974, 5 U.S.C. § 552a(b)

and a	u like to see Bu Sew more	resorts	S'.	77016	
What about B	ull Shoals Lake	is most impo	rtant to you?	What is the l	east important to you?
					as above.
Additional Cor	nments on the	master Plan F	tevision of au	out issues til	at should be studied
	Branch, Planning	and Environmen	tal, USACE, Little		ttention to: Dana Coburn, Chief, O. Box 867, Little Rock, AR 72203.
Livingiinierita	1 ax. (50.	, 22, 22, 2, 2, 1, 1, 1, 1, 1, 1, 1, 1, 1, 1, 1, 1, 1,	020112 001110		
	5.5.4	Website	: http://go.usa.g		
	5.5.4	Website	: http://go.usa.g		nitted by September 30, 2014.



Please use this form to respond to the following three questions that will be asked in this workshop. You may also use this form to provide additional comments about how you would like to see the Bull Shoals Lake Master Plan revised or on the issues that should be studied before a decision is made on Master Plan revisions.

Privacy	Act of 1	1974, 5	U.S.C. §	552a(	b)
		,		<b>\</b>	

l se	would like no more would like to see the o that you could driv	areas there ha	ive been closed			
	t Bull Shoals Lake		having to wall			
2. 1	a man birouro muito	is most impo	rtant to you?	What is the l	east important to you?	
h	The most important the nandicapped so they The least important the poats when they are j	could enjoy the	e lake the same I Shoals is cha	e as the able be	odied people.	
Cor to s	changes I would like p returned to the land how how much land comments on the I	d owners. The was owned by	original surve each individu	y should have al and that sho	been sufficient	
	4. At this	time, I have n	o other issues.			
Commer Environme	ntal Branch, Planning a	nd Environment	ax or the project tal, USACE, Little iil: CESWL-BSMa	Rock District, P.	tention to: Dana Coburn, Ch O. Box 867, Little Rock, AR 7 .army.mil	nief, 72203
		Website	: http://go.usa.g	gov/5hGF		
Writte	en comments must be p	oostmarked, e-n	nailed, faxed, or	otherwise subm	itted by September 30, 2014	4.
Age	18 – 29	30 - 40	41-50	51 - 64	65 and older	



Please use this form to respond to the following three questions that will be asked in this workshop. You may also use this form to provide additional comments about how you would like to see the Bull Shoals Lake Master Plan revised or on the issues that should be studied before a decision is made on Master Plan revisions.

Feel free to take an extra form and send it back by September 30, 2014, to USACE at the addresses below.

# Privacy Act of 1974, 5 U.S.C. § 552a(b)

How would vo	u like to see Bu	II Shoals Lake	e in 20 years?	,		
— "if it isn — fixed. I — oil and — detrime	n't broke, don't fi feel more develong gas from the boat antal to our lake.	x it. I feel the opment around is hurts the fish	Master Plan is the lake will be as it is but me	on't broke so it ourt the wild lit ore developme	fe and fish. The nt will be more	
What about B	ull Shoals Lake	is most impo	rtant to you?	What is the l	east important to	you?
Campe	e Bull Shoals Lal r, a wild life enth see the handicapp	usiast I want to	see the lake s	tay the way it i	eer hunter, a ss. I would also	
What changes	if anv. would	you like to se	e at the lake?			
on what	like to see the be t goes into the fal ealthy for people	e as hazardou	rts, docks etc. I s material harn	have more chears the wild life	ck and bounds and fish and	
			Revision or ab	out issues th	at should be stud	ied:
4. I enjoy the places are way.	e lake and don't today. We are I	want to see it c ucky to live in	commercialized a beautiful are	l as so many ot a and I want to	her lakes and see it stay that	
Comments Environmenta	Branch, Planning	and Environmen	ax or the project tal, USACE, Little ail: CESWL-BSMa	Rock District, P.	tention to: Dana Cob O. Box 867, Little Roc army.mil	urn, Chief, ck, AR 72203.
		Website	: http://go.usa.g	gov/5hGF		
Written c	omments must be	postmarked, e-n	nailed, faxed, or	otherwise subm	itted by September 3	0, 2014.
Age (optional)	18 – 29	30 – 40	41 – 50	51-64	65 and older	

SEDI/16/14 TO Whom This MAX COUCERN OR TO Who IS IN CHARGE OF THIS PROJECT OR MASTER PLANNING.
Hi, how ARE YOU TO day This JERY IMPORTAUTIETTER COMES Privacy Act of 1974, 5 U.S.C. § 552a(b) Privacy Act of 1974, 5 U.S.C. § 552a(b) DIAMOND CITY ARKANSAS WE hAVE WATER/SEWER* Elic TOCKR ILXEARY 10 COME OUR SONALD

DAGGATER WhO ARE WITH MARRIES

hAUE PLAUS TO BUILD A VACALIUD HOME OF THIS PROPERTY atth, ILVA WEd/SEPT/3/14
IALES COULTY I MES Which WE GET THE FRONT PAGE READ, "BUI ShOAIS LAKE MATTER PlAD dis COSSEd."

COTIDE IMPORTANT WE WOULD

LOVE TO BE ABLE TO VOICE

OUR COMMENTS ON THIS

MATER PLAN OR PROJECT

AS LAND OWNERS + TAX PATERS

# Some OPINIONS,

#1- IL 1992 WE bough OCR FIRST Privacy Act of 1974, 5 U.S.C. § 552a(b) Privacy Act of 1974, 5 U.S.C. § 552a(b) IL BOOLE COCKTY ARKALYAY OK THE CRICKET CREEK COUEARFA OFF OF HINS# 65/14 OF TABLE
ROCK PAKE FORB 4,500 WITH 221' OL TABIFROCK LAKE, SO My POINT 15 THAT BOTH OF OUR PROPERTIES ARE 12 BOOLE COUNTY ARKALISAS #2- SILCE WE bulght OUR IFT PROPERTY WE SEFK BRALLYOL mo half 2 Blilding Booms.

Some Opivious, #3-BUT WE BELIEVETHAI BRALYOW LEED AUD WIIISEFA 2 Robbilding Boom 500% #4- SILIEBLY/LGOUR IN PROPERTY Privacy Act of 1974, 5 U.S.C. § 552a(b) Whas CALLED THE OUT DOOR A CAdE My II LOCATEDONTHEOTHER (Ide OF TABLE ROCK LAKE OL 1,100 A (RF) I'm 9E771/29 TO A MANOR DOTATOK

#5-BRANSON LAS GROWNSOCHAJO
THE SOCILERA TALEX COUNTY/INE TOTHE WORTHER BULLE COLLITY I LUE OVER THE LARY. #6- OPILIUL, WE BETIEVETHAT BRADSOUS 3Rd BOOM GOLIN TAKE PLACE 14 NORTHERS BOOKE COLDTY ARKALIA atik, with the kth MATER PLAN FOR BUIL ShOALS / AKF. #7- OPINION, WE BETIEVE THAT

RESORTS / LIVEMUSIC THEATERS & HOTELS & MOTELS ShOAL lAKE. attb your Should Allow F LEW BLUSLESSES & WE W CommaxITIE/ TO bE bail Ob BWI ShOAIS LAKE. #8- BOULE COULTY ARKADIA 15 Right GLISER BRALIOL MISSOGRI #9-ODILIOK, WE BELIEVE THAT BRANJOH/ 3RN BOM

Could AND Should TAKE PLACE IN BOOLF COULTY ARK ALVAY ALG IL MARIOD COGLES ARKALIAS IJSA NO BRAINER OK. #10-0p12100, Bai 11/ A1/ ap/0 KOW OK. GITL, XUS MUST SEF PILVANT THE VISION FOR THE FUTCHFOF BCIIShON/ PAKEAUN 115 REVISENT WhO LIVEOR THE TAKE ALD NEAR IT OK #11-0p12102 Bax 100k 129 AT UCR (OMMELT)

BUIL ShOALS LAKE CAL MAKE THETE TWO ARKALITAT COGNIET BECOME A MAJOR TOCRITT DETTIBATION ALNA EXTENSION OF BRANION MISTOLAI

# 12 - OPILIOL, PIGSOCRILEAS

(ALL ATTRACT BLISLESS)

TOGRISTS / NEW Jobs &

NEW TAX DOMARS, FOR

ARKALISAS.

# 13- OPILION LODALEDI.

#13-OPILION NORTHERN ARKAN/AS CAN LAVEA

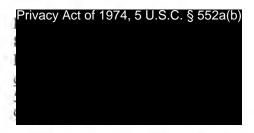
REAL BRIGHT FUTURE BUT 11/ 11 YOUR hAUDS. #14-OPILION YOU REALLY NEED TO OPEL UP BUILShOAV/AKE TO THETHILLY THAT LUF SPEAK ALOGI PLLY, MORE. GIL, III OCR OPILIONIATH TIME HAY NOW COME FORBUIL ShoAIr / AKE 10 ShiKE IOWARD NEW REGISENTS LEW BUINEMET & THE mail Thing 1/10 OpELIT CP 10 HE110, 10CRISM 100R1/m 10GR1/m.

SO WE hopEThATOGRIETTER GEIS READ BLUS looked AIREA/good QUESTION) WE WOULD REALLY LOVE IN GET A LETTER BACKFROM WW US UCR IETTER REALIONS atts WE WOLLD LOVE TO KNOW WHAT KU THICK ALK TOGE HA \$ ODI LIO W GTH SO EN DE lOOKILQ/WURMA! FORXCLR 1ETTERBACK 10 6/0K DIEALE DONT FURGE ( LIOK I WITH MUCH THANK & WITH ME



Please use this form to respond to the following three questions that will be asked in this workshop. You may also use this form to provide additional comments about how you would like to see the Bull Shoals Lake Master Plan revised or on the issues that should be studied before a decision is made on Master Plan revisions.

Privac	y Act o	f 1974	., 5 U.S	S.C. §	552a(b)	
PRESERVE	ou like to see B		te in 20 years			
Most - Sk	Sull Shoals Lake					ou?
MORR DO	s, if any, would UK PERMITS					
Additional cor		Master Plan I	Revision or ab	out issues th	at should be studied	<b>E</b>
Environmenta	Branch, Planning Fax: (50)	and Environmen 1) 324-5605, <b>Em</b> Website	tal, USACE, Little ail: <u>CESWL-BSMa</u> e: http://go.usa.g	e Rock District, PasterPlan@usace gov/5hGF	tention to: Dana Coburn, O. Box 867, Little Rock, A e.army.mil	AR 72203.
Age (optional)	18-29	30 - 40	41-50	51 - 64	65 and older	



I have been coming to Bull Shoals Lake several times per year since 1975 when I did my scuba open water checkout with the University of Missouri – Columbia. My primary interests are skiing and diving.

- 1 For many years we placed a portable slalom course in Sister Creek with no issues from locals or local law enforcement. Slalom skiing is wholesome, family oriented recreation that utilizes a fairly minimal 2200' or so of a dead end cove. In August 2014 Jim Woods of Wood's Landing Resort was forced to remove a slalom course under threat of confiscation and charge for removal. There needs to be a reasonable way to accommodate this recreational use. I recommend that a portable course be allowed to be installed for up to 9 days with no permit, marked with the owner's name and local contact information. For longer than 9 days, an inexpensive permit system should be provided. There should be no liability to the course owner. This is really no different than a fisherman with jugs. If I hung a hook on each one of my slalom balls with identification and checked it once per day, would I be legal?
- 2 I am a and have investigated purchasing property at Lost Mine Airport near Pontiac. The primary reason I have not made a purchase is that none of the available properties comes with a dock permit. Without a dock permit to keep my ski boat on the lake, I have no interest in purchasing property. I believe the dock permit system is archaic and needs to be liberalized.
- 3 I suggest some type of length limit, horsepower limit or decibel limit on boats to preclude Bull Shoals Lake becoming another Lake of the Ozarks. Single engine competition ski boats and wake board boats should be allowed.

I request a response to each of my comments above.


Thank you for the opportunity to comment on the revised master plan.





Please use this form to respond to the following three questions that will be asked in this workshop. You may also use this form to provide additional comments about how you would like to see the Bull Shoals Lake Master Plan revised or on the issues that should be studied before a decision is made on Master Plan revisions.

Privacy	y Act c	of 197	4, 5 U	.S.C.	§ 552a(	(b) ₋
How would you	ı like to see Bu	III Shoals Lak	e in 20 years	? See	Attached	
What about Bu			1.00.71.50.5	What is the I	east important to	you?
What changes,	if any, would	you like to se	e at the lake	? See	Alfachad	
Additional com	ments on the I			out issues th	at should be stud	ied:
	Branch, Planning a	and Environmen ) 324-5605, <b>Em</b> a	tal, USACE, Little	Rock District, PasterPlan@usace	tention to: Dana Cob O. Box 867, Little Roo army.mil	
Age (optional)	mments must be p	30 – 40	nailed, faxed, or	otherwise subm	65 and older	0, 2014.



Privacy Act of 1974, 5 U.S.C. § 552a(b)

#### How would you like to see Bull Shoals Lake in 20 years?

My wife and I have been camping at Oakland Park and enjoying water sports for over 40 years at Bull Shoals Lake. We travel from the Kansas City area and have several other lake options closer to home that do not offer a clean, safe and family friendly place to camp and enjoy water sports. We hope to enjoy fishing more often as we work into retirement over the next five years. In 20 years we would like to see Bull Shoals Lake as clean, safe and family friendly as it is today.

What about Bull Shoals Lake is most important to you? What is the least important to you?

Most important – Clean, uncrowded, safe water/lake and campgrounds. We often debate how to keep the US Army Corps of Engineer's officials, Rangers, marina operators and local lodging owners profitable without changing the uncrowded, family-oriented feeling of the Bull Shoals Lake experience.

Least important – Anything related to hustle and bustle and commercialism. There are plenty of other options if that is the desired activity, i.e., Branson, Lake of the Ozarks.

#### What changes, if any, would you like to see at the lake?

While we have mostly navigated the recreation.gov web site to reserve camping spots for several years, there have been gaps. For short weekends, single sites, reserveable camping spots are available — awesome! Once a year we have several family units together for 10 days. The ability to reserve a double camping spot would reduce the anxiety, ensuring space for everyone to socialize and eat together.

#### Additional comments on the Master Plan Revision or about issues that should be studied:

We have invested a lot of time, multi-generational family traditions and now money (boats, travel trailers) based around Bull Shoals Lake, Oakland Park and the US Army Corps of Engineers. While it is never easy to predict the future, and knowing the future is subject to change, any three, five, ten, twenty year plans the US Army Corps of Engineer's is able to share would be greatly appreciated.

Portable toilets to supplement the permanent restroom/shower facilities during the three major summer holiday weekends, Memorial Day, 4th of July and Labor Day.

Good luck with the Bull Shoals Lake Master Plan Revision and Environmental Assessment.



Please use this form to respond to the following three questions that will be asked in this workshop. You may also use this form to provide additional comments about how you would like to see the Bull Shoals Lake Master Plan revised or on the issues that should be studied before a decision is made on Master Plan revisions.

Feel free to take an extra form and send it back by September 30, 2014, to USACE at the addresses below.

(optional)

Feel free to take an extra form and send it back by September 30, 2014, to OSACE at the	e addresses below.
Privacy Act of 1974, 5 U.S	S.C. § 552a(b)
How would you like to see Bull Shoals Lake in 20 years?  WOULD LIKE TO SEE THE MIDDLE OF	THE AKE DEVELOPED
	EK ENO
I OF	HOASESHOE BEND TO
What about Bull Shoals Lake is most important to you? What is	the least important to you?
MAST INDRATANT: CLEAN CLEAN WA	
AESTHETIC BEAUT	Y
LEAST IMPORTANT: BUATOOCKS (NO) NEW	FLOATING FACILITIES
What changes, if any, would you like to see at the lake?	SCASATIANAL AASA
IN THE MIDDLE OF BULL SHOALS LAN	
Additional comments on the Master Plan Revision or about issu	es that should be studied:
PLEASE NEFEN TO THE ATTACHE	D PAGE
Comments may be submitted via mail, email, fax or the project website of Environmental Branch, Planning and Environmental, USACE, Little Rock Distant Fax: (501) 324-5605, Email: CESWL-BSMasterPlan	trict, P.O. Box 867, Little Rock, AR 72203.
Website: http://go.usa.gov/5hGF	
Written comments must be postmarked, e-mailed, faxed, or otherwise	e submitted by September 30, 2014.
Age 18-29 30-40 41-50 51-	64 65 and older

TO: DANA COBUNN

Privacy Act of 1974, 5 U.S.C. § 552a(b)

DATE: 9/20/14

From:

SUBJECT: THE BUIL SHOALS LAKE MASTERPLAN NEVISION

I BELIEVE THAT THE MIDDLE OF THE LAKE NEEDS TO BE DEVELOPED. CUMENTLY BOTH ENDS, BAXTEN | MANION COUNTIES IN AN AND TANEY CO IN MO, OFFER THE ONLY HIGH DENSITY NECREMIONAL AREAS.

BY DEVELOPING THE MIDDLE PART OF THE LAKE, WE WOULD BE ATTRACTING NEW PUBLIC INTEREST WHILE THE RESIDENTS OF BOONE CO. AND HAMISON, AN OFFER THE LANGEST CONCENTRATION OF PEOPLE, (SIMILAR TO THE POPULATIONS OF MTN. HOME, AN AND BRANSON, MO ), THEY DO NOT HAVE A HIGH DENISITY NECLEATIONAL ANEA TO ACCES

THE AMEA AT THE BACKEND OF HONESHUE BEND PL IN BOONE COUNTY IS AN IDEAL SPOT TO ADD A HIGH DENSITY RECREATIONAL AREA. THE HUNSESHOE CLEATES A NATURAL LOCATION, THAT IF DEVELOPED, TO DESIGNATE FON USE AS A DANK.

THANKYOU FOR TAKING THE TIME TO CONSIDER MY THOUGHT.

SINCENELY,

Privacy Act of 1974, 5 U.S.C. § 552a(b)



Please use this form to respond to the following three questions that will be asked in this workshop. You may also use this form to provide additional comments about how you would like to see the Bull Shoals Lake Master Plan revised or on the issues that should be studied before a decision is made on Master Plan revisions.

Feel free to take an extra form and send it bock by September 30, 2014, to USACE at the addresses below.

# Privacy Act of 1974, 5 U.S.C. § 552a(b)

How would you like to see Bull Shoals Lake in 20 years? Like to See it mu Some as it is. The se lake rood we have as a frequent of property (mid lake) has not changed much only I house built en long road in the last 10 yr. Howe seen the maak of same resarts update.  What about Bull Shoals Lake is most important to you? What is the least important to you? What is the least important to your Timportant (Hawing our deck; I two Army lose appoint ander a 400' this loyears ago that has been changed to a 200' would like to see the titis grandfared fame as 200' because of the investment in building a a 4 home. We are looking found towar full time retirement a least important would be to many commercie.  What changes, if any, would you like to see at the lake? Whater Challery  Additional comments on the Master Plan Revision or about issues that should be studied.  Fifects from Bronson Area lakes a field the see and the second and the studied of the second and t	ou: mile
(mid lake) has not changed much only I house built on long road in the last 10 yr. Hove seen the mach of same resacts update.  What about Bull Shoals Lake is most important to you? What is the least important to your Important (Having our dark; It was Army larp approximated a 400' this loyears ago that has been changed to a 200' would like to see two titis grandfarrer fame as 200' because of the investment in hilding a a 4 home. We are looking found to but full time for tire ment a least important would be to many commercial would be to many commercial what changes, if any, would you like to see at the lake? Water Quality  Additional comments on the Master Plan Revision or about issues that should be studied for the forms of the studies of the st	you?
What about Bull Shoals Lake is most important to you? What is the least important to you? What is the least important to you? What is the least important to you? The portant (Having our deck; It was Army loop approunder a 400' this loyears age that has been changed to a 200' would like to see the tit is grandfained fame as 200' because of the investment in building a 4 home. We are lasting found to mar full time retirement a least important would be to many Commercia.  What changes, if any, would you like to see at the lake? What changes, if any, would you like to see at the lake? What should be studied for the see that should be seen that should be studied for the see tha	os update  nou? back  d in  n dack
What about Bull Shoals Lake is most important to you? What is the least important to you? What is the least important to you? The postant (Hawing our deck; It was Army loop approunder a 400' this loyears age that has been changed to a 200' would like to see the tit is grandfaired fame as 200' because of the investment in building a 4 home. We are looking found to mar full time retirement a least important would be to many Commercia.  What changes, if any, would you like to see at the lake? What changes, if any, would you like to see at the lake? What should be studied for the second form of the	ou?
Very Important (Having our dock; It was Army Corp appropriated a 400' (the lowers age that has been changed to a 200' would like to see the titis quandfared from a 200' because of the investment in building out thome. We are looking found to our full time retirement a least important would be to many Commercial What changes, if any, would you like to see at the lake? Water Quality  Additional comments on the Master Plan Revision or about issues that should be studied for the first of the studied for the studied for the first of the studied for the studied	d in deck
Fiferts from Bronson Acea lakes	-
Ball Shools water quality	
Comments may be submitted via mail, email, fax or the project website with attention to: Dana Cobustion Environmental Branch, Planning and Environmental, USACE, Little Rock District, P.O. Box 867, Little Rock Fax: (501) 324-5605, Email: CESWL-BSMasterPlan@usace.arr w.mil	n, Chief, , AR 72203.
Website: http://go.usa.gov/5hGF	
Written comments must be postmarked, e-mailed, faxed, or otherwise submitted by September 30	
Age 18 – 29 30 – 40 41 – 50 51 – 64 65 and older	, 2014.
(optional)	, 2014.



Please use this form to respond to the following three questions that will be asked in this workshop. You may also use this form to provide additional comments about how you would like to see the Bull Shoals Lake Master Plan revised or on the issues that should be studied before a decision is made on Master Plan revisions.

Privacy <i>P</i>	Act of 1974,	5 U.S.C.	§ 552a(b)

			208 Jun 21 W		
Much th	u like to see Bul	Shoals Lake	in 20 years? വധ		
I THAT I THE					
My hoat	dock is ma	st importe	ant tome		east important to you?
Too muce	h commerci	el izetian	- '		
			- at the Jales?	111.	- 0 100
What changes <u>5 + a</u>	if any, would	you like to se	at the lake?	about	Bull Shoales
Additional cor	mments on the	Master Plan R	tevision or ab	out issues th	at should be studied:
E	= Rfects	0-1	the Bra	ason area	a lakes on
E	= Rfects	0-1	the Bra	ason area	at should be studied: g_/gkes_on
	Bull Shoal may be submitted	via mail, email, f	ax or the project	website with at	tention to: Dana Coburn, Chief O. Box 867, Little Rock, AR 722
Comments	may be submitted la Branch, Planning a Fax: (501)	via mail, email, f and Environmen 1) 324-5605, Ema	ax or the project tal, USACE, Little ail: CESWL-BSMa	website with at Rock District, PosterPlan@usace	tention to: Dana Coburn, Chief O. Box 867, Little Rock, AR 722
Comments	may be submitted la Branch, Planning a Fax: (501)	via mail, email, f and Environmen 1) 324-5605, Ema	ax or the project tal, USACE, Little ail: CESWL-BSMa	website with at Rock District, PosterPlan@usace	tention to: Dana Coburn, Chief O. Box 867, Little Rock, AR 722
Comments	may be submitted la Branch, Planning a Fax: (501)	via mail, email, f and Environmen 1) 324-5605, Ema	ax or the project tal, USACE, Little ail: CESWL-BSMa	website with at Rock District, PosterPlan@usacegov/5hGF	tention to: Dana Coburn, Chief O. Box 867, Little Rock, AR 722 (acmy.nii)

Privacy Act of 1974, 5 U.S.C. § 552alt

army.mil

Cc: CESWL-BS Master Plan

Subject: [EXTERNAL] (no subject)

Date: Wednesday, August 13, 2014 8:49:31 PM

Why just our Bull Shoals & Norfork lakes, but not other lakes feeding into our system (e.g. Table Rock & Taneycomo)? This is not equitable. This causes such a fluctuation that it presents challenges for fish that are laying eggs and keeping sufficient water for hatching. In addition, it causes more work for dock owners to continually adjust dock levels and we're the ones that are continually paying taxes, not the outside tourists. We understand that this area receives a lot of outside fishermen, but the revenue from those fishing licenses are no where near the revenue from residential property taxes. We feel our concerns are being overlooked in the interests of non-residents.

Sincerely, Bull Shoals Residents in Webb's Landing

P.S. As far as trout mortality, has any consideration been given to establishing a small dam downstream below the main dam to keep the cold water from dispersing so quickly? Or deepening the river in spots so that the river doesn't get warmed so quickly (of course there are many cons for this as well). Bottom line, the summer sun and heat is part of this locale's normal weather pattern and can and should be expected to warm waterways, especially during the hot/humid summers.

From:

To: CESWL-BS Master Plan

Subject: [EXTERNAL] Beaver Lake Watershed Protection Strategy

**Date:** Friday, August 22, 2014 7:43:32 PM

Dana, it was very nice to meet and talk to you at the scoping Meeting in Mountain Home tonight.

Here is a link to the Beaver Lake watershed document I mentioned to you. I see that it is a strategy document not a watershed plan. Hopefully it will be of interest to you.

#### Privacy Act of 1974, 5 U.S.C. § 552a(b)



From:
Privacy Act of 1974, 5 U.S.C.
Pla

Subject: [EXTERNAL] Bull Shoals Lake Master Plan Revision and Envoronmental Assessment - Comments

**Date:** Tuesday, September 30, 2014 5:01:25 PM

#### To whom it may concern:

I am writing to provide comments on the Bull Shoals Lake Master Plan Revision and Environmental Assessment.



As for how I would like to see Bull Shoals lake in 20 years, I would like to see it similar to what it is today. I like the fact that the lake isn't "overly crowded" which allows for boating, recreation, and fishing use while providing some seclusion. I would definitely hate to see the lake become as crowded as parts of Table Rock have become, and do not want it to become another "Lake of the Ozarks".

As noted above, one of the most important things that I like about Bull Shoals lake is that while there is good access for use, it is not packed shoreline to shoreline with people and boats, and the entire shoreline is not lined with docks. I really enjoy the somewhat secluded atmosphere of the lake as it is today and would hate to see that change, either due to large commercial developments (condos, resorts, etc.) or to see every cove crammed full of private docks.

As far as additional comments that I believe should be considered, I do not believe that there should be any additional access points created or zoning changes between point marker 33 - 35, or between 37 - 38. These areas of the lake are relatively narrow and currently have adequate public access, private docks, and public marinas.

Thank you for consideration of these comments.

Sincerely,

Privacy Act of 1974, 5 U.S.C. § 552a(t

 From:
 Privacy Act of 1974, 5 U.S.C. § 55

 To:
 Hiser, Jonathan A SWL

 Cc:
 CESWL-BS Master Plan

Subject: [EXTERNAL] Bull Shoals Master Plan Update Process

Date: Wednesday, October 01, 2014 5:48:27 PM

Good Morning Mr. Hiser.

This email is related to the Bull Shoals Master Plan Update Process that is currently ongoing.

I have submitted comments to MS Corburn in a prior email. They are included at the end of this email in case you did not get the chance to see them. I do not have her email address so I would appreciate your forwarding this email if you think it has value.

I understand that the process of updating the Master Plan is like being a judge in the 'cutest baby' contest – there is no right answer and everyone gets irritable at some point.

My current concern relates to private dock permits.

As I understand the process today...

- There are dock zones outlined/enumerated in the current version of the lakeshore management plan.
- There are an allotted number of docks within each dock zone
- The current notion/statement by the Corp is that until 75% of the current dock zones are occupied, no changes will be considered for new zones or expansion of existing zones.
- The 'old' rules stated that for a dock permit to be issued the access had to be in an existing zone and within 350 feet of the conservation pool height which was 654.00
- That separation distance has been subsequently reduced from 350 feet to 200 feet by regulatory processes.
- Since those rules were published the Minimum Flow initiative has been implemented. The plan apparently has now changed so that the 'new' conservation pool is at 659 to 661 feet depending on the season.

All that leads to some confusion.

As the Master Plan is developed it would be helpful to answer the following questions...

· Will the current requirement of 200' to access a private boat dock be the distance to the 'new' conservation pool height?

- What is that 'new' conservation pool height -- 659 or 660 or 661?
- Based on the answer to the first question, how many permits can actually be issued for the existing zones. As I understand the current process there might be a 'theoretical' number of docks available but when actual in-field measurements are made the number will be substantially lower because of the reduction to 200' separation distance from the prior 350' distance.
- That actual number of dock permits available might he higher based on the change definition of the conservation pool to a new height.
- Those data should be available to review and possibly include in the Master Plan Revision currently underway. Actual facts will certainly help the public conversation on this topic.

Although it would seem like a lot of work, my view is that it can be done with your current staff using Google Earth maps. Google Maps has a good measurement tool that can be applied to the current photos.

If I can be of any assistance or this email is unclear, be sure to call me for clarification.
-----------------------------------------------------------------------------------------------

*****

Cut 'n Paste of Email to MS Corburn of my comments previously submitted.

#### Primary Concern

Bull Shoals Lake is located in a primarily rural area. It is an important driver of economic activity since agricultural and mineral extraction interests are now secondary. The local communities have now become enclaves for older (senior) residents. The younger residents in the communities with children face the prospect of watching the best and brightest of those children move away for job/career reasons. One of the management goals should be the creation of industries or opportunities for economic expansion in areas not related to senior focused service industries such as food service, medical care or care giving. Only with a vibrant and growing local economy can families grow and watch their children become contributing members of the local economy.

I believe that a management goal should be supporting an economic environment that would sustain multiple-generation family units from birth to latter years.

#### 20 Year View

My view of the lake in 20 years is more 'developed'. The resort paradigm of the past is no longer viable. Most likely what is needed are changes that focus on individual ownership and the associated activity which will improve the economic activity in this area.

Importance of Bull Shoals

The fact of the lake and its views and recreation are important. Of equal importance is the consequence of the current regional economic isolation.

#### Changes in lake

Recognize that local economic activity is focused on better opportunities and expanded use and appreciation of the lake values and associated environs. Keeping a 97 mile long lake in a state of isolation and regulatory restriction penalizes the local community and its residents.



Views expressed in this email are the personal views of the sender and do not necessairly reflect the view of property of the sender and do not necessairly reflect the view of property of the sender and do not necessairly reflect the view of property of the sender and do not necessairly reflect the view of the sender and do not necessairly reflect the view of the sender and do not necessairly reflect the view of the sender and do not necessairly reflect the view of the sender and do not necessairly reflect the view of the sender and do not necessairly reflect the view of the sender and do not necessairly reflect the view of the sender and do not necessairly reflect the view of the sender and do not necessairly reflect the view of the sender and do not necessairly reflect the view of the sender and do not necessairly reflect the view of the sender and do not necessairly reflect the view of the sender and do not necessairly reflect the view of the sender and do not necessairly reflect the view of the sender and do not necessairly reflect the view of the sender and do not necessairly reflect the view of the sender and do not necessairly reflect the view of the sender and do not necessairly reflect the view of the sender and do not necessairly reflect the view of the sender and do not necessairly reflect the view of the sender and do not necessairly reflect the view of the sender and do not necessairly reflect the view of the sender and do not necessairly reflect the view of the view o

From:

To: CESWL-BS Master Plan

Subject: [EXTERNAL] Changes to the maste plan

Date: Thursday, September 04, 2014 5:06:43 PM

Ms Dana Coburn,

I was in attendance at one of the meetings for possible Changes to the be made to the Master Plan. iT was very informational. However, I was under the impression that I would be able to pull up a copy of the "Master Plan" to review it in order to make my commits. There was a great deal of information put forth at the meeting and certainly a lot more than I could possible remember for long. Is the Plan available to be viewed on line?



From: Privacy Act of 1974, 5 U.S.C. §

To: CESWL-BS Master Plan

Subject: [EXTERNAL] Comments - Bull Shoals Lake Master Plan Revision and Environmental Assessment

**Date:** Tuesday, September 30, 2014 11:59:48 PM

Attachments: Bull Shoals Comments.pdf

#### To Whom It May Concern:

Attached are my initial comments to the proposed Bull Shoals Lake Master Plan Revision and Environmental Assessment.

I can be reached by email or phone at Privacy Act of 1974, 5 U.S.C. § 55220





September 30, 2014

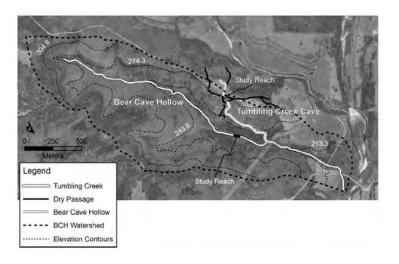
Dana Coburn, Chief Environmental Branch, Planning and Environmental Little Rock District, U.S. Army Corps of Engineers P.O. Box 867 Little Rock, AR 72203

Subject: Initial Comments (Bull Shoals Lake Master Plan Revision and Environmental Assessment)

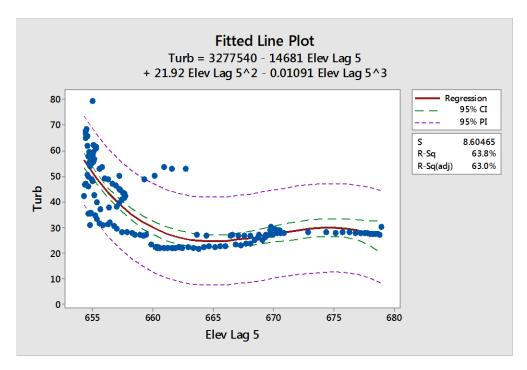
#### Chief Coburn:

I believe the land area bordering Big Creek in the vicinity of Bear Creek Hollow has significant environmental concerns which should be studied thoroughly prior to finalizing your Bull Shoals Lake Master Plan Revision and Environmental Assessment.

Tumbling Creek Cave, in Taney County, Missouri, is recognized as having the most diverse cave fauna of any U.S. cave west of the Mississippi River and is the only known habitat for the Tumbling Creek Snail (Antrobia culveri) which is currently on the federal endangered species list. The Tumbling Creek Cave Recharge Area includes approximately 9-square miles of surface area and the underground stream in Tumbling Creek Cave discharges from 20 separate springs which are located along a 2,400-foot segment of Big Creek and a 2,800-foot segment of Bear Cave Hollow which serves as one of the surface tributaries to Big Creek. Furthermore, the area of Bear Cave Hollow in between Tumbling Creek Cave and Big Creek has been designated as Critical Habitat for the Tumbling Creek Snail; electrical resistivity tomography (ERT) has confirmed both water-filled and dry conduits which traverse from Tumbling Creek Cave to the springs along Big Creek. This shallow karst aquifer system of the Tumbling Creek Recharge Area which empties into Big Creek comprises a small sub-watershed of Bull Shoals Lake and is therefore linked hydraulically to the spillway at Bull Shoals Dam. It is this linkage which makes USACE lake level decisions suspect to negatively impacting the water quality in Tumbling Creek Cave Stream.



Furthermore, my preliminary research has revealed a statistical link between dam pool elevations and the turbidity in Tumbling Creek Cave Stream. Further study is planned, but an initial analysis of pool elevations and the turbidity from June to December 2009 have revealed a non-linear (cubic) relationship between turbidity levels and a 5-day lag of pool elevations. Results provided in the graph below.



I look forward to sharing my future research results with your office and would very much like to take part in future discussions and analysis of this issue. I can be reached by email at [PROMOSY ACTION 1974, 5 U.S.C. § 5522(0)] or by phone at (PROMOSY ACTION 1974, 5 U.S.C. § 5522(0))

Sincerely,

Privacy Act of 1974, 5 U.S.C. § 552a(b)

From: Privacy Act of

To: CESWL-BS Master Plan

Cc: <u>Driver, Laurie SWL</u>; <u>Townsend, Randall SWL</u>

Subject: [EXTERNAL] Comments -- Bull Shoals MP Revision; USACE

Date: Tuesday, September 30, 2014 10:00:31 PM


#### To whom it may concern:

First, I want to commend the Corp, and specifically Mr. R. Jay Townsend, for its/his efforts toward soliciting the input of the public which might wish to do so. I attended the public meeting at Forsyth and found it to be informative and the staff present friendly and helpful. Please find my comments for the above-referenced matter below:

- 1) General
- a) "How would you like to see Bull Shoals Lake in 20 years"
- i) We envision, ideally, that the USACE work toward a balance which both improves protection of the damaged riverine environment caused by the lake and strives to increase the benefits of the lake to adjacent landowners and visitors alike. We believe this can be accomplished though efforts by the USACE to increase utilization in the upper reaches of the lake of former "bottom land" though leasing to adjacent land owners for agricultural purposes and/or for the establishment of food plots to encourage wildlife habitation; by focusing the necessary "buffer zone" to a scientifically-justified methods and size, measured from a defined reference line (opposed to the arbitrary selection of "section lines") though decreasing the size thereof and increasing protection of the smaller zone. Also, establishing another ferry or allowing another ferry or bridge would be very helpful to those residing and owning land on the east side of the upper reaches of the lake to access current population centers and the services which are provided in those locals, thus allowing for the mitigation of damages to that population caused by the lake project.
- b) "What about Bull Shoals Lake is most ... least important to you?"
- i) It is very important to us that the lake is as least impactful to the adjacent landowners as possible and that they are allowed to use the surface lands of the project, in many instances, formerly owned by the same families.
- c) "What changes, if any, would you like to see at the lake?"
- as previously mentioned, increased utilization of our family's former landholdings forcibly acquired by the USACE would soften the impact this project has caused our family. Our family has resided in the vicinity of the mouth of Beaver Creek in Taney County since the fall of 1818, as memorialized in the published journal of the explorer Henry Schoolcraft. From that time, for over 130 years until the land for the lake was acquired, our family farmed the river bottom land and also during an extended period of that time, operated a ferry across the river known as "Blackwell Ferry". When the land was acquired for the lake, market values for the prime bottom ground were, in hindsight, poorly determined to account for the loss of income from agricultural endeavors; and also because comparable land sales used to determine the value of said land ("comps") were limited because this land was typically not sold, but passed from father to son, and thus the sales of the adjacent hill country affected the valuation of the bottom land, albeit nearly worthless at that time being steep, rough, and not readily capable of sustaining crops. The seemingly-arbitrary shoreline regulations, which in many cases lack scientific justification, is unduly burdensome to adjacent landowners. This adds insult to injury, particularly in light of the lake's main objective, "flood control" (of agricultural lands downstream of the dam), obviously at the expense of agricultural lands within the project boundary. It is further troubling, in hindsight, that this expensive and impactful project is not especially effective at protecting these downsteam lands, especially given subsequent revisions to the management of lake levels, etc.
- 2) Section 2-01
- i) COMMENT: The land holdings following section lines provides in places for excessive holdings, and in others deficiencies. Consider allowing reversions.
- ii) COMMENT: Need to update elevation reference to modern standards.
- 3) Section 2-02
- a) COMMENT: The "Empire District Electric Co. Dam" is called "Ozark Beach Dam" officially and is locally referred to as "Lake Taneycomo Dam".
- Section 2-03a
- a) COMMENT: This section is poorly referenced and needs updated.
- 5) Section 2-05b
- a) COMMENT: The projection of expected visitors used, glaringly in hindsight, did not account for improvements to surrounding surface transportation infrastructure.

- 6) Section 2-05b(4)(b)
- a) COMMENT: Even as eluded to therein, the factor of "visitors/acre/year" does not seem to be a very effective way to evaluate park effectiveness.
- b) COMMENT: It is apparent, even in light of the high projected visitation in the current master plan, that the surface land surrounding the lake is well in excess of that necessary to support responsible, sustainable lake recreation.
- 7) Section 4-05c(2)
- a) COMMENT: Section extensively describes the process for agricultural leasing of non-inundated project lands, which is not currently practiced despite the lack of amendment in the current master plan to account for this travesty.
- 8) Section 5-09
- a) COMMENT: Many of the factors mentioned affecting water quality have, or can be, easily mitigated by now common methods of sewer treatment, etc. Also, we find this section to be contradictory to the conclusions made in previous and following sections of the master plan regarding land use of the area which contributes runoff to the project area. Regardless, land use has significantly changed to the benefit of "naturalification" of the watershed.

Cordially,



#### Privacy Act of 1974, 5 U.S.C. § 552a(b)

Confidentiality Notice: The information contained in this e-mail and any attachments may be confidential and/or privileged. If you are not an intended recipient, you are hereby notified that any dissemination, distribution or copying of this e-mail is strictly prohibited. If you have received this e-mail in error, please notify the sender and permanently delete the e-mail and any attachments immediately. You should not retain, copy or use this e-mail or any attachment for any purpose, nor disclose all or any part of the contents to any other person. Thank You.

On Mon, Aug 18, 2014 at 2:14 PM, Townsend, Randall SWL <Randall.Townsend@usace.army.mil> wrote:

Classification: UNCLASSIFIED

Caveats: NONE

I've just completed loading the Bull Shoals Master Plan Supplements to our website. Sorry for the delay. The document has been giving me trouble all weekend. It seems to be working now.

http://www.swl.usace.army.mil/Missions/Planning/BullShoalsLakeMasterPlanRevision.aspx

Thanks

JT

-----Original Message-----

Privacy Act of 1974, 5 U.S.C. § 552a(b) Sent: Thursday, August 14, 2014 12:48 PM

To: Townsend, Randall SWL

Cc: Driver, Laurie SWL; CESWL-BS Master Plan

Subject: Re: [EXTERNAL] Current Master Plan -- Bull Shoals MP Revision; USACE (UNCLASSIFIED)

Mr. Townsend:

Thank you for your quick action on this! This will be helpful in preparing thoughtful comments. I'm sure you had to put some effort into getting that old thing scanned.

On the aforementioned webpage, 31 supplements to 1975 plan were referenced. I assume these are indexed and that the index and specific items could also be made available on the web?

Again, thank you very much for your attention to this.

Cordially







Confidentiality Notice: The information contained in this e-mail and any attachments may be confidential and/or privileged. If you are not an intended recipient, you are hereby notified that any dissemination, distribution or copying of this e-mail is strictly prohibited. If you have received this e-mail in error, please notify the sender and permanently delete the e-mail and any attachments immediately. You should not retain, copy or use this e-mail or any attachment for any purpose, nor disclose all or any part of the contents to any other person. Thank You.

On Thu, Aug 14, 2014 at 11:33 AM, Townsend, Randall SWL <Randall.Townsend@usace.army.mil> wrote:

Classification: UNCLASSIFIED

Caveats: NONE



Here is a link to the 1975 Master Plan:

 $\frac{\text{http://www.swl.usace.army.mil/Portals/50/docs/planningandenvironmental/Bull\%20Shoals\%20Master\%20Plan_April\%201975\%20-\%201.pdf}{\text{http://www.swl.usace.army.mil/Portals/50/docs/planningandenvironmental/Bull\%20Shoals\%20Master%20Plan_April\%201975\%20-\%201.pdf}{\text{http://www.swl.usace.army.mil/Portals/50/docs/planningandenvironmental/Bull%20Shoals%20Master%20Plan_April%201975\%20-\%201.pdf}{\text{http://www.swl.usace.army.mil/Portals/50/docs/planningandenvironmental/Bull%20Shoals%20Master%20Plan_April%201975\%20-\%201.pdf}{\text{http://www.swl.usace.army.mil/Portals/50/docs/planningandenvironmental/Bull%20Shoals%20Master%20Plan_April%201975\%20-\%201.pdf}{\text{http://www.swl.usace.army.mil/Portals/50/docs/planningandenvironmental/Bull%20Shoals%20Master%20Plan_April%201975\%20-\%201.pdf}{\text{http://www.swl.usace.army.mil/Portals/50/docs/planningandenvironmental/Bull%20Shoals%20Master%20Plan_April%201975\%20-\%201.pdf}{\text{http://www.swl.usace.army.mil/Portals/50/docs/planningandenvironmental/Bull%20Shoals%20Master%20Plan_April%201975\%20-\%201975\%20-\%201975\%20-\%201975\%20-\%201975\%20-\%201975\%20-\%201975\%20-\%201975\%20-\%201975\%20-\%201975\%20-\%201975\%20-\%201975\%20-\%201975\%20-\%201975\%20-\%201975\%20-\%201975\%20-\%201975\%20-\%201975\%20-\%201975\%20-\%201975\%20-\%201975\%20-\%201975\%20-\%201975\%20-\%201975\%20-\%201975\%20-\%201975\%20-\%201975\%20-\%201975\%20-\%201975\%20-\%201975\%20-\%201975\%20-\%201975\%20-\%201975\%20-\%201975\%20-\%201975\%20-\%201975\%20-\%201975\%20-\%201975\%20-\%201975\%20-\%201975\%20-\%201975\%20-\%20-\%201975\%20-\%201975\%20-\%201975\%20-\%201975\%20-\%201975\%20-\%201975\%20-\%201975\%20-\%201975\%20-\%201975\%20-\%201975\%20-\%201975\%20-\%201975\%20-\%201975\%20-\%201975\%20-\%201975\%20-\%201975\%20-\%201975\%20-\%201975\%20-\%201975\%20-\%201975\%20-\%201975\%20-\%201975\%20-\%201975\%20-\%201975\%20-\%201975\%20-\%201975\%20-\%201975\%20-\%201975\%20-\%201975\%20-\%201975\%20-\%201975\%20-\%201975\%20-\%201975\%20-\%201975\%20-\%201975\%20-\%201975\%20-\%201975\%20-\%201975\%20-\%201975\%20-\%201975\%20-\%201975\%20-\%201975\%20-\%201975\%20-\%201975\%20-\%201975\%20-\%201975\%20-\%201975\%20-\%201975\%20-\%201975\%20-\%201975\%20-\%201975\%20-\%201975\%20-\%20-$ 

Thanks

Randall "Jay" Townsend Public Affairs & Social Media Little Rock District U.S. Army Corps of Engineers randall.townsend@usace.army.mil

Office: 501-324-5551 Cell: 501-231-9103

Download our free App & connect with us on social media http://about.me/usacelittlerock

-----Original Message-----

#### Privacy Act of 1974, 5 U.S.C. § 552a(b)

Sent: Wednesday, August 13, 2014 2:07 PM To: Townsend, Randall SWL; Driver, Laurie SWL

Cc: CESWL-BS Master Plan

Subject: [EXTERNAL] Current Master Plan -- Bull Shoals MP Revision; USACE

Mr. Townsend / Ms. Driver:

I've learned of the Corp's recent effort to initiate revision of the current master plan for the Bull Shoals Project. I've reviewed the news release, revision webpage, and otherwise searched the Corp's project website but was unable to locate the current master plan for review -- could you send me a scanned copy and/or would the Corp publish a link to this document for folks to review?

Thank you,



http://www.swl.usace.army.mil/Media/NewsReleases/tabid/7165/Article/493980/corps-to-host-workshops-for-bull-shoals-master-plan-revisions.aspx

http://www.swl.usace.army.mil/Missions/Planning/BullShoalsLakeMasterPlanRevision.aspx

On Wed, Aug 13, 2014 at 2:06 PM, Privacy Act of 1974, 5 U.S.C. § 552a(b)

Mr. Townsend / Ms. Driver:

I've learned of the Corp's recent effort to initiate revision of the current master plan for the Bull Shoals Project. I've reviewed the news release, revision webpage, and otherwise searched the Corp's project website but was unable to locate the current master plan for review -- could you send me a scanned copy and/or would the Corp publish a link to this document for folks to review?

Thank you,



.swl.usace.army.mil/Media/NewsReleases/tabid/7165/Article/493980/corps-to-host-workshops-for-bull-shoals-master-plan-revisions.aspx

http://www.swl.usace.army.mil/Missions/Planning/BullShoalsLakeMasterPlanRevision.aspx



Confidentiality Notice: The information contained in this e-mail and any attachments may be confidential and/or privileged. If you are not an intended recipient, you are hereby notified that any dissemination, distribution or copying of this e-mail is strictly prohibited. If you have received this e-mail in error, please notify the sender and permanently delete the e-mail and any attachments immediately. You should not retain, copy or use this e-mail or any attachment for any purpose, nor disclose all or any part of the contents to any other person. Thank You.

--



Confidentiality Notice: The information contained in this e-mail and any attachments may be confidential and/or privileged. If you are not an intended recipient, you are hereby notified that any dissemination, distribution or copying of this e-mail is strictly prohibited. If you have received this e-mail in error, please notify the sender and permanently delete the e-mail and any attachments immediately. You should not retain, copy or use this e-mail or any attachment for any purpose, nor disclose all or any part of the contents to any other person. Thank You.

From:

To: Townsend, Randall SWL; Driver, Laurie SWL

Cc: <u>CESWL-BS Master Plan</u>

Subject: [EXTERNAL] Current Master Plan -- Bull Shoals MP Revision; USACE

Date: Wednesday, August 13, 2014 2:06:51 PM

#### Mr. Townsend / Ms. Driver:

I've learned of the Corp's recent effort to initiate revision of the current master plan for the Bull Shoals Project. I've reviewed the news release, revision webpage, and otherwise searched the Corp's project website but was unable to locate the current master plan for review -- could you send me a scanned copy and/or would the Corp publish a link to this document for folks to review?

Thank you,



www.swl.usace.army.mil/Media/NewsReleases/tabid/7165/Article/493980/corps-to-host-workshops-for-bull-shoals-master-plan-revisions.aspx

http://www.swl.usace.army.mil/Missions/Planning/BullShoalsLakeMasterPlanRevision.aspx



Confidentiality Notice: The information contained in this e-mail and any attachments may be confidential and/or privileged. If you are not an intended recipient, you are hereby notified that any dissemination, distribution or copying of this e-mail is strictly prohibited. If you have received this e-mail in error, please notify the sender and permanently delete the e-mail and any attachments immediately. You should not retain, copy or use this e-mail or any attachment for any purpose, nor disclose all or any part of the contents to any other person. Thank You.

--



### Privacy Act of 1974, 5 U.S.C. § 552a(b)

Confidentiality Notice: The information contained in this e-mail and any attachments may be confidential and/or privileged. If you are not an intended recipient, you are hereby notified that any dissemination, distribution or copying of this e-mail is strictly prohibited. If you have received this e-mail in error, please notify the sender and permanently delete the e-mail and any attachments immediately. You should not retain, copy or use this e-mail or any attachment for any purpose, nor disclose all or any part of the contents to any other person. Thank You.

From:

To: CESWL-BS Master Plan
Subject: [EXTERNAL] Information

**Date:** Thursday, August 14, 2014 12:10:38 AM

I was sent this mes from neighbor's that I have on bulk shoals lake near oakland arkansas could you send info on what changes are saught

To be changed please I cannot make any of the meetings thank you Privacy Act of 1974, 5 U.S.C. § 552a(b)

From:

To: CESWL-BS Master Plan
Subject: [EXTERNAL] Information

**Date:** Thursday, August 14, 2014 12:01:32 AM

Could you send me the revision please I can not make the meetings for input thank you Privacy Act of 1974, 5 U.S.C. § 5522(6)

 From:
 noreply@dma.mil

 To:
 CESWL-PA SWL

Subject: [EXTERNAL] Little Rock District Contact Form: Bull Shaols Master plan.

**Date:** Friday, September 26, 2014 12:09:05 PM

This message was sent from the Little Rock District website.

Message From: Privacy Act of 1974, 5 U.S.

#### Privacy Act of 1974, 5 U.S.C. § 552a(b)

Response requested: Yes

Message:

To whom it may concern,

I am looking at buying property on Bull Shoals Lake and I believe it would be in the best interest of the intire area to expaned the public use of the lake with more marina's and private boat docks. And if possible more consistant control of lake levels.

Sincerely,



From: noreply@dma.mil

To: <u>CESWL-PA_SWL</u>; Privacy Act of 1974, 5 U.S.C. § 552a(b)

Bull Shoal Lake Master Plan Revision

Date: Thursday, September 04, 2014 7:54:34 PM

This message was sent from the Little Rock District website.

Message From: Privacy Act of 1974, 5 U

#### Privacy Act of 1974, 5 U.S.C. § 552a(b)

Response requested: Yes

Message:

Please forward my input to the Master Plan to the appropriate office. Thank You,

1st of all, I would like to complement the Corps in a good job in lake management.

Some thoughts to consider in the revision:

- 1. The minimum flow has impacted numerous indivduals that own docks on Bull Shoals lake, primarily in access to the docks. Are the new seasonal lake levels locked, or will they be adjusted as time passes to determine the optimum levels. In the info on the web page it talks about the new level being 5 fet about the old normal (654). But I have read that the summer pool is 661. The 661 level creates access to some docks over rock bluffs with dock ramps nearly impossible to reach. If the new level is 659, access is much easier to the docks. I recognize it is tough to maintain water levels, but if 659 works, please consider that as the new norm.
- 2. The increasing number of " wake" boats are creating larger waves and impacting shore line erosion and dock damage. Request you consider restricting operation of these boats to more than 100 from docks and shoreline. Maybe 200 feet. Or limit them to the main channel.
- 3. Require lake resort owners post no wake zone informatioanl signs on their docks informing their guests about no wake areas (stay 100 feet from all docks or maintain idle speeds within 100 feet of docks and shore).
- 4. Allow small cove dock owners permission to install " no wake bouys" in their coves.

Thank you,

Privacy	Act	of 1	974,	5 U.S	S.C. §	552a(b)	
							-

From: noreply@dma.mil

To: CESWL-PA SWL; r Privacy Act of 1974, 5 U.S.C. § 5

Subject: [EXTERNAL] Little Rock District Contact Form: Bull Shoals Lake Master Plan

**Date:** Thursday, September 04, 2014 3:23:38 PM

This message was sent from the Little Rock District website.

Message From: Privacy Act of 1974, 5 U.S.C. § 552a(t

Privacy Act of 1974, 5 U.S.C. § 552a(b)

Response requested: No

Message:

Many years ago, Sen. Sheid had proposed building a bridge between the town of Bull Shoals and a future recreation site known as Ozark Isle. That bridge would have not only opened up recreational facilities for people of the area as well as visitors, but it would have connected the County of Marion which is split in half by the lake itself. The concept seemed quite interesting at the time for many reasons. One, a bridge would have opened a causeway linking the North side of the lake to the south creating more traffic to the County and stimulating commerce and economic opportunity for the whole region. Secondly, it could attract many visitors seeking fishing and recreational activities that Bull Shoals Lake provides including the potential use of Ozark Isle and the many other properties in the area. My question is, has the USACE given any thoughts to Sen. Sheid's proposals of long ago. I would appreciate any information in regards to the development of this area. Sincerely,

-----

From: Privacy Act of 1974, 5 U.S.C. § 552a(b)

To: CESWL-BS Master Plan

Subject: [EXTERNAL] Master Plan question

Date: Friday, August 22, 2014 8:46:33 AM

Dear USACE,

Now that the Bull Shoals Dam Site Park is closed and the buildings removed, is the land going to be "rezoned" to non-state park Corp land?

Thank you,

Privacy Act of 1974, 5 U.S.C. § 55

From:

Privacy Act of 1974

Master Plan

Subject: [EXTERNAL] Masterplan revisions

Date: Wednesday, August 13, 2014 2:42:34 PM

I only have 1 thought on this subject. If there is a need for this because something is not functional without any changes then fine. If you're changing it just to justify your jobs and make things more difficult as government usually does I won't support you.

Privacy Act of 1974, 5 U.S.C. § 552a(b)

From: Privacy Act of 1974, 5 U.S.C. § 552a(b) To: CESWL-BS Master Plan Privacy Act of 1974, 5 U.S.C. § 552a(b) Cc: Subject: [EXTERNAL] Twin Lakes Date: Wednesday, August 13, 2014 8:14:53 AM Hi Dana. Are the upcoming workshops for Bull Shoals Lake only or are you holding them for Norfork Lake at the same times and locations? If Norfork Lake isn't part of this one, do you have an estimate for when the Norfork Lake Master Plan Revision is likely to begin? Thanks! ATTENTION: THIS E-MAIL MAY BE AN ADVERTISEMENT OR SOLICITATION FOR PRODUCTS AND SERVICES. To unsubscribe from marketing e-mails from: Privacy Act of 1974, 5 U.S.C. § 552a(b)

 From:
 Coburn, Dana O SWL

 To:
 CESWL-BS Master Plan

 Cc:
 Porter, Tony SWL

Subject: FW: [EXTERNAL] Bull Shoals Master Plan Update Process (UNCLASSIFIED)

**Date:** Thursday, October 02, 2014 8:07:28 AM

Classification: UNCLASSIFIED

Caveats: NONE

----Original Message-----From: Hiser, Jonathan A SWL

Sent: Thursday, October 02, 2014 7:54 AM

To:

Cc: Coburn, Dana O SWL

Subject: RE: [EXTERNAL] Bull Shoals Master Plan Update Process (UNCLASSIFIED)

Classification: UNCLASSIFIED

Caveats: NONE

#### Privacy Act of 1974, 5 U.S.C. § 552a

Thanks for your interest in the Bull Shoals master plan process and I'm copying Ms. Coburn on this response to ensure she is in receipt of your comments.

Your concerns and questions regarding private floating facilities are addressed by the shoreline management plan (SMP) which was originally known as the lakeshore management plan. The current plan was approved in 2006 and is posted on the Bull Shoals Lake website <a href="http://www.swl.usace.army.mil/Missions/Recreation/Lakes/BullShoalsLake/ShorelineManagement.aspx">http://www.swl.usace.army.mil/Missions/Recreation/Lakes/BullShoalsLake/ShorelineManagement.aspx</a> and I believe this may answer many of questions.

The master plan is the over-arching guidance document that describes how the resources of the lake will be managed in the future through the classification of public land. The master plan does not address the details of how and where shoreline use permits may be issued, however it does set the stage for implementation of the shoreline management program. After the master plan is revised, the operational management plan will be revised, and shoreline management plan may be revised based upon the outcome of the master plan revision, to be consistent with the goals identified in the master plan.

Again, I appreciate your interest and please contact me should have additional questions.

Jon Hiser Operations Project Manager (Acting) Bull Shoals and Norfork Dams and Lakes 870-425-2700, ext 1432

Privacy Act of 1974, 5 U.S.C. § 552a(b)

October 01, 2014 5:48 PM

To: Hiser, Jonathan A SWL Cc: CESWL-BS Master Plan

Subject: [EXTERNAL] Bull Shoals Master Plan Update Process

Good Morning Mr. Hiser.

This email is related to the Bull Shoals Master Plan Update Process that is currently ongoing.

I have submitted comments to MS Corburn in a prior email. They are included at the end of this email in case you did not get the chance to see them. I do not have her email address so I would appreciate your forwarding this email if you think it has value.

I understand that the process of updating the Master Plan is like being a judge in the 'cutest baby' contest – there is no right answer and everyone gets irritable at some point.

My current concern relates to private dock permits.

As I understand the process today...

- There are dock zones outlined/enumerated in the current version of the lakeshore management plan.
- There are an allotted number of docks within each dock zone
- The current notion/statement by the Corp is that until 75% of the current dock zones are occupied, no changes will be considered for new zones or expansion of existing zones.
- The 'old' rules stated that for a dock permit to be issued the access had to be in an existing zone and within 350 feet of the conservation pool height which was 654.00
- That separation distance has been subsequently reduced from 350 feet to 200 feet by regulatory processes.
- Since those rules were published the Minimum Flow initiative has been implemented. The plan apparently has now changed so that the 'new' conservation pool is at 659 to 661 feet depending on the season.

All that leads to some confusion.

As the Master Plan is developed it would be helpful to answer the following questions...

- Will the current requirement of 200' to access a private boat dock be the distance to the 'new' conservation pool height?
- What is that 'new' conservation pool height -- 659 or 660 or 661?
- Based on the answer to the first question, how many permits can actually be issued for the existing zones. As I understand the current process there might be a 'theoretical' number of docks available but when actual in-field measurements are made the number will be substantially lower because of the reduction to 200' separation distance from the prior 350' distance.
- That actual number of dock permits available might he higher based on the change definition of the conservation pool to a new height.
- · Those data should be available to review and possibly include in the Master Plan Revision

currently underway. Actual facts will certainly help the public conversation on this topic.

Although it would seem like a lot of work, my view is that it can be done with your current staff using Google Earth maps. Google Maps has a good measurement tool that can be applied to the current photos.

If I can be of any assistance or this email is unclear, be sure to call me for clarification.

*****

Cut 'n Paste of Email to MS Corburn of my comments previously submitted.

#### Primary Concern

Bull Shoals Lake is located in a primarily rural area. It is an important driver of economic activity since agricultural and mineral extraction interests are now secondary. The local communities have now become enclaves for older (senior) residents. The younger residents in the communities with children face the prospect of watching the best and brightest of those children move away for job/career reasons. One of the management goals should be the creation of industries or opportunities for economic expansion in areas not related to senior focused service industries such as food service, medical care or care giving. Only with a vibrant and growing local economy can families grow and watch their children become contributing members of the local economy.

I believe that a management goal should be supporting an economic environment that would sustain multiple-generation family units from birth to latter years.

#### 20 Year View

My view of the lake in 20 years is more 'developed'. The resort paradigm of the past is no longer viable. Most likely what is needed are changes that focus on individual ownership and the associated activity which will improve the economic activity in this area.

#### Importance of Bull Shoals

The fact of the lake and its views and recreation are important. Of equal importance is the consequence of the current regional economic isolation.

#### Changes in lake

Recognize that local economic activity is focused on better opportunities and expanded use and appreciation of the lake values and associated environs. Keeping a 97 mile long lake in a state of isolation and regulatory restriction penalizes the local community and its residents.

#### rivacy Act of 1974, 5 U.S.C. § 552a(b)

view of IYF Inc.

this email are the personal views of the sender and do not necessairly reflect the

Classification: UNCLASSIFIED

Caveats: NONE

Classification: UNCLASSIFIED

 From:
 Coburn, Dana O SWL

 To:
 CESWL-BS Master Plan

 Cc:
 Porter, Tony SWL

Subject: Fw: BS Master Plan comment (UNCLASSIFIED)

Date: Tuesday, September 30, 2014 3:24:09 PM

---- Original Message -----From: Driver, Laurie SWL

Sent: Tuesday, September 30, 2014 03:09 PM Central Standard Time

To: Coburn, Dana O SWL

Subject: BS Master Plan comment (UNCLASSIFIED)

Classification: UNCLASSIFIED

Caveats: NONE

-----Original Message-----

#### Privacy Act of 1974, 5 U.S.C. § 552a(b)

Sent: Tuesday, September 30, 2014 3:09 PM

To: Driver, Laurie SWL

Subject: [EXTERNAL] Re: test (UNCLASSIFIED)

Ms. Driver, These CESWL addresses do not seem to operate. Please forward my input to the proper address. Thank you.

Thank you for accepting inputs for such an important project.

The things that are most important to me about the lake is the clean water, safe environment, and serenity.

My interest is primarily in the Music Creek area. I enjoy the level of activity that exists there now. I would support and would vote for the area and any proposed development be kept or changed to a low density level.

Thank you for the opportunity to participate in the process. I will continue to be in touch as the updated plan progresses.

Regards,

Privacy Act of 1974, 5 U.S.C. §

On Tuesday, September 30, 2014 3:06 PM, "Driver, Laurie SWL" <Laurie.T.Driver@usace.army.mil>wrote:

Classification: UNCLASSIFIED

Caveats: NONE

Classification: UNCLASSIFIED

Classification: UNCLASSIFIED

From: <u>Coburn, Dana O SWL</u>

To: <u>CESWL-BS Master Plan</u>; <u>Singleton, Robert SWL</u>; <u>Porter, Tony SWL</u>

Subject: FW: Revision of Bull Shoals Master Plan - Scoping Meeting on Environmental Assessment (UNCLASSIFIED)

**Date:** Friday, August 15, 2014 3:22:58 PM

Classification: UNCLASSIFIED

Caveats: NONE

Please add this to the Agency Comment folder.

Thanks, Dana

-----Original Message-----

From: Privacy Act of 1974, 5 U.S.C. § 552a(b)

August 15, 2014 3:16 PM

To: Coburn, Dana O SWL

Subject: [EXTERNAL] Revision of Bull Shoals Master Plan - Scoping Meeting on Environmental

Assessment

Ms. Coburn: EPA is interested in the Corps update of the Bull Shoals Plan, however, we cannot attend the scoping meeting. We take this opportunity to ask that the Clean Water Act Section 404(b)(1) Guidelines be fully implemented in this planning. Thank you for inviting us to participate.

Classification: UNCLASSIFIED



Please use this form to respond to the following three questions that will be asked in this workshop. You may also use this form to provide additional comments about how you would like to see the Bull Shoals Lake Master Plan revised or on the issues that should be studied before a decision is made on Master Plan revisions.

Feel free to take an extra form and send it back by September 30, 2014, to USACE at the addresses below.

## Privacy Act of 1974, 5 U.S.C. § 552a(b)

		9		7-45. V		
How would ye	ou like to see Br	III Shoals Lak	e in 20 years	? Mu	ch the same	_
as it	in toda	ax. 410	t aver	Comme	icialized with	
restrict	ed acces	50 000	ecially i	n the u	none narrow	_
area q	5 the la	le be	twent	Powers	its som and	_
anauce	T#.33.					-
What about B	Juli Shoals Lake	ls most impo			east important to you?	
11105+ V	nortan		per ac		strictions -	+
reepu	23 aur	laice (	lean, a	nd uno	t aven crawder	<u>X</u> _
Legot	importo	di tru	s the i	ncreac	e in new	
publi	c acce	s pi	Nth_			_
What change	s, if any, would	vou like to co	a at the lake		T 1000 1 1 1 1 1 1 1 1 1 1 1 1 1 1 1 1 1	=
1000	ans D.	YOU O C	O MILL	ha F	no Diano	-
D CLAR	rent or	aster.	0100	Vin	not oo	
00000	ble	ALCO CONTRACTOR	1	1.2.30	434-4-141	
Additional cor	mments on the	Master Plan F	Revision or at	out issues th	at should be studied:	
no ad	ditional	acress	O ver	e cha	voco but weer	
markers	33-39	and a	special to	s truer	sito Dam wit	0
pecific	fores it	xturen	marke	0 334	35 as well as	
Detinee.	N 3743	12 as 4	nece or	noll, nar	now arean of the	10
vouce ha	we ample	public	access,	publico	Locks, of marida	
	l Branch, Planning a	and Environmen	tal, USACE, Little		tention to: Dana Coburn, Chief, O. Box 867, Little Rock, AR 72203 .army.mil	3.
		Website	http://go.usa.	ov/5hGF		
Written c	omments must be	postmarked, e-n	nailed, faxed, or	otherwise subm	itted by September 30, 2014.	
Age	18 - 29	30 - 40	41 - 50	51-64	65 and older	
(optional)						
	$\sim$					



Please use this form to respond to the following three questions that will be asked in this workshop. You may also use this form to provide additional comments about how you would like to see the Bull Shoals Lake Master Plan revised or on the issues that should be studied before a decision is made on Master Plan revisions.

Privac	y Act of 1974,	5 U.S.C. §	§ 552a(b)

How would you	ou like to see B	ull Shoals Lak		ept 29, 20	)14	
DO NO Lake	of the Oza	1	0 1 0	s become	rug like:	
any l documents	nomes or nomes or mented nomes + n	m. kaya The shore resorts appowed esorts b e lake.	built respective moni-	uting No man a Clear rear the system tered at Docks no	least important to you development in Lake have lake have	stems Cîmport
	No	Changi	Pri	vacy Act of 19	74, 5 U.S.C. § 552a(b)	
Additional co	mments on the	Master Plan I	Revision or a	bout issues th	at should be studied:	
J we a	clean lak		Idren + Day I ho sity Rec	great	to be able over developr	40 nent.
	may be submitted al Branch, Planning	via mail, email, f and Environmen	ax or the projectal, USACE, Little	t website with a	tention to: Dana Coburn, 6.0. Box 867, Little Rock, AF	
		Website	: http://go.usa.	gov/5hGF		
Written c	comments must be	postmarked, e-n	nailed, faxed, or	otherwise subm	itted by September 30, 20	14.
Age (optional)	18-29	30 - 40	41-50	51-64	65 and older	



Please use this form to respond to the following three questions that will be asked in this workshop. You may also use this form to provide additional comments about how you would like to see the Bull Shoals Lake Master Plan revised or on the issues that should be studied before a decision is made on Master Plan revisions.

Privacy	Act of 197	4, 5 U.S.C.	§ 552a(b)
	,	., • • • • • •	3

How would y	ou like to see B	ull Shoals Lak	e in 20 years	2 Lu	rould like	& Sec
- Dull	Swals &	all as	mislin	2 4 uno	rounded as	the
reserve	aliens ofn	y grande	deldion	Deagus	in it I sel	anto
retire	on the Nov	Rela		1 0 (	5	
What about B	Bull Shoals Lake	is most impo	rtant to you?	What is the I	east important to	you?,
They go	nuly freel	s at Bul	Sports	Take from	assund to	e Stale
en and	La Police a	JA John	Latte.	ux o conte	my becry h	the lake
Colont	hon are	noun a	el clod	ren i We	Street The	not to
litters	Burne	Trust of	we see	of to Re	repour lat	e' Clean
What change	s, if any, would	sugar like to se	a at the lake	? access to	and docb-/1)	lance
100 lime	a walk de	in the m	7	Lechien	a do lleave e	vents mer
adletic	Dayenold	· 2 of the	4 owners	of our doel	cannot gold	eventhe,
walk any	Man Library	would	elegto be	bylole to a	rue a mule	down coop
Additional col			11 - 1	pout issues th	at should be studi	ed
of all Co	re + pair	those do	1 200 A 1000	extact of	See Galls	t other
gatte 4	Le house to	per uf	out pa	contist on	Dotcheldeen	at yoken
Bendy Che	u hope th	en don't	111	cables	top throng	W Cheboord
Comments	may be submitted	via mail, email.	1 -00 1 -//-	t website with at	tention to: Dana Cope	rn. Chief.
	l Branch, Planning	and Environmen	tal, USACE, Little	Rock District, P.	O. Box 867, Little Rock	
at Yokun	- Bone to p	Tribai	ail: CESWL-BSM: (U) LOC : http://go.usa	sterPlan@usace	parky los	r
Written c	comments must be			1/2	itted by September 30	), 2014.
Age	18 – 29	30 – 40	41 – 50	51 – 64	65 and older	
(optional)	1.0			$\otimes$	201	,
> x the	nx the area	a arous	d Big	music a	e managemento maintain	reed 5
low &	denso	ty recra	ration or	wild led	e managemen	farea-
none	ed for me	ore park	s an row	- Herel	to maintain	what we has



Please use this form to respond to the following three questions that will be asked in this workshop. You may also use this form to provide additional comments about how you would like to see the Bull Shoals Lake Master Plan revised or on the issues that should be studied before a decision is made on Master Plan revisions.

	*		
Privacy Act of 19	974, 5 L	J.S.C. §	552a(b)

		U.Charlatal	- i- 20	, ,	+0011 1101
ow would yo		MODE T	SOAT T	Docks	OD MAZINALAS
Clean	up Do	WN TR	IGAS AN	D W00	D ON CORP
Vhat about Bu いみてとい		e is most impo	rtant to you?	What is the l	east important to you?
No. C. Combre					
What changes	if any, would	you like to se	e at the lake?	BOAT	Docks
UP DA	TEU AI	no kei	PACEED		at should be studied:
UP DA	TEU AI	no kei	PACEED		at should be studied:
Additional con	may be submitted	Master Plan F	Revision or ab	website with at	tention to: Dana Coburn, Chief, O. Box 867, Little Rock, AR 7220:
Comments r	may be submitted Branch, Planning Fax: (50	d via mail, email, fig and Environment (01) 324-5605, Em	Fax or the project tal, USACE, Little ail: CESWL-BSMae: http://go.usa.g	website with ate Rock District, PasterPlan@usace	tention to: Dana Coburn, Chief, O. Box 867, Little Rock, AR 7220:
Additional con  Comments in Environmental	may be submitted Branch, Planning Fax: (50	d via mail, email, fig and Environment (01) 324-5605, Em	Fax or the project tal, USACE, Little ail: CESWL-BSMae: http://go.usa.g	website with ate Rock District, PasterPlan@usace	tention to: Dana Coburn, Chief, O. Box 867, Little Rock, AR 7220:
Additional con  Comments r Environmental	may be submitted Branch, Planning Fax: (50	d via mail, email, fig and Environment (01) 324-5605, Em	Fax or the project tal, USACE, Little ail: CESWL-BSMae: http://go.usa.g	website with ate Rock District, PasterPlan@usace	tention to: Dana Coburn, Chief, O. Box 867, Little Rock, AR 7220:



Please use this form to respond to the following three questions that will be asked in this workshop. You may also use this form to provide additional comments about how you would like to see the Bull Shoals Lake Master Plan revised or on the issues that should be studied before a decision is made on Master Plan revisions.

Feel free to take an extra form and send it back by September 30, 2014, to USACE at the addresses below.

# Privacy Act of 1974, 5 U.S.C. § 552a(b)

	vater and protected natural habitat for wildlife and migrating birds utterflies. A place attractive to law density use.
	out Bull Shoals Lake is most important to you? What is the least important to you?
LEAST:	Development-that would attract boots and crowds like Lahe of the ozarks. Hunting.
What cha	anges, if any, would you like to see at the lake? Llean water.
would	I comments on the Master Plan Revision or about issues that should be studied:  [ like to see areas not developed now revert to environmentally we and be closed to development in the puture.
201517	The profit of cluster to detector mark in the parity.
	nents may be submitted via mail, email, fax or the project website with attention to: Dana Coburn, Chief, mental Branch, Planning and Environmental, USACE, Little Rock District, P.O. Box 867, Little Rock, AR 72203.  Fax: (501) 324-5605, Email: CESWL-BSMasterPlan@usace.army.mil
	mental Branch, Planning and Environmental, USACE, Little Rock District, P.O. Box 867, Little Rock, AR 72203.
Environm	mental Branch, Planning and Environmental, USACE, Little Rock District, P.O. Box 867, Little Rock, AR 72203.  Fax: (501) 324-5605, Email: <a href="mailto:CESWL-BSMasterPlan@usace.army.mil">CESWL-BSMasterPlan@usace.army.mil</a>



Please use this form to respond to the following three questions that will be asked in this workshop. You may also use this form to provide additional comments about how you would like to see the Bull Shoals Lake Master Plan revised or on the issues that should be studied before a decision is made on Master Plan revisions.

Privacy	Act of 1	1974, 5	U.S.C.	§ 552a(b)
_				

Natural	areas pro	tested.	/	,	
What about E	Bull Shoals Lake	is most impo	ortant to you?	What is the	least important to you?
					ermitted in
sperfice	areas .	They the	· Cake /	comain.	unerouded and
same	ey unopor				
Least in	sortant: (	mune	in devo	Corners	· Hunting .
Karde 1	gwerboni	5		,	0
viiat change	s, ii aliy, would	you like to se	e at the lake		
(hinter					
Unelian	nged				
Unelias	nged				
	V				
Additional co	mments on the	Master Plan F	Revision or al	oout issues th	at should be studied:
Additional co	mments on the	Master Plan F	Revision or al	oout issues th	d) should be
Additional co	mments on the	Master Plan F	Revision or al	oout issues the	d) should be
Additional co	mments on the	Master Plan F	Revision or al	oout issues the	d) should be
Additional co	mments on the	Master Plan F	Revision or al	oout issues the	d) should be
Additional co areas reclass and t	mments on the	Master Plan F	Revision or al	oout issues the	should be
Additional control of the comments	mments on the	Master Plan F	Revision or al	t website with a	tention to: Dana Coburn, Chief,
Additional control of the comments	mments on the	Master Plan F	Revision or all street (street)	t website with at	tention to: Dana Coburn, Chief,
Additional control of the comments	mments on the	Master Plan F	Revision or all and all and all and all and all and all all all all all all all all all al	t website with at a Rock District, PasterPlan@usace	tention to: Dana Coburn, Chief,
Additional co	may be submitted a Fax: (501	wia mail, email, f and Environment 1) 324-5605, Ema	Revision or all and all all all all all all all all all al	t website with at a Rock District, PasterPlan@usace	tention to: Dana Coburn, Chief, O. Box 867, Little Rock, AR 72203
Additional consumates and to the comments Environmental	may be submitted a Fax: (501	wia mail, email, f and Environment 1) 324-5605, Ema	Revision or all and all all all all all all all all all al	t website with at a Rock District, PasterPlan@usace	tention to: Dana Coburn, Chief,
Additional consumation of the comments of the	may be submitted a Fax: (501	via mail, email, f and Environment 1) 324-5605, Ema Website postmarked, e-n	Revision or all and all all all all all all all all all al	t website with at a Rock District, PasterPlan@usace	tention to: Dana Coburn, Chief, O. Box 867, Little Rock, AR 72203
Additional co	may be submitted a Fax: (501	wia mail, email, f and Environment 1) 324-5605, Ema	Revision or all and all all all all all all all all all al	t website with at a Rock District, PasterPlan@usace	ttention to: Dana Coburn, Chief, O. Box 867, Little Rock, AR 7220:



Please use this form to respond to the following three questions that will be asked in this workshop. You may also use this form to provide additional comments about how you would like to see the Bull Shoals Lake Master Plan revised or on the issues that should be studied before a decision is made on Master Plan revisions.

	The state of the s	
Privacy Act of 1974,	5 U.S.C. § 552a(t	D)

How would y	ou like to see B	ull Shoals Lal	ce in 20 years	5 bug	ty much	the
Same	33 th	· lake 1	5 mai	une	- dican w	pater.
Itw	and De	nice t	DSCC	the ar	cas sum	andir
the	laka C	towns	) Impro	at to	bring or	OPE
12 H	r lake	TON	aucho	cstrass	arca's	SUMBUI
the	lake.		Not 11	ce Lax	= OF the O	ZARKS
What about B	ull Shoals Lake	is most impo	ortant to you?	What is the I	east important to	you?
thew	ater ana	lity 15	most	14. H	e scenie	1
33pc	ts. This	13 3 13	create	are leve	a fishing	2
-prings	people	5 the	data	rut of	pend ou	the
Libater	(tapy)	4 then	tyle.		1	
(INC 10	the 116	z and a	ALCS 18	impor	tant.)	
What changes	s, if any, would	you like to se	e at the lake	s more	deanup	of
log de	bricta. I	dlike	to sec	som :	DOC FOT D	rook
1100	conduce	-day	arcas-	launch	ing-	
216w	planned'	activity	cs / ra	ces-tou	markents)	
Additional cor	mments on the	Master Plan I	Revision or at	out issues th	at should be studi	ied:
There	- SCOT	12 to 1	xton	101 -	netra	Tron
of are	as. The	JE 13 1	plantu	of Loa	o for mo	XC_ 1
nice k	adama a	nd acti	Si Litil	JHI1	competion	13
agad	in the	busine	55 about	7.		
TI	must b	= planne	ed for a	Il not 11	ost afrow.	(
Comments	may be submitted	via mail, email, f	ax or the project	website with at	tention to: Dana Cobu	rn. Chief.
					O. Box 867, Little Rock	
				sterPlan@usace		
		Website	e: http://go.usa.g	gov/5hGF		
Written o	omments must be	postmarked, e-n	nailed, faxed, or	otherwise submi	itted by September 30	), 2014.
Age	18 – 29	30 – 40	41 – 50	51-64	65 and older	
(optional)				(X)		
				XX		



Please use this form to respond to the following three questions that will be asked in this workshop. You may also use this form to provide additional comments about how you would like to see the Bull Shoals Lake Master Plan revised or on the issues that should be studied before a decision is made on Master Plan revisions.

Feel free to take an extra form and send it back by September 30, 2014, to USACE at the addresses below.

# Privacy Act of 1974, 5 U.S.C. § 552a(b)

How would y	ou like to see B	ull Shoals Lak	A	? Nice	clear lake	
resid in ord	official +	s like		reek ore	opened, more	
What about B	Bull Shoals Lake Rautiful there still ife for p	water h	rtant to you?	Keepins	least important to you?	
What change		ar is all of the		1 /1		=
from	water,	mone co	amp gree	usels	restaraunts a	cces
from	water,	mone co	amp gree	out issues th	nat should be studied:	CLES
from	water,	mone co	amp gree	out issues th	nat should be studied:	bad
from	water,	mone co	amp gree	out issues th	nat should be studied:	bad
Additional co	mments on the	Master Plan F to the O a bid o als me at Kee via mail, email, f.	Revision or at 2 ank of that ax or the projectal, USACE, Little	out issues the there the The	nat should be studied:  Sale and you  IS some thing  Lodosia area is  One restauran  ttention to: Dana Coburn, Chie  O. Box 867, Little Rock, AR 72	
Additional co	mments on the	Master Plan F	Revision or at 2 ank of that ax or the projectal, USACE, Little	t website with a Rock District, Plane	nat should be studied:  Sale and you  IS some thing  Lodosia area is  One restauran  ttention to: Dana Coburn, Chie  O. Box 867, Little Rock, AR 72	
Additional co	mments on the	Master Plan F	Revision or all	t website with a Rock District, Forster Plan@usaco	nat should be studied:  Sale and you  IS some thing  Lodosia area is  One restauran  ttention to: Dana Coburn, Chie  O. Box 867, Little Rock, AR 72	203.
Additional co	mments on the	Master Plan F	Revision or all	t website with a Rock District, Forster Plan@usaco	tention to: Dana Coburn, Chie.  O. Box 867, Little Rock, AR 72	203.



Please use this form to respond to the following three questions that will be asked in this workshop. You may also use this form to provide additional comments about how you would like to see the Bull Shoals Lake Master Plan revised or on the issues that should be studied before a decision is made on Master Plan revisions.

ivacy Act of 1974, 5 U.S.C. § 552a(b)

Feel free to take an extra form and send it back by September 30, 2014, to USACE at the addresses below.

1	
F	
Hov	would you like to see Bull Shoals Lake in 20 years? Twoved Like The
AR	Reas AROUND The LAKE TO GROW NOT DIE . KERDING THE
Ke	eaple AND FUTURE OF The LAKE The LAKE is going BACKWA
t	OT FORWARDS LIKE IT ShoulD.
Wha	at about Bull Shoals Lake is most important to you? What is the least important to you?
TI	ie WATER QUALITY, The fishing QUALITY, Being ABLE TO
Do	WHAT I WANT WITH MY DOCK LIKE IMPROVEMENTS
10	AST IMPORTANT YOUR RULES ABOUT PRIVING TO YOUR DOCK AND
Ko	ceping GRASS CUT. OF NOT Being ABLE TO CLEAR OUT BRUSH
+0	grass + Trees.
	it changes, if any, would you like to see at the lake? More Development Around
TH	THE AREA'S SO THE TOWNS STAY ALIVE, LET PEOPLE ENIOY
TI	beir Docks They Should BE ABLE TO have fun Like putring
45	LIDE, OR DIVING BOAKD ON THEM SO KIDS CAN BE KIDS.

Comments may be submitted via mail, email, fax or the project website with attention to: Dana Coburn, Chief, Environmental Branch, Planning and Environmental, USACE, Little Rock District, P.O. Box 867, Little Rock, AR 72203. Fax: (501) 324-5605, Email: <a href="mailto:ceswl-BSMasterPlan@usace.army.mil"><u>CESWL-BSMasterPlan@usace.army.mil</u></a>

Additional comments on the Master Plan Revision or about issues that should be studied:

Should NOT MAKEISO HARD TO MAKE AN

Website: http://go.usa.gov/5hGF

Written comments must be postmarked, e-mailed, faxed, or otherwise submitted by September 30, 2014.

Age	18 - 29	30 - 40	41-50	51-64	65 and older
(optional)					



Please use this form to respond to the following three questions that will be asked in this workshop. You may also use this form to provide additional comments about how you would like to see the Bull Shoals Lake Master Plan revised or on the issues that should be studied before a decision is made on Master Plan revisions.

Feel free to take an extra form and send it back by September 30, 2014, to USACE at the addresses below.

# Privacy Act of 1974, 5 U.S.C. § 552a(b)

2 won	ed like it	to be a	bearte	el and	Olice w	ite 110	it
to toda	es but	with a	few M	ne re	stevant	- Not	101-
just Do	Igou . wo	uld be	Jable to	etro p	fave h	ench A	C 1-1
0	lenjoy th	· bearty	of the	ahi /			
What about	Bull Shoals Lake	is most imp	ortant to you	What is the	least importa	nt to you?	
-11	A.A	- 11			- 0		- 5
Kupine	gour lave	· Clian	- 600	y import	art. It	int Bu	IL &
Shore 1	is still or	y Chan	- 2 fg	as the	lakes 7	Rat du	mp s
MO OW	lature	may 7	wo Trella	a char.	· Want 8	bea	the
they have	and is h	Spell	1 10	stip, a	nce they	nave	3
1 110	corcas of	rquises 1	right or	the to	the · Don.	t want to	nat to
What change	es, if any, would	you like to			little le	nient 1	n
40.4	can do on	4 1 5 7	wate for	a. Such	as make	in impro	vements
yourow 7)	avery so go	1/	lot of	aper wor	a. Maybe	they 5h	ruld
lock. Show	O TOBALT Drift		In Jock to	to p. now		mprove	- your
Additional co	omments on the	Master Plan	Revision or al	out issues th	at should be	studied:	/
Firem Ho	m. ob 0 11	m.11 4	1.10 1.1	1. 1.			
Room the	1-51	rould's t	want	to occom	e a long	the 021	tells
5 5.11	- I labk no	7	would	like to	au a x	w mp	novemen
40 127			ari here		2. bunde	meny 1/	ear-
Comments		ut Oum		us lake	so going	Backwan	ICS INFIL
Environment	al Branch, Planning	and Environme	ntal. USACE. Little	Rock District P	O Boy 867 Little	Coburn, Chief	of focus
	Fax: (501	) 324-5605, En	nail: CESWL-BSM	sterPlan@usace	e.armv.mil	Because	
			e: http://go.usa.			Re	Striction
Written	comments must be				itted by Septemb		
				otherwise subm	itted by Septemb	per 30, 2014.	
Age	18 – 29	30 - 40	41-50	51 - 64	65 and older		

(optional)



Please use this form to respond to the following three questions that will be asked in this workshop. You may also use this form to provide additional comments about how you would like to see the Bull Shoals Lake Master Plan revised or on the issues that should be studied before a decision is made on Master Plan revisions.

Privacy	/ Act of 1974	. 5 U.S.C. 8	§ 552a(b)	
			$\mathbf{J}$	4

1.00		/	1500	-		
	ou like to see B	ull Shoals Lal	ke in 20 years	? I wou	ld like to see	
more ac	cesibility to	the lake 1	in terms o	+ boat la	unches and	
Marinas.	1 think	the area	Classific	etons show	Il remain as-	they
are and 1	not become	more re	Stricting.	I think	it should be	/
available.	for people to	be able	to get 1	to the was	ter and have a	ecess to
it with	less restric	tion-cer	trinky not	more re	striction.	
What about	Bull Shoals Lake	is most impo	ortant to you?	What is the	least important to you	12
The take	and Shore	line show			Doodle Can Wa	9K
Safely alor	ng the shore	line The	don't tra	set nee	to be abaren	5
the Idon't	Inresent +	ine dance	to around	no Droper	fils. Adding a	1d donal
rostriction	is and con	letions /15	Octrime	-17/1/1/1	the hounds link	A CASTIONAL
are neigh	was of the	e lake.		1121	me perpe sun	
	, , , , ,	10010				
	128	25	- C - 62 11 C 64 Y	M	P - 11:	NAC 2
Such as	es, if any, would				less for public	USE-
Additional on		Marta Dia i				
Additional co	ment with		Revision or at	-	at should be studied:	
have a	Delle and	own adjo	ining pro	perly snow	la de able to	77
have a s	to bus and	my to the	e lacke	+ Think T	ney should be	the
10 Clear o	ceors ana	ciesa Drai	nonis ele-	o reave	tire threats.	1 think
accumonal I	ISTICTION UN	lake area	is would b	e very un	111	Change
the way to	le jake coul		oyea. It		no would be nego	
Comments	may be submitted	/ia mail, email, f	ax or the project	website with at	tention to: Dana Coburn, C	hief, laffoctor
Environmenta					O. Box 867, Little Rock, AR	72203.
	Fax: (501		ail: CESWL-BSMa		.army.mil	
			: http://go.usa.g			
Written o	comments must be	oostmarked, e-n	nailed, faxed, or	otherwise subm	itted by September 30, 201	14.
Age	18 – 29	30 – 40	41 – 50	51 – 64	65 and older	
(optional)				1	O did older	



Please use this form to respond to the following three questions that will be asked in this workshop. You may also use this form to provide additional comments about how you would like to see the Bull Shoals Lake Master Plan revised or on the issues that should be studied before a decision is made on Master Plan revisions.

Feel free to take an extra form and send it back by September 30, 2014, to USACE at the addresses below.

# Privacy Act of 1974, 5 U.S.C. § 552a(b)

How would y	ou like to see Bul	l Shoals Lak	ce in 20 vear	cleAn	USEAG	Ble, Acc	235 1	8/2
	All CURRENT							
	pinion							
To Th	E LAKE MA	NEED	MORE /	+ d & E CLATE	SANI	TATION	pro	9 RAMS
30 50	EWAGE, ETC.	DOES	NOT E	NTER 7	HE CAK	E BEL	5'	
	LIKE TO SE							#TISTO
What about I	Bull Shoals Lake is	s most impo	ep NORA	? What is the	e least imp	ortant to y	ou?_	
AS PEEP	es, if any, would y	ury ne	TIRE , A	ud IF	FORTH	NATE 7	0 11	AVE
A BOAT	DOCK LOS	€ AB11,7	\$ 70 A	1655 00	LE TO HE	ALTH .	F554	E5
Common	SENSE, And	Specific	PATHS 1	COR 45A96	TO LA	KE would	BE	GREAT -
AUAIL: AWAY Share	ABLE FOR A	TO THE VEW BO. ACENT P Public	Public AT DOCK ADDERTY CONCERN:	DERMIT DEUNER S AND P	LEW US F	SAGE ALLOW EVER	REAS RE F	AR ACCESS
	BE FORE DUTI							
	may be submitted via al Branch, Planning an Fax: (501)	d Environmen		e Rock District,	P.O. Box 867			
		Website	: http://go.usa	.gov/5hGF				
Written	comments must be po	ostmarked, e-r	nailed, faxed, o	r otherwise sub	mitted by Se	ptember 30,	2014.	
Age	18 – 29	30 – 40	41-50	51-64	65 and	older	j	
(optional)						) /	/	
		Fo	a ALL OF	Your Efforts	MANK Privacy Ac	Vau of 1974, 5 U.S	.C. § 552	2a(b)



Please use this form to respond to the following three questions that will be asked in this workshop. You may also use this form to provide additional comments about how you would like to see the Bull Shoals Lake Master Plan revised or on the issues that should be studied before a decision is made on Master Plan revisions.

	Organization:
Address:	
E-mail:	Phone:
boats!	you like to see Bull Shoals Lake in 20 years? To keep the land that wide the lake natural as it is. No more big Leave the number of boat slips as it is. ver book ups to campagnounds.
	Bull Shoals Lake is most important to you? What is the least important to you?
the wo	of the lake unlike a mud hole lake Having accessored supply near home.
enta of th	es, if any, would you like to see at the lake? NO more water les, that destroyed the natural beauty e short line, Stop#is of slips from asing.
Additional co	omments on the Master Plan Revision or about issues that should be studied:
	s may be submitted via mail, email, fax or the project website with attention to: Dana Coburn, Chief, al Branch, Planning and Environmental, USACE, Little Rock District, P.O. Box 867, Little Rock, AR 72203.  Fax: (501) 324-5605, Email: CESWL-BSMasterPlan@usace.army.mil
	Website: http://go.usa.gov/5hGF
Written	comments must be postmarked, e-mailed, faxed, or otherwise submitted by September 30, 2014.
Age (optional)	18 – 29 30 – 40 41 – 50 51 – 64 65 and older



Please use this form to respond to the following three questions that will be asked in this workshop. You may also use this form to provide additional comments about how you would like to see the Bull Shoals Lake Master Plan revised or on the issues that should be studied before a decision is made on Master Plan revisions.

Feel free to take an extra form and send it back by September 30, 2014, to USACE at the addresses below.

	1
Privacy Act of 1974, 5 U	J.S.C. § 552a(b)

How would you like to see Bull Shoals Lake in 20 years? I would like more boat launch gecess to the lake.  I think the present classifications of shore
peter access to shere lines
What about Bull Shoals Lake is most important to you? What is the least important to you?
What changes, if any, would you like to see at the lake? More public areas
Additional comments on the Master Plan Revision or about issues that should be studied:  L would not want the classifications / Zoning changed to be more restrictive, especially an the big creek arm pear Big Creek Reservicions Tive,
Comments may be submitted via mail, email, fax or the project website with attention to: Dana Coburn, Chief, Environmental Branch, Planning and Environmental, USACE, Little Rock District, P.O. Box 867, Little Rock, AR 72203.  Fax: (501) 324-5605, Email: CESWL-BSMasterPlan@usace.army.mil
Website: http://go.usa.gov/5hGF
Written comments must be postmarked, e-mailed, faxed, or otherwise submitted by September 30, 2014.

41 - 50

51 - 64

65 and older

Age

(optional)

18 - 29

30 - 40



Please use this form to respond to the following three questions that will be asked in this workshop. You may also use this form to provide additional comments about how you would like to see the Bull Shoals Lake Master Plan revised or on the issues that should be studied before a decision is made on Master Plan revisions.

Feel free to take an extra form and send it back by September 30, 2014, to USACE at the addresses below.

Age

(optional)

18 - 29

30 - 40

### Privacy Act of 1974, 5 U.S.C. § 552a(b)

	Much as it is today - Hopefully not quite	
as much		
Via late	was are quite well managed and boat traffic	
	devatie	
e de la reservició	ull Shoals Lake is most important to you? What is the least important to you?	
Me-	어린지에 그렇게 하면 하다 하다 아니는 에는데 보이 되었다. 그렇게 되었다면 하다 하는 사람이 되었다면 하다 하는데 이번 사람들이 되었다. 그렇게 하는데 그렇게	
clear	un polluted water - In the 40 years I've	
1	mying - (35 of them as permanant resident)	
	cerity has deteriorated a bit but it is still	1
amazin		
- 1	partent would be any hidensity development (ame	SPAN
VALUE VICTORIA	Darke of	20,10
	, if any, would you like to see at the lake?	15
Expanision		
I own		CPS
road, a	community dock would be a great asset - and	100
Additional com	nments on the Master Plan Revision or about issues that should be studied:	
The second secon	ere are 5 small docks in our permitted cove !	
If the	available) Darking could be allowed to develop	
and the	& docks enlarged my could serve more owners	
without	adding an additional access road to the	
envivon	ment	
Comments n	may be submitted via mail, email, fax or the project website with attention to: Dana Coburn, Chief,	
Environmental	Branch, Planning and Environmental, USACE, Little Rock District, P.O. Box 867, Little Rock, AR 72203.	
	Fax: (501) 324-5605, Email: CESWL-BSMasterPlan@usace.army.mll	
	Website: http://go.usa.gov/5hGF	
	Website: http://go.dad.gov/siloi	

41 - 50

51 - 64

65 and older



Please use this form to respond to the following three questions that will be asked in this workshop. You may also use this form to provide additional comments about how you would like to see the Bull Shoals Lake Master Plan revised or on the issues that should be studied before a decision is made on Master Plan revisions.

Feel free to take an extra form and send it back by September 30, 2014, to USACE at the addresses below.

### Privacy Act of 1974, 5 U.S.C. § 552a(b)

I woul	d like	to see	in its	natura	1 state	
	ull Shoals Lake					
	ng in its					
,		- 3 3				
						1.0
					P	0
hat change	s, if any, would	you like to se	ee at the lake	? No -	turther	change
Vhat change	s, if any, would	you like to se	ee at the lake	? No -	further	Change
/hat change	s, if any, would	you like to se	ee at the lake	? <u>No</u>	further	Change
dditional co	mments on the	Master Plan	Revision or al	bout issues t	hat should be	studied:
dditional co		Master Plan	Revision or al	bout issues t	hat should be	studied:
dditional co	mments on the	Master Plan	Revision or al	bout issues t	hat should be	studied:
Additional co	mments on the	Master Plan	Revision or al	bout issues t	hat should be	studied:
additional co	mments on the	Master Plan	Revision or al	bout issues t	hat should be	studied:
Additional co	mments on the	Master Plan  ) at u al  via mail, email, and Environmer	Revision or al State	t website with a	hat should be settention to: Dana P.O. Box 867, Littl	studied:
Additional co	mments on the	Master Plan  Via mail, email, and Environmer  1) 324-5605, Em	Revision or al Salad fax or the project tal, USACE, Little rail: CESWL-BSM	t website with a e Rock District, lasterPlan@usac	hat should be settention to: Dana P.O. Box 867, Littl	studied:
Comments Environmenta	mments on the	via mail, email, and Environmer 1) 324-5605, Em	fax or the project tal, USACE, Little ail: CESWL-BSM: e: http://go.usa.	t website with a e Rock District, lasterPlan@usac	hat should be sattention to: Dana P.O. Box 867, Littl ce.army.mil	studied: a Coburn, Chief, e Rock, AR 72203
Additional co Lear Comments Environmenta	may be submitted I Branch, Planning Fax: (50)	via mail, email, and Environmer 1) 324-5605, Em	fax or the project tal, USACE, Little ail: CESWL-BSM: e: http://go.usa.	t website with a e Rock District, lasterPlan@usac	hat should be sattention to: Dana P.O. Box 867, Littl ce.army.mil	studied: a Coburn, Chief, e Rock, AR 72203 ber 30, 2014.



Please use this form to respond to the following three questions that will be asked in this workshop. You may also use this form to provide additional comments about how you would like to see the Bull Shoals Lake Master Plan revised or on the issues that should be studied before a decision is made on Master Plan revisions.

Feel free to take an extra form and send it back by September 30, 2014, to USACE at the addresses below.

How would yo	ou like to see Bu	ıll Shoals Lak	e in 20 years	? Just	The way	it is!
	ull Shoals Lake			What is the I	east important	to you?
What changes	from out	instead 283 was	of the	Boat se because	.1/	A Committee of the Comm
Additional conformation	mments on the	- it was	Revision or at	He main	traffice	sea The
allowed to	hove a dock	even to	complain	y are in	1 11	Kes I
	may be submitted of I Branch, Planning a	via mail, email, f and Environmen	ax or the project	website with at	O. Box 867, Little	
		Website	http://go.usa.g	gov/5hGF		
Written c	omments must be	postmarked, e-n	nailed, faxed, or	otherwise subm	itted by Septembe	er 30, 2014.
Age (optional)	18-29	30 – 40	41 – 50	51 - 64	65 and older	
(optional)				X		



Please use this form to respond to the following three questions that will be asked in this workshop. You may also use this form to provide additional comments about how you would like to see the Bull Shoals Lake Master Plan revised or on the issues that should be studied before a decision is made on Master Plan revisions.

Feel free to take an extra form and send it back by September 30, 2014, to USACE at the addresses below.

Privacv	Act of 197	4. 5 U.S.	C. § 5	552a(b)
		.,	<b>-</b> 3 '	

How would you like to see Bull S	Shoals Lake in 20 years? My preferce is fer it to
- remain the same as 12	tichen
What about Bull Shoals Lake is n	nost important to you? What is the least important to you?
Most important! Boats	Ng fishing, & the solitude. I would hope large
cruiser type bests won	Id Not be allowed in the upper port of the
13ke-say above the 3	In fishing, & the solitade. I would hope large ld not be allowed in the upper port of the
Least important : flood co	entvel
What changes, if any, would you	like to see at the lake?
More consideration for	stable lake level above the MM34 during the
fish spann	13 10 2 10 4 10 10 10 10 10 10 10 10 10 10 10 10 10
Additional comments on the Mas	ster Plan Revision or about issues that should be studied:
Thronk for allowing the	public input. Generally speaking except for
the comments above T	think the present plan should remain.
	nail, email, fax or the project website with attention to: Dana Coburn, Chief,
	Environmental, USACE, Little Rock District, P.O. Box 867, Little Rock, AR 72203.
Fax: (501) 32	4-5605, Email: CESWL-BSMasterPlan@usace.army.mil
	Website: http://go.usa.gov/5hGF
Written comments must be post	marked, e-mailed, faxed, or otherwise submitted by September 30, 2014.

41 - 50

65 and older

30 - 40

Age

(optional)

18 - 29



Please use this form to respond to the following three questions that will be asked in this workshop. You may also use this form to provide additional comments about how you would like to see the Bull Shoals Lake Master Plan revised or on the issues that should be studied before a decision is made on Master Plan revisions.

Feel free to take an extra form and send it back by September 30, 2014, to USACE at the addresses below.

	ICV AC				.C. § 552a(l
, , , ,	icy rio				10.300 Lan
E					
How would yo	ou like to see Br	ull Shoals Lak	e in 20 years	? CLEI	AN WATER
	5 TRANS			1715	NOW, NO
BIG ING	CREASE	AN BO	ATDUG	TAAF	FIC.
	_				east important to you?
-	0 1 1 1		11	1/1	FIN THE VIEW
	FLAKE		BETTE		O, PLEASE
1	CTTHE	,		PRIVA	
ON TH					2 UP THE COVES
DOME !	OF THESE	PEOPL	ETHAN	ETHEY	OWN THE COVE
Mean 6	WITHTHE	EDOAT !	DOCK.		
					ING THE BOAT
the state of the s					EMUY HELF
A .					TO LOW TO LET
1 BOAT	DOWN, H	BOAT	DOCK TI	HENE WO	ULD EVEN BE
Additional con	mments on the	Master Plan I	Revision or ab	out issues th	at should be studied:
Comments	may be submitted	via mail email f	ax or the project	website with at	tention to: Dana Coburn, Chief,
	l Branch, Planning	and Environmen		Rock District, P.	O. Box 867, Little Rock, AR 72203.
		Website	: http://go.usa.g	gov/5hGF	
Written c	comments must be	postmarked, e-n	nailed, faxed, or	otherwise subm	itted by September 30, 2014.
Age	18 – 29	30 – 40	41 – 50	51 – 64	65 and older
(optional)					
at the first and the					



Please use this form to respond to the following three questions that will be asked in this workshop. You may also use this form to provide additional comments about how you would like to see the Bull Shoals Lake Master Plan revised or on the issues that should be studied before a decision is made on Master Plan revisions.

Feel free to take an extra form and send it back by September 30, 2014, to USACE at the addresses below.

Privacy Act of 1974 51

was restrict	d you like to see B 20 Years aga ed access especially e liam and Mar	and remains to	day, Not over	ommercialized av	nd somewhat	
Most	ut Bull Shoals Lake Important is the Important to no	history	y of how access	restrictions.		
No chi	nges, if any, would	you like to see a	t the lake?	Plan in the	New Muster	Plan
No 9	I comments on the	20ne changes by	etupen Markers Lupph Markers H	# 33 to Mark 33+35 gs well o	ev #39 and ab	1035

Comments may be submitted via mail, email, fax or the project website with attention to: Dana Coburn, Chief, Environmental Branch, Planning and Environmental, USACE, Little Rock District, P.O. Box 867, Little Rock, AR 72203.

Fax: (501) 324-5605, Email: CESWL-BSMasterPlan@usace.army.mil

Website: http://go.usa.gov/5hGF

Written comments must be postmarked, e-mailed, faxed, or otherwise submitted by September 30, 2014.

Age	18 - 29	30 - 40	41-50	51 - 64	65 and older
(optional)					
Toptionary		$\bigcirc$			

private docks, & public marings.



Please use this form to respond to the following three questions that will be asked in this workshop. You may also use this form to provide additional comments about how you would like to see the Bull Shoals Lake Master Plan revised or on the issues that should be studied before a decision is made on Master Plan revisions.

Feel free to take an extra form and send it back by September 30, 2014, to USACE at the addresses below.

### Privacy Act of 1974, 5 U.S.C. § 552a(b)

J					
How would yo	ou like to see B	ull Shoals Lak	ce in 20 years	I. WOU	I like to see Bull Shock
Lelu remain	tor coletively	undeveloped	Except fo	r some mo	re docks and some more
houses the	Take hox no	7 7	hot much s	inco I mus	akid. I think that
it books in	unt a highly &	renelober or		sele Luke is	south next door . Keeping
Bull Shods	Leke under	reloped pro	ridge a uni	the bocroct	model experience that is
What about B	ull Shoals Lake	is most impo	ortant to you?	What is the	least important to you?
I have been	coming to Bull	Thous Lale	e sibus In	as a childs	I now bing my formily to
the later an	I I am proper	tyon theld	- 17		is unique and monderful
is that it h	es a " wilder		the state of the s		zing record and experience
to vizitors.	This is what		west to was		represent would be touther
gerelsomest	4			( 1	which are in decline - There
CLEAS SUDJA	pe yesterney +	o their protect	Top instead	of melang o	not land open to development
	s, if any, would	The second secon			co to see a decrease in land
					wironmentally souritive on low
	stion Speci	-	1	1	CREEK PARK-FUTURE change
to an environing	atelly sonsitive &	rea. This or	100 12 1800 A	nd difficult	to got to by land, and I know
Additional cor	mments on the	Master Plan I	Revision or ab	out issues th	at should be studied:
Comments	may be submitted	via mail amail f	fair an all a munitime	and the second of the second	the Colonia Colonia
					tention to: Dana Coburn, Chief, .O. Box 867, Little Rock, AR 72203.
			ail: CESWL-BSMa		
			e: http://go.usa.g		
Written c	omments must be	postmarked, e-r	mailed, faxed, or	otherwise subm	itted by September 30, 2014.
Age	18 – 29	30 – 40	41 – 50	51 - 64	65 and older
(optional)					



Please use this form to respond to the following three questions that will be asked in this workshop. You may also use this form to provide additional comments about how you would like to see the Bull Shoals Lake Master Plan revised or on the issues that should be studied before a decision is made on Master Plan revisions.

Feel free to take an extra form and send it back by September 30, 2014, to USACE at the addresses below.

### Privacy Act of 1974, 5 U.S.C. § 552a(b)

	0		
	like to see Bull Shoals Lake in		o and appealing
ospect i	F Bull Should is	na trulia	restful relaxing
atrhospho	re. Building more V	rigon-density	gre areas vould
soverely	and near tielly imp	as the cho	evacter of Gull
Shool	ate.		
	Il Shoals Lake is most importar		
most imp	portant-maintaiwu	etre quiet	es restrul natural
	character	SA SULT SLA	Rib late.
Teast in	portant-building re	sent lineva	asiw lake traffic
Tag IIV	por lari saining ve	murha	rokal havec aveas
	PS MAIN	Transfer of the state of the st	331171333
What changes	if any, would you like to see a	t the lake? Too	below
what changes,	ii any, would you like to see a	t the lake:	oene)
			2
Additional com	ments on the Master Plan Rey	ision or about issue	es that should be studied:
	ice the number of		
"him	-density especially		Λ
diffile	It by land.	0	
	fically-Change"M		
	romed low-density		
			with attention to: Bana Coburn, Chief,
Environmental	Fax: (501) 324-5605, Email: (		rict, P.O. Box 867, Little Rock, AR 72203.
		tp://go.usa.gov/5hGF	V
Muittan			submitted by September 30, 2014. There are
written co	nments must be postmarked, e-mane	ed, laxed, or otherwise	, owens near
Age	18-29 30-40	41-50 51-6	this (by water
(optional)	16 23		4 65 and older that are mus
		$\circ$	better suited for
			nightensity and realer
			Cooper 199 Ich C VII



Please use this form to respond to the following three questions that will be asked in this workshop. You may also use this form to provide additional comments about how you would like to see the Bull Shoals Lake Master Plan revised or on the issues that should be studied before a decision is made on Master Plan revisions.

Feel free to take an extra form and send it back by September 30, 2014, to USACE at the addresses below.

A E	cy Act	OI IJ	T, 0	0.0.0	. 3 002a(D)	
How would you Lots of I Lots of I The Local	0	at the Boot	end of	month &	Bend Rd. Cedarere at under protes. Would like to S Please"	ch.
What about Br	ull Shoals Lake	is most impo	rtant to you?	What is the le	east important to you?	2
Loss of	if any, would you have been so the last well and	At Ran	of Tony	Ramp, 1	yel to Say Abox lead a gartesy ats.	at
	Branch, Planning a	nd Environmen	tal, USACE, Little		ention to: Dana Coburn, Chief, O. Box 867, Little Rock, AR 7220 army.mil	3.
		Website	: http://go.usa.g	gov/5hGF		
Written co	omments must be p	oostmarked, e-r	mailed, faxed, or	otherwise submi	tted by September 30, 2014.	
Age (optional)	18 – 29	30 – 40	41 – 50	51-64	65 and older	



Please use this form to respond to the following three questions that will be asked in this workshop. You may also use this form to provide additional comments about how you would like to see the Bull Shoals Lake Master Plan revised or on the issues that should be studied before a decision is made on Master Plan revisions.

Feel free to take an extra form and send it back by September 30, 2014, to USACE at the addresses below.

Privacy	Act of	1974.	5 U.S.	C. §	552a(	b)
		_				

How would vo	ou like to see Bu	ull Shoals Lak	e in 20 vears	?	
Improver	11	e Wooden			of Moore Bend Rd
God acci		IS AREA IS			
holiday -		cess is Not		7	othe area mound 4
Dirked up	We would in	*		n and a	ander dock.
posto op,	THE POSTER OF	n care or p		Pyrone	7 2100
What about B	ull Shoals Lake	is most impo	rtant to you?	What is the I	east important to you?
fishinga	nd Reckent	unake V	ery impor	tant, as	13 Water quality
and Correct	vatios.		1		
What change	if any would	you like to se	o at the lake	PHU. to	an what is mentioned
or land of the	e lake lovel	A Wast 1+	loff	cire in	an will is remined
Gerra, Th	e and woo	or neps me	400.		
		A 100 Gallery	-		
Additional cor	mments on the	Master Plan F	Revision or at	out issues th	at should be studied:
Comments	may be submitted	via mail, email, f	ax or the project	website with at	tention to: Dana Coburn, Chief,
Environmenta					O. Box 867, Little Rock, AR 72203.
	Fax: (50:	1) 324-5605, Em	ail: CESWL-BSMa	sterPlan@usace	e.army.mil
		Website	: http://go.usa.g	gov/5hGF	
Written c	omments must be	postmarked, e-r	nailed, faxed, or	otherwise subm	itted by September 30, 2014.
Age	18 - 29	30 - 40	41 - 50	51 - 64	65 and older
(optional)			(X)		
			45		

 From:
 Townsend, Randall SWL

 To:
 Jim Fisher; Driver, Laurie SWL

 Cc:
 CESWL-BS Master Plan

Subject: RE: [EXTERNAL] Current Master Plan -- Bull Shoals MP Revision; USACE (UNCLASSIFIED)

Date: Thursday, August 14, 2014 11:33:55 AM

Classification: UNCLASSIFIED

Caveats: NONE

Jim,

Here is a link to the 1975 Master Plan:

 $\frac{\text{http://www.swl.usace.army.mil/Portals/50/docs/planningandenvironmental/Bull\%20Shoals\%20Master\%20Plan_April\%201975\%20-\%201.pdf}{\text{http://www.swl.usace.army.mil/Portals/50/docs/planningandenvironmental/Bull\%20Shoals\%20Master\%20Plan_April\%201975\%20-\%201.pdf}{\text{http://www.swl.usace.army.mil/Portals/50/docs/planningandenvironmental/Bull%20Shoals%20Master%20Plan_April%201975\%20-\%201.pdf}{\text{http://www.swl.usace.army.mil/Portals/50/docs/planningandenvironmental/Bull%20Shoals%20Master%20Plan_April%201975\%20-\%201.pdf}{\text{http://www.swl.usace.army.mil/Portals/50/docs/planningandenvironmental/Bull%20Shoals%20Master%20Plan_April%201975\%20-\%201.pdf}{\text{http://www.swl.usace.army.mil/Portals/50/docs/planningandenvironmental/Bull%20Shoals%20Master%20Plan_April%201975\%20-\%201.pdf}{\text{http://www.swl.usace.army.mil/Portals/50/docs/planningandenvironmental/Bull%20Shoals%20Master%20Plan_April%201975\%20-\%201.pdf}{\text{http://www.swl.usace.army.mil/Portals/50/docs/planningandenvironmental/Bull%20Shoals%20Master%20Plan_April%201975\%20-\%201-pdf}{\text{http://www.swl.usace.army.mil/Portals/50/docs/planningandenvironmental/Bull%20Shoals%20Master%20PlanApril%201975\%20-pdf}{\text{http://www.swl.usace.army.mil/Portals/50/docs/planningandenvironmental/Bull%20Shoals%20Master%20PlanApril%201975\%20-pdf}{\text{http://www.swl.usace.army.mil/Portals/50/docs/planningandenvironmental/Bull%20Shoals%20Master%20PlanApril%201975\%20-pdf}{\text{http://www.swl.usace.army.mil/Portals/50/docs/planningandenvironmental/Bull%20Shoals%20Master%20PlanApril%201975\%20-pdf}{\text{http://www.swl.usace.army.mil/Portals/50/docs/planningandenvironmental/Bull%20Shoals%20Master%20PlanApril%201975\%20-pdf}{\text{http://www.swl.usace.army.mil/Portals/50/docs/planningandenvironmental/Bull%20Shoals%20Master%20PlanApril%201975\%20-pdf}{\text{http://www.swl.usace.army.mil/Portals/50/docs/planningandenvironmental/Bull%201975\%20-pdf}{\text{http://www.swl.usace.army.mil/Portals/50/docs/planningandenvironmental/Bull%201975\%20-pdf}{\text{http://www.swl.usace.army.mil/Portals/50/docs/planApril%201975\%20-pdf}{\text{http://www.$ 

Thanks

Randall "Jay" Townsend Public Affairs & Social Media Little Rock District U.S. Army Corps of Engineers randall.townsend@usace.army.mil

Office: 501-324-5551 Cell: 501-231-9103

Download our free App & connect with us on social media

http://about.me/usacelittlerock

-----Original Message-----

From: Privacy Act of 1974, 5 U.S.C. § 552a(b) Sent: Wednesday, August 13, 2014 2:07 PM To: Townsend, Randall SWL; Driver, Laurie SWL

Cc: CESWL-BS Master Plan

Subject: [EXTERNAL] Current Master Plan -- Bull Shoals MP Revision; USACE

Mr. Townsend / Ms. Driver:

I've learned of the Corp's recent effort to initiate revision of the current master plan for the Bull Shoals Project. I've reviewed the news release, revision webpage, and otherwise searched the Corp's project website but was unable to locate the current master plan for review -- could you send me a scanned copy and/or would the Corp publish a link to this document for folks to review?

Thank you,



"swl.usace.army.mil/Media/NewsReleases/tabid/7165/Article/493980/corps-to-host-workshops-for-bull-shoals-master-plan-revisions.aspx

http://www.swl.usace.army.mil/Missions/Planning/BullShoalsLakeMasterPlanRevision.aspx

Privacy Act of 1974, 5 U.S.C. § 552a(t

Privacy Act of 1974, 5 U.S.C. § 552a(b)

Confidentiality Notice: The information contained in this e-mail and any attachments may be confidential and/or privileged. If you are not an intended recipient, you are hereby notified that any dissemination, distribution or copying of this e-mail is strictly

prohibited. If you have received this e-mail in error, please notify the sender and permanently delete the e-mail and any attachments immediately. You should not retain, copy or use this e-mail or any attachment for any purpose, nor disclose all or any part of the contents to any other person. Thank You.

--



Confidentiality Notice: The information contained in this e-mail and any attachments may be confidential and/or privileged. If you are not an intended recipient, you are hereby notified that any dissemination, distribution or copying of this e-mail is strictly prohibited. If you have received this e-mail in error, please notify the sender and permanently delete the e-mail and any attachments immediately. You should not retain, copy or use this e-mail or any attachment for any purpose, nor disclose all or any part of the contents to any other person. Thank You.

Classification: UNCLASSIFIED

Caveats: NONE

From: Privacy Act of

To: Townsend, Randall SWL

Cc: <u>Driver, Laurie SWL; CESWL-BS Master Plan</u>

Subject: Re: [EXTERNAL] Current Master Plan -- Bull Shoals MP Revision; USACE (UNCLASSIFIED)

**Date:** Thursday, August 14, 2014 12:48:23 PM

#### Mr. Townsend:

Thank you for your quick action on this! This will be helpful in preparing thoughtful comments. I'm sure you had to put some effort into getting that old thing scanned.

On the aforementioned webpage, 31 supplements to 1975 plan were referenced. I assume these are indexed and that the index and specific items could also be made available on the web?

Again, thank you very much for your attention to this.

Cordially,





The information contained in this e-mail and any attachments may be confidential and/or privileged. If you are not an intended recipient, you are hereby notified that any dissemination, distribution or copying of this e-mail is strictly prohibited. If you have received this e-mail in error, please notify the sender and permanently delete the e-mail and any attachments immediately. You should not retain, copy or use this e-mail or any attachment for any purpose, nor disclose all or any part of the contents to any other person. Thank You.

On Thu, Aug 14, 2014 at 11:33 AM, Townsend, Randall SWL <Randall.Townsend@usace.army.mil> wrote:

Classification: UNCLASSIFIED

Caveats: NONE



link to the 1975 Master Plan:

http://www.swl.usace.army.mil/Portals/50/docs/planningandenvironmental/Bull%20Shoals%20Master%20Plan_April%201975%20-%201.pdf

Thanks

Randall "Jay" Townsend Public Affairs & Social Media Little Rock District U.S. Army Corps of Engineers randall.townsend@usace.army.mil

Office: 501-324-5551 Cell: 501-231-9103

Download our free App & connect with us on social media http://about.me/usacelittlerock ----Original Message-----

From: Privacy Act of 1974, 5 U.S.C. § 552a(b)
Sent: Wednesday, August 13, 2014 2:07 PM
To: Townsend, Randall SWL; Driver, Laurie SWL

Cc: CESWL-BS Master Plan

Subject: [EXTERNAL] Current Master Plan -- Bull Shoals MP Revision; USACE

Mr. Townsend / Ms. Driver:

I've learned of the Corp's recent effort to initiate revision of the current master plan for the Bull Shoals Project. I've reviewed the news release, revision webpage, and otherwise searched the Corp's project website but was unable to locate the current master plan for review -- could you send me a scanned copy and/or would the Corp publish a link to this document for folks to review?

Thank you,



www.swl.usace.army.mil/Media/NewsReleases/tabid/7165/Article/493980/corps-to-host-workshops-for-bull-shoals-master-plan-revisions.aspx

http://www.swl.usace.army.mil/Missions/Planning/BullShoalsLakeMasterPlanRevision.aspx



Confidentiality Notice: The information contained in this e-mail and any attachments may be confidential and/or privileged. If you are not an intended recipient, you are hereby notified that any dissemination, distribution or copying of this e-mail is strictly prohibited. If you have received this e-mail in error, please notify the sender and permanently delete the e-mail and any attachments immediately. You should not retain, copy or use this e-mail or any attachment for any purpose, nor disclose all or any part of the contents to any other person. Thank You.



Confidentiality Notice: The information contained in this e-mail and any attachments may be confidential and/or privileged. If you are not an intended recipient, you are hereby notified that any dissemination, distribution or copying of this e-mail is strictly prohibited. If you have received this e-mail in error, please notify the sender and permanently delete the e-mail and any attachments immediately. You should not retain, copy or use this e-mail or any attachment for any purpose, nor disclose all or any part of the contents to any other person. Thank You.

Classification: UNCLASSIFIED

Caveats: NONE

 From:
 Townsend, Randall SWL

 To:
 Jim Fisher; Driver, Laurie SWL

 Cc:
 CESWL-BS Master Plan

Subject: RE: [EXTERNAL] Current Master Plan -- Bull Shoals MP Revision; USACE (UNCLASSIFIED)

Date: Wednesday, August 13, 2014 2:56:41 PM

Classification: UNCLASSIFIED

Caveats: NONE



I will have the current Master Plan on the website shortly. Thanks for bringing this to our attention.

Randall "Jay" Townsend Public Affairs & Social Media Little Rock District U.S. Army Corps of Engineers randall.townsend@usace.army.mil

Office: 501-324-5551 Cell: 501-231-9103

Download our free App & connect with us on social media

http://about.me/usacelittlerock

-----Original Message-----

From: Privacy Act of 1974, 5 U.S.C. § 552a(b) Sent: Wednesday, August 13, 2014 2:07 PM To: Townsend, Randall SWL; Driver, Laurie SWL

Cc: CESWL-BS Master Plan

Subject: [EXTERNAL] Current Master Plan -- Bull Shoals MP Revision; USACE

Mr. Townsend / Ms. Driver:

I've learned of the Corp's recent effort to initiate revision of the current master plan for the Bull Shoals Project. I've reviewed the news release, revision webpage, and otherwise searched the Corp's project website but was unable to locate the current master plan for review -- could you send me a scanned copy and/or would the Corp publish a link to this document for folks to review?

Thank you,



http://www.swl.usace.army.mil/Media/NewsReleases/tabid/7165/Article/493980/corps-to-host-workshops-for-bull-shoals-master-plan-revisions.aspx

http://www.swl.usace.army.mil/Missions/Planning/BullShoalsLakeMasterPlanRevision.aspx

Privacy Act of 1974, 5 U.S.C. § 552a(t

# Privacy Act of 1974, 5 U.S.C. § 552a(b)

Confidentiality Notice: The information contained in this e-mail and any attachments may be confidential and/or privileged. If you are not an intended recipient, you are hereby notified that any dissemination, distribution or copying of this e-mail is strictly prohibited. If you have received this e-mail in error, please notify the sender and permanently delete the e-mail and any attachments immediately. You should not retain, copy or use this e-mail or any attachment for any purpose, nor disclose all or any part of the contents to any other person. Thank You.

--



Confidentiality Notice: The information contained in this e-mail and any attachments may be confidential and/or privileged. If you are not an intended recipient, you are hereby notified that any dissemination, distribution or copying of this e-mail is strictly prohibited. If you have received this e-mail in error, please notify the sender and permanently delete the e-mail and any attachments immediately. You should not retain, copy or use this e-mail or any attachment for any purpose, nor disclose all or any part of the contents to any other person. Thank You.

Classification: UNCLASSIFIED

Caveats: NONE

From: <u>CESWL-BS Master Plan</u>

To: CESWL-BS Master Plan

Subject: RE: [EXTERNAL] Information (UNCLASSIFIED)

Date: Thursday, August 14, 2014 10:59:32 AM

Classification: UNCLASSIFIED

Caveats: NONE

### Privacy Act of 1974, 5 U.S.C. § 552a

I would ask that you please visit our website, <a href="http://go.usa.gov/5JcC">http://go.usa.gov/5JcC</a>, for more information about the Bull Shoals Lake Master Plan revision process. You will find a fact sheet as well as the comment form for this phase of the process. The comment form has specific questions we are looking for answers to help us focus on the public's concerns.

We are accepting comments from now through September 30, 2014. We look forward to hearing from you!

Thank you,

Dana Coburn on behalf of the Bull Shoals Master Plan Revision Team

-----Original Message-----

From: Privacy Act of 1974, 5 U.S.C. § 552a(b) Sent: Thursday, August 14, 2014 12:11 AM

To: CESWL-BS Master Plan Subject: [EXTERNAL] Information

I was sent this mes from neighbor's that I have on bulk shoals lake near oakland arkansas could you send info on what changes are saught

Privacy Act of 1974, 5 U.S.C. § 552a(b)

Classification: UNCLASSIFIED

Caveats: NONE



Please use this form to respond to the following three questions that will be asked in this workshop. You may also use this form to provide additional comments about how you would like to see the Bull Shoals Lake Master Plan revised or on the issues that should be studied before a decision is made on Master Plan revisions.

Feel free to take an extra form and send it back by September 30, 2014, to USACE at the addresses below.

	y Act o				552a(k	0)
How would yo	u like to see Bu	ıll Shoals Lak	e in 20 years	? Buited	Pristing as	It is how
What about Bu	ull Shoals Lake				least important	
What changes	, if any, would	you like to se	ee at the lake	None	¥	
No ch	anges in the i		ouri arm	1 1-1	at should be st	udied:
	Branch, Planning	and Environmen 1) 324-5605, Em		Rock District, P. esterPlan@usace	tention to: Dana C O. Box 867, Little army.mil	
Written co	omments must be				itted by Septembe	er 30, 2014.
Age (optional)	18-29	30 - 40	4150	51-64	65 and older	



Please use this form to respond to the following three questions that will be asked in this revised or on the issues that should be studied before a decision is made on Master Plan revisions.

Feel free to take an extra form and send it back by September 30, 2014, to USACE at the addresses below.

Privacy	Act	of	1974,	5	U.S.C.	§ 552a	(b)
A.							

E					•0.
How would w	ou like to see Bu	II Charle I al-		- The	come slow growth
which he		in Shoals Lak	Chee have	hat was the	e Arpa Mangoer For
Caney Moun	tain Missoun	anservation	Refuge	here I gre	w up. We were when
President Tr	uman dedicate	it and spi	ent every	possible mon	and from then on with
my dad	d then my fa	mily on the	lorke. Woul	El hote to so	e it change much before I
go as well a	75 Tor my tan	illy to conti	nue to Phio	rite	
What about B	ull Shoals Lake	is most impo	tant to you?	What is the l	east important to you?
1 IME V	memories spe	nt with w	y rumily.		
-				-	
					4.
What change	s, if any, would	you like to se	e at the lake	7 PEW Y	o Nohl
	1 - 6 (801020)	7.7			
	17.			_	
11/2 2/2	11.	Master Plan F	7	bout issues th	at should be studied:
- 100 Ent	inges in the	upper /	11550011 ar	m bemeen 1	WW KEYS #33 + #37 and
english all	and I traffic	The aveds	hotheren M.	AV 12 SMI	1) #35 and #37 + #38
chough are	The count of I	111-111-11	visting of pe	partiful draw	of the loke including Day
Miney Califo	whation Areas	as vell as	the old SK	aggs Runch	and should be loft as is.
Comments	may be submitted to	ia mail, email, f	ax or the proje	ct website with a	ttention to: Dana Coburn, Chief,
	al Branch, Planning a	ind Environmen	tal, USACE, Litt	le Rock District, F	O. Boy 67, Little Rock, AR 72203.
	Fax: (501			lasterPlan@us	an ny.mil
			e: http://go.usa		1
Written	comments must be	postmarked, e-r	nailed, faxed, o	or gierwise subm	itte d by september 30, 2014.
Age	18 – 29	30-40	41-50	51 – 64	65 and older
(optional)			50	0	

## Appendix G Agency Scoping Comments

Agency Scoping Workshop Notes, Priorities Exercise Results Agency Comments

From: Coburn, Dana O SWL
To: CESWL-BS Master Plan

Subject: FW: Bull Shoals Lake Master Plan - Agency Scoping Meeting 8/21/2014 (UNCLASSIFIED)

**Date:** Thursday, August 14, 2014 12:33:35 PM

Classification: UNCLASSIFIED

Caveats: NONE

-----Original Message-----

From: Privacy Act of 1974, 5 U.S.C. § 552a(b)

Sent: Thursday, August 14, 2014 12:10 PM

To: Coburn, Dana O SWL

Cc: Privacy Act of 1974, 5 U.S.C. § 552a(b)

Subject: [EXTERNAL] Bull Shoals Lake Master Plan - Agency Scoping Meeting 8/21/2014

Dana -

### Privacy Act of 1974, 5 U.S.C. § 552a(b)


will

be attending the Bull Shoals Lake Master Plan agency scoping meeting scheduled for Thursday, August 21, 2014, in Mountain Home, Arkansas. We appreciate the invitation and being included in the Bull Shoals Lake Master Plan revision process.

Also, please update your records to include me as your Southwestern point of contact for these kinds of activities, initiatives, and correspondence in the future.

Southwestern point of contact for these kinds of activities, initiatives, and correspondence in the future.

Privacy Act of 1974, 5 U.S.C. § 552a(b)



From: <u>Coburn, Dana O SWL</u>

To: <u>CESWL-BS Master Plan</u>; <u>Singleton, Robert SWL</u>; <u>Porter, Tony SWL</u>

Subject: FW: Revision of Bull Shoals Master Plan - Scoping Meeting on Environmental Assessment (UNCLASSIFIED)

**Date:** Friday, August 15, 2014 3:22:58 PM

Classification: UNCLASSIFIED

Caveats: NONE

Please add this to the Agency Comment folder.

Thanks, Dana

-----Original Message-----

From: Privacy Act of 1974, 5 U.S.C. § 552a(b)

Sent: Friday, August 15, 2014 3:16 PM

To: Coburn, Dana O SWL

Subject: [EXTERNAL] Revision of Bull Shoals Master Plan - Scoping Meeting on Environmental

Assessment

Ms. Coburn: EPA is interested in the Corps update of the Bull Shoals Plan, however, we cannot attend the scoping meeting. We take this opportunity to ask that the Clean Water Act Section 404(b)(1) Guidelines be fully implemented in this planning. Thank you for inviting us to participate.

Classification: UNCLASSIFIED

Caveats: NONE

# Department of Finance and Administration

### OFFICE OF INTERGOVERNMENTAL SERVICES

1515 West Seventh Street, Suite 417
Post Office Box 8031
Little Rock, Arkansas 72203-8031
Phone: (501) 682-1074
Fax: (501) 682-5206
http://www.state.ar.us/dfa

September 17, 2014

Ms. Dana Coburn, Chief, Environmental Branch Planning and Environmental USACE, Little Rock District P.O. Box 867 Little Rock, Arkansas 72203

RE: For Your Information - Planning and Environmental Division Environmental Branch

Dear Ms. Coburn:

The State Clearinghouse has received the above document pursuant to the Arkansas Project Notification and Review System.

To carry out the review and comment process, this document was forwarded to members of the Arkansas Technical Review Committee. Resulting comments received from the Technical Review Committee which represents the position of the State of Arkansas are attached.

The State Clearinghouse wishes to thank you for your cooperation with the Arkansas Project Notification and Review System.

Sincerely,

Tracy L. Copeland, Manager

State Clearinghouse

TLC/cc Enclosure

CC: Randy Young, ANRC



### Arkansas Natural Resources Commission



J. Randy Young, PE Executive Director 101 East Capitol, Suite 350 Little Rock, Arkansas 72201 http://www.anrc.arkansas.gov/ Phone: (501) 682-1611 Fax: (501) 682-3991 E-mail: anrc@arkansas.gov

SEP 1 6 2014

INTERGOVERNMENTAL!

SERVICES STATE CLEARINGHOUSE

Mike Beebc Governor

### **MEMORANDUM**

TO:

Mr. Tracy Copeland, Manager

state clearinghouse

FROM:

Mr. J. Randy Young, P.E., and Chairman

Technical Review Committee

SUBJECT:

FOR YOUR INFORMATION

Planning and Environmental Division

Environmental Branch

DATE:

NO DATE

Members of the Technical Review Committee have reviewed the above referenced project; the Little Rock District Corps of Engineer is revising the Bull Shoals Lake Master Plan, which was last updated in 1975.

The Master Plan guides the management of government-owned and leased lands around the lake. Decisions about land use classifications in the Master Plan may affect future management of natural resources and recreational opportunities. Input from the agencies will help define the needed revisions to the draft plan, which is scheduled for public review in the summer of 2015.

The purpose of the update is to bring the Master Plan into compliance with current Corps policies and regulations, identify usage trends and customer needs, and balance shoreline uses with natural resource management. Updates to the plan are expected to review current management practices of the lake and to take advantage of current technologies.

The planning process will include an analysis of potential effects on the natural and social environment, including fish and wildlife, recreational opportunities, economics, land use, cultural and historic resources, aesthetics, and public health and safety.

### The Committee supports this project.

Agency comments are included for your review. The opportunity to comment is appreciated.

JRY/ddavis

### STATE OF ARKANSAS Department of Finance and Administration

5016823991

### OFFICE OF INTERGOVERNMENTAL SERVICES

1515 West Seventh Street, Suite 305 Post Office Box 8031 Little Rock, Arkansas 72203-8031 Phone: (501) 682-1074 Fax: (501) 682-5206 http://www.state.ar.us/dfa

### MEMORANDUM

TO:

All Technical Review Committee Members

FROM:

Capeland, Manager - State Clearinghouse

DATE:

August 8, 2014

SUBJECT:

For Your Information - Planning and Environmental Division Environmental Branch

Please review the above stated document under provisions of Section 404 of the Clean Water Act, Section 102(2) of the National Environmental Policy Act of 1969 and the Arkansas Project Notification and Review System.

Your comments should be returned by For Your Information to Mr. Randy Young, Chairman, Technical Review Committee, 101 E. Capitol, Suite 350, Little Rock, AR 72203.

NOTE:

It is Imperative that your response be in to the ANRC office by the date requested. Should your Agency anticipate having a response which will be delayed beyond the stated deadline for comments, please contact Ms. Debby Davis of the ANRC at (501) 682-3830 or the State Clearinghouse Office.

Do Not Support (Comments Attached) Support with Following Conditions			
Non-Degradation Certification Issues (Applies to ADEQ Only)			
of Agency ANRC Date 8-20-19			

### OFFICE OF INTERGOVERNMENTAL SERVICES

1515 West Seventh Street, Suite 305 Post Office Box 8031 Little Rock, Arkansas 72203-8031 Phone: (501) 682-1074 Fax: (501) 682-5206 http://www.state.ar.us/dfa

### MEMORANDUM

RECEIVED AHTD

TO:

All Technical Review Committee Members

AUG 1 2 2004

FROM:

Tracy L. Copeland, Manager - State Clearinghouse

ENVIRONMENTAL DIVISION

DATE:

August 8, 2014

Telephone Number 501-569-2520

SUBJECT:

For Your Information - Planning and Environmental Division Environmental Branch

Please review the above stated document under provisions of Section 404 of the Clean Water Act, Section 102(2) of the National Environmental Policy Act of 1969 and the Arkansas Project Notification and Review System.

Your comments should be returned by For Your Information to Mr. Randy Young, Chairman, Technical Review Committee, 101 E. Capitol, Suite 350, Little Rock, AR 72203.

NOTE:

It is Imperative that your response be in to the ANRC office by the date requested. Should your Agency anticipate having a response which will be delayed beyond the stated deadline for comments, please contact Ms. Debby Davis of the ANRC at (501) 682-3830 or the State Clearinghouse Office.

Support	Do Not Support (Comments A	Do Not Support (Comments Attached)				
Comments Attached	Support with Following Conditions					
No Comments	Non-Degradation Certification (Applies to ADEQ Only)	RECEIVED				
		AUG 1 9 2014				
Name(print) BILL BALL	My Agency Auth Date	STATE CLEARINGHOUSE				

Agency

AHTIS

Date



### Department of Energy

Southwestern Power Administration One West Third Street Tulsa, Oklahoma 74103-3502

SEP 1 9 2014

Ms. Dana Coburn
Chief, Environmental Branch
Planning and Environmental Division
U.S. Army Corps of Engineers, Little Rock District
P.O. Box 867
Little Rock, AR 72203

Dear Ms. Coburn,

Thank you for the opportunity to provide input on the update of the Bull Shoals Lake Master Plan (Master Plan). As the Federal agency responsible for scheduling and marketing the hydroelectric power and energy from the Bull Shoals project, Southwestern Power Administration (Southwestern) has comments regarding the update to the Master Plan.

First and foremost, any updates made to the Master Plan should not negatively impact current hydroelectric power operations at the Bull Shoals project. Hydroelectric power is one of the two original Congressionally authorized purposes of the project, and Southwestern applies a portion of the revenues collected each year to paying off the U.S. taxpayers' investment, plus interest, in the Bull Shoals project facilities, as well as a large portion of the annual operation and maintenance costs. Therefore, other project uses should not receive additional benefits to the detriment of hydroelectric power.

Additionally, as discussed in section 2-04. Project Operation (page 2-5) and as shown in Plate 1 (following page 2-5) of the current Master Plan, lake users should be made aware in the Master Plan update that lake levels will fluctuate depending on a variety of factors, including rainfall (or lack thereof), flood control operations, and power demand. Prior to the construction of additional facilities in or around Bull Shoals Lake, developers should continue to be informed of these routine and sometimes significant fluctuations, especially with the potential increase in both magnitude and duration of such fluctuations due to the implementation of minimum flows.

Southwestern also supports efforts to improve the water quality at Bull Shoals Lake. In addition to improving recreation and fish habitat, increased water quality has a positive impact on the severity of seasonal depleted dissolved oxygen (DO) conditions in the lake. Improved DO in the lake and subsequent hydropower releases downstream will allow Southwestern to maintain operational flexibility at the Bull Shoals project during the low DO season, which historically occurs during the months of July through November.

Finally, when designating lands for project operations, please keep in mind that the upcoming major rehabilitation of the Bull Shoals hydroelectric units may require an increase in the footprint of the Bull Shoals switchyard. A sufficient buffer around the current switchyard should be included as project operations land to allow for potential expansion.

Southwestern appreciates the opportunity to provide input for the Master Plan update. If you have any questions or comments, please contact Ashley Corker at (918) 595-6682 or ashley.corker@swpa.gov.

Sincerely,

Fritha Ohlson

Director

Division of Resources and Rates



Mike Knoedl Director Mike Armstrong Deputy Director

### **Arkansas Game and Fish Commission**

Ricky Chastain Deputy Director Jeff Crow Deputy Director

September 26, 2014

Dana Coburn USACE-Little Rock District Planning & Environmental Division P.O. Box 867 Little Rock, AR 72203-0867

Re: Bull Shoals Lake Master Plan

Ms. Coburn,

Biologists with the Arkansas Game & Fish Commission (AGFC) have reviewed the public notice and attended the August 21, 2014 scoping meeting for the above referenced project.

Bull Shoals Lake is a nationally known warm water fishery and travel destination for bass and walleye anglers from across the country. AGFC has concerns that restricting access to certain areas of the lake by boat type (canoe, kayak) would limit fishing opportunities for sport fish anglers.

Currently, USACE agreement with the AGFC prevents the construction of fish habitat structure (brush piles) in water less than 25' in depth. AGFC requests that zones be established in designated coves and creek arms that would allow for the placement of shallow fish habitat structure near shore. These areas could be clearly marked with signs indicating shallow water fish habitat areas.

The opportunity to comment is appreciated.

Sincerely,

Jennifer Elise Sheehan

Chief, Federal Regulatory Program

### United States Department of the Interior



### FISH AND WILDLIFE SERVICE

Missouri Ecological Services Field Office 101 Park DeVille Drive, Suite A Columbia, Missouri 65203-0057 Phone: (573) 234-2132 Fax: (573) 234-2181





Dana Coburn, Chief Environmental Branch Planning and Environmental Branch Little Rock District U.S. Army Corps of Engineers P.O. Box 867 Little Rock, Arkansas 72203-0867

Re: Bull Shoals Lake Master Plan Revision

Dear Mr. Coburn

This letter is in regards to your notice dated August 6, 2014, of your agency's plans to revise the Bull Shoals Lake Master Plan. These comments are provided under the authority of the Fish and Wildlife Coordination Act (16 U.S.C. 661 et seq.), National Environmental Policy Act of 1969 (42 U.S.C. 4321-4347), and Endangered Species Act, as amended (16 U.S.C. 1531-1544).

The Tumbling Creek cavesnail (*Antrobia* culveri) was emergency listed December 27, 2001(U.S. Fish and Wildlife Service 2001) and subsequently listed on August 14, 2002 (U.S. Fish and Wildlife Service 2011). An approved recovery plan was completed for this species on September 15, 2003 and a 5-year review was completed on March 21, 2014 (U.S. Fish and Wildlife Service 2014). The listing and designation of critical habitat for the Tumbling Creek cavesnail have occurred since the last revision of the Bull Shoals Lake Master Plan in 1975. One reason identified for the decline of Tumbling Creek cavesnail was sedimentation (U.S. Fish and Wildlife Service 2001; 2002; 2003, pp. 14-17). While a number of factors have been postulated to assess the origin of sedimentation, one item identified is backwater flooding upstream from Bull Shoals Reservoir into Big Creek and then Tumbling Creek (U.S. Fish and Wildlife Service 2003, pp. 22). Backwater flooding from Bull Shoals Reservoir during high water events can slow normal stream discharges from Tumbling Creek and this is likely to cause increased silt deposition. Thus, both the species and its critical habitat can be affected.

Most recently, a new threat to the species has been identified. Ringed crayfish (*Orconectes neglectus neglectus*) is not native to Tumbling Creek or the Big Creek Basin but its numbers have increased within Tumbling Creek and it is considered by crayfish and snail experts to be a significant threat to the Tumbling Creek cavesnail as crustaceans are known predators on aquatic

snails (U.S. Fish and Wildlife Service 2014, pp. 7, 11-12). Most experts believe that this now invasive species of crayfish has migrated upstream from Bull Shoals Reservoir into Big Creek and eventually into Tumbling Creek. Due to this new threat to *Antrobia culveri*, the Ozark Underground Laboratory initiated a program to capture and remove the Ringed crayfish from Tumbling Creek. Since then, approximately 1400 crayfish have been removed (Tom Aley, Ozark Underground Laboratory, pers. comm. Sep. 2014). To date cavesnail numbers have not yet rebounded, but such a hopeful response may take an unanticipated amount of time to be realized.

Given this new information and the potential threats from Bull Shoals Reservoir, an update on the Bull Shoals Lake Master Plan and related NEPA documentation should include an assessment on the potential adverse effects to Tumbling Creek cavesnail and its designated critical habitat. Such an evaluation should be undertaken through Section 7(a)(2) consultation between the COE and our office.

If you have any questions regarding these comments, please contact me or Dr. Paul McKenzie at 573-234-2132, at extensions 166 and 107, respectively.

Sincerely,

Amy Salveter Field Supervisor

cc: USACE, Mountain Home, AR (Attn: Bruce Caldwell)
USFWS, Conway, AR (Attn: Chris Davidson)
MDC, Jefferson City, MO (Attn: Janet Sternberg)
MDC, Springfield, MO (Attn: Rhonda Rimer)
Ozark Underground Laboratory, Protem, MO (Attn: Tom Aley)
Missouri Western State University, St. Joseph, MO (Attn: David Ashley)

#### Literature Cited

- U.S. Fish and Wildlife Service. 2001. Endangered and Threatened Wildlife and Plants; Listing the Tumbling Creek Cavesnail as Endangered. Fed. Reg. 66(248): 66803-66811.
- U.S. Fish and Wildlife Service. 2002. Endangered and Threatened Wildlife and Plants; Determination of Endangered Status for the Tumbling Creek Cavesnail as Endangered. Fed. Reg. 67(157): 52879-52889.
- U.S. Fish and Wildlife Service. 2003. Tumbling Creek Cavesnail Recovery Plan. Minneapolis, MN. 93pp + appendices.
- U.S. Fish and Wildlife Service. 2011. Endangered and Threatened Wildlife and Plants; Designation of Critical Habitat for the Tumbling Creek Cavesnail as Endangered. Fed. Reg. 76(124): 37663-37677.
- U.S. Fish and Wildlife Service. 2014. Tumbling Creek Cavesnail (*Antrobia culveri*) 5-Year Review: Summary and Evaluation. Columbia, MO. 24pp.

 From:
 Coburn, Dana O SWL

 To:
 CESWL-BS Master Plan

 Cc:
 Porter, Tony SWL

Subject: FW: [EXTERNAL] Bull Shoals Master Plan Scoping Comments (UNCLASSIFIED)

**Date:** Tuesday, September 30, 2014 12:21:04 PM

Attachments: ScopingComments.pdf

Importance: High

Classification: UNCLASSIFIED

Caveats: NONE

FYI

----Original Message-----

From: Privacy Act of 1974, 5 U.S.C. § 552a(b) Sent: Tuesday, September 30, 2014 12:19 PM

To: Coburn, Dana O SWL

Cc: Amy Salveter

Subject: [EXTERNAL] Bull Shoals Master Plan Scoping Comments

#### To Recipient:

In an effort to improve conservation and efficiency, the Arkansas field office of the US Fish and Wildlife Service in Conway, Arkansas is implementing the following. The office policy for many of our comments, recommendations and courtesy copies pertaining to concurrence letters, Section 10/404s, etc. may now be transmitted by e-mail files in *.PDF format. To view the PDF format Adobe Acrobat Reader must be installed on your computer. If you do not have Adobe Acrobat Reader, you may download and install the free software on your computer by following the online instructions at the following location.

### http://www.adobe.com/products/acrobat/readermain.html

If you require a hard copy to be mailed or need further assistance, please contact Lindsey Lewis at (501) 513-4489, otherwise this will be the only copy you will receive.

Thank you,



Classification: UNCLASSIFIED

Caveats: NONE



### United States Department of the Interior

#### FISH AND WILDLIFE SERVICE

110 S. Amity Road, Suite 300 Conway, Arkansas 72032

Tel.: 501/513-4470 Fax: 501/513-4480

September 30, 2014



Dana Coburn, Chief Environmental Branch Planning and Environmental Branch Little Rock District U.S. Army Corps of Engineers P.O. Box 867 Little Rock, Arkansas 72203-0867

Dear Ms. Coburn

This letter is in regards to your notice dated August 6, 2014, of your agency's plans to revise the Bull Shoals Lake Master Plan. These comments are provided under the authority of the Fish and Wildlife Coordination Act (16 U.S.C. 661 et seq.), National Environmental Policy Act of 1969 (42 U.S.C. 4321-4347), and Endangered Species Act, as amended (16 U.S.C. 1531-1544) for the State of Arkansas. Additional comments may be provided by Service offices in other states.

The following federally listed threatened and endangered species are known to occur in this region: Gray Bat (Myotis grisescens), Indiana Bat (Myotis sodalis), Ozark Cavefish (Amblyopsis rosae), Ozark Bigeared Bat (Corynorhinus townsendii ingens), Snuffbox (Epioblasma triquetra), Rabbitsfoot (Quadrula cylindrica cylindrica) and proposed endangered Northern Long- eared Bat (Myotis septentrionalis). In addition, the federally protected Bald Eagle (Haliaeetus leucocephalus) is also known to occur in this region.

The following best management practices (BMPs) do not override other BMPs that may have been specified to use from other sources, but are in addition to those instructions.

### **Erosion and Sediment Control**

BMPs should be implemented for all construction projects within karst landscapes. BMPs should include filter fences, straw bales, interceptor dikes and swales, sediment traps, ditch checks, detention basins, mulching, seeding, and/or revegetation as appropriate. Mats or netting should be applied on steep slopes and stream banks. Erosion and sediment control measures should be sized to handle at least the 25 year flood and 24-hour storm event. Erosion and sediment control BMP's should be implemented to prevent sediment and contaminants from entering groundwater.

It is important that construction plans reduce erosion and sedimentation into streams and karst features by:

- Identifying areas with potential for erosion problems prior to construction initiation.
- Avoiding wetlands and low lying areas.
- Restoring steep embankments with seed, mulch, fertilizer, and implementing erosion control measures such as silt fences, straw bales, matting, and sediment traps. Soil stabilization

immediately after earth work is complete is critical.

- Restoring steep approaches to stream crossings by seeding, mulching, fertilizing, and
  implementing erosion control measures such as silt filter fences, ditch checks, straw bales,
  matting, and sediment traps. It is critical that restoration be implemented immediately after
  construction.
- On approaches to stream crossings, drainage control structures should be located at the top
  and base of the slope/bank. Runoff should be routed to stable slopes on either side of the
  right of way, or routed via temporary conveyance structures to the base of the approach
  slope where it can infiltrate into the stream bank and eventually seep back to the channel.

### **Construction in Sensitive Areas**

As the true extent of the underground environment is difficult to clearly delineate, undiscovered karst features; such as cave openings, sinkholes, and underground passages may occur on or near a project site, even in previously developed areas. Therefore, the Service recommends the following precautionary measures be taken to avoid impacts to groundwater and sensitive or endangered species which may inhabit karst features not previously surveyed.

- 1. Survey existing and any new right of ways for karst features such as caves, sinkholes, losing streams, and springs.
- 2. Establish a natural area of 300 feet or greater around any cave, sinkhole, losing stream, or spring found during the survey (or during any aspect of project implementation). The Service should be contacted for further evaluation to determine if caves are used by sensitive or federally listed species.
- 3. If a cave is used by sensitive or federally listed species, the Service may request that the cave be mapped to determine if additional openings or passages may be affected by the project. The Service may recommend modifications of the proposed project to allow natural areas to be established. Incorporation of natural areas may be necessary to avoid impacts.
- 4. If caves or other openings are encountered during construction, the Service requests that work efforts cease within 300 feet of the opening. The opening should be adequately marked and protected from work activities, and the Service should be contacted immediately. No fill materials should be placed into the opening until Service or Service approved personnel have the opportunity to inventory the site.
- 5. The Service should assess caves located prior to or during construction for sensitive/endangered species and provide recommendations before activities proceed.
- 6. No blasting should be permitted in the vicinity of any known karst feature without previous consultation.

Additional measures may be required for construction near sensitive areas including stream channels and karst features. Care should be taken when working around streams and karst features to prevent unnecessary damage to or removal of vegetation. If a cave or fracture is breeched or surface water is rerouted into a karst feature, all activities should cease and the Service should be contacted to assess the situation and provide further consultation before proceeding.

Staging areas should be at least 300 feet away from streams, wetlands, and karst features. All streams, wetlands, and karst features adjacent to disturbed areas should be protected by the use of silt fence, straw bales, and other BMPs necessary to prevent sediment from entering water bodies. A combination of several measures may be necessary to decrease damage at stream crossings. In streams with enough flow, temporary in-stream settling ponds should be used to catch sediment generated by construction. Sediment should be removed as soon as construction is completed. For smaller streams or where appropriate, water could be bypassed through construction areas by the use of flume pipes, pumps, or coffer dams. Stream can be bypassed using directional drilling techniques, as discussed later.

Streams and karst areas should be restored and stabilized immediately following construction activities. Native plants, mats, netting, and other BMPs should be used to stabilize banks. Instream deflectors and anchored logs should be used in high velocity streams to protect vulnerable banks and allow for reestablishment of vegetation. Riprap revetment should also be used, if necessary, to help stabilize slopes in areas of high velocity stream flows. The use of riprap should, however, be minimized. Rock typical of the local geology should be used if available. Monitoring of BMP performance in critical areas, particularly at sensitive stream crossings and stream approach slopes should be conducted and documented on a routine basis prior to and after storms during construction and operation. Based on monitoring, additional BMPs or other improvements may be necessary to insure minimization of impact.

All efforts should be made to minimize stream alterations which could impact water quality and fish and wildlife resources. Construction along streams should not take place during fish spawning seasons if possible.

#### **Stormwater**

Stormwater concerns occur during construction and after the site is developed and stabilized. Threats to groundwater shift from sediment and fuel/oil/grease, to lawn chemicals, oil and grease from personal vehicles, brake dust, chip seals, roof tar, and other household contaminants. Plans should be made to address post construction stormwater contaminants.

The Arkansas Department of Environmental Quality and the Environmental Protection Agency oversee and permit stormwater runoff. In 2003, the Northwest Arkansas Regional Planning Commission developed the Northwest Arkansas Stormwater Quality Best Management Practices Preliminary Guide Manual for community use. The manual was developed with six control measures including public education and outreach, public participation and involvement, illicit discharge, detection and elimination, construction site runoff control, post-construction runoff control, pollution prevention, and good housekeeping. When open land is developed the hydrology of the site completely changes. Possible contaminants associated with development include sediment, nutrients, microbes, organic matter, toxic contaminants, trash, and debris. Each of these together or separately can pollute groundwater. Once contaminants leave the site and enter drainage within a groundwater recharge zone, whatever the water was carrying is now contributing to groundwater contamination and threatens rare and endangered karst animals.

During the summer, NLEBs typically roost singly or in colonies in cavities, underneath bark, crevices, or hollows of both live and dead trees and/or snags (typically  $\geq 3$  inches dbh). Males and non-reproductive females may also roost in cooler places, like caves and mines. This bat seems opportunistic in selecting roosts, using tree species based on presence of cavities or crevices or presence of peeling bark. It has also been occasionally found roosting in structures like barns and sheds (particularly when suitable tree roosts are unavailable). They forage for insects in upland and lowland

woodlots and tree lined corridors. During the winter, NLEBs predominately hibernate in caves and abandoned mine portals.

Although species proposed for listing are not afforded protection under the ESA, when a species is listed, the prohibitions against jeopardizing its continued existence and unauthorized "take" are effective 30 days after publication of the final listing rule. Therefore, if suitable NLEB habitat is present within the proposed project area, we recommend further coordination with our office to avoid potential project delays should the species be listed. Additional information regarding NLEB and conference procedures can be found at: <a href="http://www.fws.gov/midwest/endangered/mmnmals/nlba/index.html">http://www.fws.gov/midwest/endangered/mmnmals/nlba/index.html</a>.

The Service recommends that potential roost trees not be removed between April 1 and October 15 because Indiana bats roost in trees throughout the Karst region and northeast Arkansas during these dates. See the website (<a href="www.fws.gov/arkansas-es">www.fws.gov/arkansas-es</a>) for the Indiana bat summer survey guidelines. Potential roost trees include live trees and snags  $\geq$  5"DBH (diameter at breast height) that have exfoliating bark, cracks, crevices and/or hollows.

The comments herein are for the sole purpose of providing technical assistance to the action agency or for individual pre-project planning assistance. These comments and opinions should not be misconstrued as an "effect determination" or considered as concurrence with any proceeding determination(s) by the action agency in accordance with Section 7 of the ESA. These comments do not authorize the "take" of a threatened or endangered species as defined under the ESA. In the absence of authorization (e.g., an ESA Section 10 Permit, a Biological Opinion with "incidental take" provisions, a finding concurrence letter, etc.) from the Service, both lethal and nonlethal "take" of protected species are in violation of the ESA.

In addition to the ESA information provided herein, the Service recommends consideration and incorporation of management plans and contingencies for addressing the following potential issues and developments that may arise in the future:

- Wind Energy Turbine Projects
- Casinos and other large commercial shoreline developments
- Alternative Water Use Allocations (i.e., natural gas fracking, pump storage hydro-electric, etc.)
- Interstate and local pipeline and aerial transmission lines
- Irrigation/downstream water demand/allocation (Delta agriculture, ESA Species, etc.)
- Deadhead Logging and other commercial mining/resource/habitat alteration and removal
- Non-point source wastewater and nutrients
- Point source discharges
- Interstate and inter-basin water allocation and transfers

We appreciate your interest in the conservation of our natural resources and the protection and recovery of endangered species. If you have any questions, please contact the Arkansas Ecological Services Staff at (501) 513-4470.

Sincerely,

Lindsey Lewis

Federal Projects Coordinator

From: Privacy Act of 1974, 5

To: CESWL-BS Master Plan
Cc: Privacy Act of 1974, 5 U.S.C. \$1

Subject: [EXTERNAL] Bull Shoals Master Plan Revision-comments

Date:Tuesday, September 30, 2014 5:33:28 PMAttachments:14-Sep-30 Bull Shoals Master Plan comments.pdf

Please find attached comments for the Bull Shoals Master Plan Revision.

Privacy Act of 1974, 5 U.S.C. § 552a(b

Privacy Act of 1974, 5 U.S.C. § 552a(b)



### DEPARTMENT OF PARKS & TOURISM

1 Capitol Mall Little Rock, AR 72201 501-682-7777

Great River Road Division 501-682-1120 Arkansas.com

History Commission 501-682-6900 (TDD) Ark-ives.com

Human Resources Section 501-682-7742 (TDD)

Keep Arkansas Beautiful Division 501-682-3507 (TDD) KeepArkansasBeautiful.com

State Parks Division 501-682-1191 (TDD) ArkansasStateParks.com

Tourism Division 501-682-7777 (TDD) Arkansas.com

> Mike Beebe GOVERNOR

Richard W. Davies EXECUTIVE DIRECTOR

**DIVISION DIRECTORS** 

Cynthia Dunlap ADMINISTRATION

> Greg Butts STATE PARKS

Joe David Rice TOURISM

Marla Crider GREAT RIVER ROAD

Dr. Lisa Speer History Commission

> Robert Phelps KEEP ARKANSAS BEAUTIFUL



September 30, 2014

Dana Coburn, Chief Environmental Branch, Planning and Environmental U.S. Army Corps of Engineers, Little Rock District P.O. Box 869 Little Rock, AR 72203

RE: Bull Shoals Lake Master Plan

Dear Ms. Coburn:

The Arkansas Department of Parks and Tourism appreciates the opportunity to comment on the revision to the Bull Shoals Lake Master Plan.

Outdoor recreation and tourism are our agency's priorities for the State of Arkansas. Bull Shoals Lake and Bull Shoals-White River State Park provide excellent outdoor recreation resources for the citizens and visitors to our state. Please consider these priorities with regard to any proposed changes to the future management of these resources. Specifically, we urge the U.S. Army Corps of Engineers to update and improve their outdoor recreation facilities as funding and management resources allow.

Please contact me at (501) 682-1301 if any additional information is needed.

Sincerely,

John Beneke, Director

Outdoor Recreation Grants Program Arkansas Department of Parks and

Tourism

AN EQUAL OPPORTUNITY/ AFFIRMATIVE ACTION/ AMERICANS WITH DISABILITIES ACT From: Cindy Osborne

To: <u>CESWL-BS Master Plan</u>

Subject: [EXTERNAL] ANHC Comments, Bull Shoals Lake Master Plan (ANHC No.: F-COEL-14-028)

**Date:** Thursday, October 02, 2014 8:53:26 AM

Attachments: <u>ANHCLetter BullShoals.pdf</u>

Elements BullShoals.pdf

LEGEND.pdf

Dear Ms. Coburn:

In response to your letter soliciting comments on the Bull Shoals Lake Master Plan, please find the following files attached:

ANHCLetter_BullShoals.pdf - ANHC's response Letter

Elements_BullShoals.pdf – A list of elements of conservation concern recorded from COE land around Bull Shoals Lake

Legend.pdf – A legend to help you interpret the codes used on the Element List.

Please feel free to contact me if you have questions, need additional information, or have trouble with the files.

Sincerely,

Cindy Osborne

Data Manager/Environmental Review Coordinator

Arkansas Natural Heritage Commission

323 Center Street, Suite 1500

Little Rock, AR 72201

Phone: 501-324-9762

Fax: 501-324-9618

e-mail: cindy@arkansasheritage.org

# **DISCLAIMER:**

Emails sent to or received from this agency are subject to the Freedom of Information Act, Ark. Code Ann. Sec. 25-15-201 et. seq.



Mike Beebe *Governor* 

Martha Miller

Arkansas Arts Council

*

Arkansas Historic Preservation Program

4

Delta Cultural Center

*

Mosaic Templars Cultural Center

Old State House Museum

*

Historic Arkansas Museum



# Arkansas Natural Heritage Commission

323 Center Street, Suite 1500 Little Rock, AR 72201 (501) 324-9619 fax: (501) 324-9618 tdd: (501) 324-9811

e-mail:

<u>arkansas@naturalheritage..com</u> website:

www.naturalheritage.com

An Equal Opportunity Employer



Date: October 2, 2014

Subject: Bull Shoals Lake Master Plan

ANHC No.: F-COEL-14-028

Ms. Dana Coburn
Planning and Environmental
Little Rock District Corps of Engineers
P.O. Box 867
Little Rock, AR 72203

Dear Ms. Coburn:

This responds to your letter of August 6, 2014 regarding the revision of the Bull Shoals Lake Master Plan. The plan was last updated in 1975 and the Corps is seeking to bring the plan into compliance with current policies and regulations, and to update management to meet current needs. We regret we were unable to attend the agency scoping meeting held in August. However, we are aware of unique and sensitive resources on government-owned and leased lands around the lake and would like to offer our input and assistance in the development of the master plan.

Our records indicate the occurrence of 20 species of state conservation concern on Corps managed land around Bull Shoals Lake (please refer to attached list). These species occupy a variety of habitats, many of which are unique to this part of Arkansas:

# • White River Bluffs

Prior to lake construction, bluffs along the White River and its major tributaries harbored many unusual plant species, a number of which are typically found much further to the west. Most of these areas were at least partially inundated by the lakes along the White River, including Bull Shoals, but a few remnants persist along the shoreline. It would be valuable to identify those areas that still retain a component of this unusual vegetation and to work to protect and restore them. We could assist in inventory of these sites.

# Glades

This part of the state supports the highest concentration of dolomite glade habitat. Glades occur where the bedrock is at or near the surface and are characterized by areas of bare rock, expanses with grasses and forbs, and, where the soil is deeper, cedar trees. These areas frequently grade into prairies and woodlands. Glades often support a suite of rare species. Many of these areas have been severely degraded by encroachment of woody vegetation (principally cedar) following widespread fire suppression. Restoration is desirable, but efforts should concentrate on the highest quality sites. We would be happy to work with the Corps to identify which glades offered the best opportunity for restoration.

# • Fens

We are aware of one fen, or calcareous seepage wetland, on Corps Land at Bull Shoals Lake, Moccasin Creek Fen. It is possible others could be present. In the past, the Arkansas Natural Heritage Commission and the Corps had a management agreement to protect and preserve Moccasin Creek Fen. The area is very unusual. It is characterized by organic peat, permanently saturated soil, and constantly flowing water. In some places the peat is as deep as five feet. Six rare plants have been recorded from the site. Erosion and hydrological changes have been issues in the past. The area has not been assessed in recent years and a site visit is warranted to determine its current condition and management needs.

The ANHC is also an adjoining landowner. Slippery Hollow Natural Area lies to the south of Bull Shoals Lake in Marion County. There may be partnership opportunities in this area. We would be happy to work with the corps to identify ecologically significant areas around Bull Shoals Lake and help determine appropriate management strategies for these areas. A meeting and field trip between our agencies would be useful. Please feel free to contact me if you are interested in further coordination.

The opportunity to comment is appreciated.

Sincerely,

Cindy Osborne

Data Manager/Environmental Review Coordinator

Enclosures: Legend

Cindy Osborne

**Bull Shoals Element List** 

# Arkansas Natural Heritage Commission Department of Arkansas Heritage Elements of Conservation Concern Bull Shoals Lake

Scientific Name	Common Name	Federal Status	State Status	Global Rank	State Rank
Plants-Vascular					
Asclepias incarnata ssp. incarnata	swamp milkweed	-	INV	G5T5	S2
Brickellia grandiflora	tassel-flower	-	INV	G5	S2
Carex pellita	woolly sedge	-	INV	G5	S1S2
Carex stricta	tussock sedge	-	INV	G5	S3
Carex suberecta	prairie straw sedge	-	INV	G4	S2
Carex timida	timid sedge	-	INV	G2G4	S2S3
Delphinium treleasei	Trelease's larkspur	-	INV	G3	S3
Echinacea paradoxa var. paradoxa	yellow coneflower	-	ST	G2T2	S2
Elymus churchii	Church's wild rye	-	INV	G2G3	S2?
Elymus glaucus ssp. mackenzii	Mackenzie's blue wild rye	-	INV	G5TNR	S1
Juglans cinerea	butternut	-	INV	G4	S3
Mentha arvensis	wild mint	-	INV	G5	S1
Pediomelum esculentum	large Indian-breadroot	-	INV	G5	S2
Penstemon cobaea	showy beardtongue	-	INV	G4	S3
Perideridia americana	American squaw-root	-	INV	G4	S2
Rhynchospora capillacea	capillary beaksedge	-	INV	G4	S2
Salix eriocephala	Missouri willow	-	INV	G5	S1
Stylophorum diphyllum	celandine-poppy	-	INV	G5	S3
Thalictrum dioicum	early meadow-rue	-	INV	G5	S1
Tradescantia ozarkana	Ozark spiderwort	-	INV	G3	S3
Special Elements-Natural Co	mmunities				
Ozark-Ouachita Fen		-	INV	GNR	SNR

## **LEGEND**

## **STATUS CODES**

## **FEDERAL STATUS CODES**

- C = Candidate species. The U.S. Fish and Wildlife Service has enough scientific information to warrant proposing this species for listing as endangered or threatened under the Endangered Species Act.
- LE = Listed Endangered; the U.S. Fish and Wildlife Service has listed this species as endangered under the Endangered Species Act.
- LT = Listed Threatened; the U.S. Fish and Wildlife Service has listed this species as threatened under the Endangered Species Act.
- -PD = Proposed for Delisting; the U.S. Fish and Wildlife Service has proposed that this species be removed from the list of Endangered or Threatened Species.
- PE = Proposed Endangered; the U.S. Fish and Wildlife Service has proposed this species for listing as endangered.
- PT = Proposed Threatened; the U.S. Fish and Wildlife Service has proposed this species for listing as threatened.
- T/SA = Threatened (or Endangered) because of similarity of appearance. E/SA

# **STATE STATUS CODES**

- INV = Inventory Element; The Arkansas Natural Heritage Commission is currently conducting active inventory work on these elements. Available data suggests these elements are of conservation concern. These elements may include outstanding examples of Natural Communities, colonial bird nesting sites, outstanding scenic and geologic features as well as plants and animals, which, according to current information, may be rare, peripheral, or of an undetermined status in the state. The ANHC is gathering detailed location information on these elements.
- WAT = Watch List Species; The Arkansas Natural Heritage Commission is not conducting active inventory work on these species, however, available information suggests they may be of conservation concern. The ANHC is gathering general information on status and trends of these elements. An "*" indicates the status of the species will be changed to "INV" if the species is verified as occurring in the state (this typically means the agency has received a verified breeding record for the species).
- MON = Monitored Species; The Arkansas Natural Heritage Commission is currently monitoring information on these species. These species do not have conservation concerns at present. They may be new species to the state, or species on which additional information is needed. The ANHC is gathering detailed location information on these elements
- SE = State Endangered; this term is applied differently for plants and animals.

Animals – These species are afforded protection under Arkansas Game and Fish Commission (AGFC) Regulation. The AGFC states that it is unlawful to import, transport, sell, purchase, hunt, harass or possess any threatened or endangered species of wildlife or parts. The AGFC lists as endangered any wildlife species or subspecies endangered or threatened with extinction, listed or proposed as a candidate for listing by the U.S. Fish and Wildlife Service or any native species or subspecies listed as endangered by the Commission.

Plants – These species have been recognized by the Arkansas Natural Heritage Commission as being in danger of being extirpated from the state. This is an administrative designation with no regulatory authority.

ST = State Threatened; These species have been recognized by the Arkansas Natural Heritage Commission as being likely to become endangered in Arkansas in the foreseeable future, based on current inventory information. This is an administrative designation with no regulatory authority.

# **DEFINITION OF RANKS**

Global Ranks

G1 = Critically imperiled globally. At a very high risk of extinction due to extreme rarity (often 5 or fewer populations), very steep declines, or other factors.

G2	=	Imperiled globally. At high risk of extinction due to very restricted range, very few populations (often 20 or fewer), steep declines, or other factors.
G3	=	Vulnerable globally. At moderate risk of extinction due to a restricted range, relatively few populations (often 80 or fewer), recent and widespread declines, or other factors.
G4	=	Apparently secure globally. Uncommon but not rare; some cause for long-term concern due to declines or other factors.
G5	=	Secure globally. Common, widespread and abundant.
GH	=	Of historical occurrence, possibly extinct globally. Missing; known from only historical occurrences, but still some hope of rediscovery.
GU	=	Unrankable. Currently unrankable due to lack of information or due to substantially conflicting information about status or trends.
GX	=	Presumed extinct globally. Not located despite intensive searches and virtually no likelihood of rediscovery.
GNR	=	Unranked. The global rank not yet assessed.
GNA	=	Not Applicable. A conservation status rank is not applicable.
T-RANK	(S=	T subranks are given to global ranks when a subspecies, variety, or race is considered at the state level. The subrank is made up of a "T" plus a number or letter (1, 2, 3, 4, 5, H, U, X) with the same ranking rules as a full species.
State	Ranks	
S1	=	Critically imperiled in the state due to extreme rarity (often 5 or fewer populations), very steep declines, or other factors making it vulnerable to extirpation.
S2	=	Imperiled in the state due to very restricted range, very few populations (often 20 or fewer), steep declines, or other factors making it vulnerable to extirpation.
<b>S</b> 3	=	Vulnerable in the state due to a restricted range, relatively few populations (often 80 or fewer), recent and widespread declines, or other factors making it vulnerable to extirpation.
S4	=	Apparently secure in the state. Uncommon but not rare; some cause for long-term concern due to declines or other factors.
<b>S</b> 5	=	Secure in the state. Common, widespread and abundant.
SH	=	Of historical occurrence, with some possibility of rediscovery. Its presence may not have been verified in the past 20-40 years. A species may be assigned this rank without the 20-40 year delay if the only known occurrences were destroyed or if it had been extensively and unsuccessfully sought.
SU	=	Unrankable. Currently unrankable due to lack of information or due to substantially conflicting information about status or trends.
SX	=	Presumed extirpated from the state. Not located despite intensive searches and virtually no likelihood of rediscovery.
SNR	=	Unranked. The state rank not yet assessed.
SNA	=	Not Applicable. A conservation status rank is not applicable.
General Ranking Notes		
Q	=	A "Q" in the global rank indicates the element's taxonomic classification as a species is a matter of conjecture among scientists.
RANGES= Ran		Ranges are used to indicate a range of uncertainty about the status of the element.
?	=	A question mark is used to denote an inexact numeric rank.
В	=	Refers to the breeding population of a species in the state.

Refers to the non-breeding population of a species in the state.

Ν

=

# Appendix H Media Coverage

# Aug. 7 - Corps to Host Workshops for Bull Shoals Master Plan Revisions, The Fishing Wire.com Corps to Host Workshops for Bull Shoals Master Plan Revisions

LINK: http://www.thefishingwire.com/story/325467

| August 7, 2014

MOUNTAIN HOME, Ark. -- The Army Corps of Engineers is hosting Bull Shoals Lake Master Plan scoping workshops Aug. 22-27 to share information about the revision process and to collect public comments concerning potential development and land use management around the lake. Anyone interested in the future development of Bull Shoals Lake is invited to drop in anytime during the workshops.

The master plan guides all use and development of the lake's public lands and waters for environmental and recreation related purposes.

# Scoping Workshop Schedule:

- * Aug. 22 Mountain Home, Ark., from 5 p.m. to 8 p.m. at the Arkansas State Sheid Center, 1600 S. College Street
- * Aug. 23 Harrison, Ark., from 10 a.m. to 2 p.m. at North Arkansas Community College, Center Campus, 303 North Main
- * Aug. 25 Theodosia, Mo., from 5 p.m. to 8 p.m. at Lutie School, 5802 U.S. Highway 160
- * Aug. 26 Forsyth, Mo., From 5 p.m. to 8 p.m. at Forsyth Public School Cafeteria, 178 Panther Road
- * Aug. 27 Flippin, Ark., from 5 p.m. to 8 p.m. at Flippin Middle School Cafeteria, 308 North First Street

Workshop attendees can view a short video on the master plan revision process that explains the multiple land classifications around the lake and the difference between a master plan and a shoreline management plan. The video will be playing continuously throughout each workshop. Afterwards, participants can interact with Corps representatives and provide input concerning the master plan revision.

The Corps encourages public input at the workshops or written comments during the public comment period. The comment period is Aug. 11 through Sept. 30. Comments can be mailed to: Army Corps of Engineers, Little Rock District, ATTN: Dana Coburn, P.O. Box 867, Little Rock, Ark., 72203. Or email your comments to <a href="mailto:CESWL-BSMasterPlan@usace.army.mil">CESWL-BSMasterPlan@usace.army.mil</a>.

More information is available on the Internet at <a href="http://go.usa.gov/5Jgx">http://go.usa.gov/5Jgx</a>.

Contact: Jay Townsend, 501-324-5551 Randall.townsend@usace.army.mil Aug 15 - Army Corps to Host Workshops on Bull Shoals Master Plan Revisions – Dredging Today

# **Army Corps to Host Workshops on Bull Shoals Master Plan Revisions**

 $\underline{http://www.dredgingtoday.com/2014/08/08/army-corps-to-host-workshops-on-bull-shoals-master-plan-revisions/}$ 

The Army Corps of Engineers is hosting Bull Shoals Lake Master Plan scoping workshops August 22-27 to share information about the revision process.

# Scoping Workshop Schedule:

- Aug. 22 Mountain Home, Ark., from 5 p.m. to 8 p.m. at the Arkansas State Sheid Center, 1600 S. College Street;
- Aug. 23 Harrison, Ark., from 10 a.m. to 2 p.m. at North Arkansas Community College, Center Campus, 303 North Main;
- Aug. 25 Theodosia, Mo., from 5 p.m. to 8 p.m. at Lutie School, 5802 U.S. Highway 160;
- Aug. 26 Forsyth, Mo., From 5 p.m. to 8 p.m. at Forsyth Public School Cafeteria, 178 Panther Road;
- Aug. 27 Flippin, Ark., from 5 p.m. to 8 p.m. at Flippin Middle School Cafeteria, 308 North First Street.

Workshop attendees can view a short video on the master plan revision process that explains the multiple land classifications around the lake and the difference between a master plan and a shoreline management plan. The video will be playing continuously throughout each workshop. Afterwards, participants can interact with Corps representatives and provide input concerning the master plan revision.

The Corps encourages public input at the workshops or written comments during the public comment period. The comment period will be from August 11 until September 30, 2014. Press Release, August 8, 2014

Ozark County Times Gainesville,MO Circ. 3350 From Page: 1 8/20/2014 18687



# Corps to talk about Bull Shoals Lake

The Army Corps of Engineers is holding public workshops throughout the area, including one next week in Theodosia, in preparation for updating its Bull Shoals Lake Master Plan. The plan guides the classification and management of land around the lake edge and may affect future recreational opportunities and natural resource management, according to a Corps press release.

The Theodosia workshop will be held from 5 to 8 p.m. Monday, Aug. 25, at Lutie School on Highway 160 in Theodosia.

Residents are invited to attend one of the workshops to learn the details of the master planning process and provide input to the master plan for future land use and management along the lake. An informational video will be shown continuously throughout each drop-in workshop, and staff members will be available to answer questions.

Other workshops will be held from 5 to 8 p.m. Aug. 22 at the Sheid Center, 1600 S. College St., Mountain Home, Arkansas; Tuesday, Aug. 26, at Forsyth Public School cafeteria in Forsyth; and Aug. 27 at Flippin Middle School cafeteria in Flippin, Arkansas. A 10 a.m. to 2 p.m. workshop will be held Saturday, Aug. 23, at North Arkansas Community College in Harrison, Arkansas

Submit comments to Dana Coburn, chief, environmental branch, USACE, Little Rock District, P.O. Box 867, Little Rock, AR 72203. Email: CESWL-BSMasterPlan@usace.army.mil. For more information, visit http:// go.usa.gov/5Jqx. Douglas County Herald Ava,MO Circ. 4200 From Page: B4 8/21/2014 18531



# Corps of Engineers Seeks Input for 1/2-Bull Shoals Lake Master Plan Revision

Several people in the Ava area have recently received cards from the Army Corps of Engineers regarding a series of meetings – or public scoping workshops – to obtain public comments to be used in revising the Bull Shoals Lake Master Plan.

The master plan guides the management of the government lands around the lake.

The master plan affects future management of natural resources and recreational opportunities to ensure the sustainability of Bull Shoals Lake.

The master plan revision will set the stage for a later update of the operational management plan and shoreline management plan, which is how the vision of the master plan is implemented. This is your opportunity to let the Corps know how you would like the lake to be managed for the future.

The planning process will include an analysis of potential effects on the natural and social environment, including fish and wildlife, recreation opportunities, economics, land use, cultural and historical resources, aesthetics, and public health and safety.

The public is being invited to attend any one of five workshops which include:

- Friday, A.g. 22, 5-8 p.m.
   Arkansas State University,
   Sheid Center, 1600 S. College St., Mtn. Home, Ark.
- Saturday, Aug. 23, 10 a.m.-2 p.m. North Arkansas Community College Center Campus, 303 N. Main, Harrison, Ark.
- Monday, Aug. 25, 5-8 p.m., Lutie School Cafeteria 5802 US Hwy. 150, Theodosia, Mo.
- Tuesday, Aug. 26, 5-8 p.m. Forsyth Public School Cafeteria, 178 Parther Rd., Forsyth, Mo.

 Wednesday, Aug. 27, 5-8 p.m.
 Flippin Middle School Cafeteria, 308 North 1st St., Flippin, Ark.

These are "drop in" workshops that can be attended at any time during the stated hours.

Those attending the workshops or sending comments are asked these questions:

How would you like to see Bull Shoals Lake in 20 years?

What about Bull Shoals Lake is most important to you? What is least important to you?

What changes, if any, would you like to see at the lake?

Respondents will also be asked for additional comments on the Master Plan Revision or about issues that should be studied.

Comments may also be made online, by mail, or by sending a Fax to: Dana Coburn, Chief, Environmental Branch, USACE, Little Rock District, PO Box 867, Little Rock, AR 72203.

Fax: 510-324-5605

Email: CESWL-BSMasterPlan @usace.army.mil

The Bull Shoals Lake project on the White River is located within southern Missouri (Taney and Ozark counties) and northern Arkansas (Boone, Marion, and Baxter counties) and was authorized by the Flood Control Act of June 28, 1938. The lake is about 104,640 acres of land and water with 957 miles of boundary line.

The original Bull Shoals Lake Master Plan was approved in 1951. The master plan was revised in 1961 and 1965 and was approved in 1966. The master plan was last revised in 1974 and incorporated nine supplements from the 1966 update. There are currently 31 supplements to the 1975 master

plan, which will be incorporated into the revised document upon completion of this master plan revision.

Bull Shoals Lake was authorized for five missions: Flood control, generation of hydroelectric power, recreational opportunities, fish and wildlife, and storage to provide water supply (municipal and industrial water supply). Bull Shoals also provides water for "minimum flows" as directed by law (Section 132 of the Fiscal Year 2006 Energy and Water Resources Development Act, P.L. 109-103).

What is a Master Plan?

A master plan is the guidance document that describes how the resources of the lake will be managed in the future and provides the vision for how the lake should look in the future. The master plan does not address the details of how and where shoreline use permits may be issued, however, it does set the stage for implementation of the shoreline management program.

After the master plan is revised, the operational management plan and shoreline management plan would be revised to be consistent with the goals identified in the master plan.

Development of the revised master plan may include consideration of:

- * Regional and ecosystem needs
- * Project resource capabilities and suitability for various purposes
  - * Public interests and desires

The Bull Shoals Lake Master Plan Revision main objectives are:

- * Conserve the resources of the lake within the current policies and guidelines of the Corps of Engineers
- * Accommodate current and projected use patterns with maximum efficiency

County: Douglas

18531-08-21_4001.pdf

Douglas County Herald Ava,MO Circ. 4200 From Page: B4 8/21/2014 18531



- * Identify and protect cultural and natural resources
- * Attract maximum participation by the general public and local government.

Why Revise the Bull Shoals Lake Master Plan?

The current Bull Shoals Lake Master Plan was developed more than 30 years ago and is outdated. The master plan revision will classify public lands around the lake based on environmental and socioeconomic considerations, public input, and an evaluation of past, present, and future trends.

Lands may be classified into one of these categories:

- * Project Operations: lands required for the dam, spillway, offices, and other areas used solely for the operation of the reservoir.
- * High Density Recreation: lands acquired and designated for use as parks or other areas for intensive recreational activities by the visiting public. New private floating facilities would not be allowed in these areas.
- * Environmentally Sensitive Areas: lands designated for areas where scientific, ecological, cultural, or aesthetic features have been identified. These areas are managed to protect environmental resources.
- * Multiple Resource Management Lands: This classification allows for the designation of a predominant use with the understanding that other compatible uses may also occur on these lands, these additional uses may include:

-Low Density Recreation: lands classified for use for activities such as hiking trails, primitive camping, limited lake access points, and other similar activities by the visiting public. Private floating facilities may be permitted in these areas in accordance with the shoreline management plan.

-Wildlife Management: lands allocated as habitat for fish and wildlife, and are generally open for hunting and fishing.

-Future/Inactive Recreation Areas: Lands intended for

recreation, but which were never developed or have been closed.

- -Vegetative Management: Lands designated for stewardship of forest, prairie, and other native vegetative cover.
- * Water Surface: For those projects that administer a surface water zoning program, this will be included in the master plan revision process.

-Restricted: Water areas restricted for project operations, safety, and security purposes.

-Designated No-Wake: To protect environmentally sensitive shoreline areas, recreational water access areas from disturbance, and for public safety.

-Fish and Wildlife Sanctuary: Annual or seasonal restrictions on areas to protect fish and wildlife species during periods of migrations, resting, feeding, nesting, and/or spawning.

-Open Recreation: Those waters available for year round or seasonal water-based recreational use. These land classifications are established in the master plan and will guide the future updates to the operational management plan and shoreline management plan, which implements the master plan.

White River Minimum Flows

Minimum flow is the release of water into the tailwater on the downstream side of the dams when water is not being released for hydropower generation or flood control. Corps officials said it will benefit trout and non-game species in the tailwater by increasing the wetted perimeter.

The value of trout fishing in Arkansas, mostly below Corps dams, exceeds \$130 million, with about half the anglers coming from outside the state. Outfitters and business owners have pitched the benefits of minimum flows since the hydropower plants at these two dams first came on line in the 1940s and 50s and began releasing cold water from deep within the lakes.

Because power generation is intermittent, the demand for electricity rises and wanes during the course of any given day. This leaves periods of time when no cold water is being released. The streams shrink to disconnected pools of water that begin to warm in the summer sun. This can threaten trout survival. Also, the shrunken 'wetted perimeter' decreases available habitat.

Minimum flows will ensure a slow but steady stream of cold water. A constant minimum flow also raises the river level and inundates shoreline areas that are dry in low-water periods. This will make more food available for trout. It also increases the amount of overall trout habitat, and makes more cover and structure available for trout.

To provide the water necessary for minimum flow, the Corps raised the level of Bull Shoals Lake 5 feet. It also modified some equipment in the hydropower plant. Minimum flow on the North Fork of the White River required raising the level of Lake Norfork 1.75 feet and installing a siphon through the dam. The siphon pulls water from various depths of the lake and releases it into the tailwater.

The tradeoff caused by the storage reallocations is a small reduction in the ability to capture storm water and reduce downstream flooding. Bull Shoals will lose slightly more than 1 percent of its flood storage capacity, and Norfork Lake will lose less than a percent of its capacity.

On Jan. 19, 2012, Little Rock District and the Arkansas Game and Fish Commission signed a Project Partnership Agreement that outlined responsibilities for each agency to implement at Bull Shoals. The two agencies signed a similar agreement in 2010 for Norfork.

Ultimately, minimum flows should decrease trout mortality in hot weather and improve the overall health of the trout fishery by reducing the physical stress that accompanies warm water and low levels of dissolved oxygen.

# **Public Input Needed for Bull Shoals Master Plan**

View Video: <a href="http://www.ozarksfirst.com/story/d/story/today-public-input-needed-for-bull-shoals-master-p/11556/t68KsevVfUWp1yDRo4PLpQ">http://www.ozarksfirst.com/story/d/story/today-public-input-needed-for-bull-shoals-master-p/11556/t68KsevVfUWp1yDRo4PLpQ</a>

The Army Corps of Engineers is looking for input from the community, on what the area surrounding Bull Shoals Lakes could look like in the future.

The Corps says it has been nearly 40 years since the last master plan of Bull Shoals Lake was updated.

Over the next few days, the federal organization will host five open houses to get input on how the land near the shoreline will be used going forward.

Roughly five options are available to people who attend the meetings, ranging from "little to no development," to a "large amount of development."

The Army Corps of Engineers says it will also take into consideration the effects of potential development on the environment, local economies, and public safety.

"This gives us a broader vision of how the lands will be classified for the next several years," says Active Chief of the Environmental Branch, Tony Porter. "What we're asking the public is, 'how do you want to see Bull Shoals Lake look like over the next 20 years. What is important you?'"

Porter says the Army Corps of Engineers hopes to have a finalized master plan by the end of November 2015.

The first open house will be August 21 from 5-8 p.m., at Arkansas State Shield Center in Mountain Home.

Sep 2 - Theodosia meeting about Bull Shoals Lake master plan revision draws largest crowd – Ozark County Times – Gainesville, MO

# Theodosia meeting about Bull Shoals Lake master plan revision draws largest crowd

http://www.ozarkcountytimes.com/news/article_35b9cfac-2ed0-11e4-b411-001a4bcf6878.html

People in Ozark County clearly care about Bull Shoals Lake.

That was evident by the large turnout in a hot school cafeteria Monday evening at a Corps of Engineers workshop about proposed revisions to the Bull Shoals Lake master plan.

According to Jay Townsend, a public affairs expert for the Corps, 267 people attended the workshop at Theodosia, nearly double the turnout at similar meetings last week in Mountain Home and Harrison, Arkansas.

"We've had an incredible turnout," Townsend said. "I credit these folks for caring that much about their lake."

The workshop was designed to give the people the right to comment and have their say about what changes, if any, they would like to see on Bull Shoals Lake.

Townsend said the last time major revisions were made to the lake's master plan was in 1975. "A lot of things have changed in 40 years, and we're just taking a look at it and seeing what needs to change," Townsend said. "For example, when people came to camp at the lake in 1975 they were pretty much all camping in tents. Now people are bringing giant RVs."

A common concern among the people attending Monday's workshop is how any changes will affect adjoining landowners.

"I have farmland that borders Corps property," said Maggie Gwautney, who raises cattle and horses on her 211-acre farm near Pontiac. "I just wanted to make sure it wouldn't affect our farming operation."

Gwautney said she was told by Corps officials at the workshop that her land, and others adjacent to Corps property, would not be affected.

Lyle Rowland, 155th District State Representative, whose district encompasses most of the lake, said he was impressed by the turnout and thanked the Corps for gathering input from the public. "It's great that the Corps is giving the people the opportunity to comment and ask questions, but a lot of my constituents are concerned about what's behind the changes to the master plan," Rowland said.

So what is the master plan?

According to the Corps, the master plan is the guidance document that describes how the resources of the lake will be managed in the future and it also provides the vision for how the lake should look in the future. The master plan revision will set the stage for a later update of the shoreline management plan.

The main objectives of the master plan revision are to conserve the resources of the lake, accommodate current and projected use patterns with maximum efficiency, identify and protect cultural and natural resources and to attract maximum participation by the public and local government, the Corps said.

"I was really happy to see a lot of folks from the community at the workshop," said Pontiac Cove Marina manager Jabet Wade, whose family has owned the Pontiac facility since 1964. "There wasn't a lot of additional information available besides what we've already seen and heard," Wade said. "I don't believe there will be any drastic changes made to the master plan." Townsend said that really all depends on the people. "That's why we're holding these workshops and asking everyone to comment," he said. "If we get a ton of comments saying they want certain changes, then that's going to be on the table."

"I'm hopeful they will not be closing any more lake accesses such as Hollingsworth Cove in Arkansas and Spring Creek launch ramp in Ozark County – both of which have been rumored to be on the chopping block," Wade said.

Besides the workshops at Theodosia, Mountain Home and Harrison, additional workshops were planned Tuesday and Wednesday at Forsyth and Flippin, Arkansas.

Those who can't attend a workshop can find the master plan information and have their comments included by visiting the Corps' website at <a href="http://www.swl.usace.army.mil/Missions/Planning/bullShoalsLakeMasterPlanRevision.aspx.T">http://www.swl.usace.army.mil/Missions/Planning/bullShoalsLakeMasterPlanRevision.aspx.T</a> <a href="http://www.swl.usace.army.mil/Missions/Planning/bullShoalsLakeMasterPlanRevision.aspx.T">he site includes a master plan revision video plus other facts and information, including a 368-page PDF document of the 1975 master plan. Public comments will be accepted until Sept. 30. Then the data will be compiled and drafted into the master plan revision. The revised plan should be available for public inspection at another series of meetings by early summer 2015. The final plan should be released in the fall of 2015.



Taney County
Times
Branson,MO
Circ. 4778
From Page:
1
9/3/2014
17560



# **Bull Shoals Lake Master Plan discussed**

By JANN CLARK Staff Writer

More than 130 people attended the Army Corps of Engineers public workshop held in Forsyth Tuesday as the Corps moves to update the Bull Shoals Lake Master Plan.

People turned out Tuesday to review what the Corps has planned for Bull Shoals Lake via its revision of its master plan, which hasn't undergone a revision since 1975. About 134 people attended the public workshop held in the Forsyth school cafeteria.

The Corps Little Rock Division is undertaking the master plan revision, which will also affect the updates that will occur on the Bull Shoals Shoreline Management Plan. Currently a moratorium has been placed on all permitting on Bull Shoals Lake until the shoreline management plan is completed, which is projected to occur in January of 2016.

The master plan, when completed, will outlay how the resources of the lake will be managed in the future and provide a 'vision' of how the lake should look in the future and is considered the core document from which the shoreline management plans will be developed.

The Corps says the purpose of the master

plan is to conserve the lake's resources, accommodate its uses within those guidelines and identify and manage the lakes natural resources with assistance via input from the public and local government.

Taney County Sheriff Jimmie Russell and State Representative of the 143rd District Lyle Rowland both attended the Corps workshop and voiced their concerns for the future of the lake and concerns about how the Corps plans to manage the lake in the future.

Russell said he'd like to see more access and See CORPS, Page 7



People gather around to have a look at one of many maps of Bull Shoals Lake during the Army Corps of Engineers public workshop held Tuesday in Forsyth. The Corps is in the midst of a revision of the Bull Shoals Lake Master Plan. The public comment period ends Sept. 30. The workshop was held in the cafeteria at Forsyth School.

Taney County
Times
Branson,MO
Circ. 4778
From Page:
7
9/3/2014

17560



# •Corps ~~

campgrounds for citizens to use with their families, campgrounds that were once open and now closed. Russell said he'd also like to see more public boat docks.

"We need more access in general," the sheriff said. "We need more affordable recreation for families so they have a place they can go that they can afford."

Rowland said he hopes the Corps listens to what the people want instead of doing what they want. He said the people want a better park system and better access to what's available. He comments on the master plan are something the Corps pays attention to.

Jay Townsend, in public affairs for the Corps, said in the revision 'no one will lose what they have.' He said if the people want more development on Bull Shoals Lake then the Corps will look at it.

He said the Corps will listen to what the people have to say. He said that's why the Corps is conducting the public workshops and asking for public comments on what the people would like to see happen on the lake.

There will be a series the new master plan once it's developed: project operations; high density recreation; environmentally sensitive areas; multiple resource management lands; and low density recreation.

Wildlife management (not currently used); future/inactive recreation areas; vegetative management; water surface (new classification); restricted; designated now-wake; fish and wildlife sanctuary; and open recreation (not currently used.)

The Bull Shoals Lake Dam is located on the White River seven miles Shoals Lake is one of

Shoals Lake is one of four multi-purpose projects constructed in the upper White River Basin for flood control and power generation, which offers recreation opportunities, according to the Corps.

Bull Shoals Lake is located within Southern Missouri (Taney and Ozark counties) and Northern Arkansas (Boone, Marion, and Baxter counties) and was authorized by the Flood Control Act of June 28,

ww.

The lake is about 104,640 acres of land and water with 957 miles of boundary line.

The Bull Shoals Dam was built in 1947 and completed in 1951. Commercial power generation began in 1952 and was completed in 1953 at a cost of \$86 million.

Planning for the master plan began in April. The five public workshops have been completed; 155 people attended in Mountain Home; 76 in Harrison; 267 in Theodosia; 134 in Forsyth; and 144 in Flippin; for a total of 776 attending overall.

The public's ability to comment on the development of the master plan ends Sept. 30. The draft of the master plan and draft of an environmental plan will be release to the public in the spring of 2015 with the final documents being released in the fall of 2015.

Comments can be mailed to: Army Corps of Engineers, Little Rock District, ATTN: Dana Coburn, P.O. Box 867, Little Rock, Ark., 72203. Or email comments to C E S W L -BSMasterPlan@usace.ar my.mil.



More than 130 people attended the Army Corps of Engineers public workshop held Tuesday in the cafeteria at Forsyth School. The Corps is seeking public input as it makes its way through its revision of the Bull Shoals Lake Master Plan. The public comment period ends Sept. 30.

# **Bull Shoals Master Plan revision is underway**

# http://www.theoutdoorwire.com/story/1410393284mr1jwn1mbxh

The Army Corps of Engineers Little Rock District continues to seek public input through Sept. 30 about the Bull Shoals Lake Master Plan revision. Comments can be submitted via email, fax or regular mail. Mailed comments must be post marked no later than Sept. 30. All public comments will be included in the master plan scoping report.

Email comments to <u>ceswl-bsmasterplan@usace.army.mil</u> or fax them to 501-324-5605. They can also b

e mailed to Dana Coburn, Chief, Environmental Branch, Planning and Environmental, USACE, Little Rock District, P.O. Box 867, Little Rock, AR 72203.

The comment period follows a series of five public scoping workshops the Corps hosted Aug. 22 through 27 in communities around Bull Shoals Lake to collect comments and present details on the lake's master plan revision process. More than 776 lake users and adjacent landowners attended.

"The scoping report captures all the public comments received during the scoping process," Project Manager Tony Porter said. "The report also provides an analysis of the comments, and we'll use this information to draft the new master plan."

A master plan is the guidance document that describes how the resources of the lake will be managed in the future and provides the vision for how the lake should look in the future.

The current Bull Shoals Lake Master Plan was developed more than 30 years ago and is outdated. The master plan revision will classify public lands around the lake based on environmental and socioeconomic considerations, public input, and an evaluation of past, present, and future trends.

"At the heart of the draft master plan are the land and water classifications for Bull Shoals Lake. These classifications could affect future recreational opportunities and natural resources management," Acting Deputy Chief of Operations Dana Coburn said. "A question the team members have been asking as they go through this process is, 'should areas stay in the current classification or should they be changed to another classification?""

Classifications of public land and water around the lake could include:

Project operations - Includes land around Bull Shoals Dam.

High density recreation - Examples are Lakeview Park, other campgrounds, marinas and large scale commercial operations.

Environmentally sensitive areas - Examples are areas around the lake aimed to preserve the scenic, historical, archeological, scientific, or ecological value.

Low density recreation - These areas are designed for general hunting and fishing access and are the only areas where private boat docks and mowing permits might be allowed through the shoreline management plan.

Wildlife management - These areas are managed specifically for wildlife and fisheries habitat. An example is Jones Point Wildlife Management Area.

Vegetative management - These areas are where vegetative management activities can occur such as timber management.

Future/inactive recreation areas - Many campgrounds have been closed around the lake; some were never developed.

New Water Surface Classifications

Restricted - Areas that could restrict boats near water intake structures or other structures around the lake.

Designated No-Wake - Areas that could be designated near Corps swim beaches or public use areas.

Fish and Wildlife Sanctuary - Areas that could be considered 'sanctuary' to fish and wildlife species.

Open Recreation - The rest of the lake.

The planning process will include an analysis of potential effects on the natural and social environment, including fish and wildlife, recreation opportunities, economics, land use, cultural and historical resources, aesthetics, and public health and safety.

Once all public comments have been collected, the scoping report is made available to the public, and preliminary draft master plans has been completed, the Corps will begin hosting

focus group meetings with stakeholders, partners, concessionaires and local interest groups.

"We'll hold focus group meetings to see if the draft master plan captures the comments and opinions of the public, partners and stakeholders in conjunction with the missions, guidelines and regulations of the Corps," Porter said.

The draft master plan should be complete by the summer of 2015.

"Once the draft documents are complete, we'll hold another series of public workshops around the lake to let the public provide input," Coburn said. "We had tremendous interest from the public when we started this process and we hope that will continue throughout the process."

The first Bull Shoals Master Plan was published in 1951 after the lake was impounded and was revised in 1975. The master plan is considered a working document that can be supplemented to fit the project's changing needs and public access demands.

The master plan does not address the details of how and where shoreline use permits may be issued, however, it does set the stage for implementation of the shoreline management program.

After the master plan is revised, the operational management plan and shoreline management plan will be revised to be consistent with the goals identified in the master plan.

For more information about the Bull Shoals Master Plan Revision project visit: <a href="http://go.usa.gov/ynYk">http://go.usa.gov/ynYk</a>. Little Rock District news and recreation information can be found at <a href="http://www.about.me/usacelittlerock">www.about.me/usacelittlerock</a>.

# **Bull Shoals Master Plan Revision Underway**

# http://www.thefishingwire.com/story/328205

The Army Corps of Engineers Little Rock District continues to seek public input through Sept. 30 about the Bull Shoals Lake Master Plan revision. Comments can be submitted via email, fax or regular mail. Mailed comments must be post marked no later than Sept. 30. All public comments will be included in the master plan scoping report.

Email comments to <u>ceswl-bsmasterplan@usace.army.mil</u> or fax them to 501-324-5605. They can also b

e mailed to Dana Coburn, Chief, Environmental Branch, Planning and Environmental, USACE, Little Rock District, P.O. Box 867, Little Rock, AR 72203.

The comment period follows a series of five public scoping workshops the Corps hosted Aug. 22 through 27 in communities around Bull Shoals Lake to collect comments and present details on the lake's master plan revision process. More than 776 lake users and adjacent landowners attended.

"The scoping report captures all the public comments received during the scoping process," Project Manager Tony Porter said. "The report also provides an analysis of the comments, and we'll use this information to draft the new master plan."

A master plan is the guidance document that describes how the resources of the lake will be managed in the future and provides the vision for how the lake should look in the future.

The current Bull Shoals Lake Master Plan was developed more than 30 years ago and is outdated. The master plan revision will classify public lands around the lake based on environmental and socioeconomic considerations, public input, and an evaluation of past, present, and future trends.

"At the heart of the draft master plan are the land and water classifications for Bull Shoals Lake. These classifications could affect future recreational opportunities and natural resources management," Acting Deputy Chief of Operations Dana Coburn said. "A question the team members have been asking as they go through this process is, 'should areas stay in the current classification or should they be changed to another classification?""

Classifications of public land and water around the lake could include:

Project operations - Includes land around Bull Shoals Dam.

High density recreation - Examples are Lakeview Park, other campgrounds, marinas and large scale commercial operations.

Environmentally sensitive areas - Examples are areas around the lake aimed to preserve the scenic, historical, archeological, scientific, or ecological value.

Low density recreation - These areas are designed for general hunting and fishing access and are the only areas where private boat docks and mowing permits might be allowed through the shoreline management plan.

Wildlife management - These areas are managed specifically for wildlife and fisheries habitat. An example is Jones Point Wildlife Management Area.

Vegetative management - These areas are where vegetative management activities can occur such as timber management.

Future/inactive recreation areas - Many campgrounds have been closed around the lake; some were never developed.

New Water Surface Classifications

Restricted - Areas that could restrict boats near water intake structures or other structures around the lake.

Designated No-Wake - Areas that could be designated near Corps swim beaches or public use areas.

Fish and Wildlife Sanctuary - Areas that could be considered 'sanctuary' to fish and wildlife species.

Open Recreation - The rest of the lake.

The planning process will include an analysis of potential effects on the natural and social environment, including fish and wildlife, recreation opportunities, economics, land use, cultural and historical resources, aesthetics, and public health and safety.

Once all public comments have been collected, the scoping report is made available to the public, and preliminary draft master plans has been completed, the Corps will begin hosting

focus group meetings with stakeholders, partners, concessionaires and local interest groups.

"We'll hold focus group meetings to see if the draft master plan captures the comments and opinions of the public, partners and stakeholders in conjunction with the missions, guidelines and regulations of the Corps," Porter said.

The draft master plan should be complete by the summer of 2015.

"Once the draft documents are complete, we'll hold another series of public workshops around the lake to let the public provide input," Coburn said. "We had tremendous interest from the public when we started this process and we hope that will continue throughout the process."

The first Bull Shoals Master Plan was published in 1951 after the lake was impounded and was revised in 1975. The master plan is considered a working document that can be supplemented to fit the project's changing needs and public access demands.

The master plan does not address the details of how and where shoreline use permits may be issued, however, it does set the stage for implementation of the shoreline management program.

After the master plan is revised, the operational management plan and shoreline management plan will be revised to be consistent with the goals identified in the master plan.

For more information about the Bull Shoals Master Plan Revision project visit: <a href="http://go.usa.gov/ynYk">http://go.usa.gov/ynYk</a>. Little Rock District news and recreation information can be found at <a href="http://www.about.me/usacelittlerock">www.about.me/usacelittlerock</a>.

- See more at: http://www.thefishingwire.com/story/328205#sthash.kixUc3kI.dpuf

# **Branson Tri Lakes News**



Publication Date: 09/17/2014 Page Number: B3

Title: Corps accepting input on Bull Shoals Master Plan

Author: FROM U.S. ARMY CORPS OF ENGINEERS

Size: 32.55 square inch Branson, MO Circulation: 8000



# Corps accepting input on Bull Shoals Master Plan

FROM U.S. ARMY CORPS

OF ENGINEERS

Bull Shoals Lake Master Plan attended. revision.

Comments can be submitted via email, fax or regular mail. Mailed comments must be post marked no later than Sept. 30. All public comments will be included in the master plan scoping report.

Email comments to ceswlbsmasterplan@usace.army.mi l or fax them to 501-324-5605. They can also be mailed to Coburn, Dana Chief, Environmental Branch, Planning and Environmental, USACE, Little Rock District, P.O. Box 867, Little Rock, AR 72203.

scoping workshops the Corps •

The U.S. Army Corps of ments and present details on Engineers Little Rock District the lake's master plan revision continues to seek public input process. More than 776 lake through Sept. 30 about the users and adjacent landowners

> A master plan is the guidance document that describes how the resources of the lake will be managed in the future and provides the vision for how the lake should look in the future.

> The current Bull Shoals Lake Master Plan was developed more than 30 years ago and is outdated. The master plan revision will classify public lands around the lake based on environmental and socioeconomic considerations, public input, and an evaluation of past, present, and future trends.

> Classifications of public land and water around the lake could include:

- The comment period fol- Project operations Includes lows a series of five public land around Bull Shoals Dam.
- High density recreation hosted Aug. 22 through 27 in Examples are Lakeview Park, communities around Bull other campgrounds, marinas and Shoals Lake to collect com- large scale commercial opera-

tions.

- Environmentally sensitive areas - Examples are areas around the lake aimed to preserve the scenic, historical, archeological, scientific, or ecological value.
- Low density recreation These areas are designed for general hunting and fishing access and are the only areas where private boat docks and mowing permits might be allowed through the shoreline management plan.
- Wildlife management These areas are managed specifically for wildlife and fisheries habitat. An example is Jones Point Wildlife Management Area.
- Vegetative management These areas are where vegetative management activities can occur such as timber management.
- Future/inactive recreation areas Many campgrounds have been closed around the lake; some were never developed.
- New Surface Classifications
- · Restricted Areas that could

restrict boats near water intake structures or other structures around the lake.

- Designated No-Wake Areas that could be designated near Corps swim beaches or public use areas.
- · Fish and Wildlife Sanctuary -Areas that could be considered 'sanctuary' to fish and wildlife species.
- · Open Recreation The rest of the lake.

Once all public comments have been collected, the scoping report is made available to the public, and preliminary draft master plans has been completed, the Corps will begin hosting focus group meetings with stakeholders, partners, concessionaires and local interest groups.

The draft master plan should be complete by the summer of 2015.

For more information about the **Bull Shoals Master Plan Revision** project visit: http://go.usa.gov/ynYk.

County: Taney Page: 1

# Corps continues to seek input on master plan

The Army Corps of Engineers Little Rock District continues to seek public input through Sept. 30 about the Bull Shoals Lake master plan revision. Comments can be submitted via email, fax or regular mail. Mailed comments must be postmarked no later than Sept. 30. All public comments will be included in the master plan scoping report.

Email comments to ceswl-bsmasterplan@usace.army.mil or fax them to 501-324-5605. They can also be mailed to Dana Coburn, chief, Environmental Branch, Planning and Environmental, USACE, Little Rock District, P.O. Box 867, Little Rock, AR 72203.

The comment period follows a series of five public scoping workshops the Corps hosted in August in communities around Bull Shoals Lake, including at Theodosia. The meetings were held to collect comments and present details on the lake's master plan revision process. More than 776 lake users and adjacent landowners attended.

"The scoping report captures all the public comments received during the scoping process," project manager Tony Porter said. "The report also provides an analysis of the comments, and we'll use this information to draft the new master plan."

A master plan is the guidance document that describes how the resources of the lake will be managed in the future and provides the vision for how the lake should look in the future.

The current Bull Shoals Lake Master Plan was developed more than 30 years ago and is outdated, according to a Corps news release. The master plan revision will classify public lands around the lake based on environmental and socioeconomic considerations, public input and an evaluation of past, present and future trends.

"At the heart of the draft master plan are the land and water classifications for Bull Shoals Lake. These classifications could affect future recreational opportunities and natural resources management," said acting deputy chief of operations Dana Coburn said. "A question the team members have been asking as they go through this process is, 'Should areas stay in the current classification or should they be changed to another classification?"

Classifications of public land and water around the lake could include:

Project operations - Includes land around Bull Shoals Dam.

High density recreation - Examples are Lakeview Park, other campgrounds, marinas and large scale commercial operations. Environmentally sensitive areas -Examples are areas around the lake aimed to preserve the scenic, historical, archeological, scientific or ecological value.

Low density recreation - These areas are designed for general hunting and fishing access and are the only areas where private boat docks and mowing permits might be allowed through the shoreline management plan.

Wildlife management - These areas are managed specifically for wildlife and fisheries habitat. An example is Jones Point Wildlife Management Area.

Vegetative management - These areas are where vegetative management activities can occur such as timber management.

Future/inactive recreation areas - Many campgrounds have been closed around the lake; some were never developed.

# **New Water Surface Classifications**

Restricted - Areas that could restrict boats near water intake structures or other structures around the lake.

Designated No-Wake - Areas that could be designated near Corps swim beaches or public use areas.

Fish and Wildlife Sanctuary - Areas that could be considered "sanctuary" to fish and wildlife species.

Open Recreation - The rest of the lake.

The planning process will include an analysis of potential effects on the natural and social environment, including fish and wildlife, recreation opportunities, economics, land use, cultural and historical resources, aesthetics and public health and safety.

Once all public comments have been collected, the scoping report has been made available to the public, and preliminary draft master plans have been completed, the Corps will begin hosting focus group meetings with stakeholders, partners, concessionaires and local interest groups.

"We'll hold focus group meetings to see if the draft master plan captures the comments and opinions of the public, partners and stakeholders in conjunction with the missions, guidelines and regulations of the Corps," Porter said. The draft master plan should be complete by the summer of 2015.

"Once the draft documents are complete, we'll hold another series of public workshops around the lake to let the public provide input," Coburn said. "We had tremendous interest from the public when we started this process, and we hope that will continue throughout the process."

The first Bull Shoals Master Plan was published in 1951 after the lake was impounded and was revised in 1975. The

Ozark County Times Gainesville,MO Circ. 3350 From Page: 3A 9/24/2014 18687



project's changing needs and public access demands.

details of how and where shoreline use permits may be issued; however, it does set the news and recreation information can be stage for implementation of the shoreline found at www.about.me/usacelittlerock. management program.

After the master plan is revised, the operational management plan and shoreline

master plan is considered a working docu- management plan will be revised to be conment that can be supplemented to fit the sistent with the goals identified in the master plan.

For more information about the Bull The master plan does not address the Shoals Master Plan Revision project visit: http://go.usa.gov/ynYk. Little Rock District

**Ozark County Times** Gainesville, MO Circ. 3350 From Page: 3A 9/24/2014 18687

# Deadline today for input on Bull Shoals Lake plan

http://www.arkansasonline.com/news/2014/sep/30/deadline-today-for-input-on-bull-shoals/

Today is the final day for residents to submit public comments for a revised master plan for Bull Shoals Lake.

The 1975 master plan that the U.S. Army Corps of Engineers has been using is "outdated," and a new one needs to be drafted, according to the Corps' Little Rock District website, swl.usace.army.mil.

Bull Shoals Lake is on the White River about 10 miles west of Mountain Home, and 26 percent of the lake is in Missouri.

Bull Shoals Lake had 6.2 million visitors in 1975. The number is expected to reach 27.6 million by 2020, said Lori Driver, a spokesman for the Corps' Little Rock Division.

With growth over the past four decades, some government land around the lake may need to be rezoned, or "reclassified," said Dana Coburn, acting deputy chief of operations for the Corps' Little Rock District.

Many of the high-density recreation areas around the lake have never been developed, Coburn said. Residents who live nearby may want that land to be used for other purposes, she said.

"The land classifications are the heart of the master plan," said Coburn. "They apply only to the federal property. But that's the meat."

Changing the classification of the land can allow for shoreline changes later, when a new shoreline management plan is drafted.

A master plan is "the guidance document that describes how the resources of the lake will be managed in the future and provides the vision for how the lake should look in the future," according to a news release from the Corps. It's an 18-month process that will cost about \$700,000, Coburn said.

Five "scoping workshops" were held in communities around Bull Shoals Lake in late August. Representatives from the Corps provided information and accepted comments. More than 776 lake users and adjacent landowners attended the workshops, according to the news release.

A lot has changed since the 1970s, Driver said. Back then, most campers slept in tents. Now, many people camp in air-conditioned recreational vehicles.

"The style of camping also affects how we look at our master plans," she said.

# Five classifications

Five different land classifications are currently used around Bull Shoals Lake: low-density recreation, high-density recreation, environmentally sensitive area, wildlife management area and project operations.

A new classification that could be considered for the lake area is called vegetative management. It refers to areas where, for example, timber management could take place or where land could be used as a buffer zone to help protect a lake that serves as a drinking water source.

Water classifications haven't been used before on Bull Shoals Lake, but they could be implemented in the new master plan, Driver said.

The Corps' water surface classifications include:

- Restricted -- Areas that could restrict boats near water-intake structures or other structures around the lake.
- Designated No-Wake -- Areas that could be designated near Corps swim beaches or public use areas.
- Fish and Wildlife Sanctuary -- Areas that could be considered "sanctuary" for fish and wildlife species.
- Open Recreation -- The rest of the lake.

After all public comments have been collected, a report will be made available to the public by the end of November, Driver said. A preliminary master plan will be drafted by March, and focus-group meetings will be held with stakeholders, partners, concessionaires and local interest groups.

Then a master plan and environmental assessment will be drafted, and another round of public meetings will be held in the summer of 2015. A final master plan and environmental assessment are expected to be approved by the fall of 2015.

More information about the Bull Shoals master plan revision project is available at go.usa.gov/ynYk.

Comments can be emailed to ceswl-bsmasterplan@usace.army.mil or faxed to (501) 324-5605.

They can also be mailed to Dana Coburn, chief, Environmental Branch, Planning and Environmental, USACE, Little Rock District, P.O. Box 867, Little Rock, Ark. 72203.

Mailed comments must be postmarked no later than today.

All public comments will be included in the master plan scoping report.

Oct 1 - Bull Shoals Public Input Period Extended Due to Computer Glitch – Ozarks First – Springfield, MO

# **Bull Shoals Public Input Period Extended Due to Computer Glitch**

 $\underline{http://www.ozarksfirst.com/story/d/story/public-input-period-extended-due-to-computer-glitc/68067/VeZSylwvTEa0eOEbMotffA}$ 

The comment period for Bull Shoals Lake Master Plan has been extended through October 8, according to the Army Corps of Engineers.



The Coprs says a computer glitch caused comments emailed August 11-12 to CESWL-BSMasterPlan@usace.army.mil to be irretrievable.

"We are unsure how many comments were emailed to us on Aug. 11 and 12 but we want to ensure that everyone who commented is heard," Project Manager Dana Coburn said in a statement. "We are asking individuals who emailed their comments to us on those two days to please send us their comments again. This only affects people who emailed the Corps on Aug. 11 and 12."

Comments can be mailed to: Army Corps of Engineers, Little Rock District, ATTN: Dana

Coburn, P.O. Box 867, Little Rock, Ark., 72203. Or email your comments to CESWL-BSMasterPlan@usace.army.mil.