#### Welcome

# Bull Shoals Lake Master Plan Revision Open House

- ✓ At the open house you can:
  - > Learn about the project
  - Provide comments on the Draft Master Plan and Draft Environmental Assessment (EA)
  - > Watch a informational video
- ✓ Provide comments by:
  - > Completing a comment form
  - > Speaking with a court reporter
  - > Sending an email, letter, or fax to USACE
- ✓ Find the Draft Master Plan and Draft EA at:

http://go.usa.gov/3fZez

WE WANT TO
HEAR FROM YOU!



#### How to Comment

Comments are due by September 11, 2015

Please return your comment sheet in the comment box before leaving

or

mail, email, or fax comments to:
 Dana Coburn, Chief,
 Environmental Branch,
 Planning and Environmental,
 USACE, Little Rock District
 P.O. Box 867
 Little Rock, AR 72203

Fax: (501) 324-5605

Email: CESWL-BSMasterPlan@usace.army.mil

Or

speak to the court reporter

For more information: <a href="http://go.usa.gov/3fZez">http://go.usa.gov/3fZez</a>

Comments must be postmarked, e-mailed, faxed, or hand delivered by September 11, 2015



#### Bull Shoals Lake Master Plan Environmental Assessment

The Little Rock District is updating the Bull Shoals Lake Master Plan.

The district has prepared a draft environmental assessment (EA) to evaluate the potential environmental and social effects of several master plan alternatives.


#### Your input is important!

Your input will help define the final Bull Shoals Lake Master Plan and EA scheduled for completion in late 2015

#### Please let us know:

- √ Which of the four alternatives do you prefer and why?
- ✓ Were all of the environmental resources and potential impacts discussed?
- ✓ What changes, if any, would you like to see in the final documents?





#### Why Revise the Master Plan?

- The current plan was developed in 1975
- Customer uses have remained similar, but trends, facility and service demands have shifted in the past 40 years
- Bull Shoals Lake is an alternative recreational and natural resource experience for visitors to the White River watershed projects
- To align with current Corps policies/regulations
- Use of new technology and maps for greater accuracy and efficiency
- Respond to changing land usage
- Balance resources with partner and stakeholder interests
- Proactively prepare for resource demands
- Sustainably manage the lake's resources for future generations








#### Operational Management Plan (OMP)

Detailed Management and Administrative Functions



#### **OMP** Appendices

Shoreline Management Plan (SMP)

Implementation and Rules

#### Alternative 1 - No Action

- Land classifications would stay the same as in the 1975
   Master Plan
- Currently unclassified land would remain unclassified contributing to confusion about allowable land uses
- Would maintain existing resource management practices around the lake
- Would not respond to changed conditions or reflect current needs

## Alternative 2 - Moderate Conservation (Preferred Alternative)

- Reflects the actual current land uses and management around the lake
- High and low density recreation classified lands decrease from Alternative 1
- Environmentally sensitive areas and wildlife management classified lands increase
- Currently unclassified lands would be allocated to one of the five classifications

## Alternative 3 – Limited Development

- High and low density recreation classified lands decrease, but less than under Alternative 2
- Environmentally sensitive and wildlife management classified lands increase, but less than under Alternative 2
- Would allow for more low impact recreation potential than under Alternatives 2 and 4, but less than under Alternative 1

### Alternative 4 – Maximum Conservation

- High density recreation classified lands decrease from Alternative 1
- All low density areas in Alternative 2 are converted to environmentally sensitive
- Environmentally sensitive and wildlife management classified lands increase
- No additional future development of the shoreline or project lands
- Existing shoreline uses grandfathered and allowed to remain; however, no new shoreline use permits issued
- Maximizes the protection of natural resources

## To Provide Verbal Comments

### Court Reporter



## Bull Shoals Lake Master Plan Revision Timeline



Planning began in April 2014

Focus Groups
March/April 2015


July-September 2015
Public Review of Draft Master Plan
& Draft Environmental Assessment
(EA)


November 2015
Final Master Plan
& EA Released

August 2014
Agency & Public
Scoping Workshops

August 2015
Public Open House on Draft
Master Plan & Draft EA

2016 Initiate
Shoreline
Management
Plan Update







#### Land Classifications by Alternative

