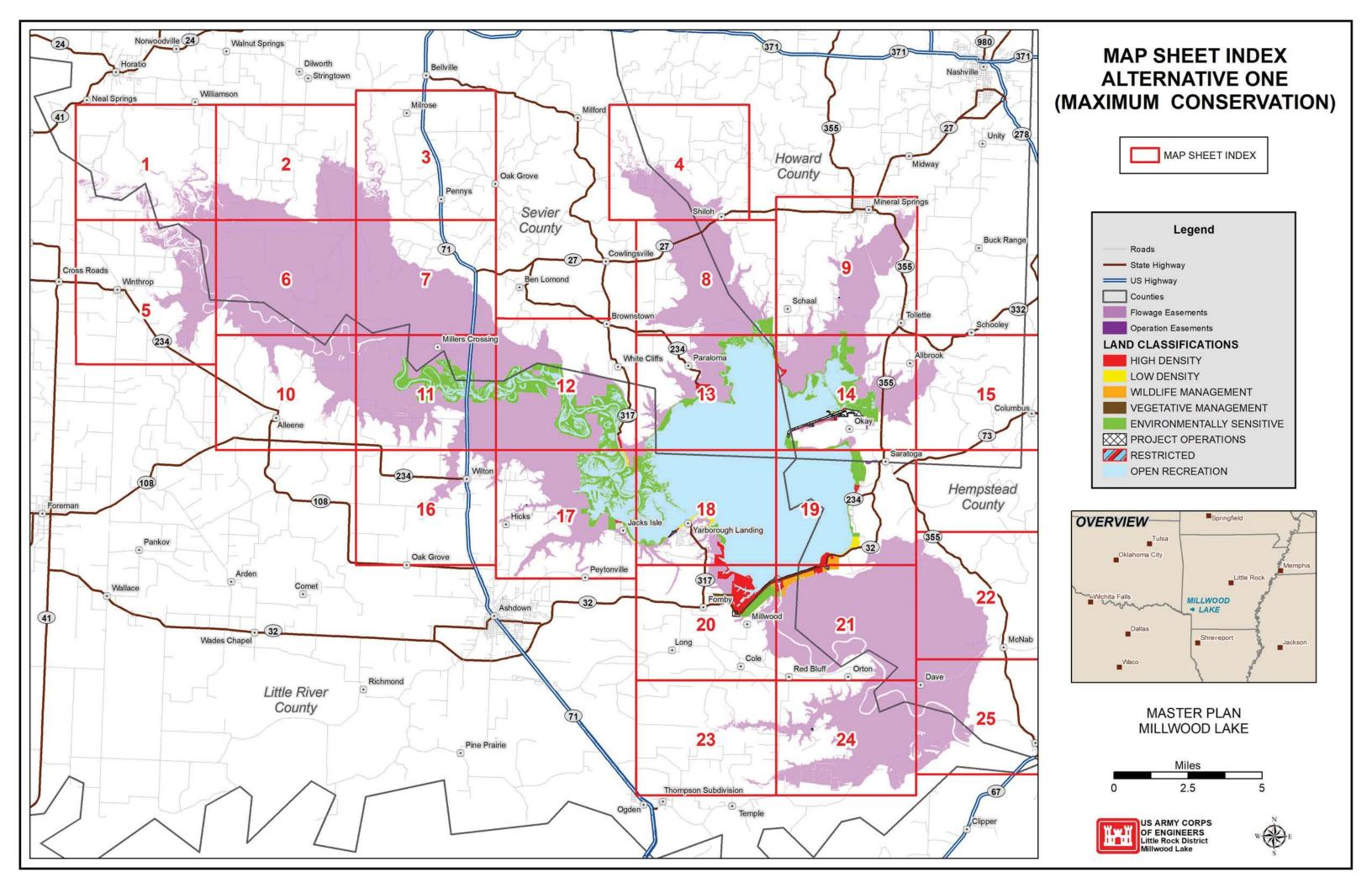
Appendix C Millwood Lake Master Plan Environmental Assessment Land Classification Maps

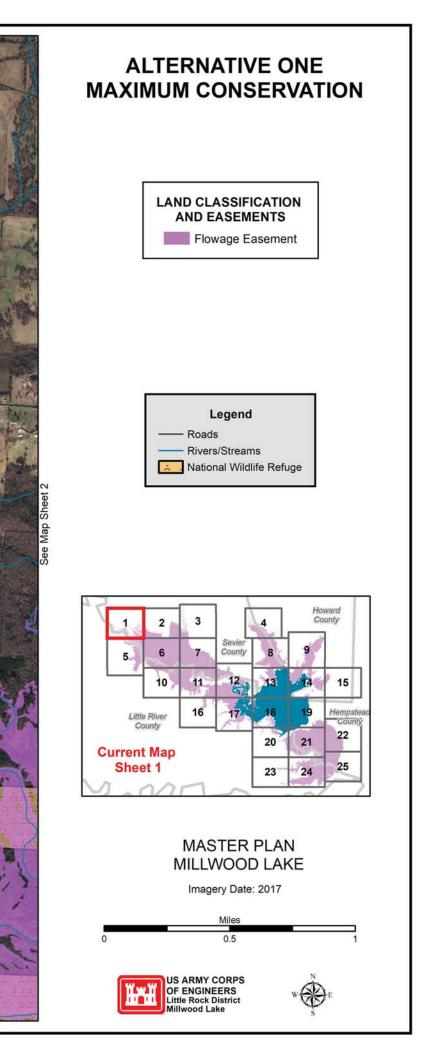


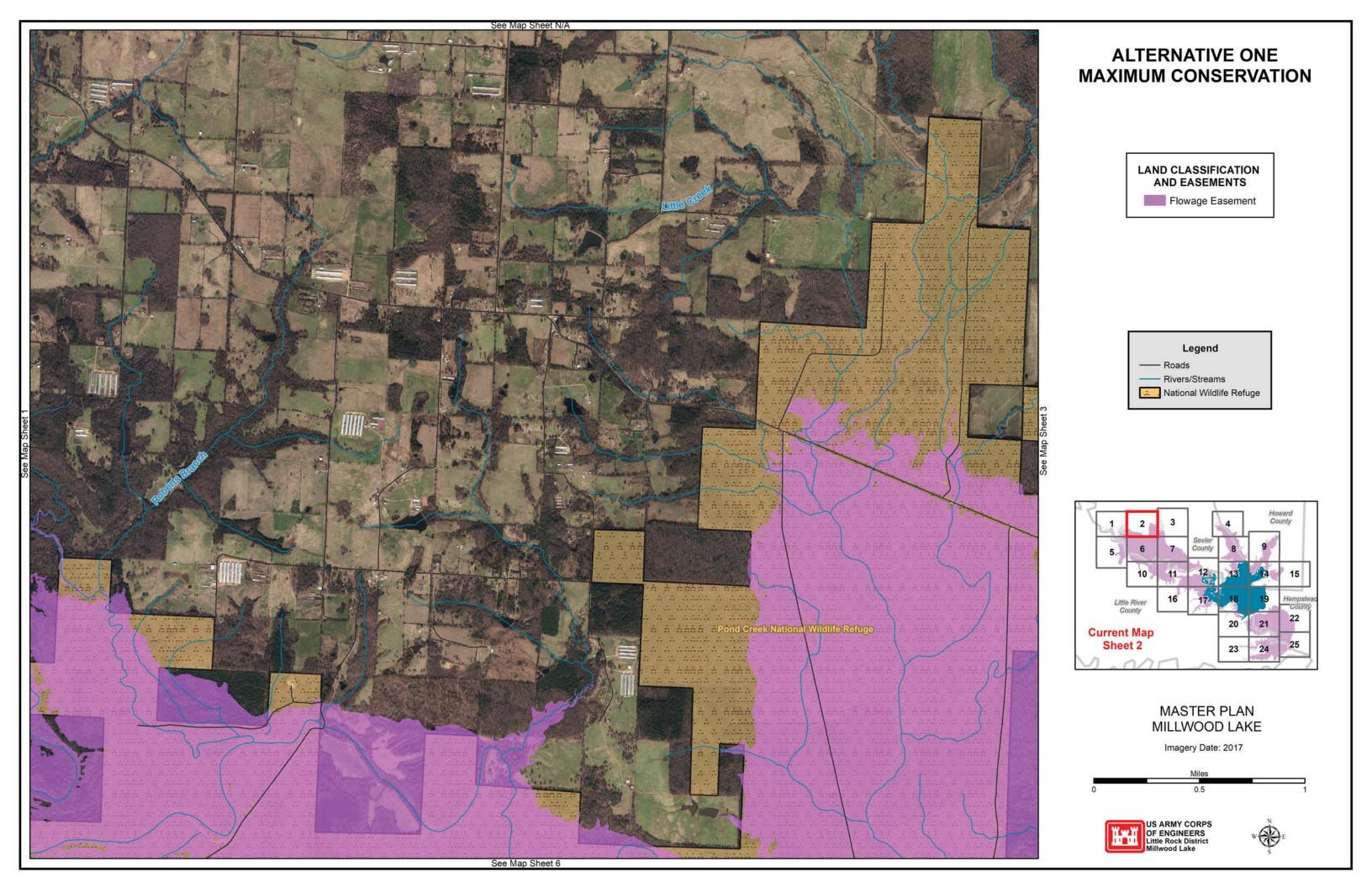
ee Map Sheet N/

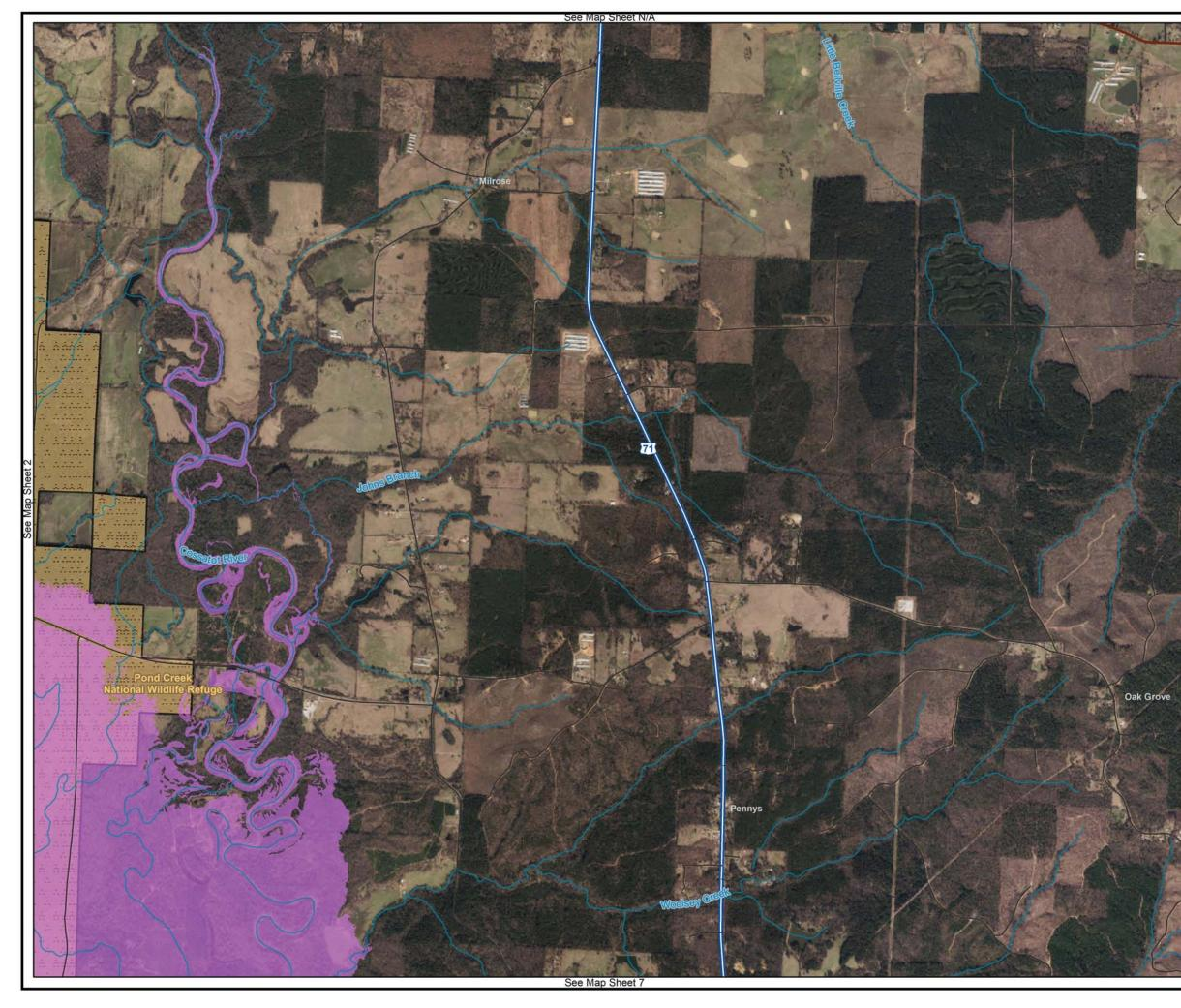
dlife Refuge

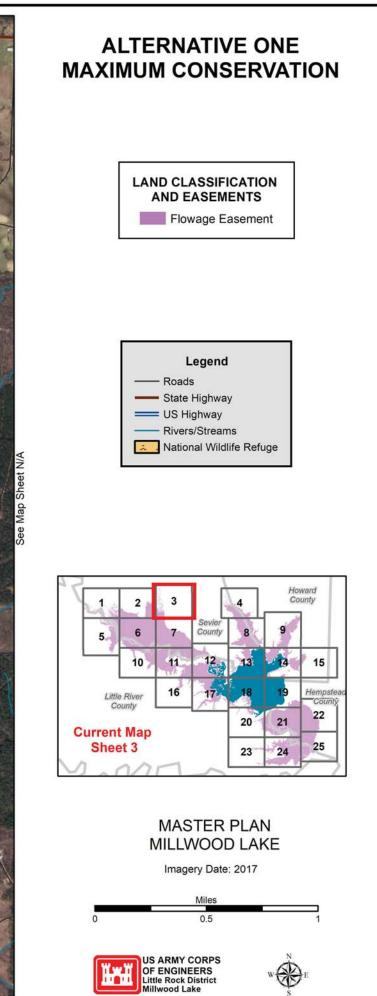




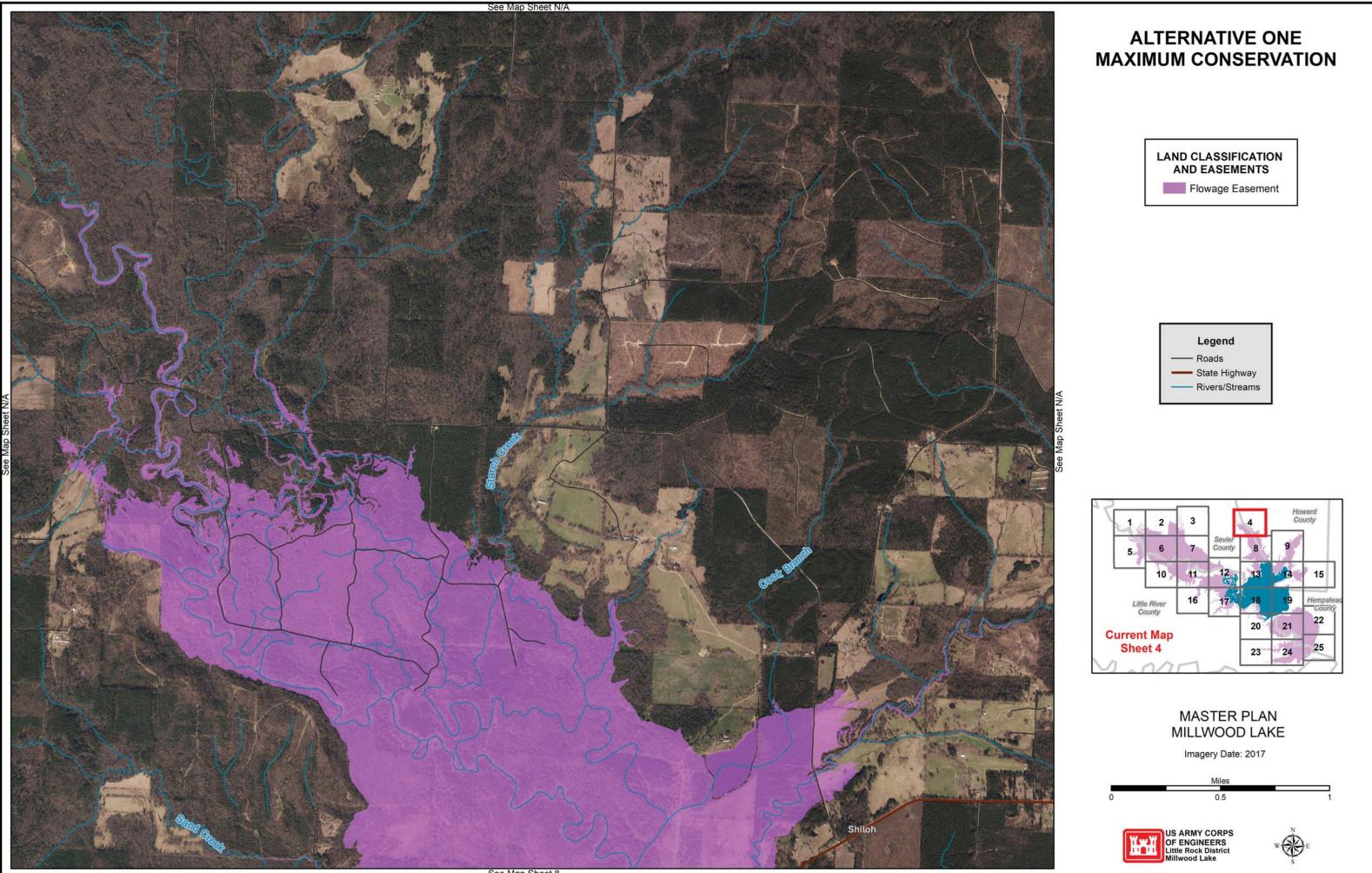


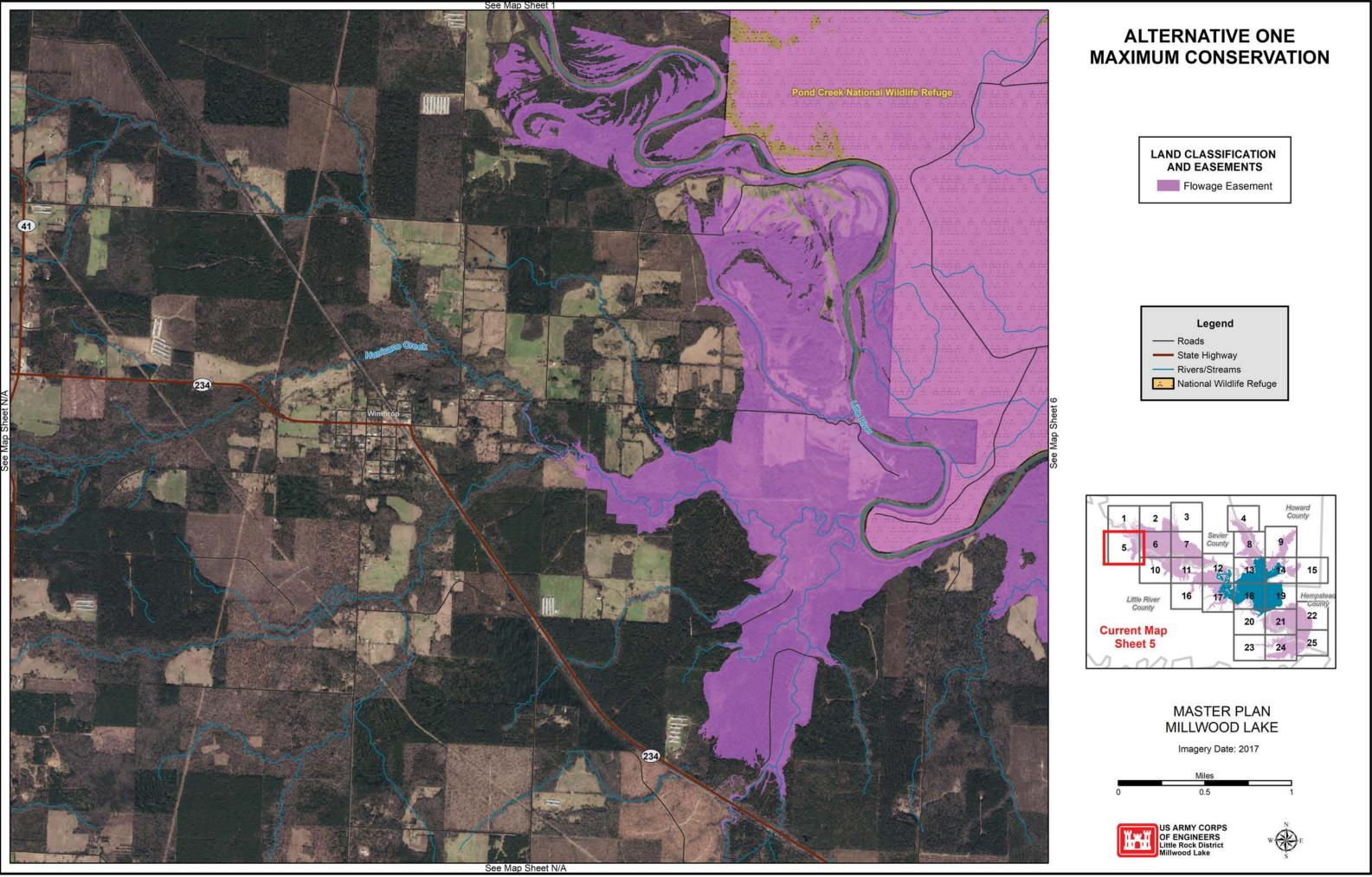


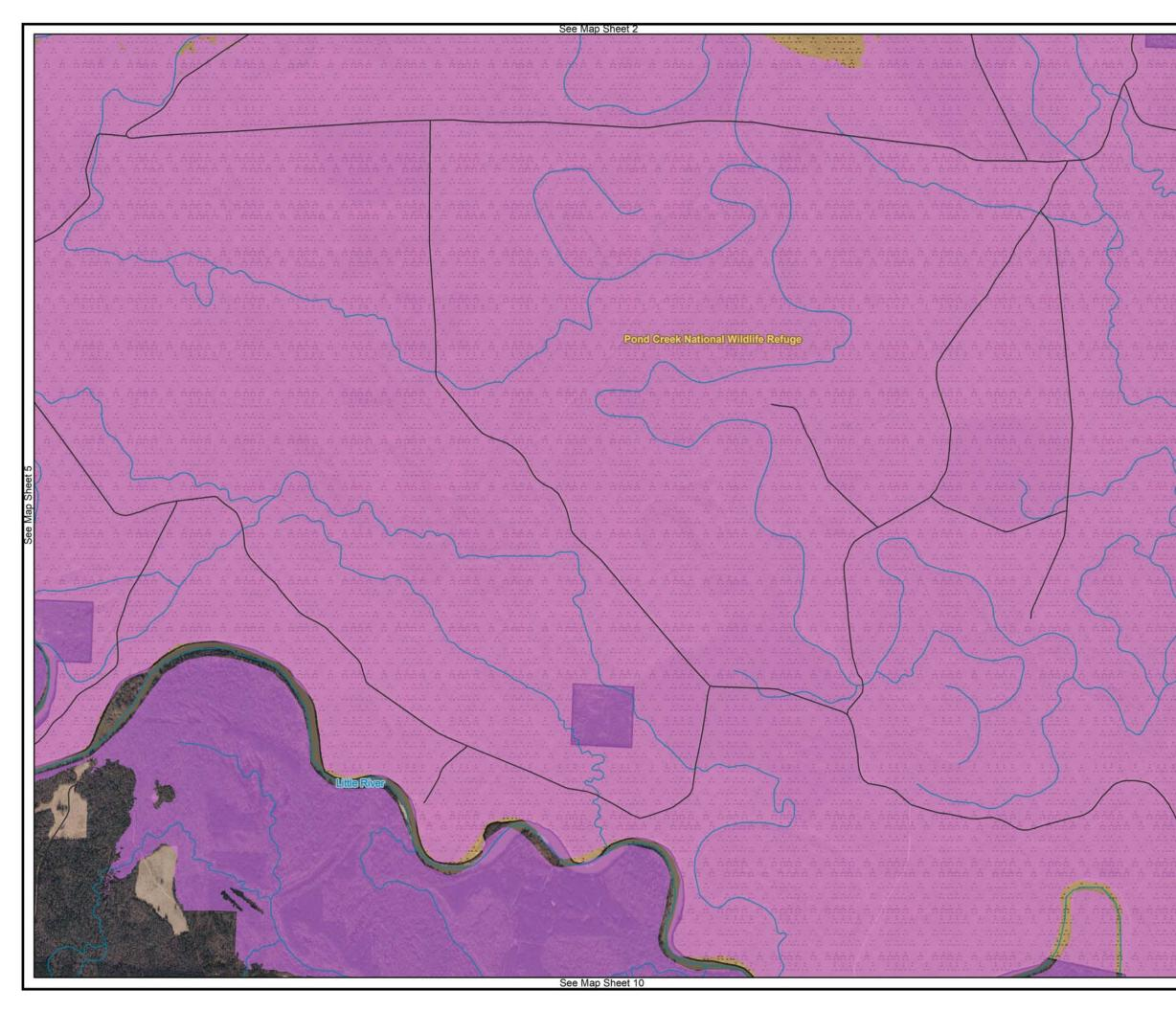


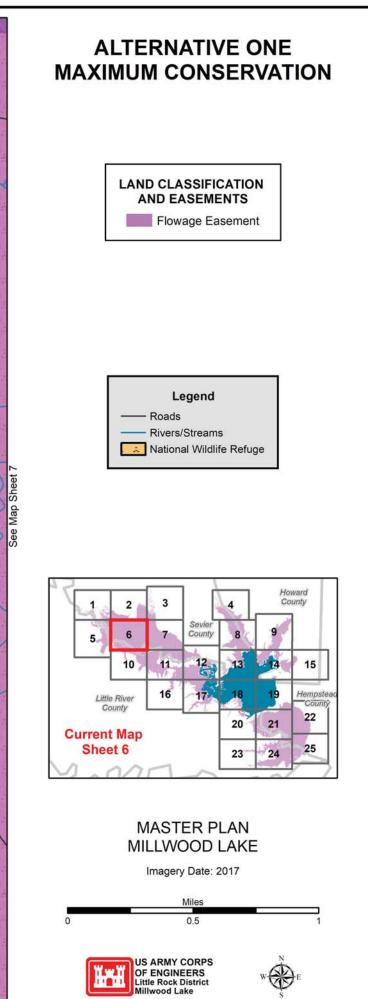


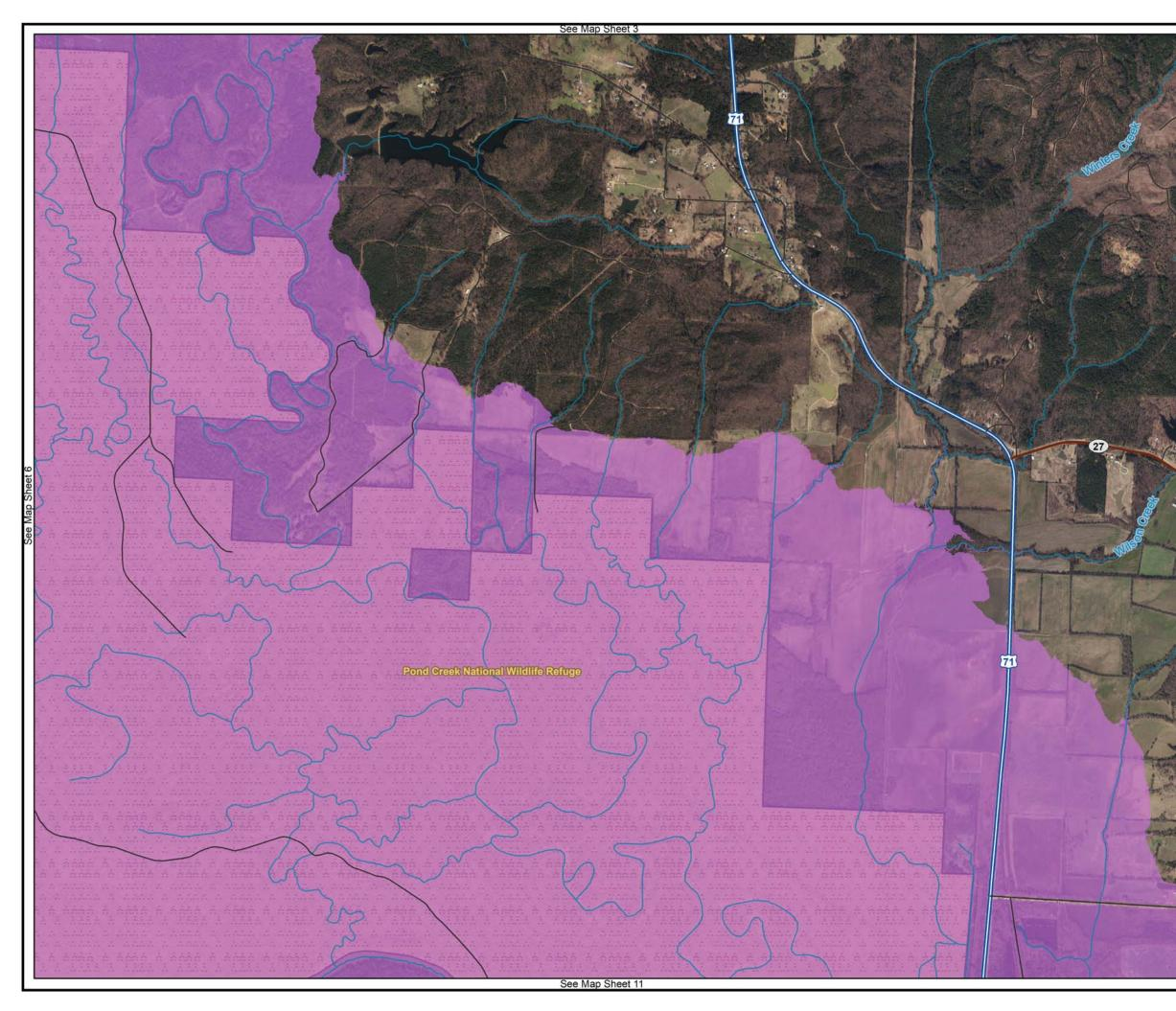
**









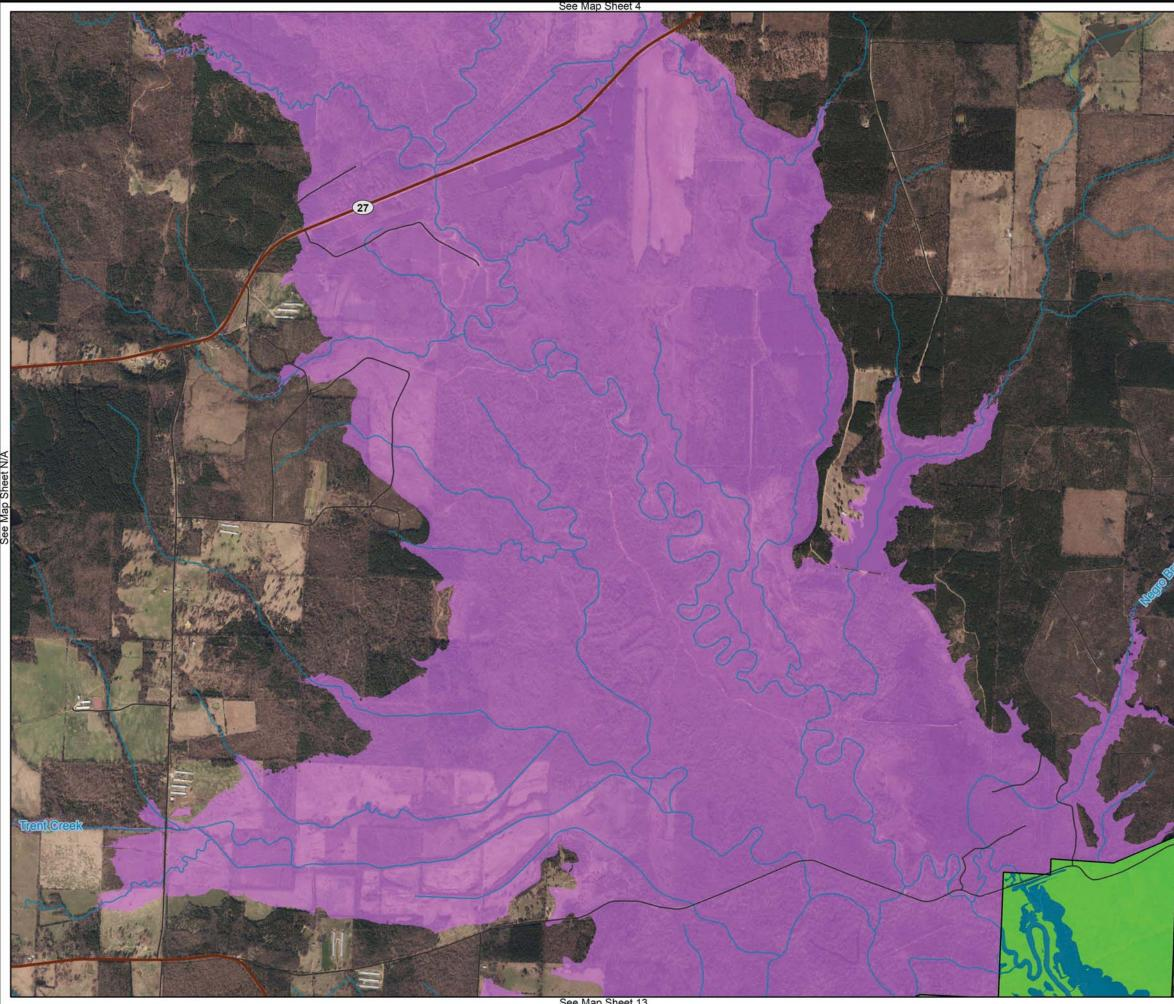






MASTER PLAN MILLWOOD LAKE





LAND CLASSIFICATION AND EASEMENTS

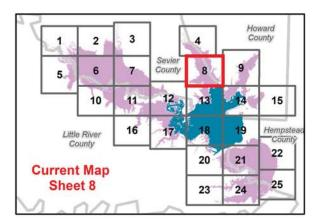
Flowage Easement

Land Classification


ENVIRONMENTALLY SENSITIVE

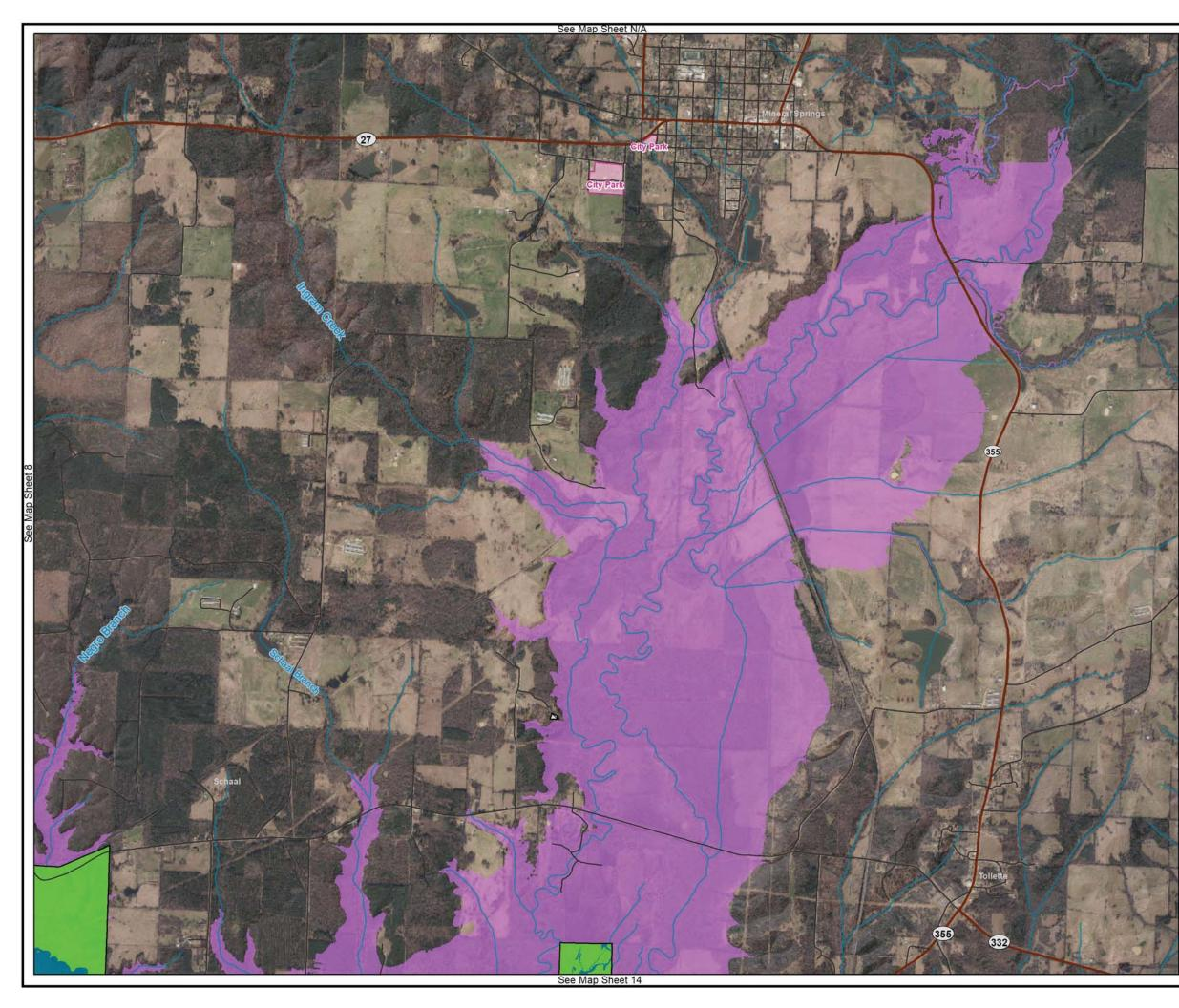
OPEN RECREATION





MASTER PLAN MILLWOOD LAKE





LAND CLASSIFICATION AND EASEMENTS

Flowage Easement

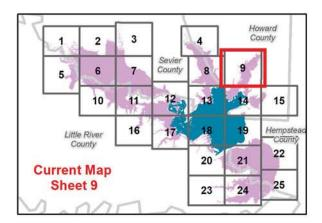
Land Classification



PROJECT OPERATIONS


OPEN RECREATION



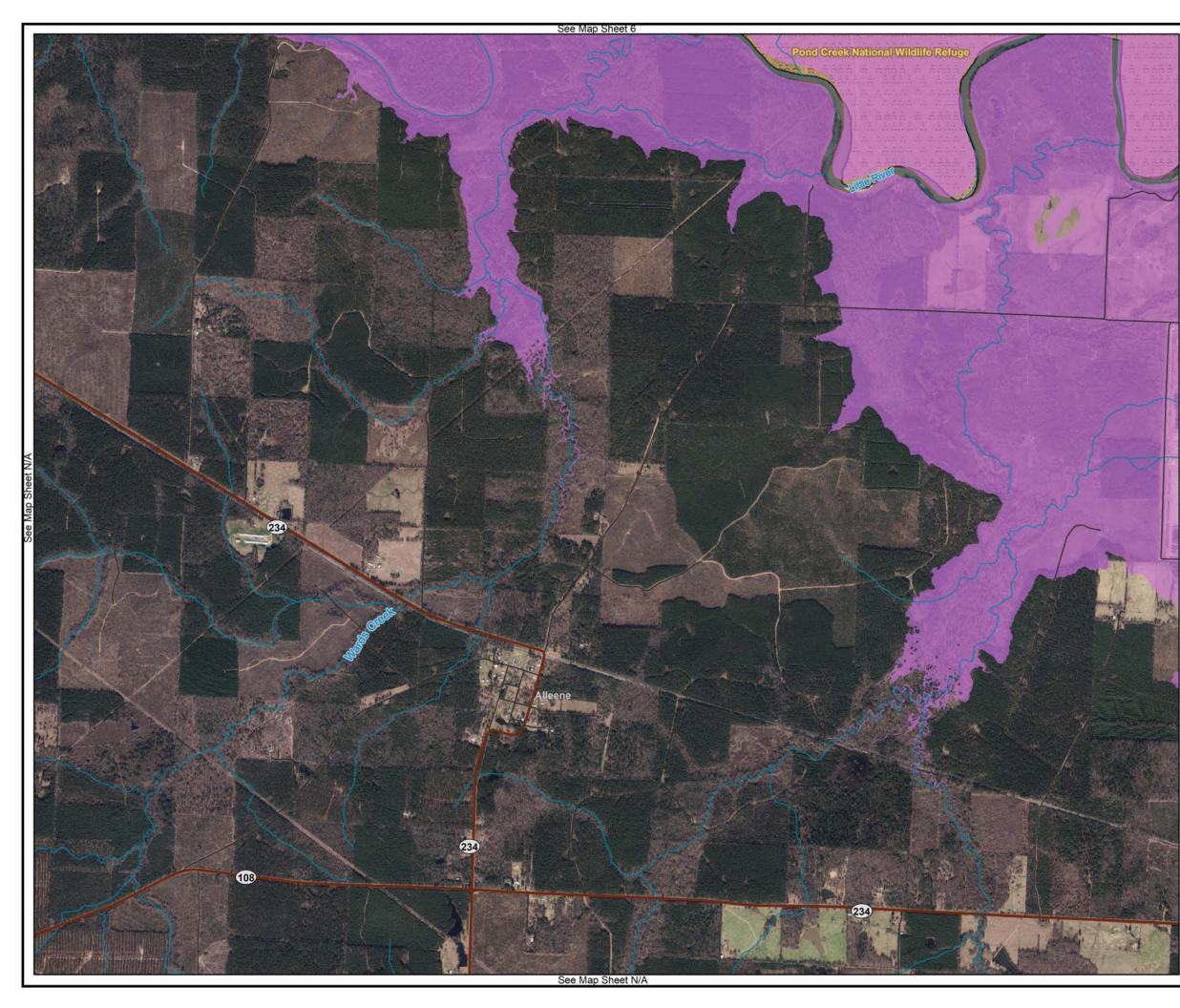


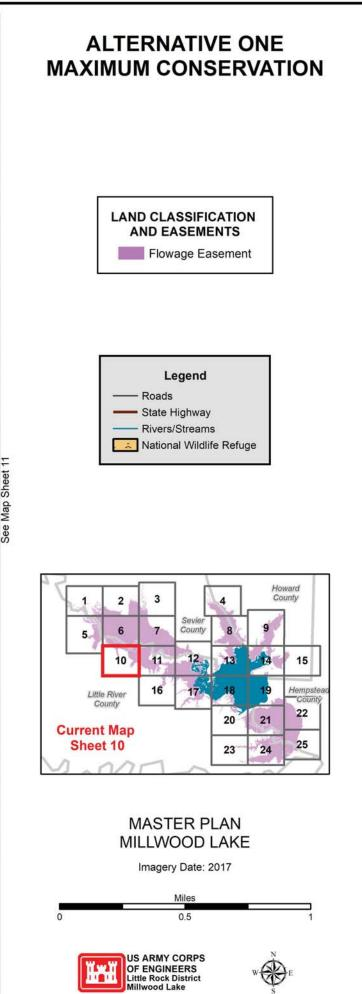
MASTER PLAN MILLWOOD LAKE

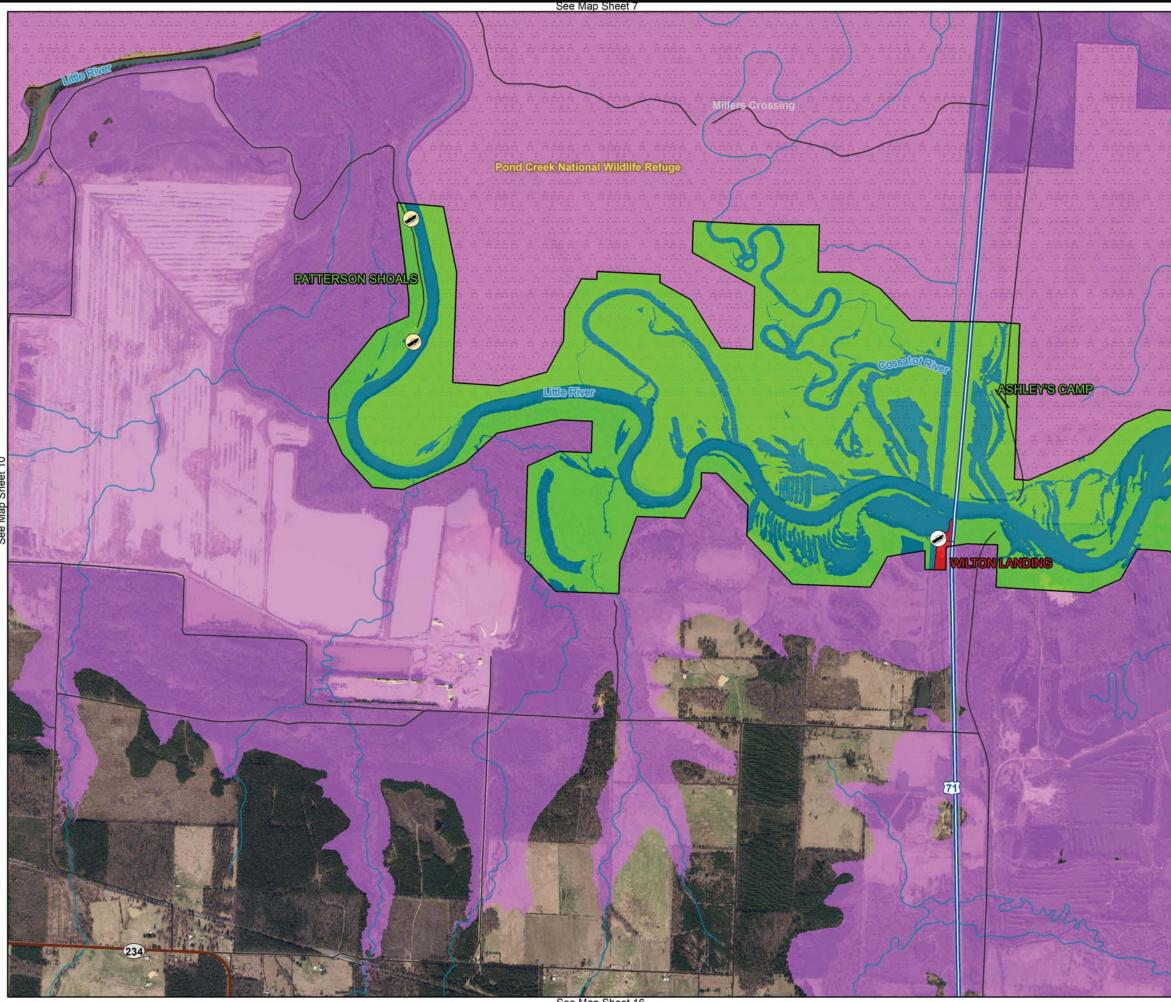
Imagery Date: 2017



See Map Sheet N/A







See Map Sheet 16

ALTERNATIVE ONE MAXIMUM CONSERVATION

LAND CLASSIFICATION AND EASEMENTS

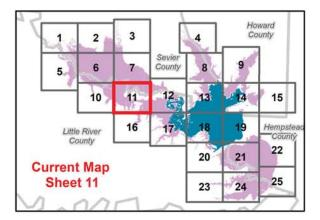
Flowage Easement

Land Classification


HIGH DENSITY

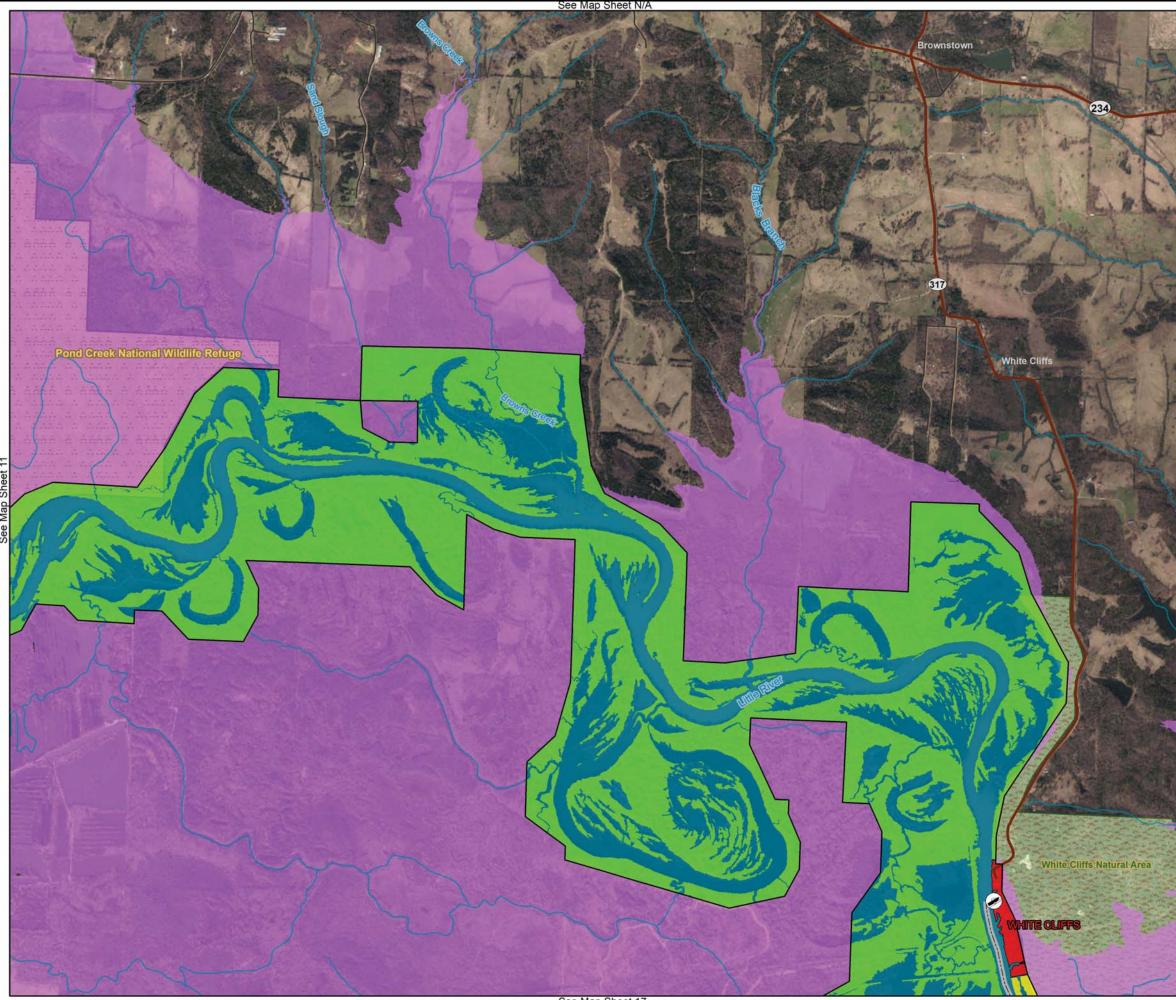
- ENVIRONMENTALLY SENSITIVE
- OPEN RECREATION





MASTER PLAN MILLWOOD LAKE





LAND CLASSIFICATION AND EASEMENTS

Flowage Easement

Land Classification

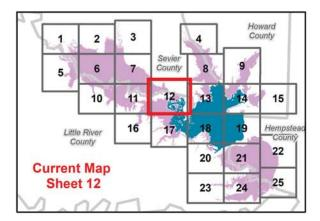
HIGH DENSITY

LOW DENSITY

ENVIRONMENTALLY SENSITIVE


OPEN RECREATION

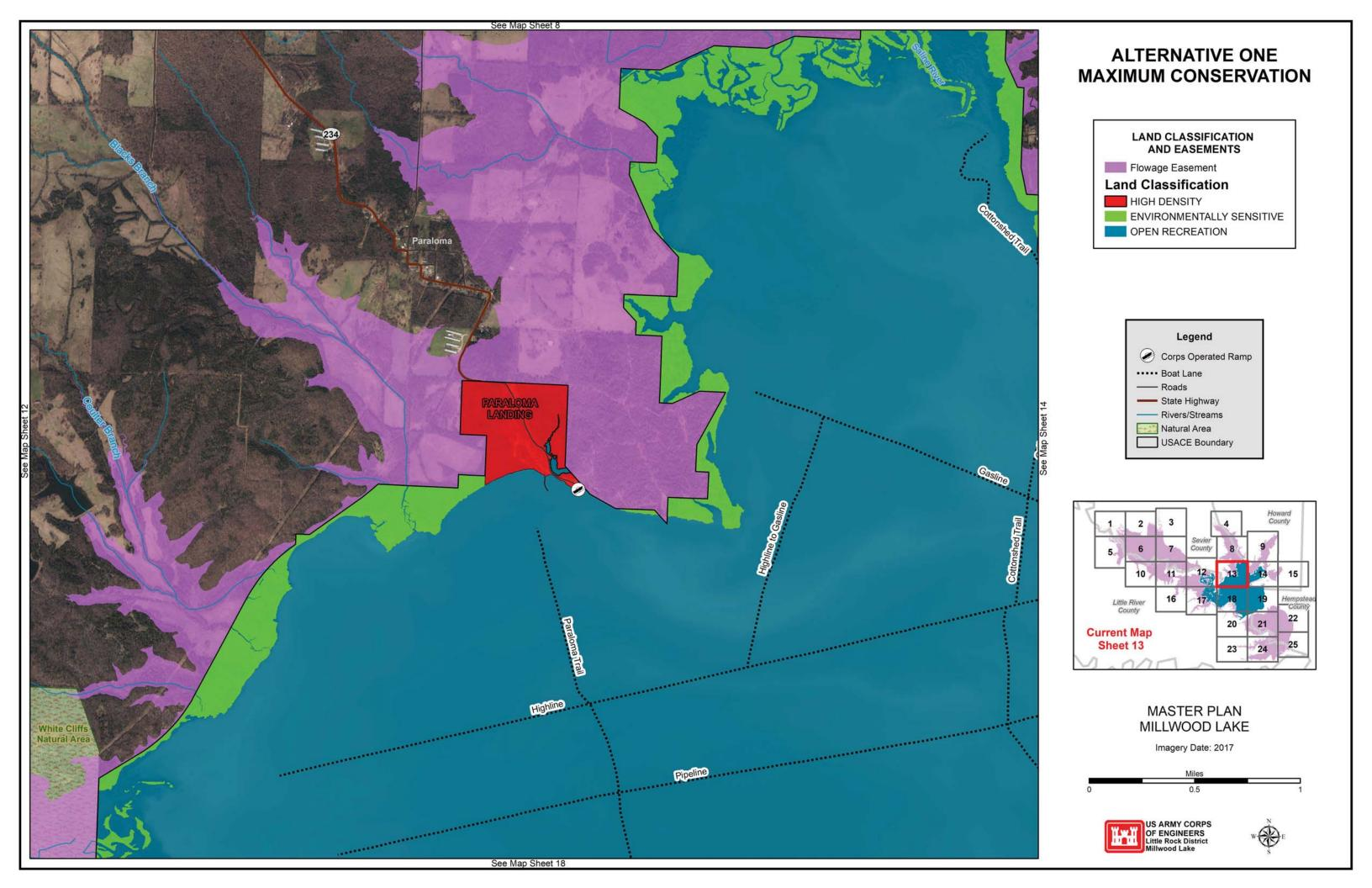


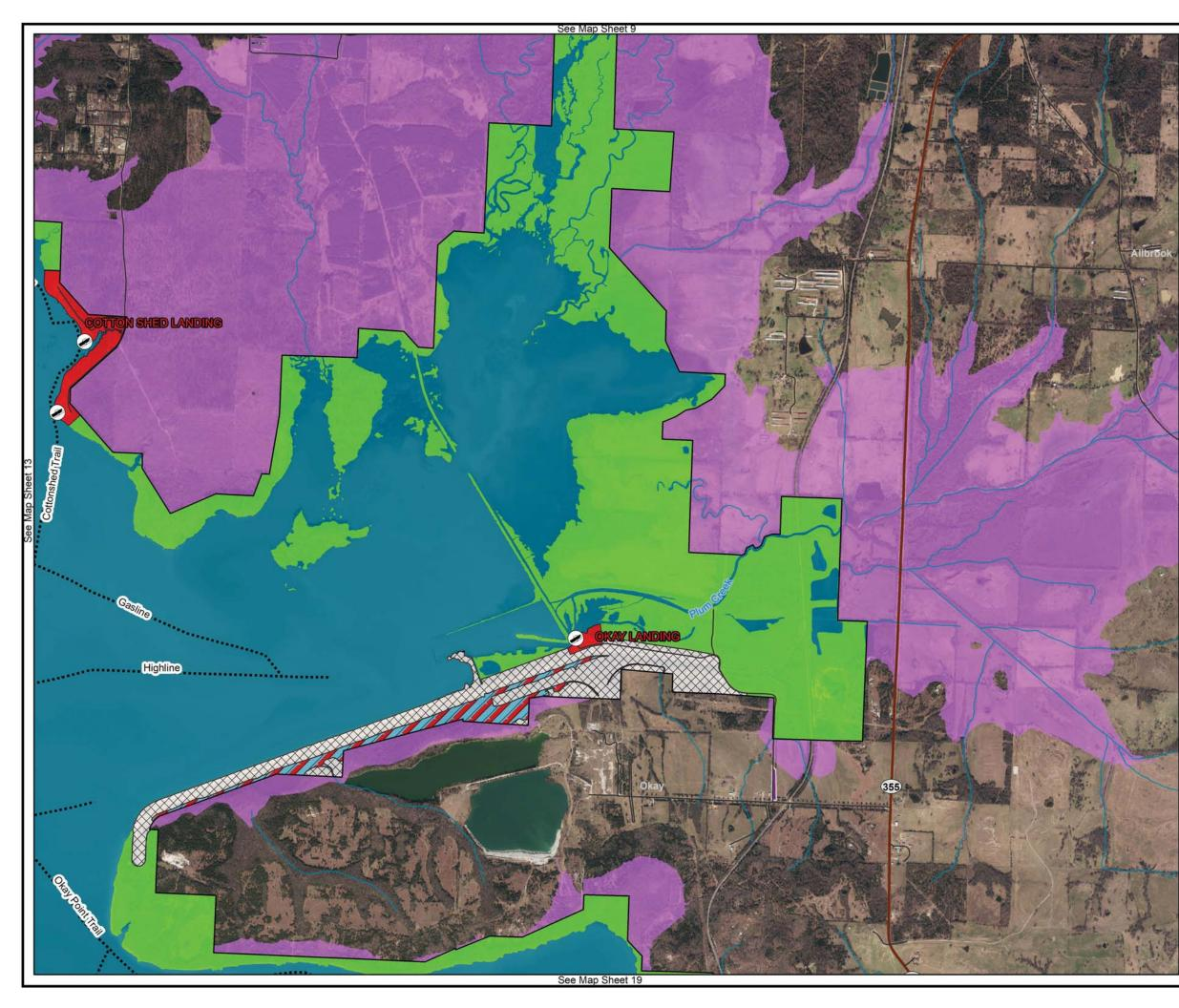


MASTER PLAN MILLWOOD LAKE

Imagery Date: 2017







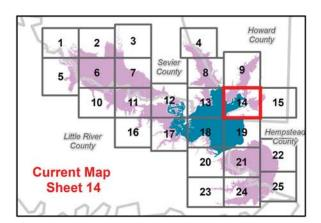
LAND CLASSIFICATION AND EASEMENTS

Flowage Easement
 Operation Easement
 Land Classification
 HIGH DENSITY
 ENVIRONMENTALLY SENSITIVE
 PROJECT OPERATIONS
 RESTRICTED
 OPEN RECREATION

Legend


Corps Operated Ramp

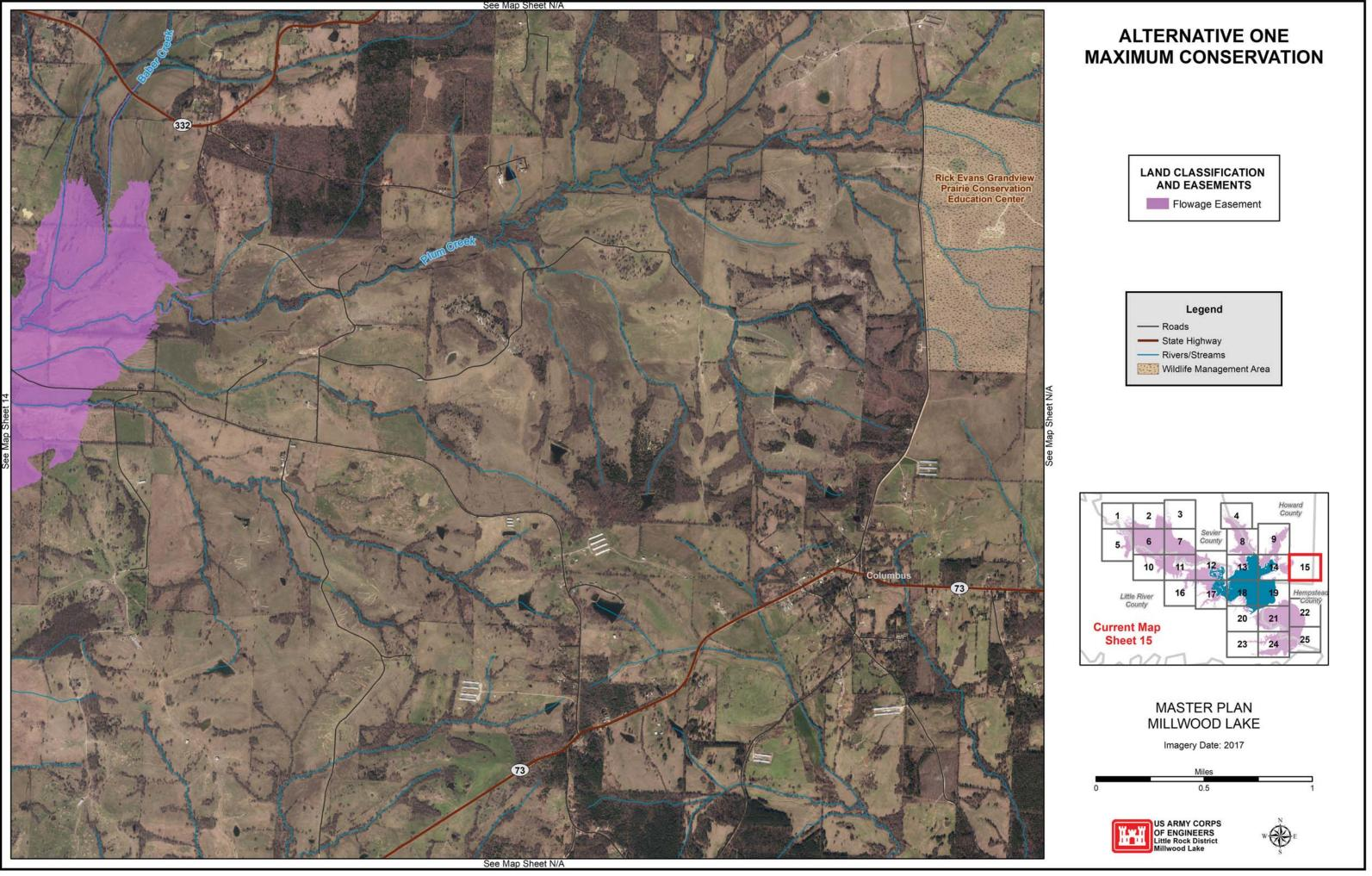
- ••••• Boat Lane —— Roads
- State Highway
- Rivers/Streams
- USACE Boundary

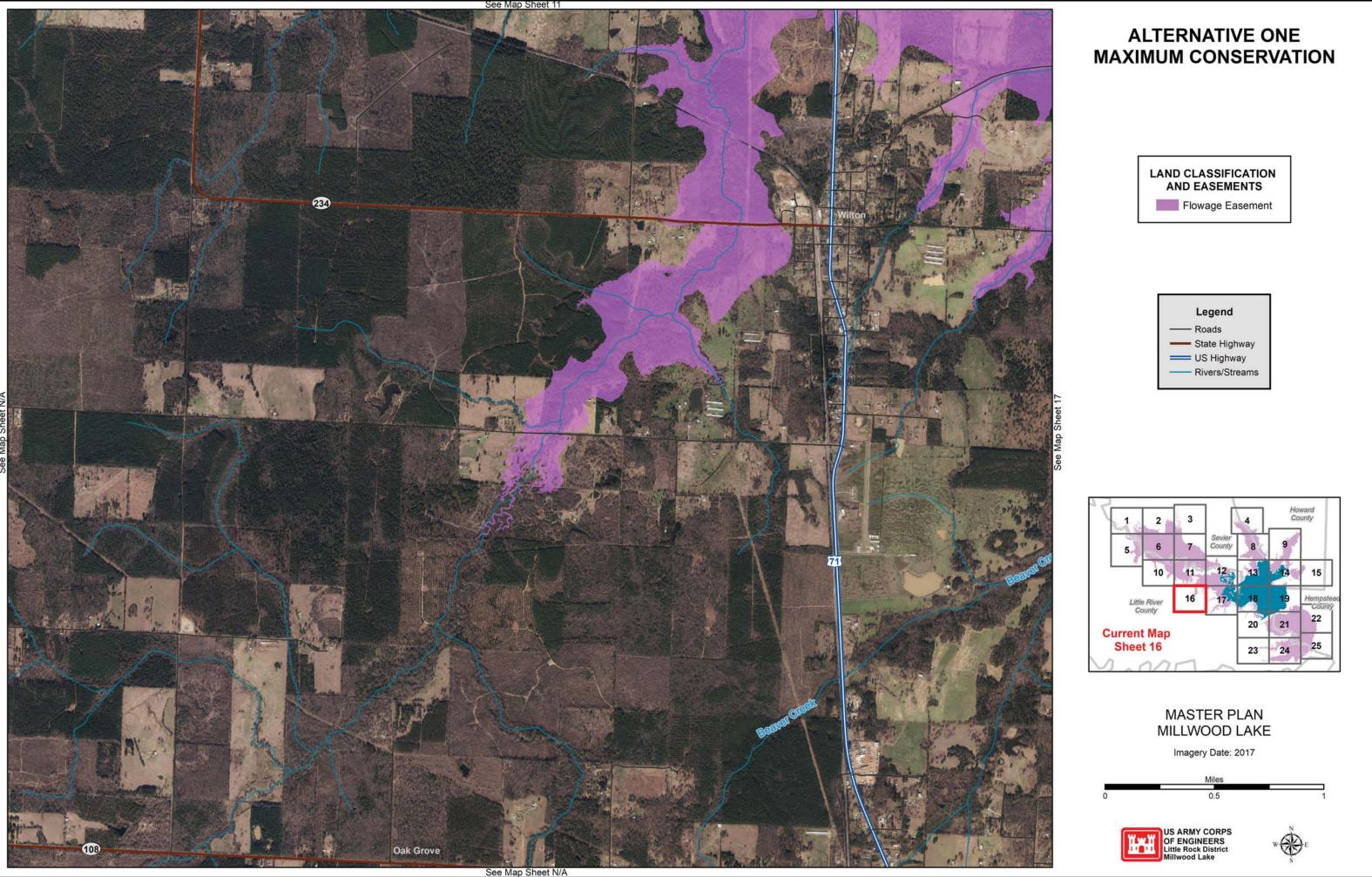


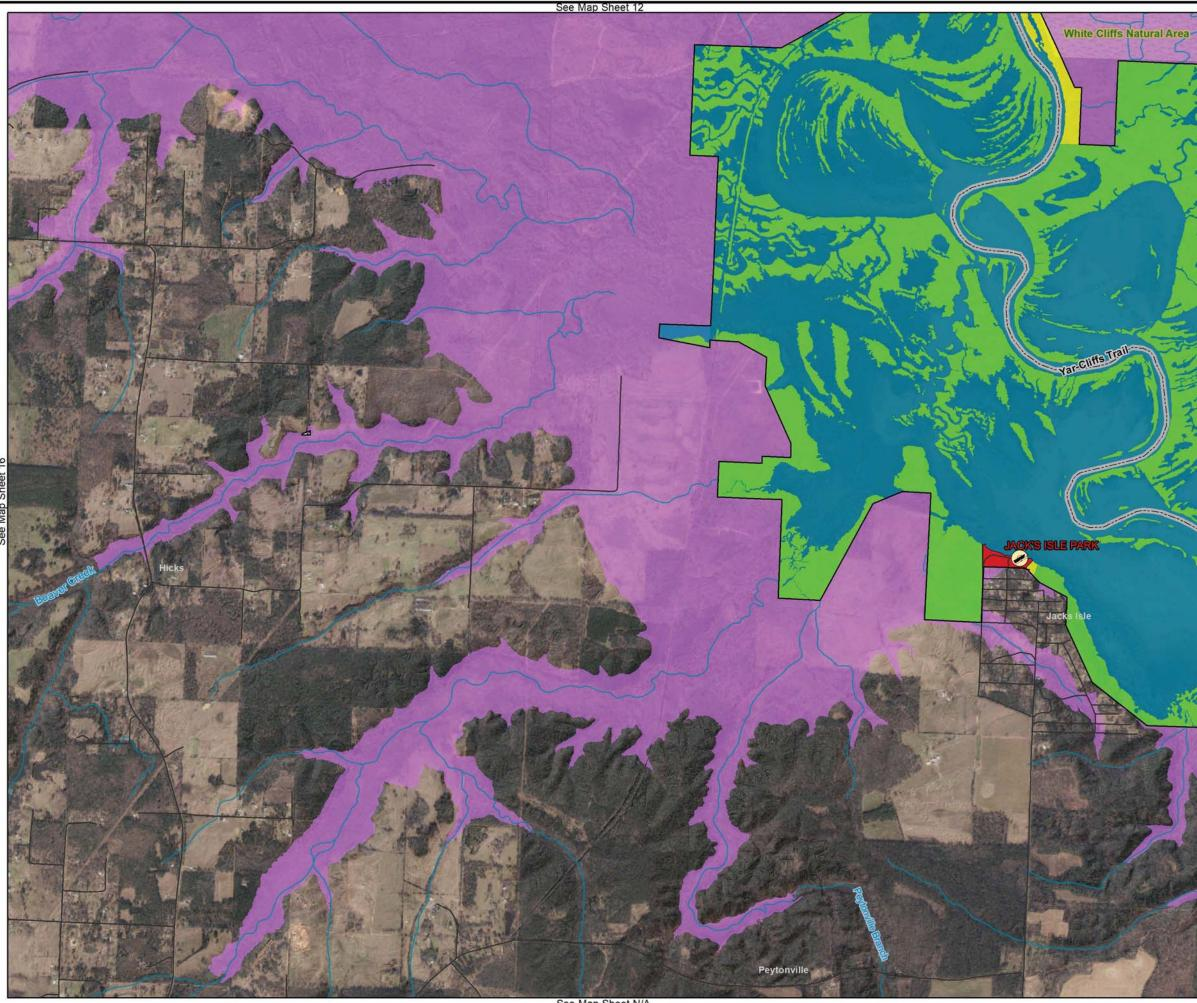
MASTER PLAN MILLWOOD LAKE

Imagery Date: 2017









LAND CLASSIFICATION AND EASEMENTS

Flowage Easement

Land Classification

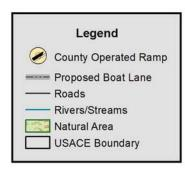
HIGH DENSITY

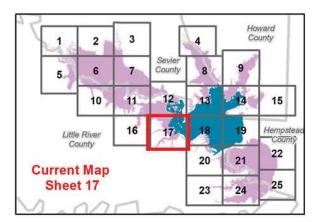
LOW DENSITY

ENVIRONMENTALLY SENSITIVE


PROJECT OPERATIONS

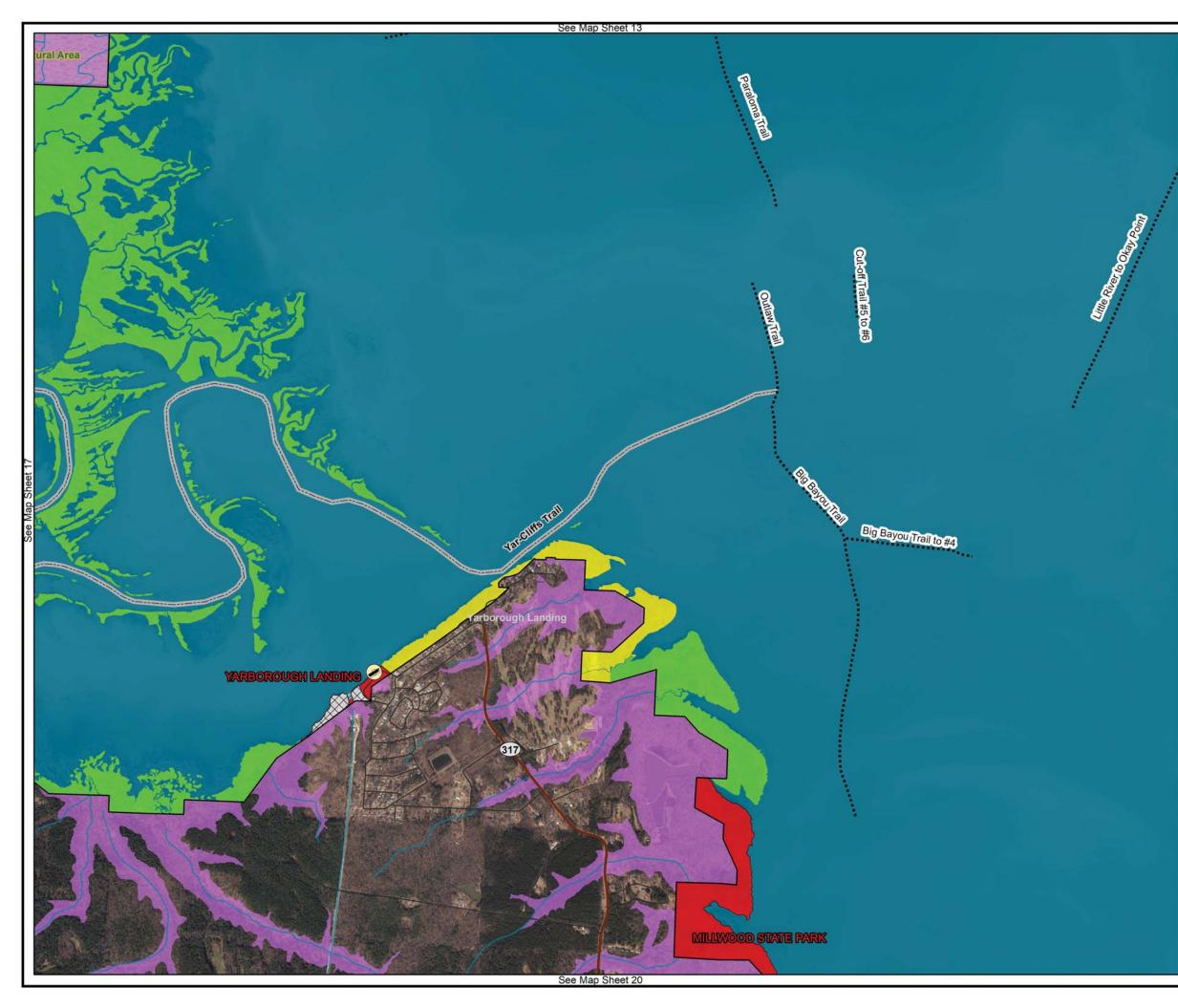
OPEN RECREATION





MASTER PLAN MILLWOOD LAKE





LAND CLASSIFICATION AND EASEMENTS

Flowage Easement

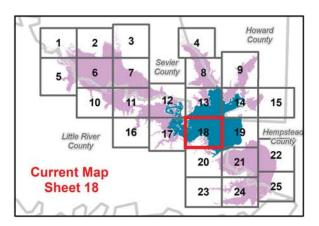
Land Classification

- HIGH DENSITY
- LOW DENSITY
- ENVIRONMENTALLY SENSITIVE
- PROJECT OPERATIONS
- **ZZZ** RESTRICTED
- OPEN RECREATION

Legend


County Operated Ramp

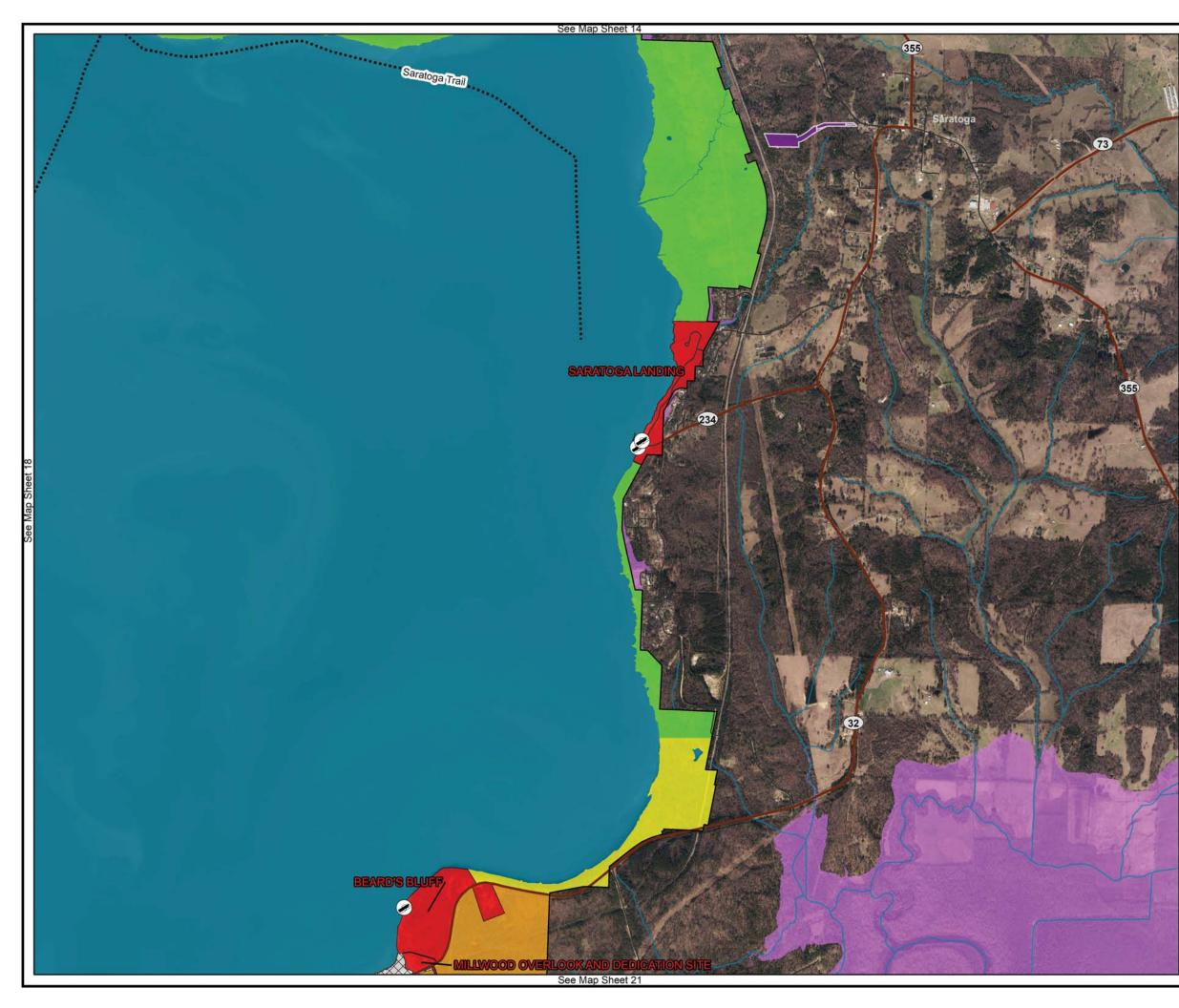
Boat Lane
 Proposed Boat Lane
 Roads
 State Highway
 Rivers/Streams
 Natural Area
 USACE Boundary



MASTER PLAN MILLWOOD LAKE

Imagery Date: 2017





LAND CLASSIFICATION AND EASEMENTS

Flowage Easement

Operation Easement

Land Classification

HIGH DENSITY

LOW DENSITY

WILDLIFE MANAGEMENT

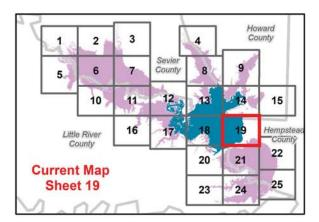
ENVIRONMENTALLY SENSITIVE

PROJECT OPERATIONS

OPEN RECREATION


Legend

Corps Operated Ramp
 Boat Lane
 Roads
 State Highway
 Rivers/Streams
 USACE Boundary

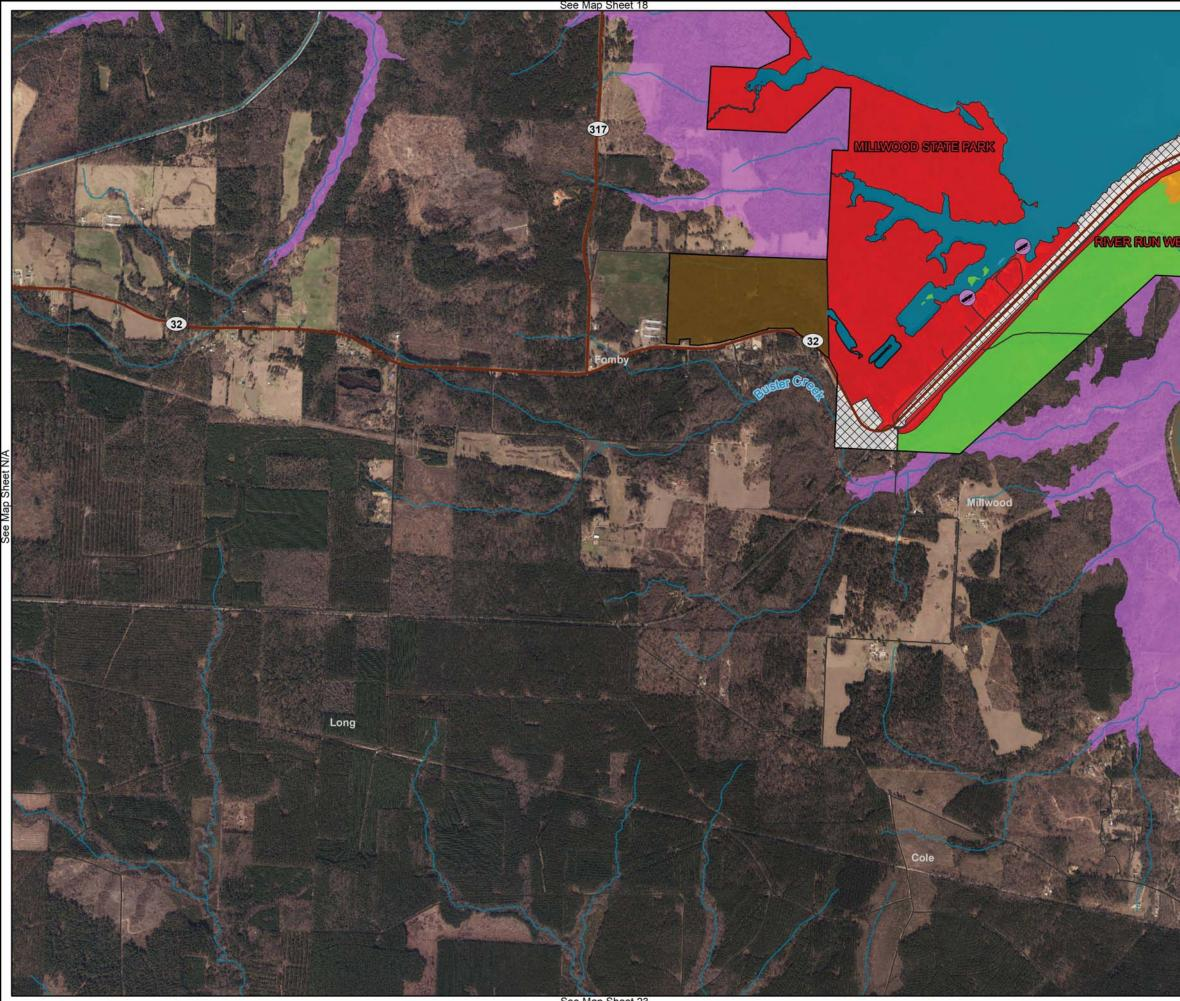


MASTER PLAN MILLWOOD LAKE

Imagery Date: 2017



See Map Sheet N/A



LAND CLASSIFICATION AND EASEMENTS

Flowage Easement

Land Classification

HIGH DENSITY

WILDLIFE MANAGEMENT

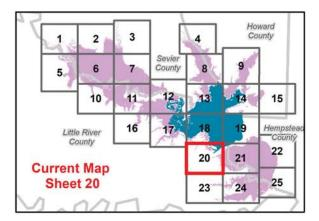
VEGETATIVE MANAGEMENT

ENVIRONMENTALLY SENSITIVE


ROJECT OPERATIONS

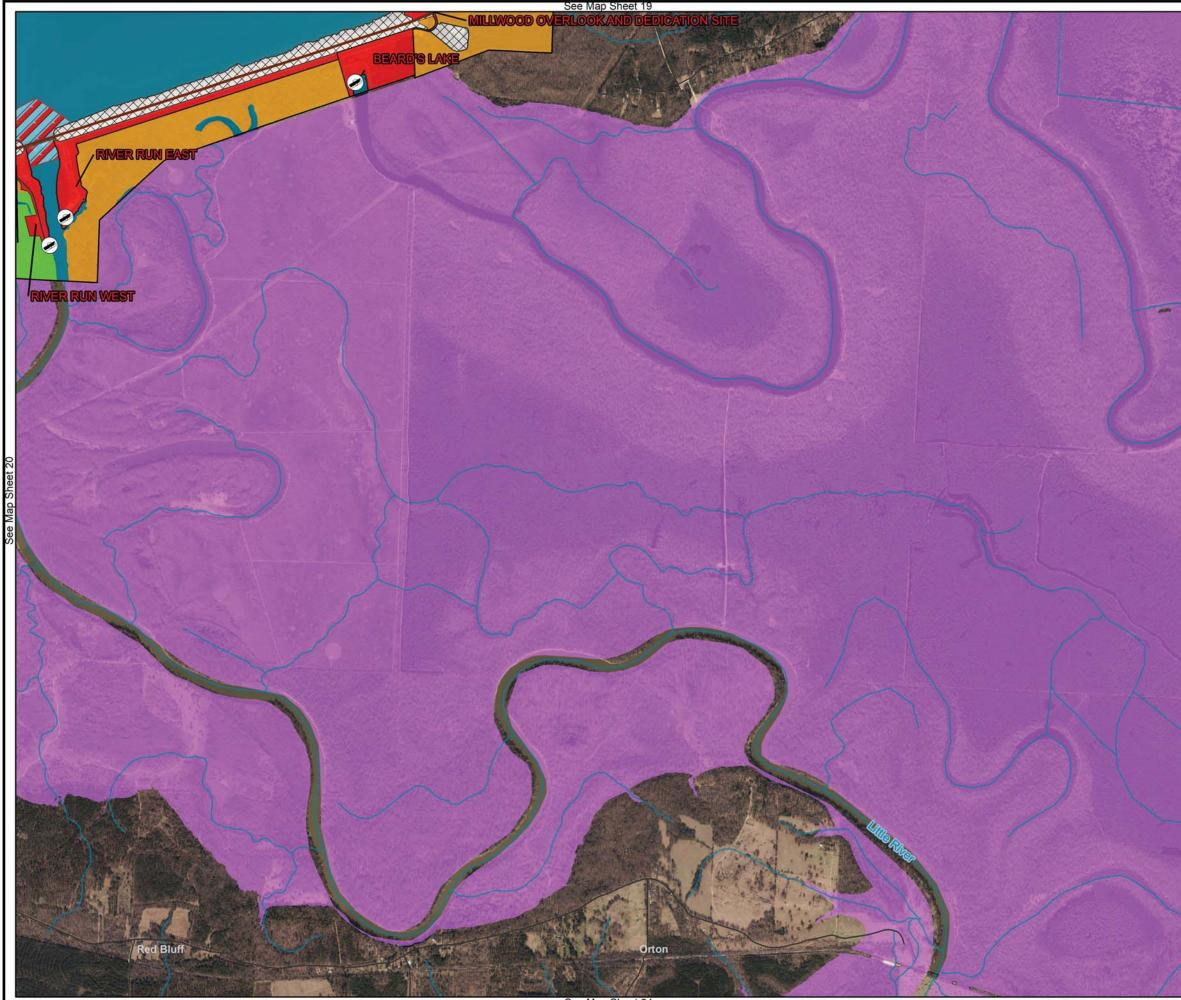
- **ZZZ** RESTRICTED
- OPEN RECREATION





MASTER PLAN MILLWOOD LAKE





LAND CLASSIFICATION AND EASEMENTS

Flowage Easement

Land Classification

HIGH DENSITY
WILDLIFE MANAGEMENT
ENVIRONMENTALLY SENSITIVE

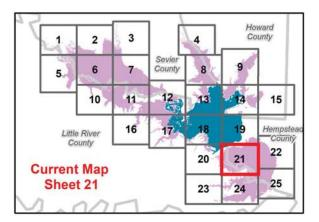
PROJECT OPERATIONS

ZZZ RESTRICTED

OPEN RECREATION


Legend

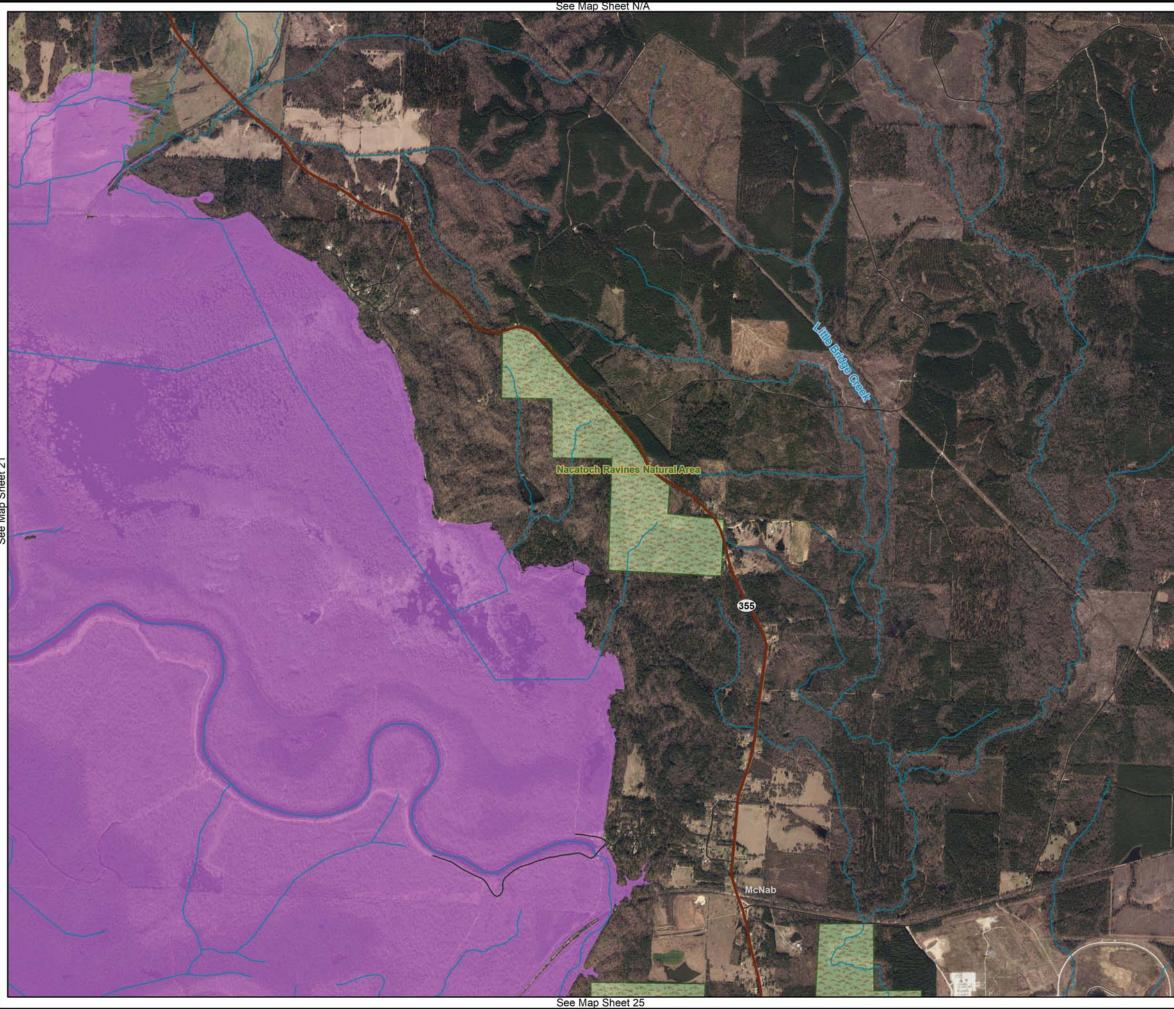
| Ø | Corps Operated Ramp |
|---|--------------------------|
| | Roads |
| - | State Highway |
| | Rivers/Streams |
| | Wildlife Management Area |
| | USACE Boundary |
| | |

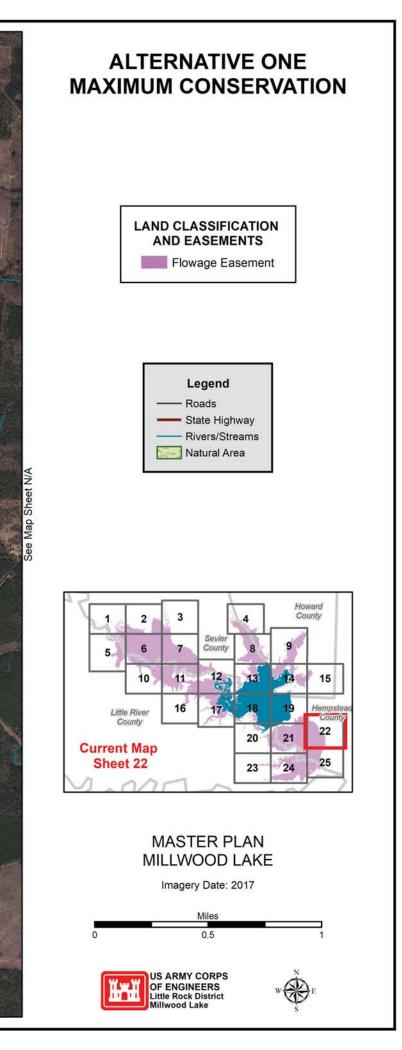


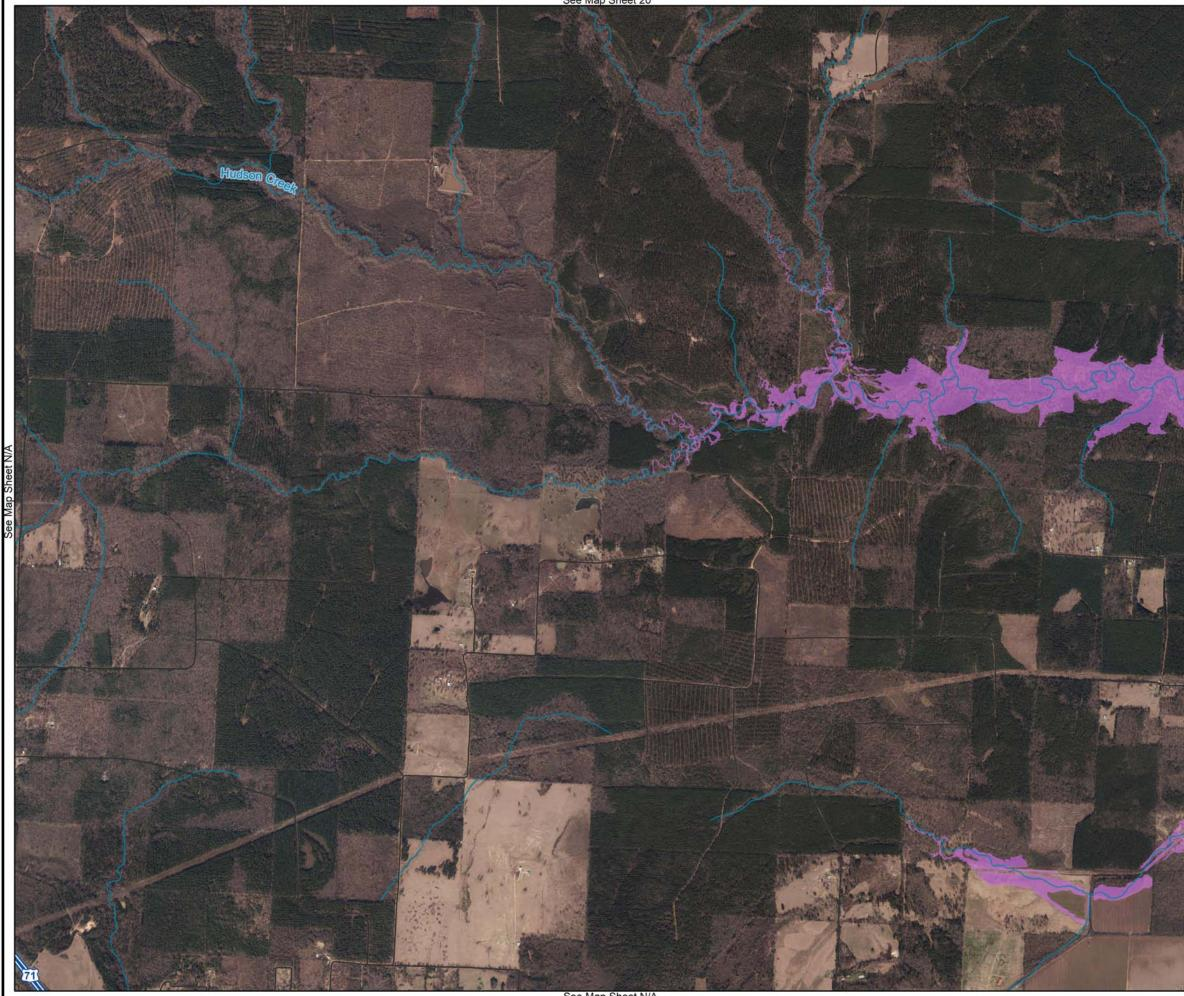
MASTER PLAN MILLWOOD LAKE

Imagery Date: 2017

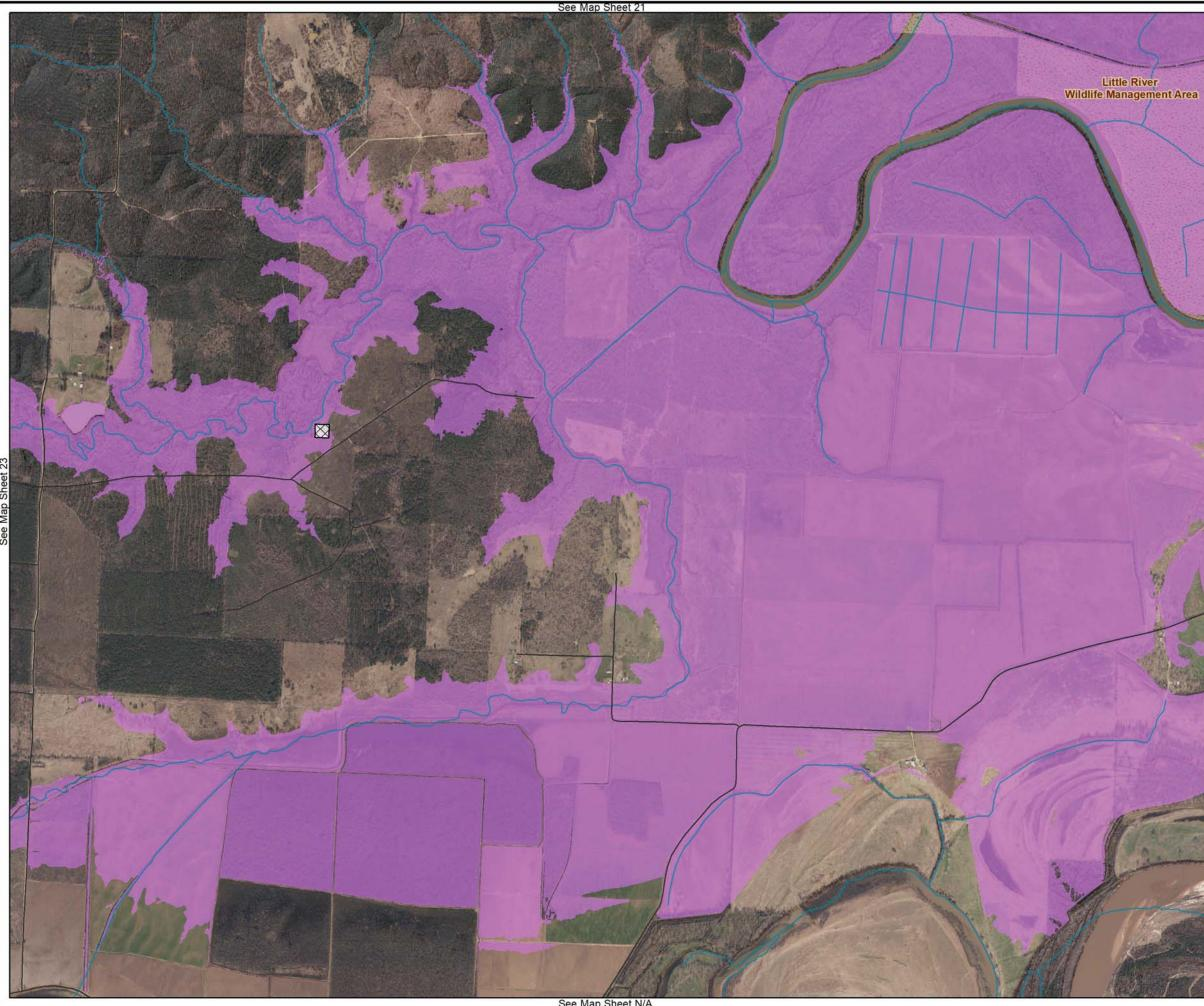












See Map Sheet N/A

ALTERNATIVE ONE MAXIMUM CONSERVATION

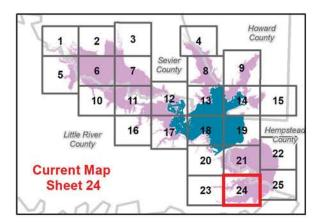
LAND CLASSIFICATION AND EASEMENTS

Flowage Easement


Land Classification

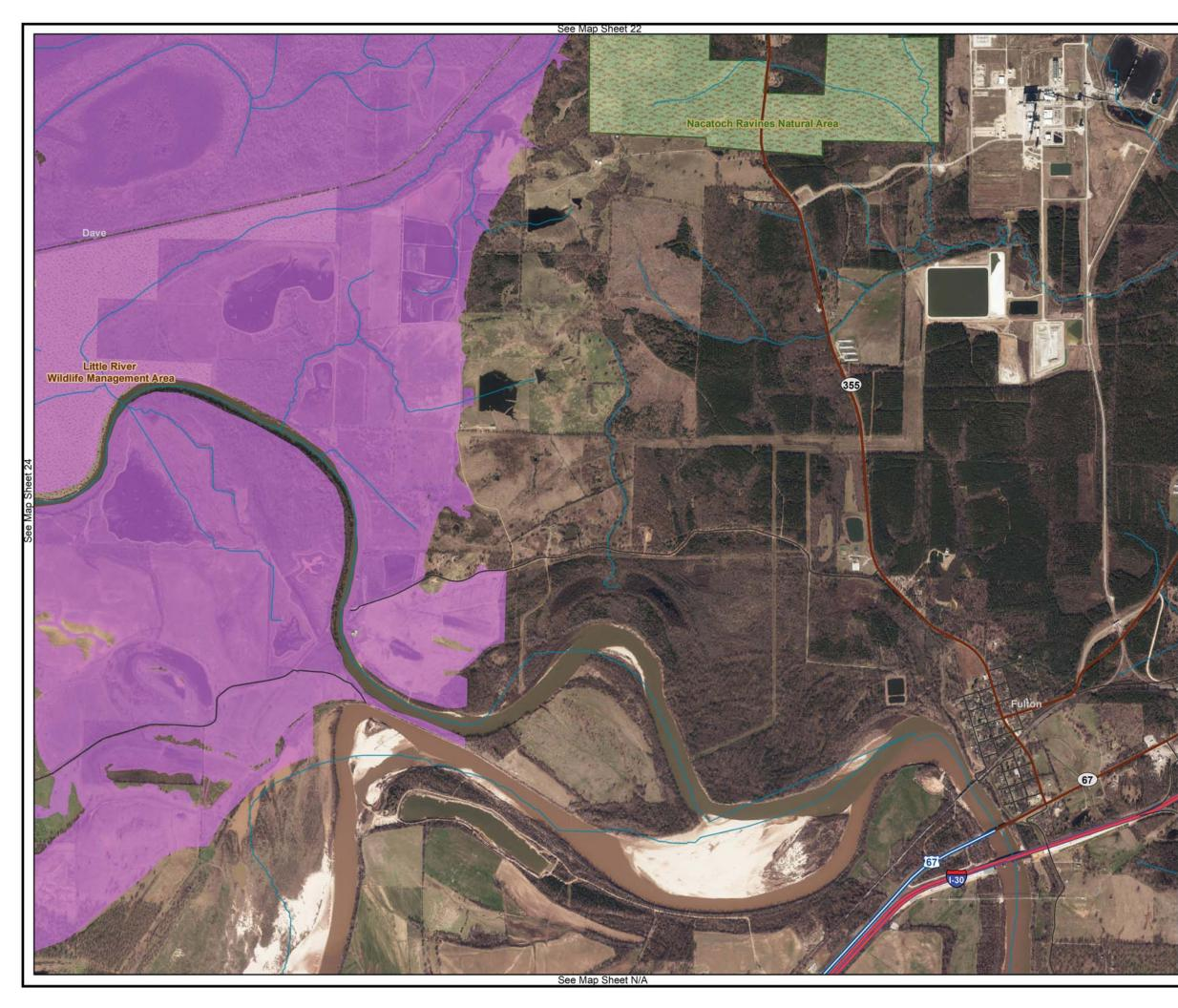
PROJECT OPERATIONS





MASTER PLAN MILLWOOD LAKE

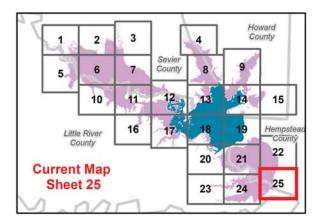




LAND CLASSIFICATION AND EASEMENTS


Flowage Easement



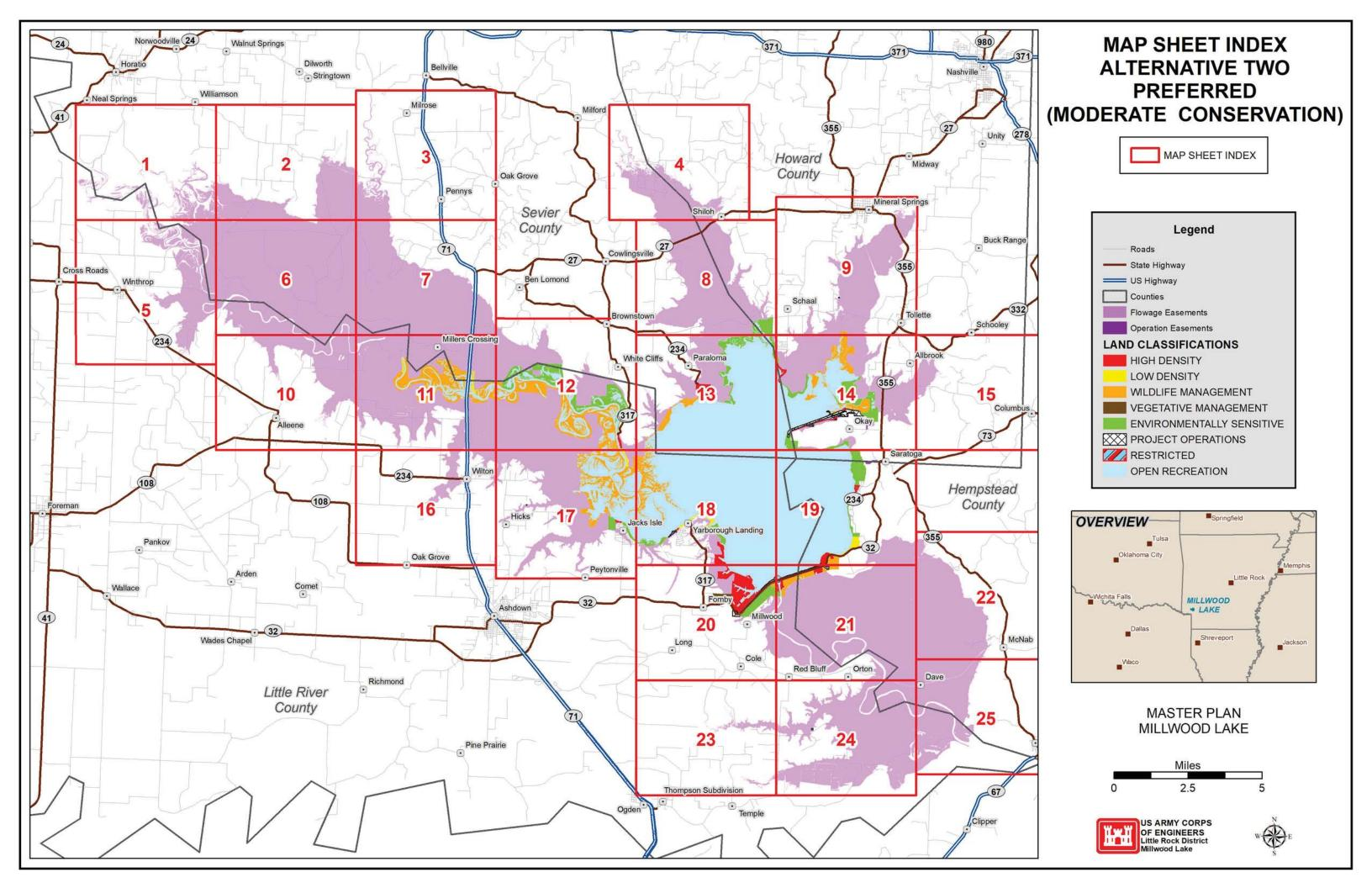


MASTER PLAN MILLWOOD LAKE

Imagery Date: 2017



see Map Sheet N/A

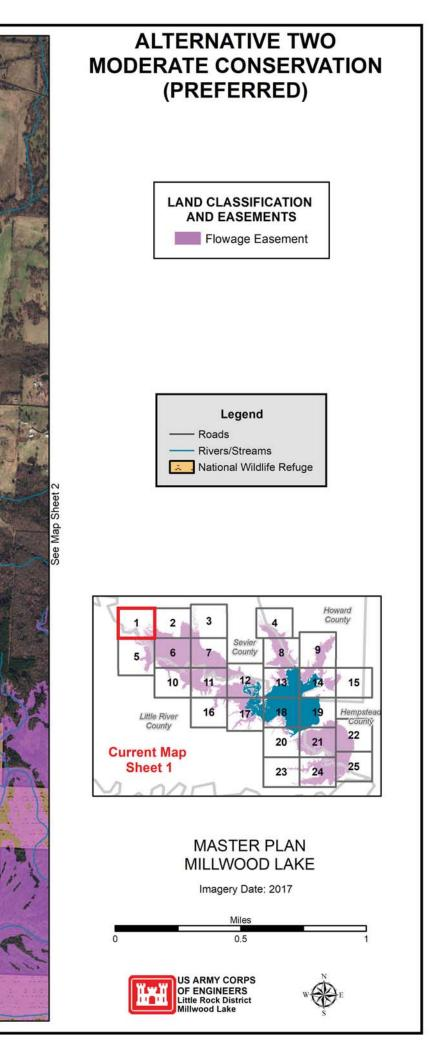


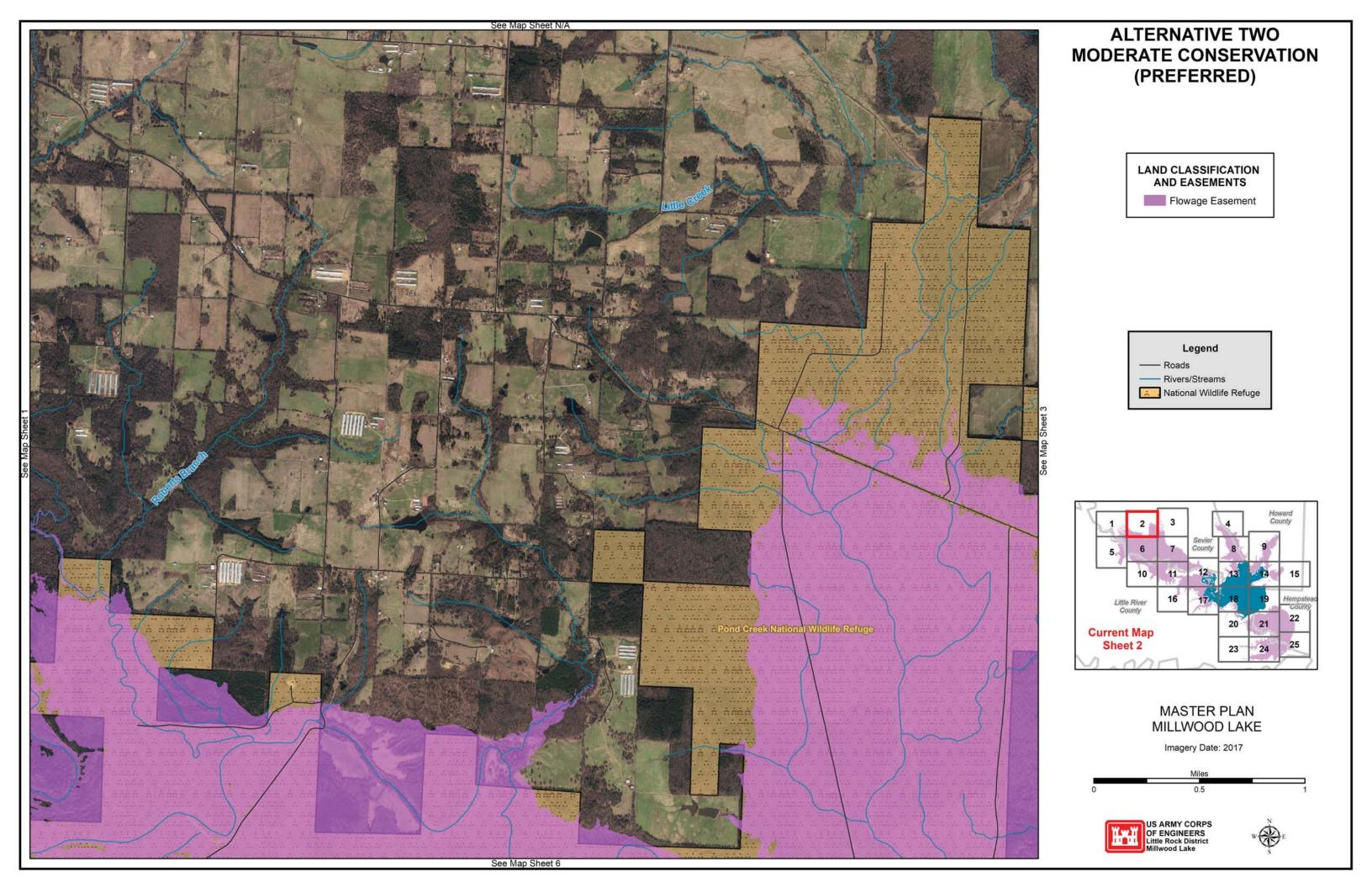
ee Map Sheet N/A

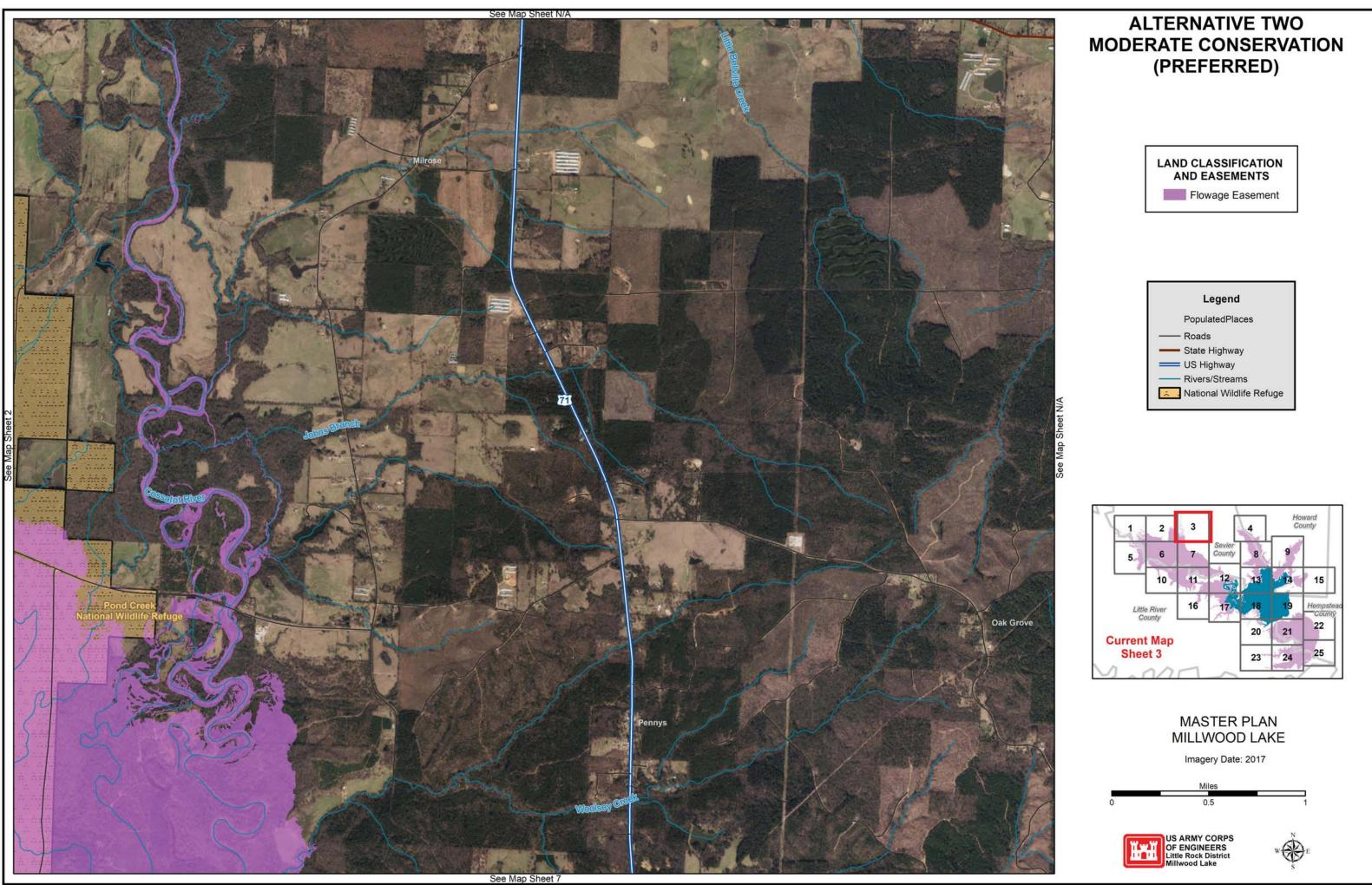
vildlife Refuge

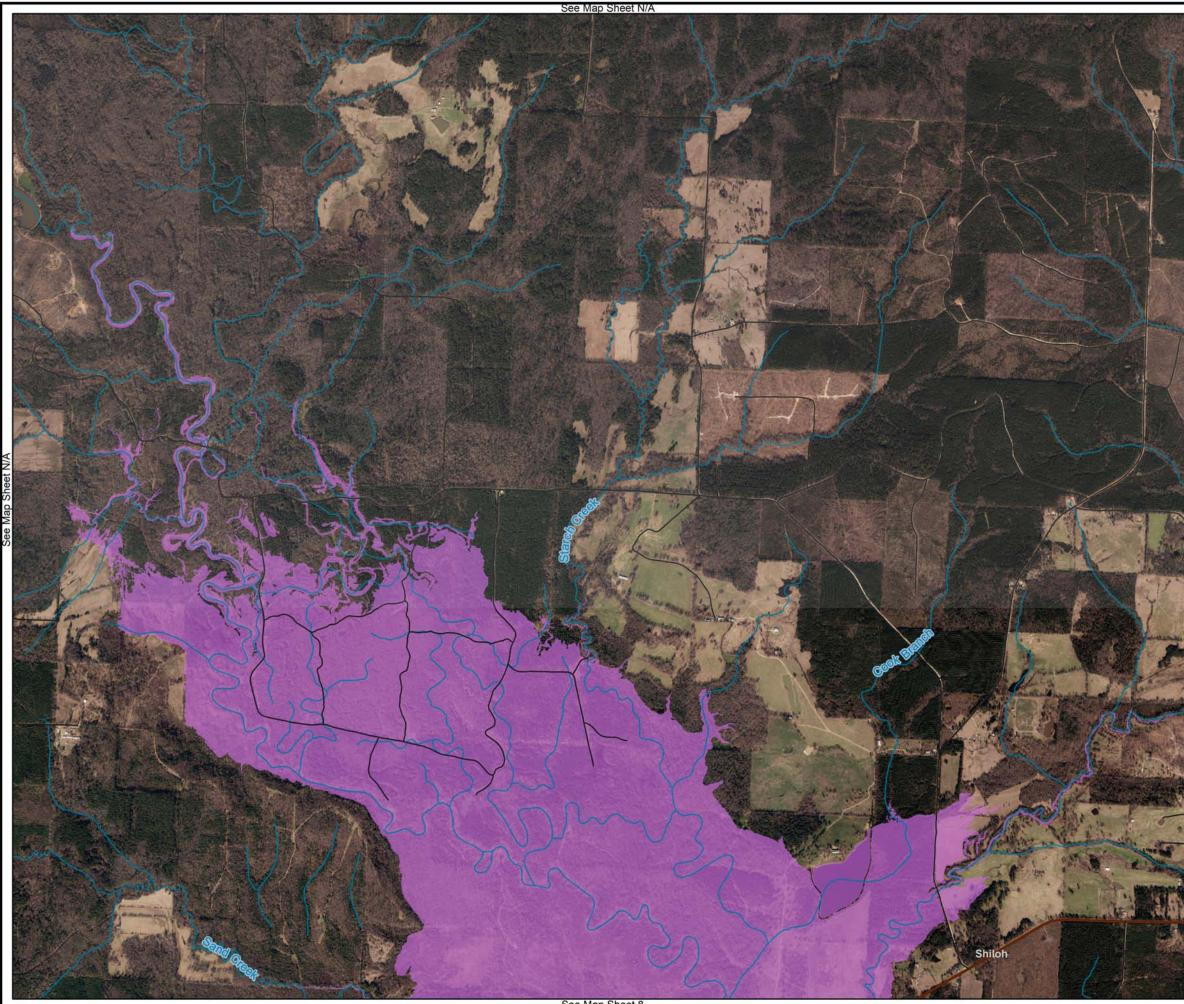


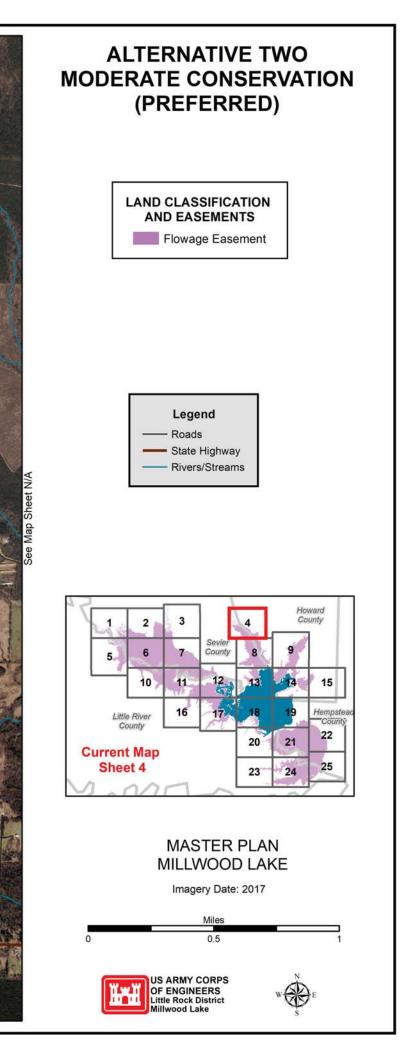


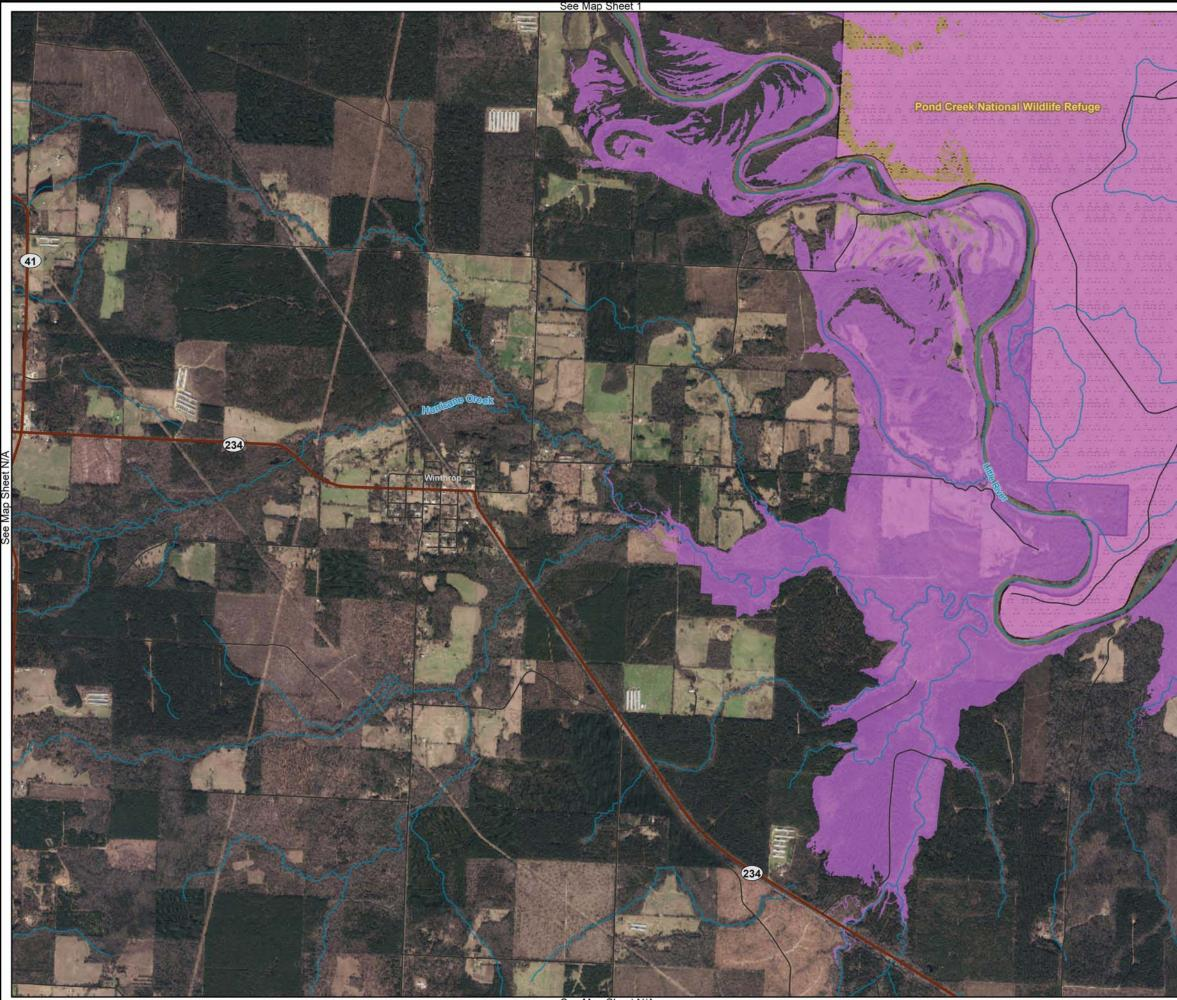


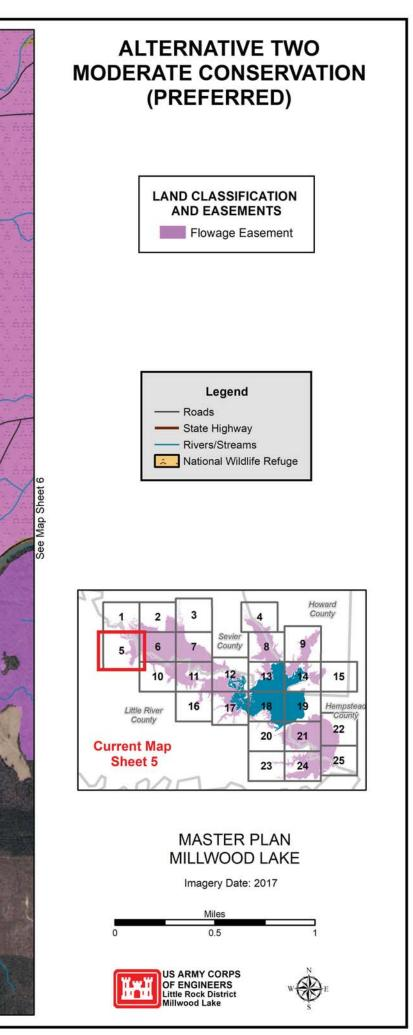


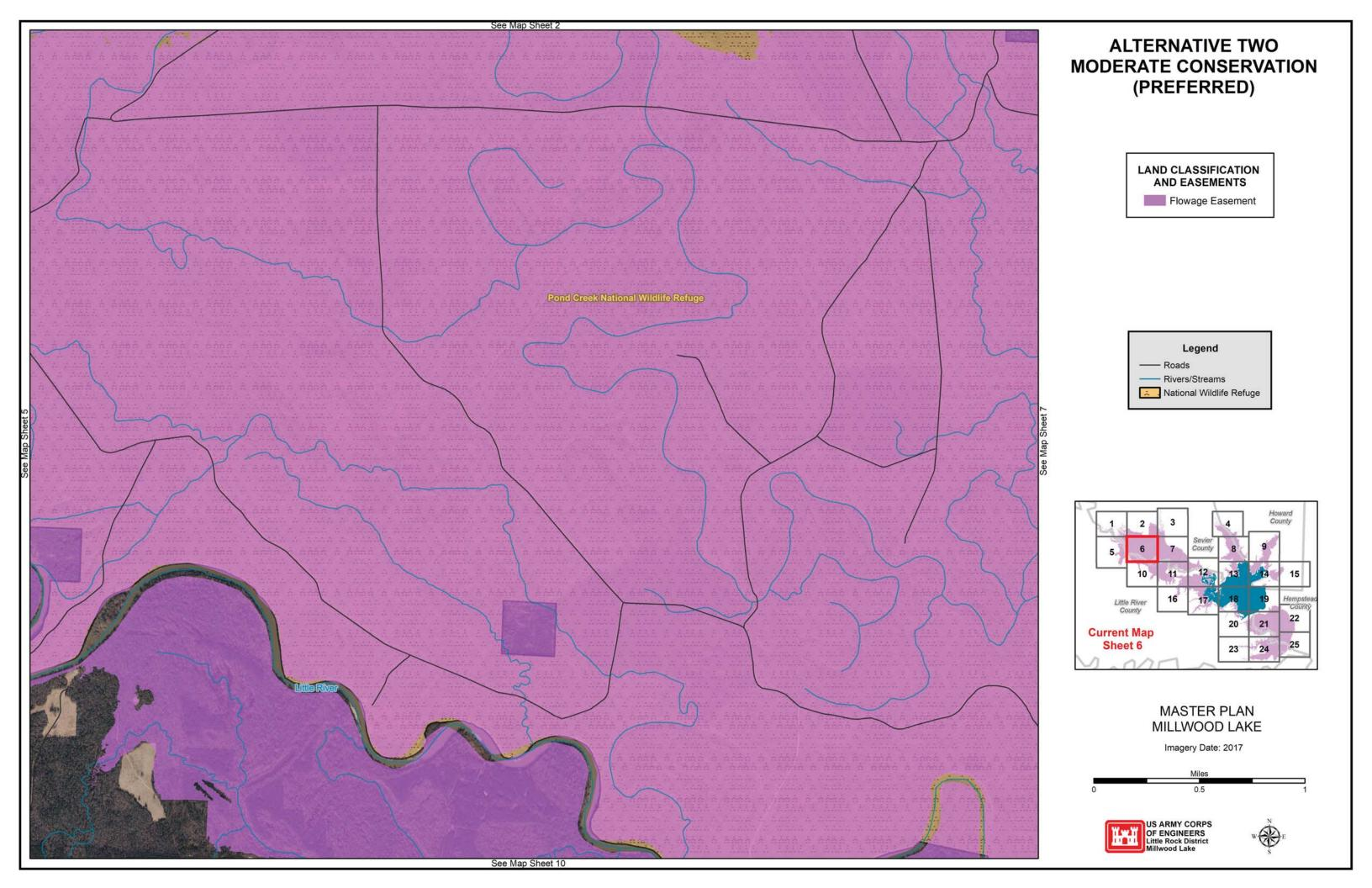


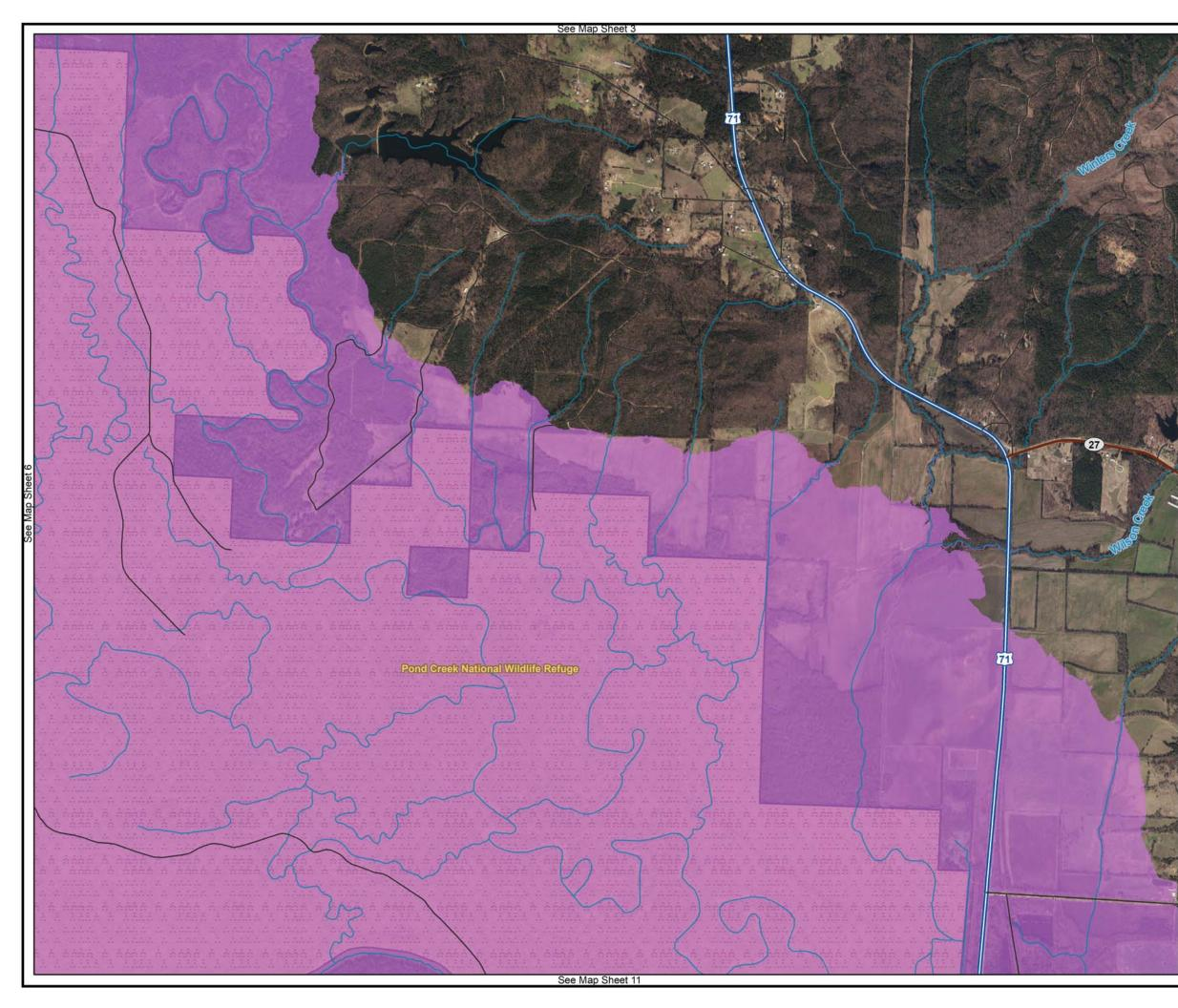


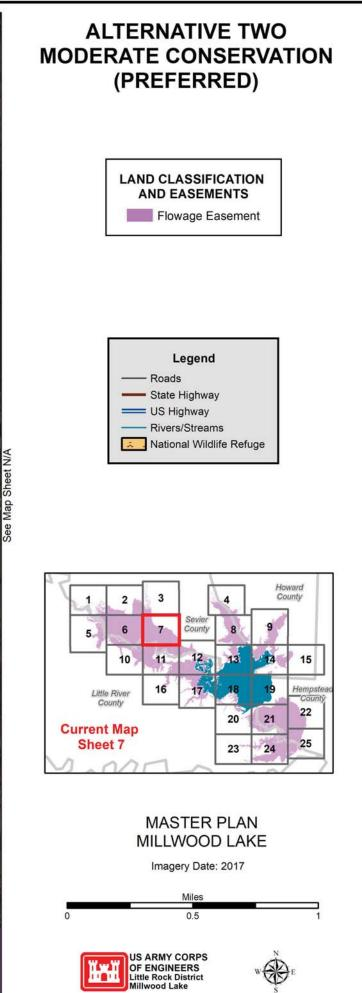















ALTERNATIVE TWO **MODERATE CONSERVATION** (PREFERRED)

LAND CLASSIFICATION AND EASEMENTS

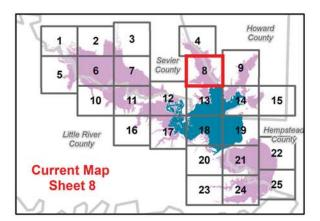
Flowage Easement

Land Classification


ENVIRONMENTALLY SENSITIVE

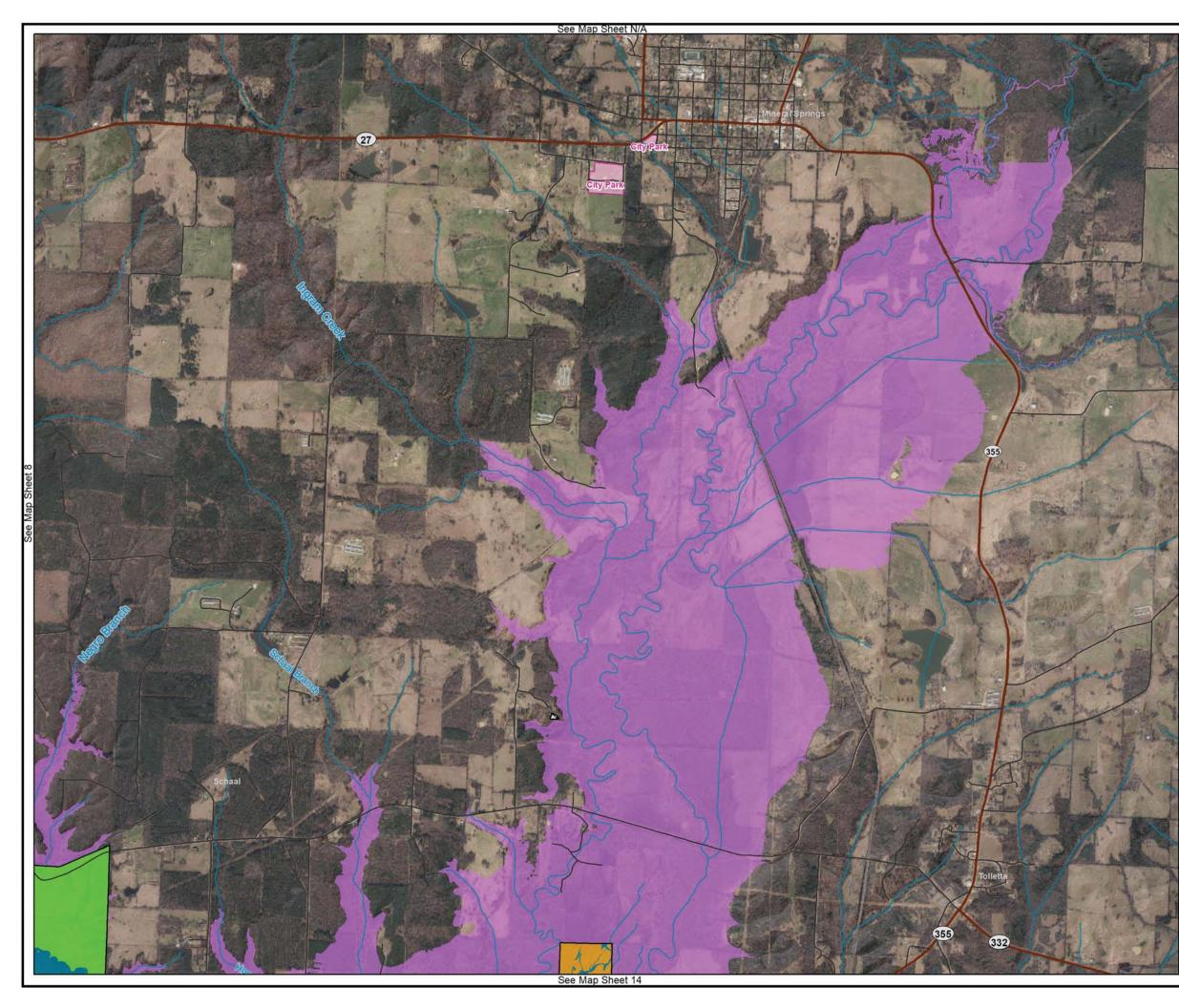
OPEN RECREATION





MASTER PLAN MILLWOOD LAKE





LAND CLASSIFICATION AND EASEMENTS

Flowage Easement

Land Classification

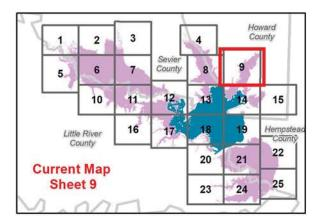
WILDLIFE MANAGEMENT

ENVIRONMENTALLY SENSITIVE

PROJECT OPERATIONS


OPEN RECREATION



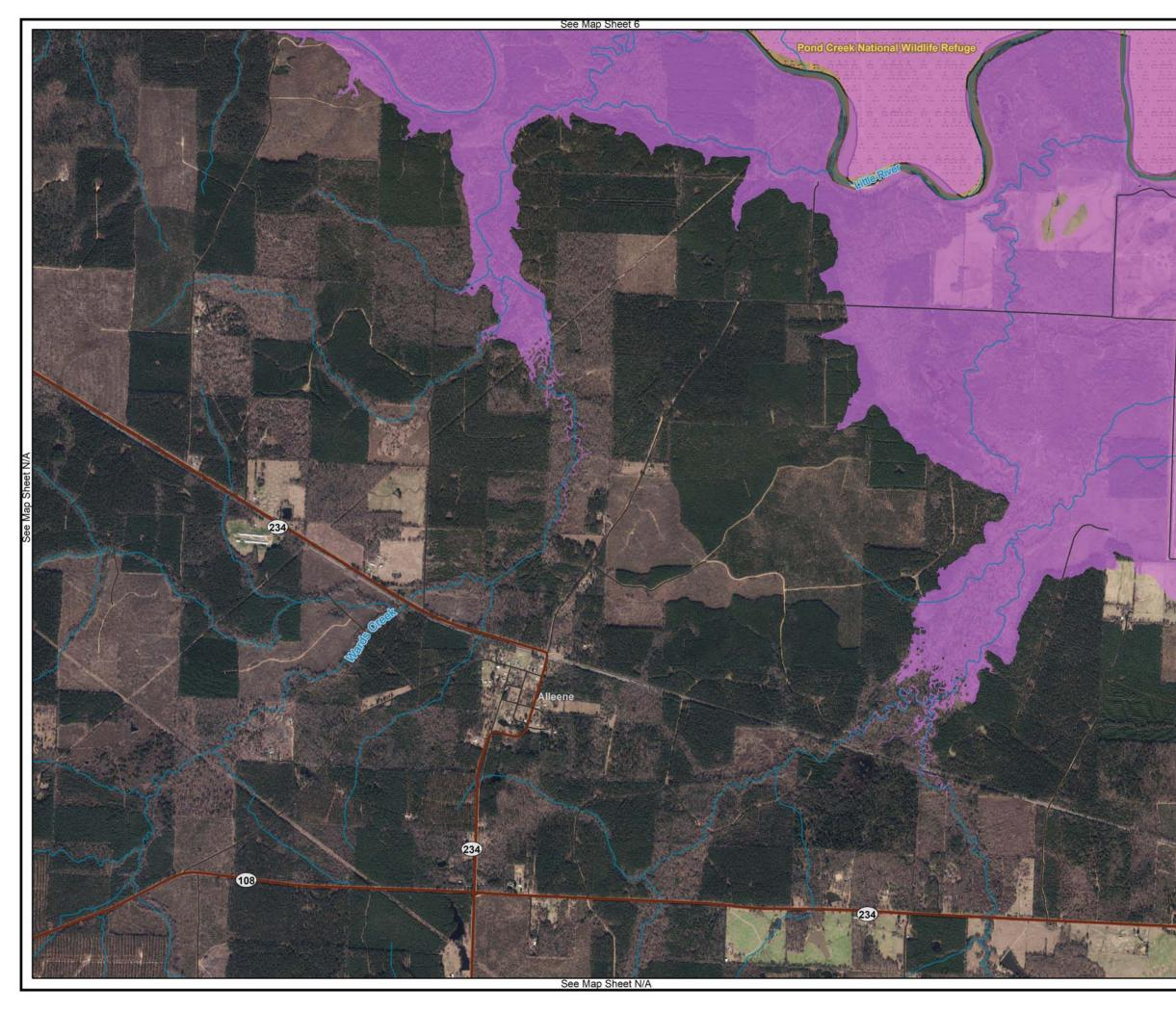


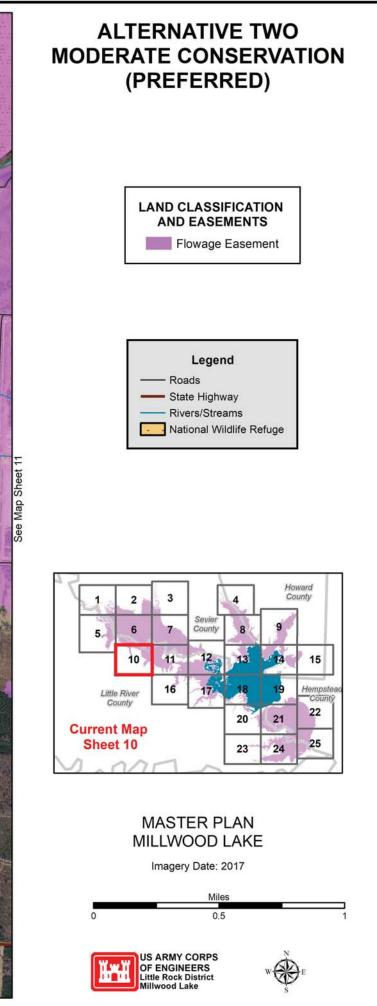
MASTER PLAN MILLWOOD LAKE

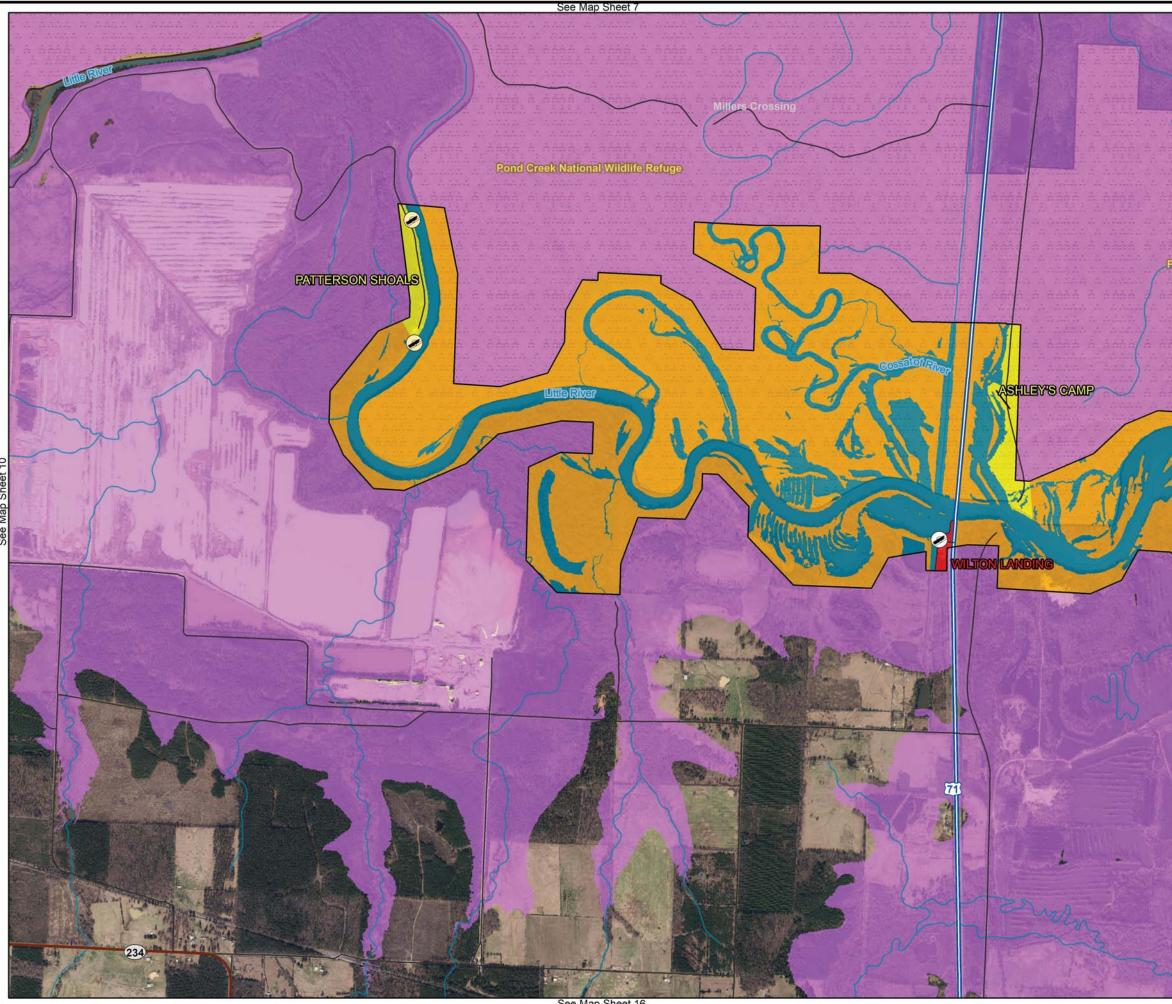
Imagery Date: 2017



see Map Sheet N/A





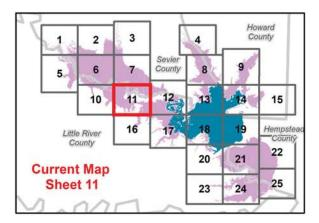


See Map Sheet 16


ALTERNATIVE TWO MODERATE CONSERVATION (PREFERRED)

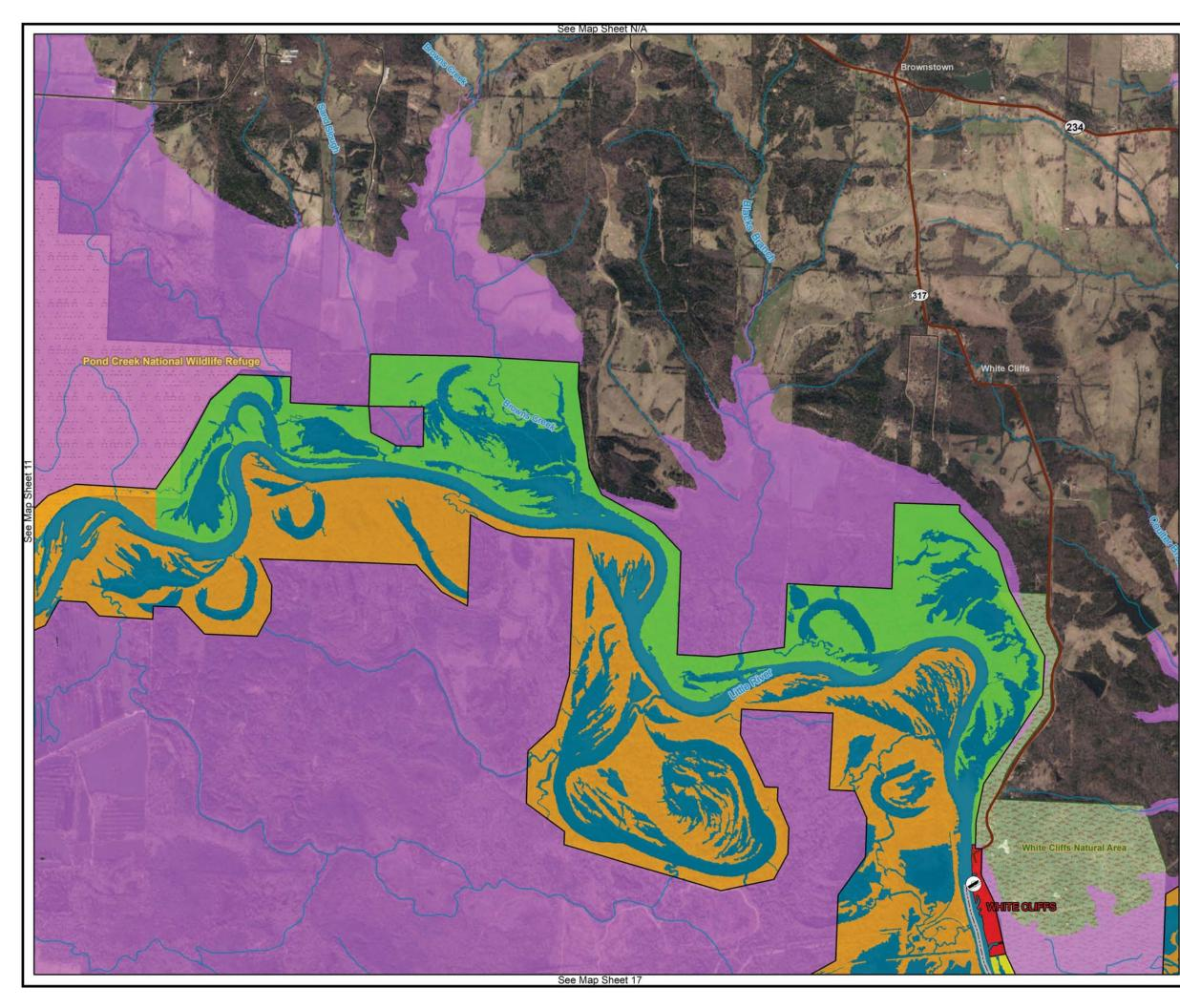






MASTER PLAN MILLWOOD LAKE





LAND CLASSIFICATION AND EASEMENTS

Flowage Easement

Land Classification

HIGH DENSITY

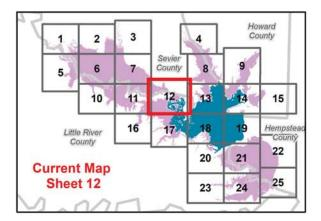
LOW DENSITY

WILDLIFE MANAGEMENT

ENVIRONMENTALLY SENSITIVE


OPEN RECREATION



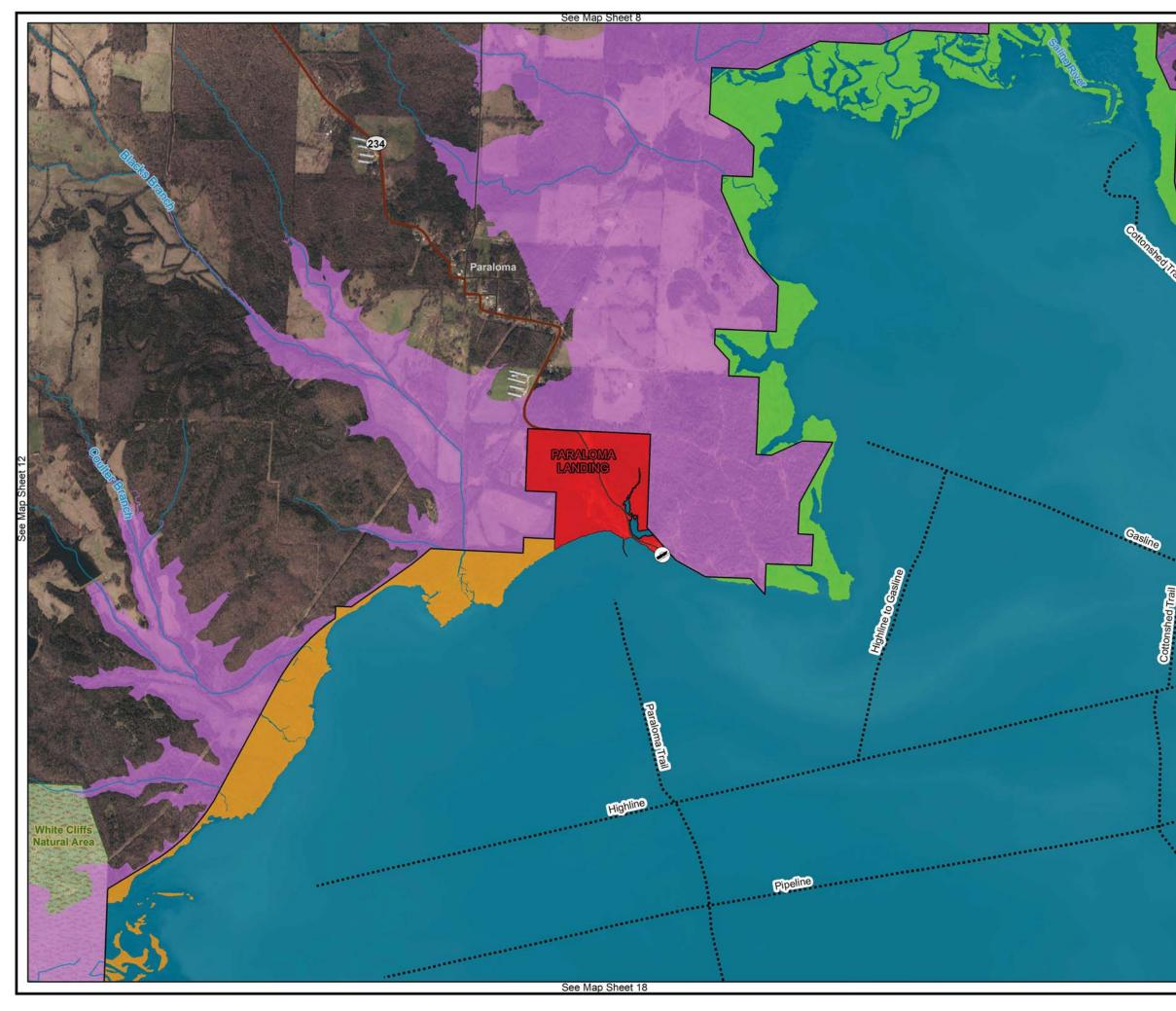


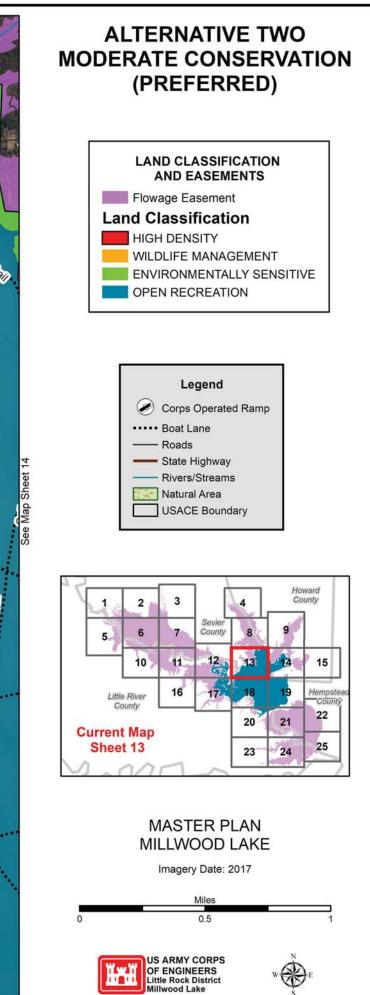
MASTER PLAN MILLWOOD LAKE

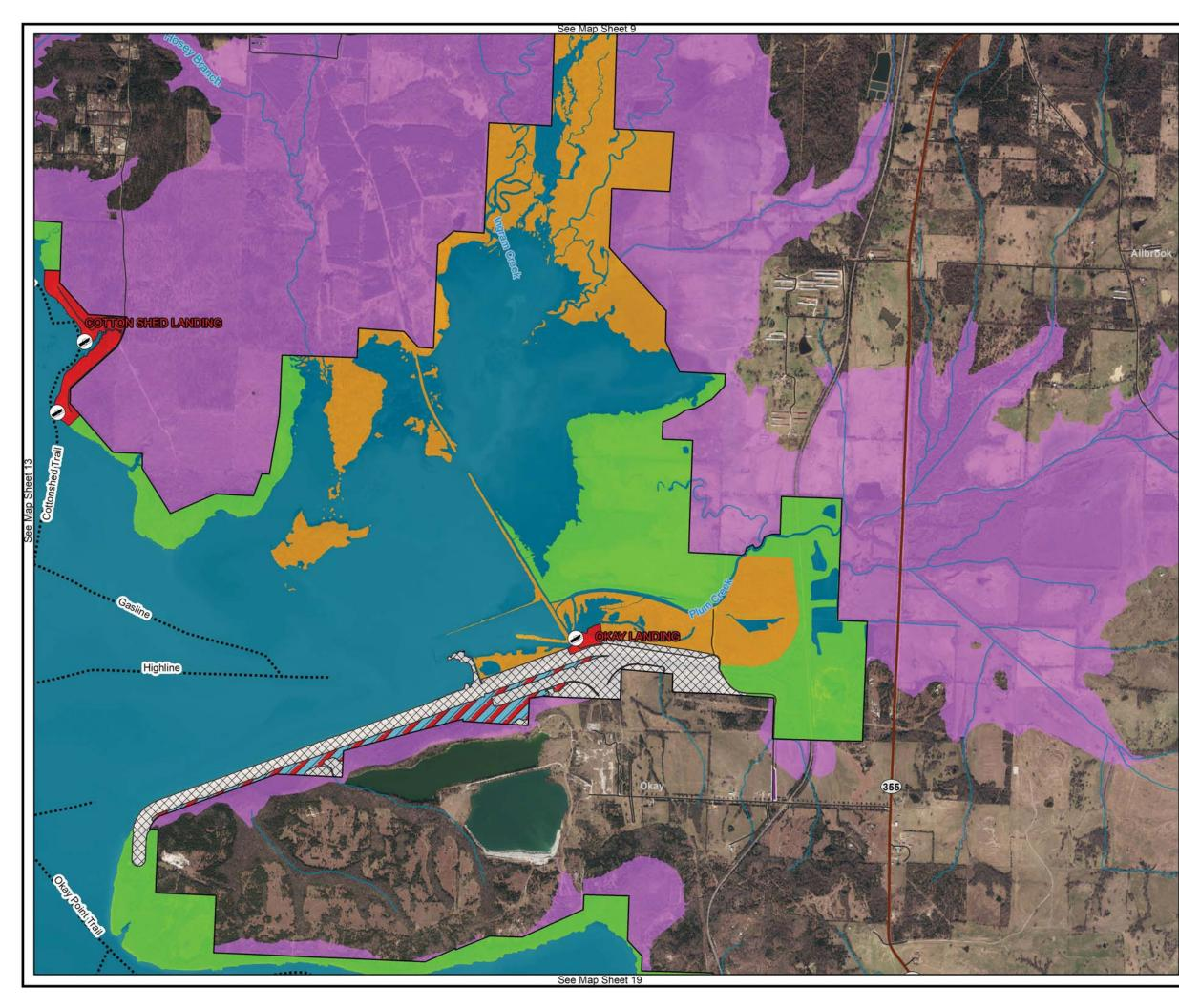
Imagery Date: 2017



se Map Sheet 13







LAND CLASSIFICATION AND EASEMENTS

Operation Easement

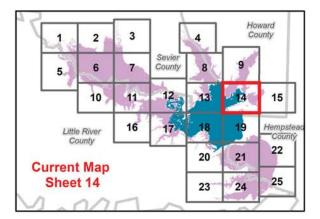
Land Classification

HIGH DENSITY WILDLIFE MANAGEMENT ENVIRONMENTALLY SENSITIVE PROJECT OPERATIONS RESTRICTED

OPEN RECREATION


Legend



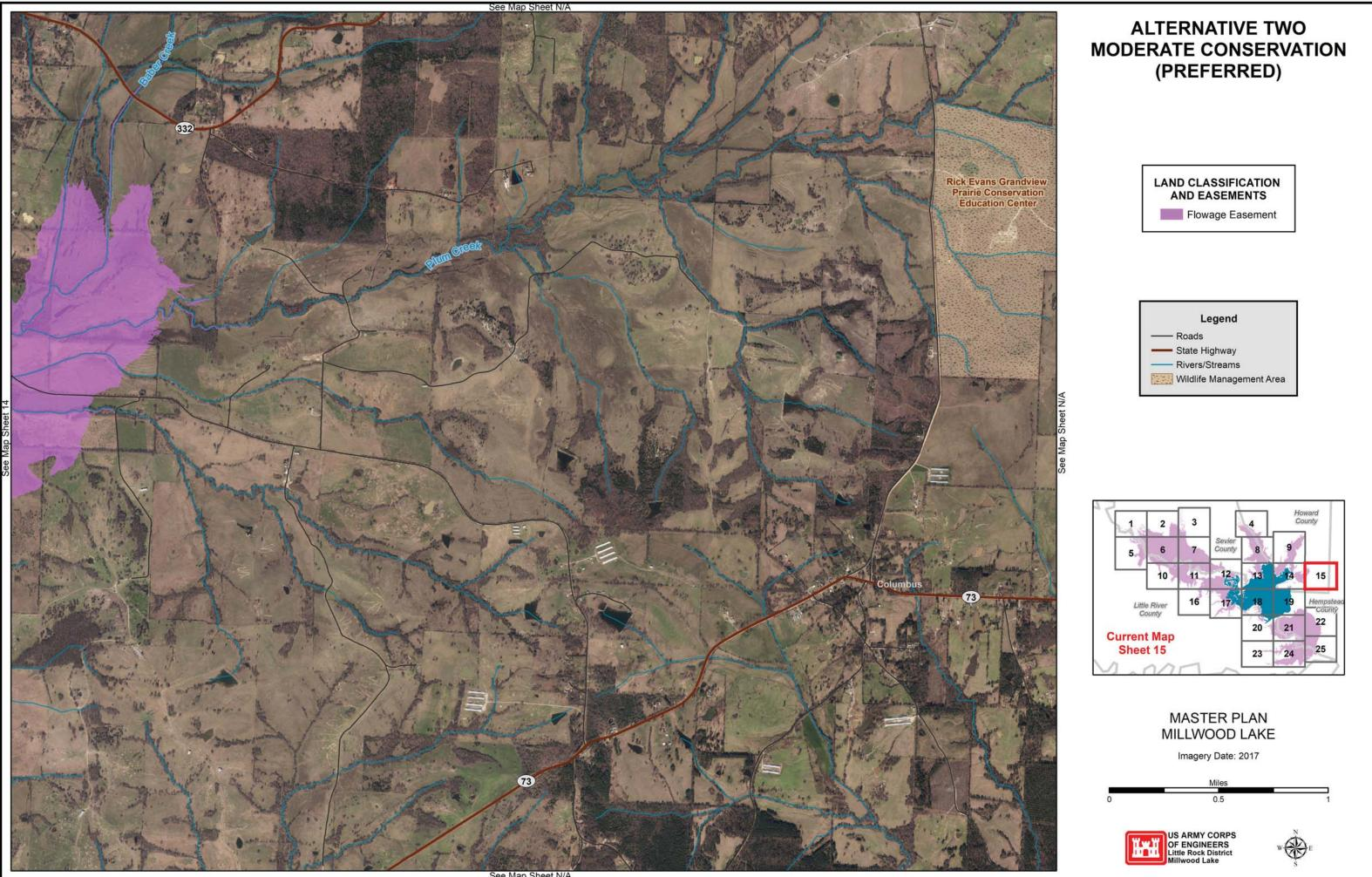


MASTER PLAN MILLWOOD LAKE

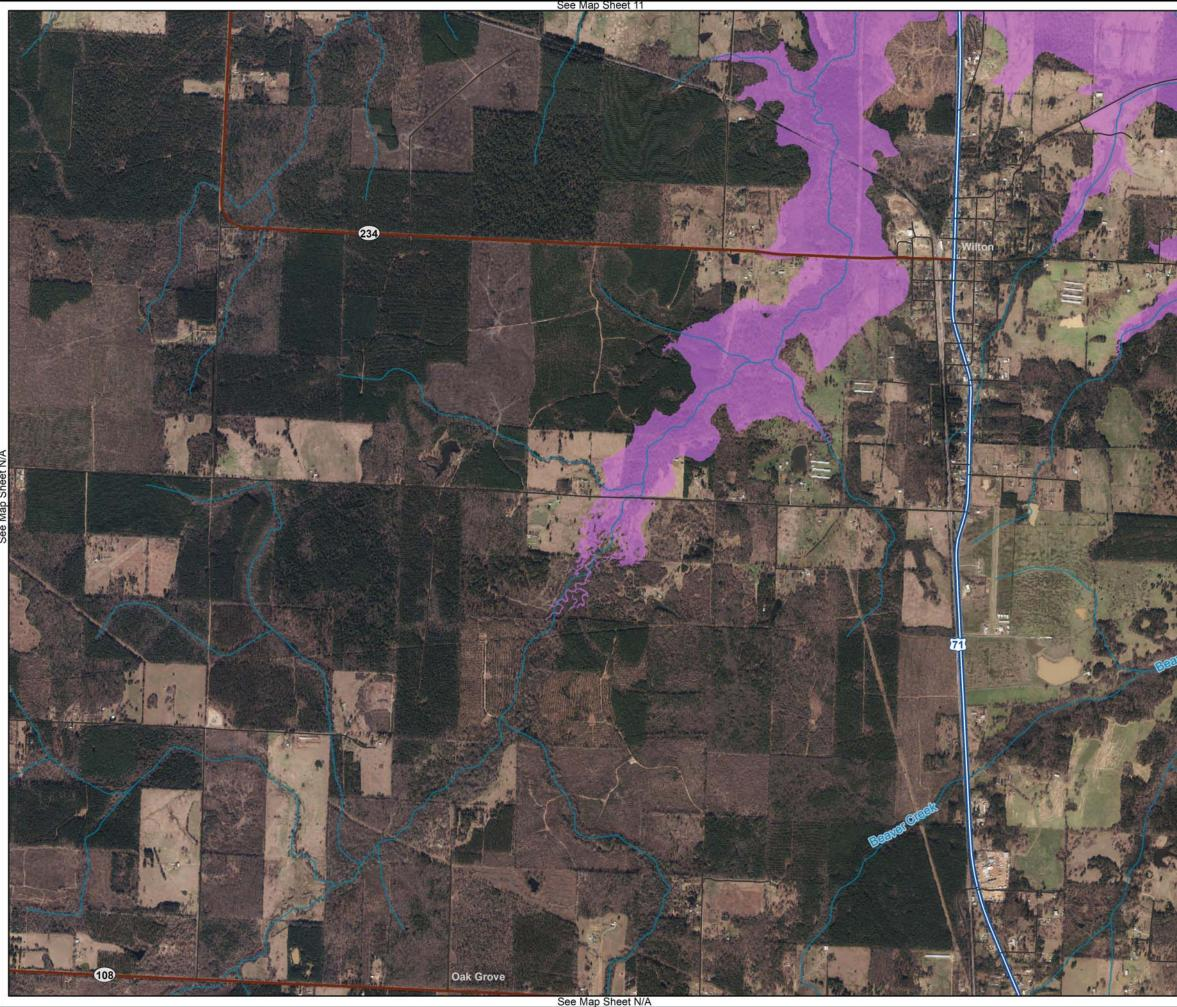
Imagery Date: 2017

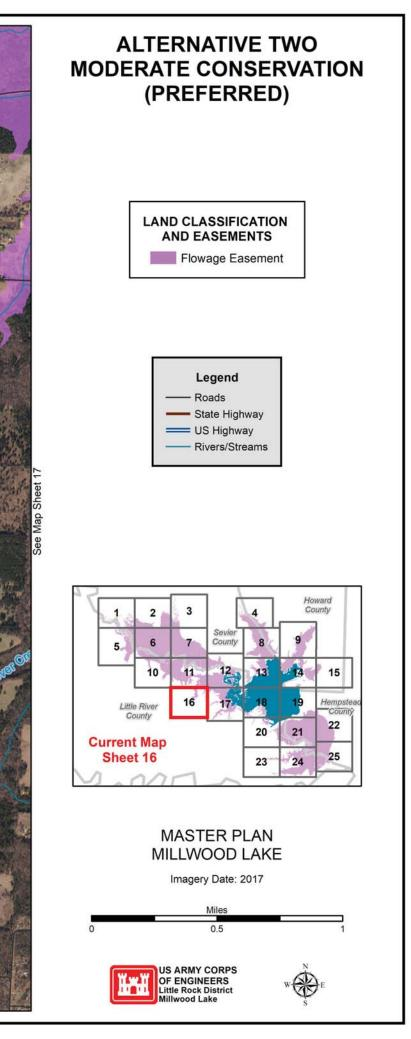


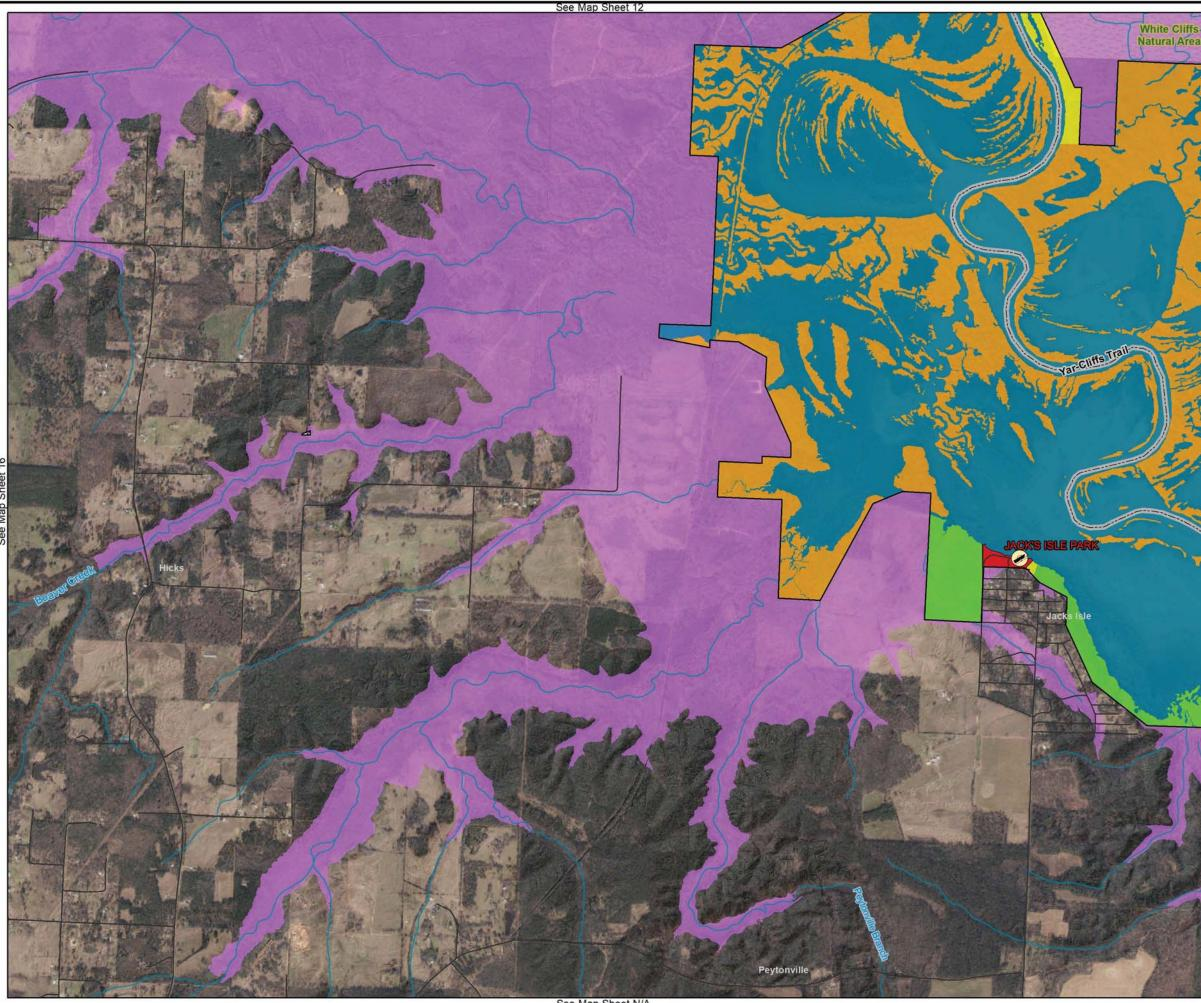
ee Map Sheet 15



See Map Sheet N/A







LAND CLASSIFICATION AND EASEMENTS

Flowage Easement

Land Classification

HIGH DENSITY

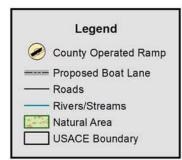
LOW DENSITY

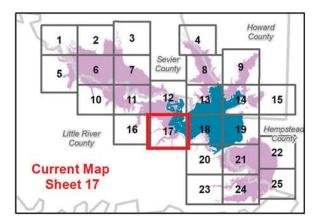
WILDLIFE MANAGEMENT

ENVIRONMENTALLY SENSITIVE


PROJECT OPERATIONS

OPEN RECREATION





MASTER PLAN MILLWOOD LAKE





LAND CLASSIFICATION AND EASEMENTS

Flowage Easement

Land Classification

HIGH DENSITY

LOW DENSITY

ENVIRONMENTALLY SENSITIVE

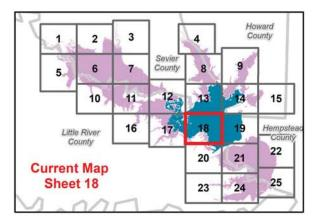
PROJECT OPERATIONS

RESTRICTED

OPEN RECREATION


Legend

| 🧭 (| County Operated Ramp |
|---------|----------------------|
| ••••• E | Boat Lane |
| F | Proposed Boat Lane |
| F | Roads |
| | State Highway |
| F | Rivers/Streams |
| | Natural Area |
| | JSACE Boundary |
| | |

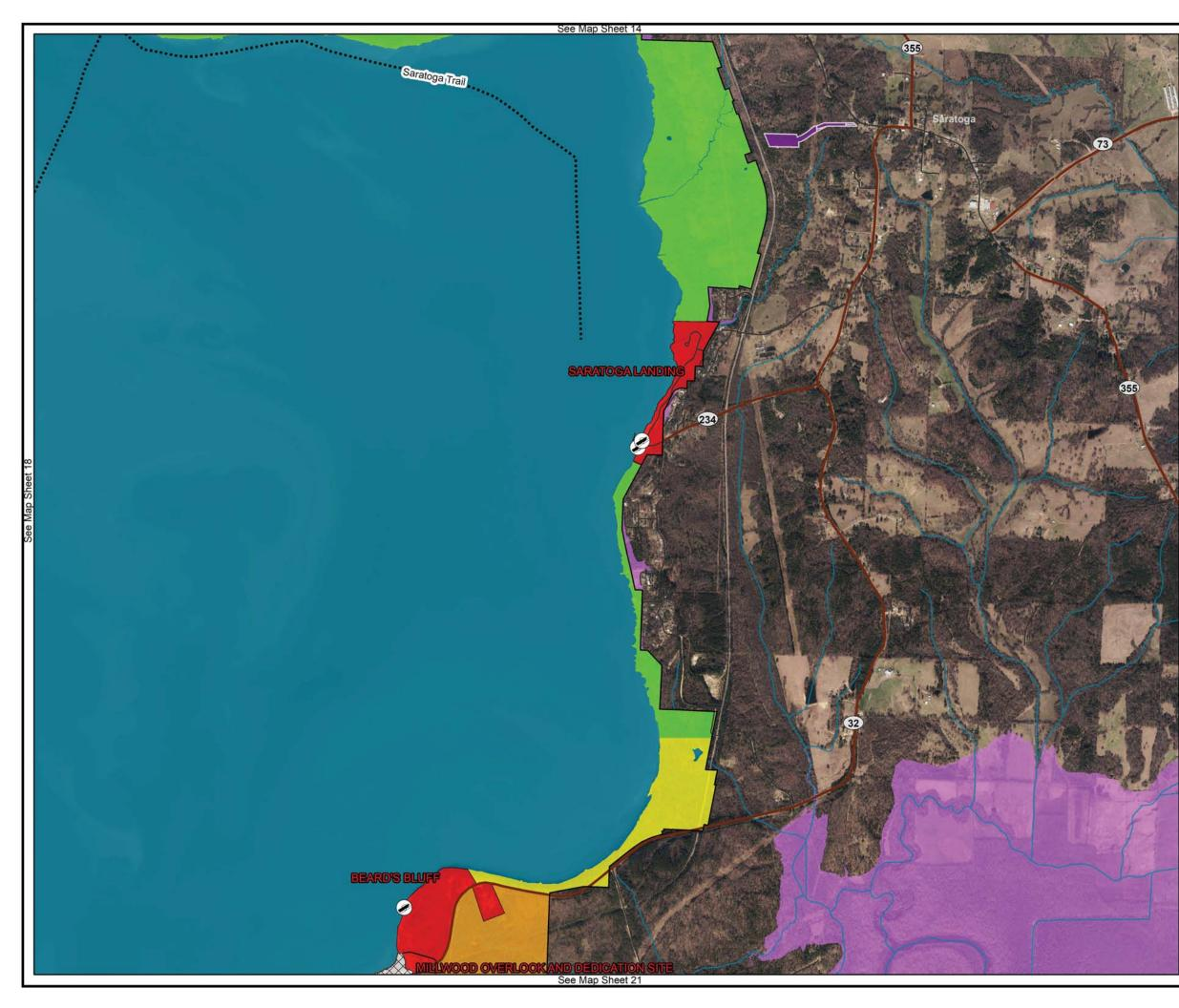


MASTER PLAN MILLWOOD LAKE

Imagery Date: 2017



See Map Sheet 19

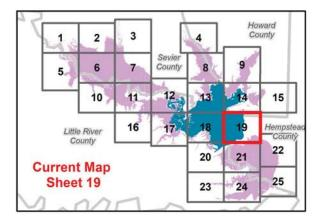


LAND CLASSIFICATION AND EASEMENTS

- Operation Easement Flowage Easement Land Classification HIGH DENSITY LOW DENSITY WILDLIFE MANAGEMENT
- ENVIRONMENTALLY SENSITIVE
- PROJECT OPERATIONS
- OPEN RECREATION


Legend

Corps Operated Ramp
 Boat Lane
 Roads
 State Highway
 Rivers/Streams
 USACE Boundary

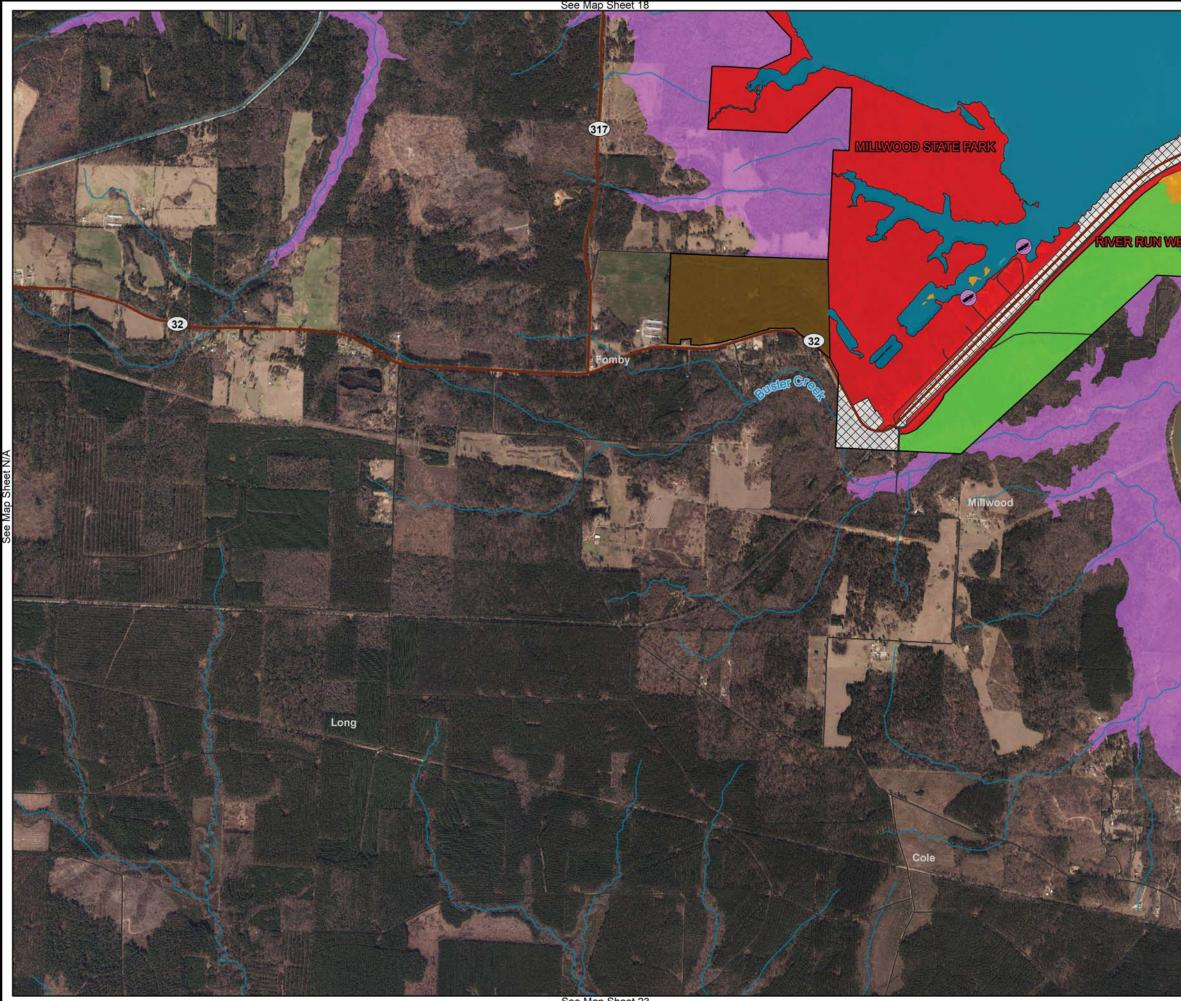


MASTER PLAN MILLWOOD LAKE

Imagery Date: 2017



See Map Sheet N/A



LAND CLASSIFICATION AND EASEMENTS

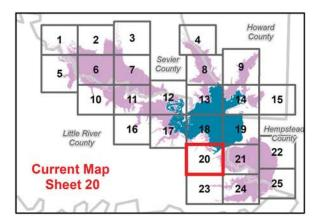
Flowage Easement

Land Classification HIGH DENSITY


WILDLIFE MANAGEMENT

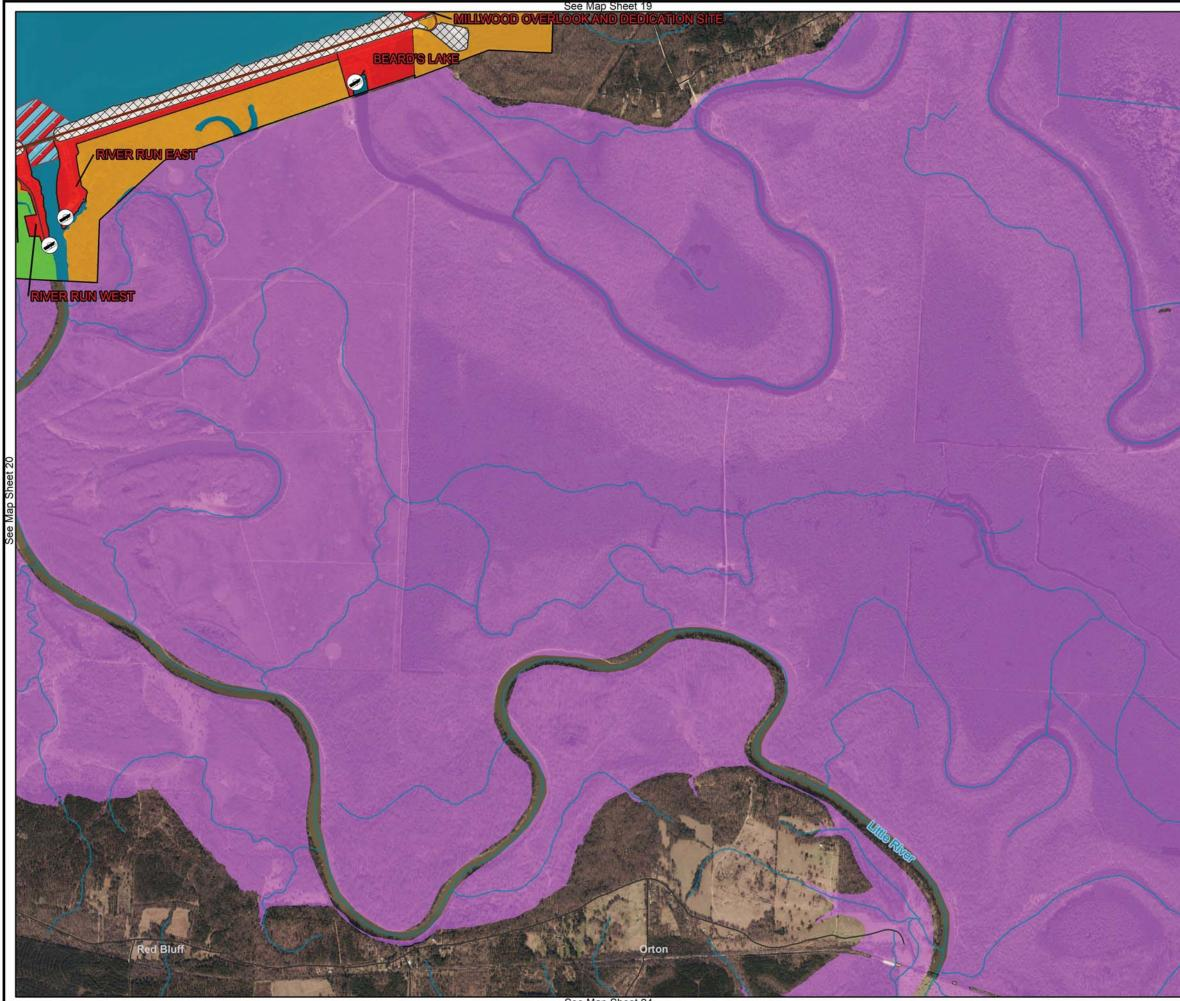
- VEGETATIVE MANAGEMENT
- ENVIRONMENTALLY SENSITIVE
- PROJECT OPERATIONS
- RESTRICTED
- OPEN RECREATION

Legend State Operated Ramp ----- Roads ----- State Highway ----- Rivers/Streams USACE Boundary



MASTER PLAN MILLWOOD LAKE





LAND CLASSIFICATION AND EASEMENTS

Flowage Easement

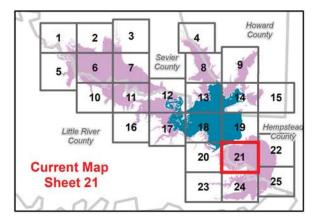
Land Classification

HIGH DENSITY

- WILDLIFE MANAGEMENT
- ENVIRONMENTALLY SENSITIVE
- PROJECT OPERATIONS
- **RESTRICTED**
- OPEN RECREATION


Legend



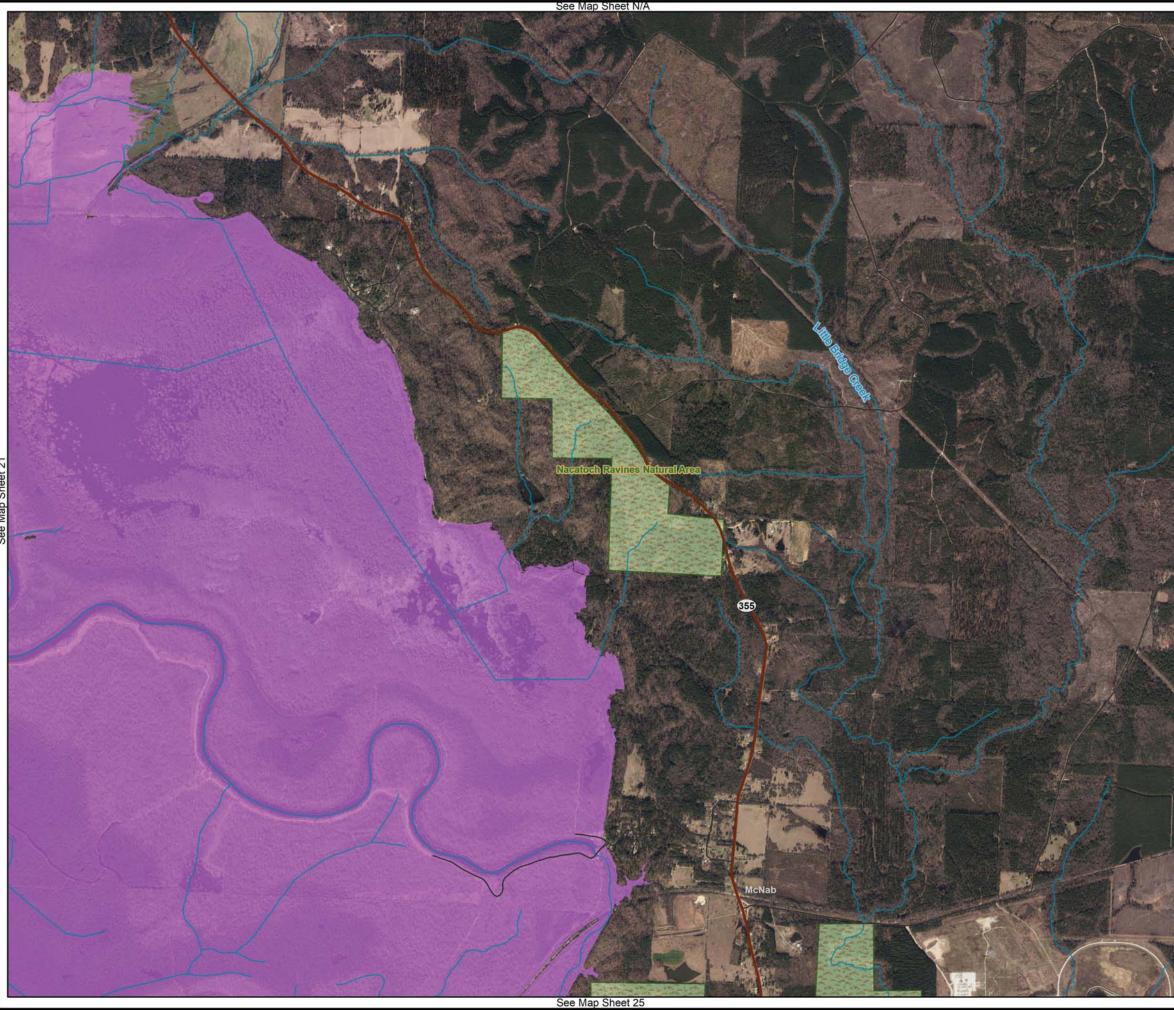


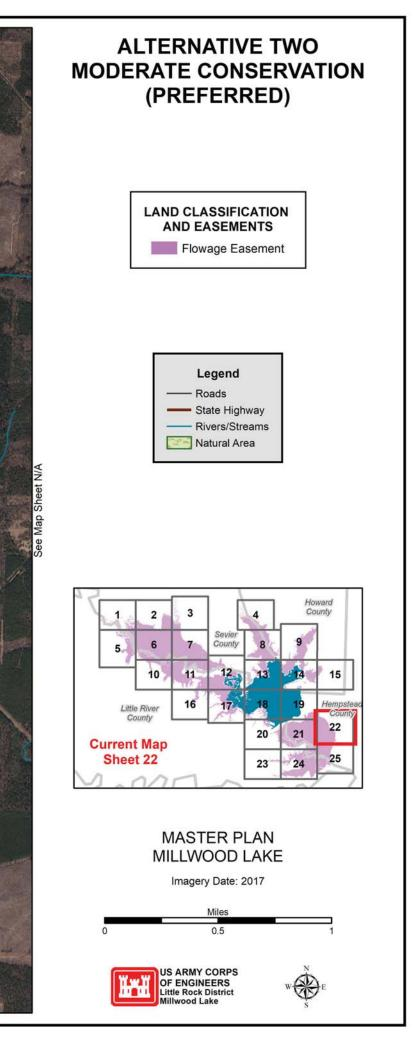
MASTER PLAN MILLWOOD LAKE

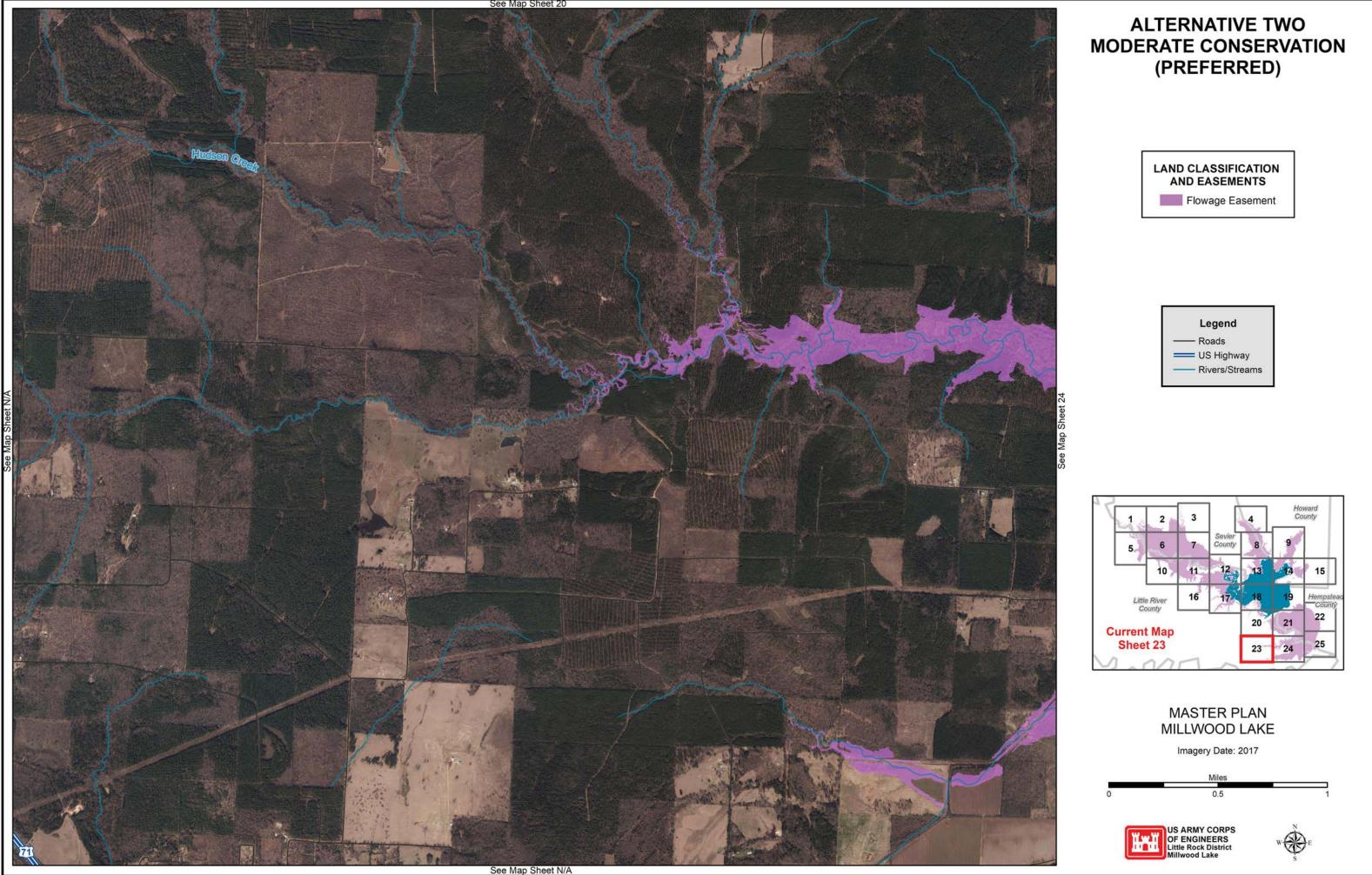
Imagery Date: 2017

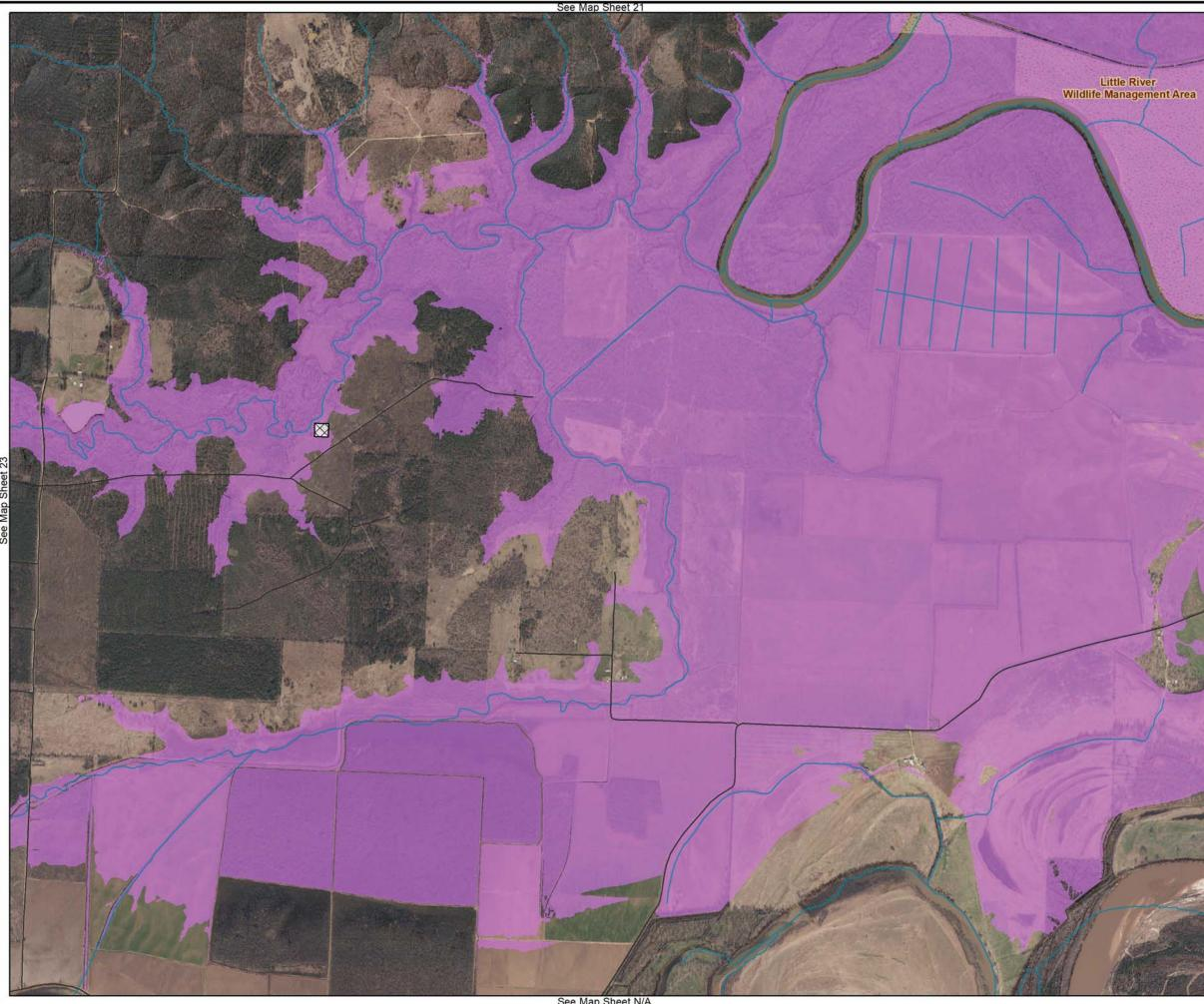


See Map Sheet 22









See Map Sheet N/A

ALTERNATIVE TWO MODERATE CONSERVATION (PREFERRED)


LAND CLASSIFICATION AND EASEMENTS

Flowage Easement


Land Classification

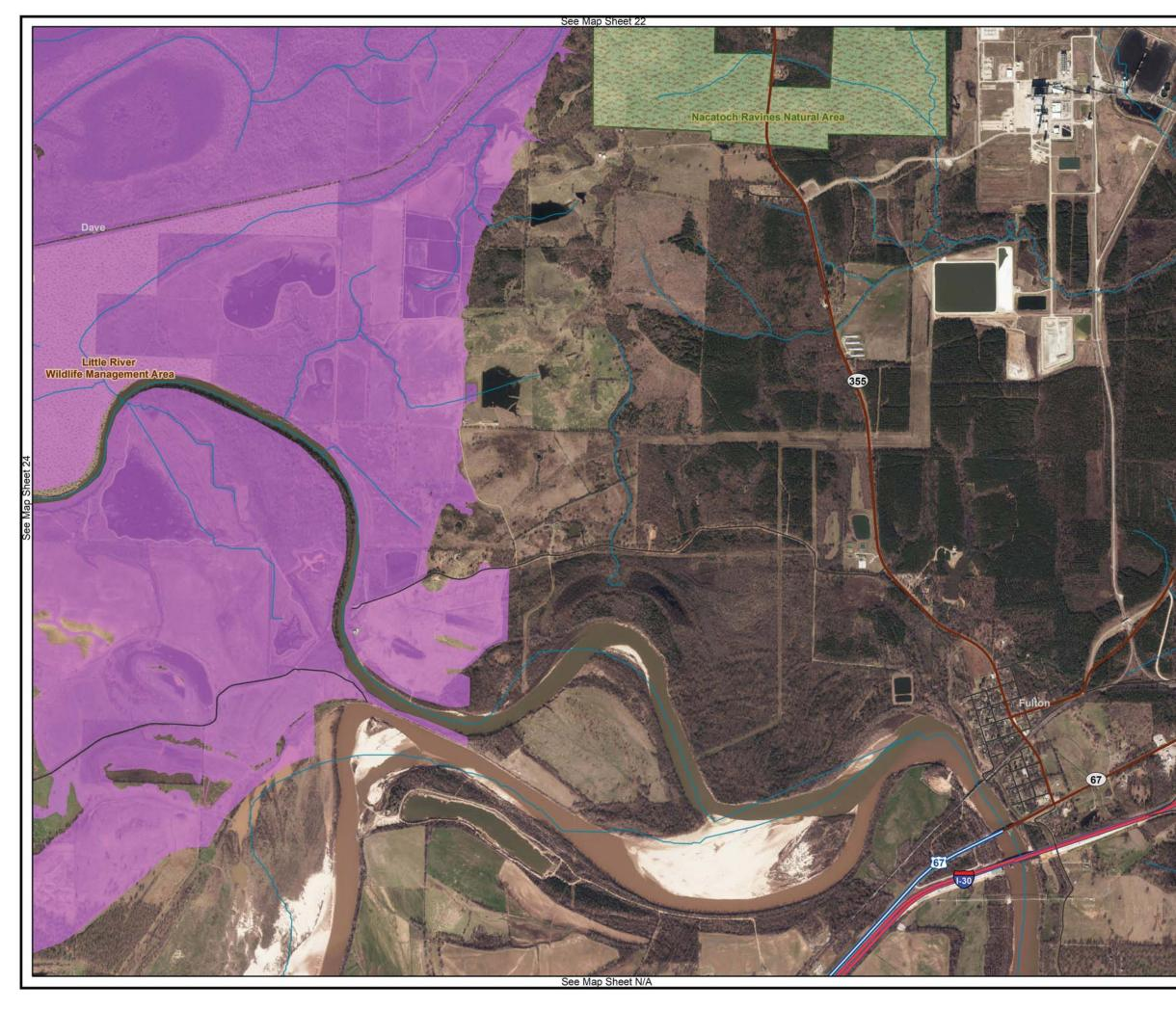
PROJECT OPERATIONS




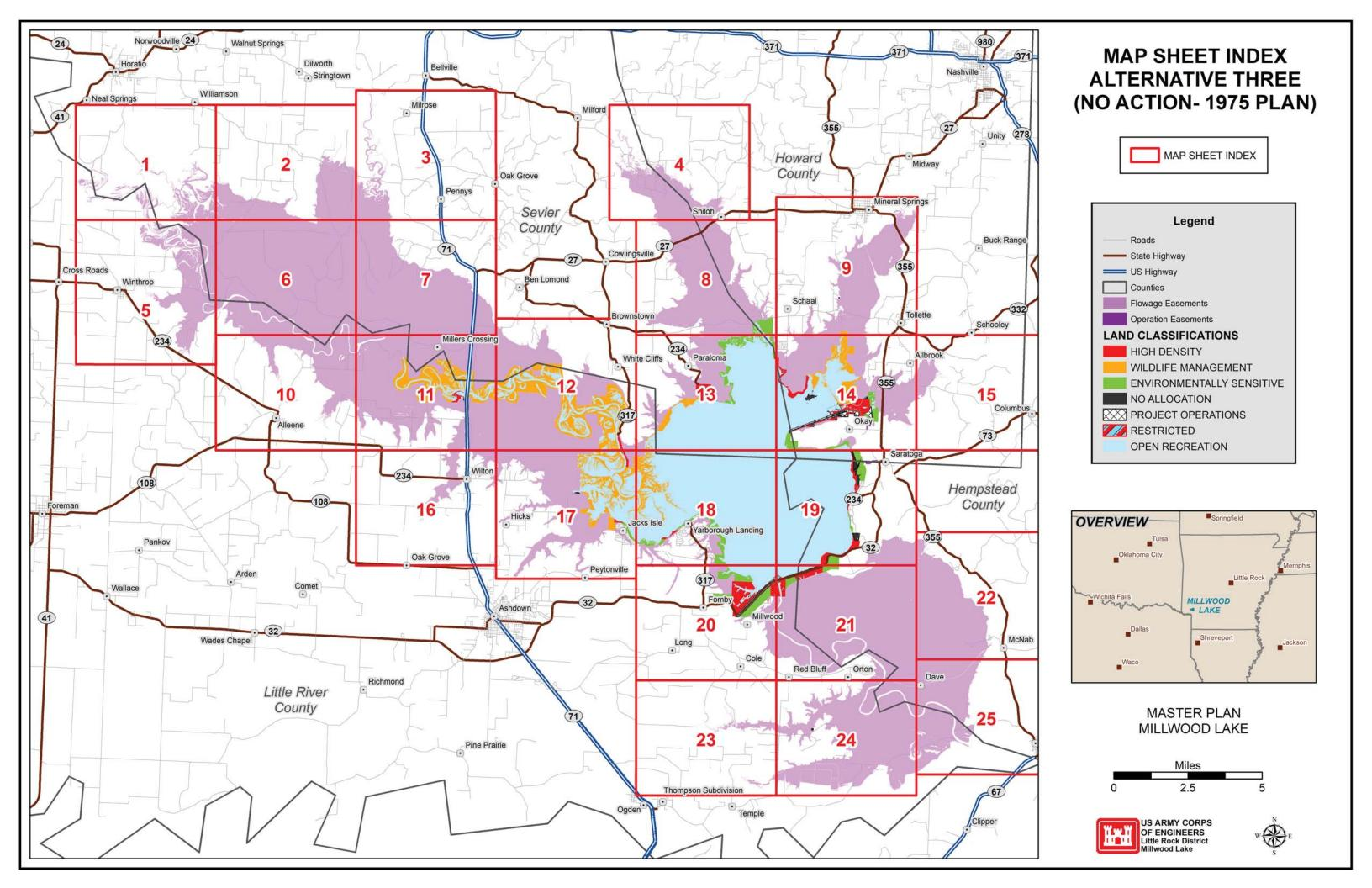


MASTER PLAN MILLWOOD LAKE








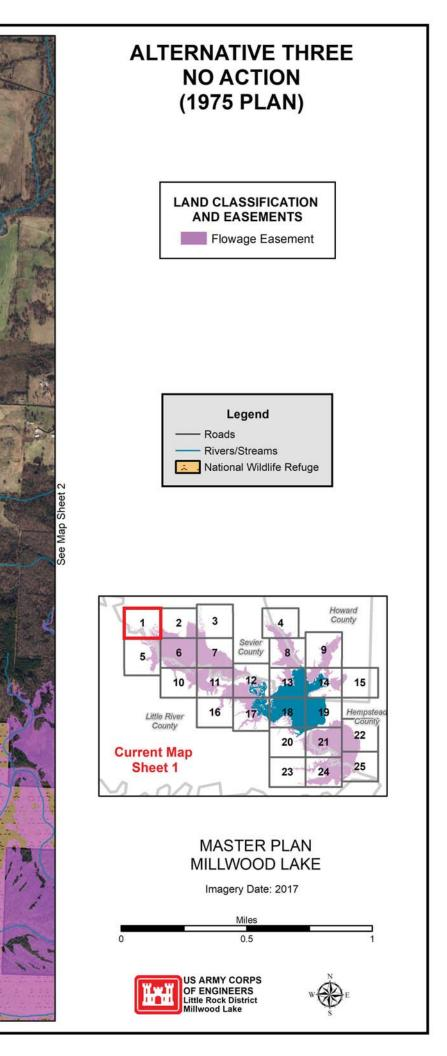


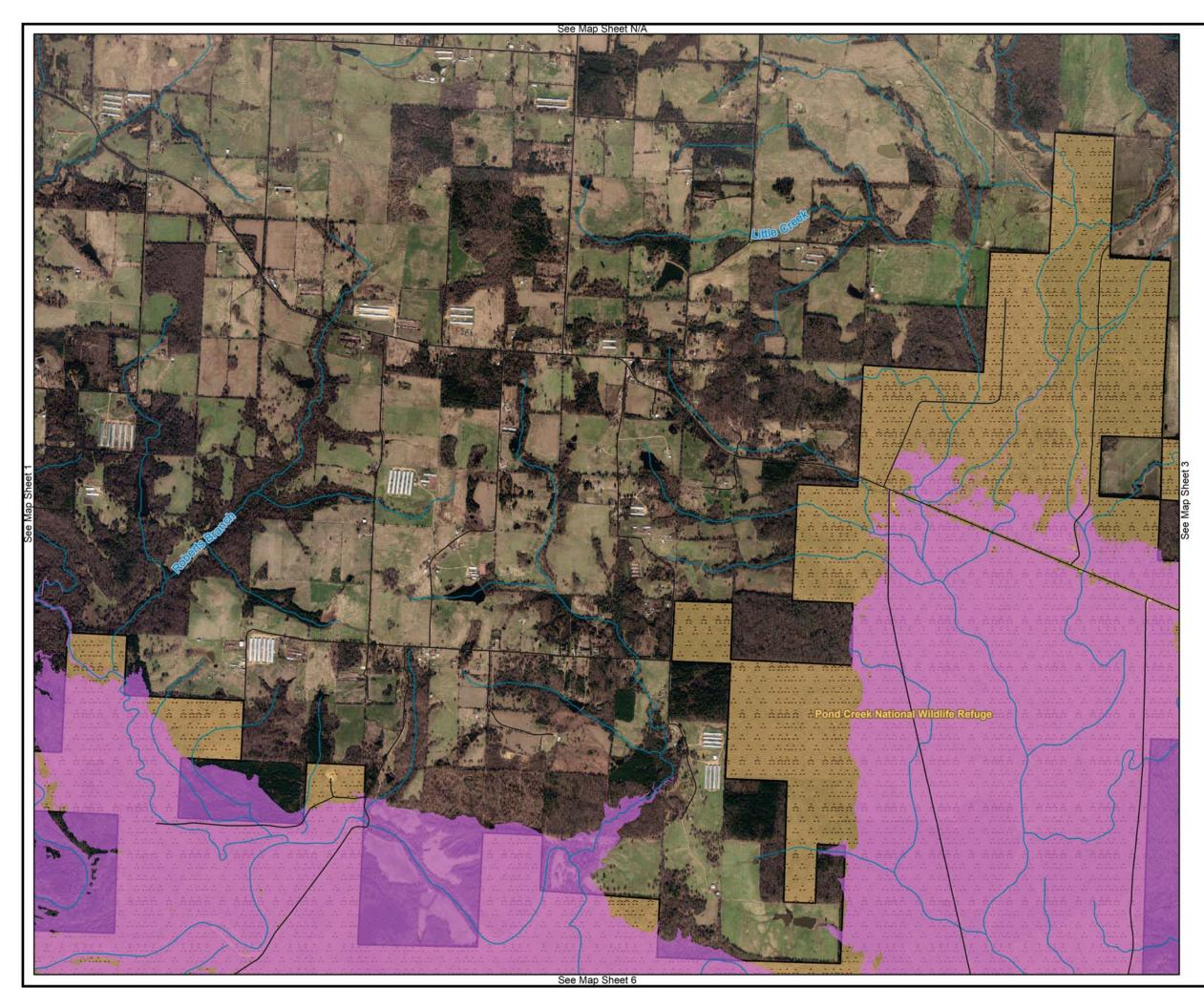
ee Map Sheet N/A

Ilfe Refuge





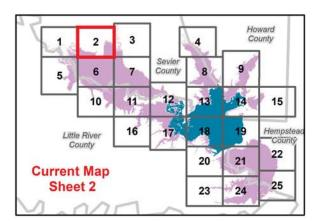





LAND CLASSIFICATION AND EASEMENTS

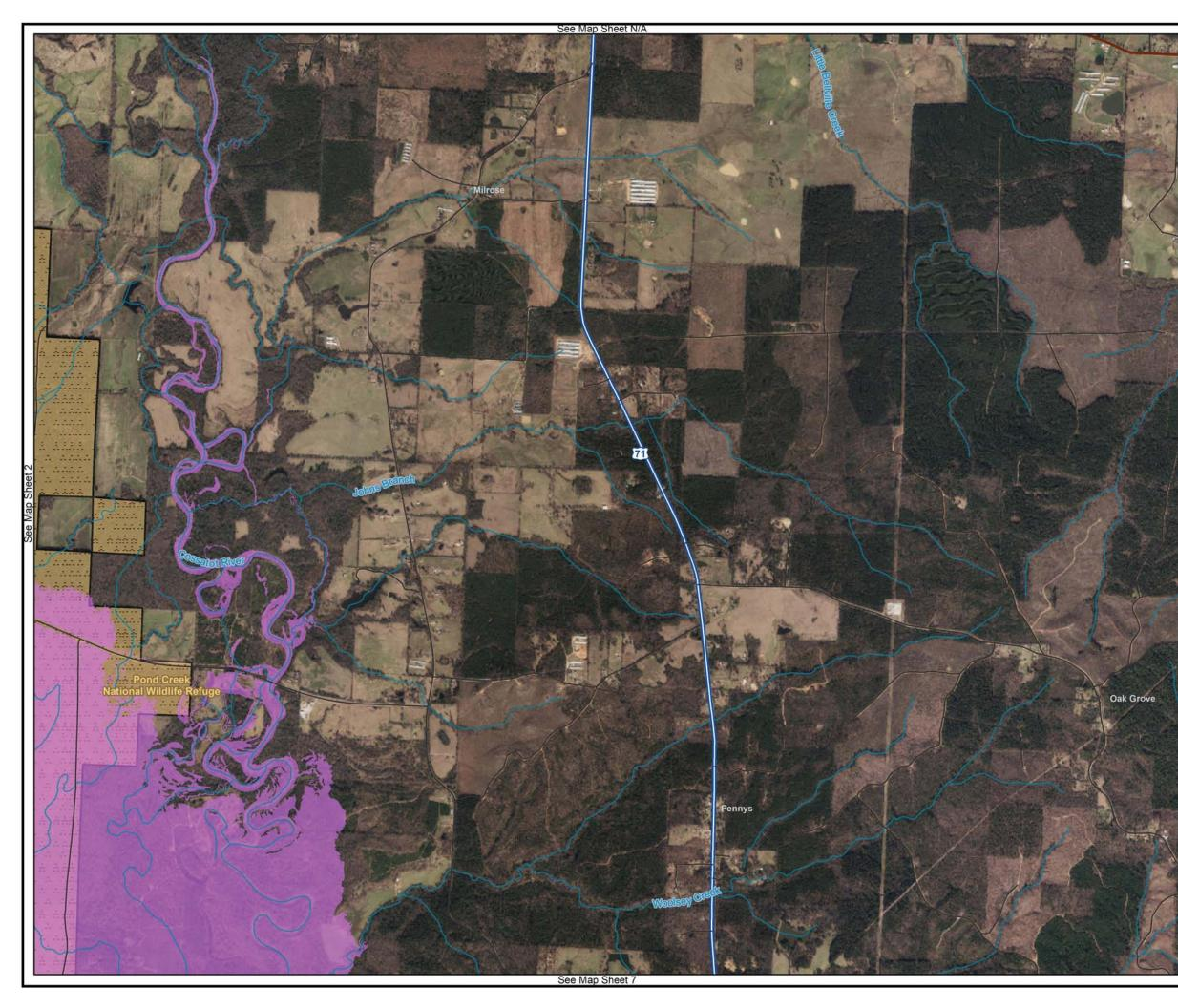
Flowage Easement





MASTER PLAN MILLWOOD LAKE

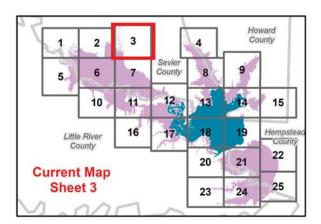




LAND CLASSIFICATION AND EASEMENTS


Flowage Easement



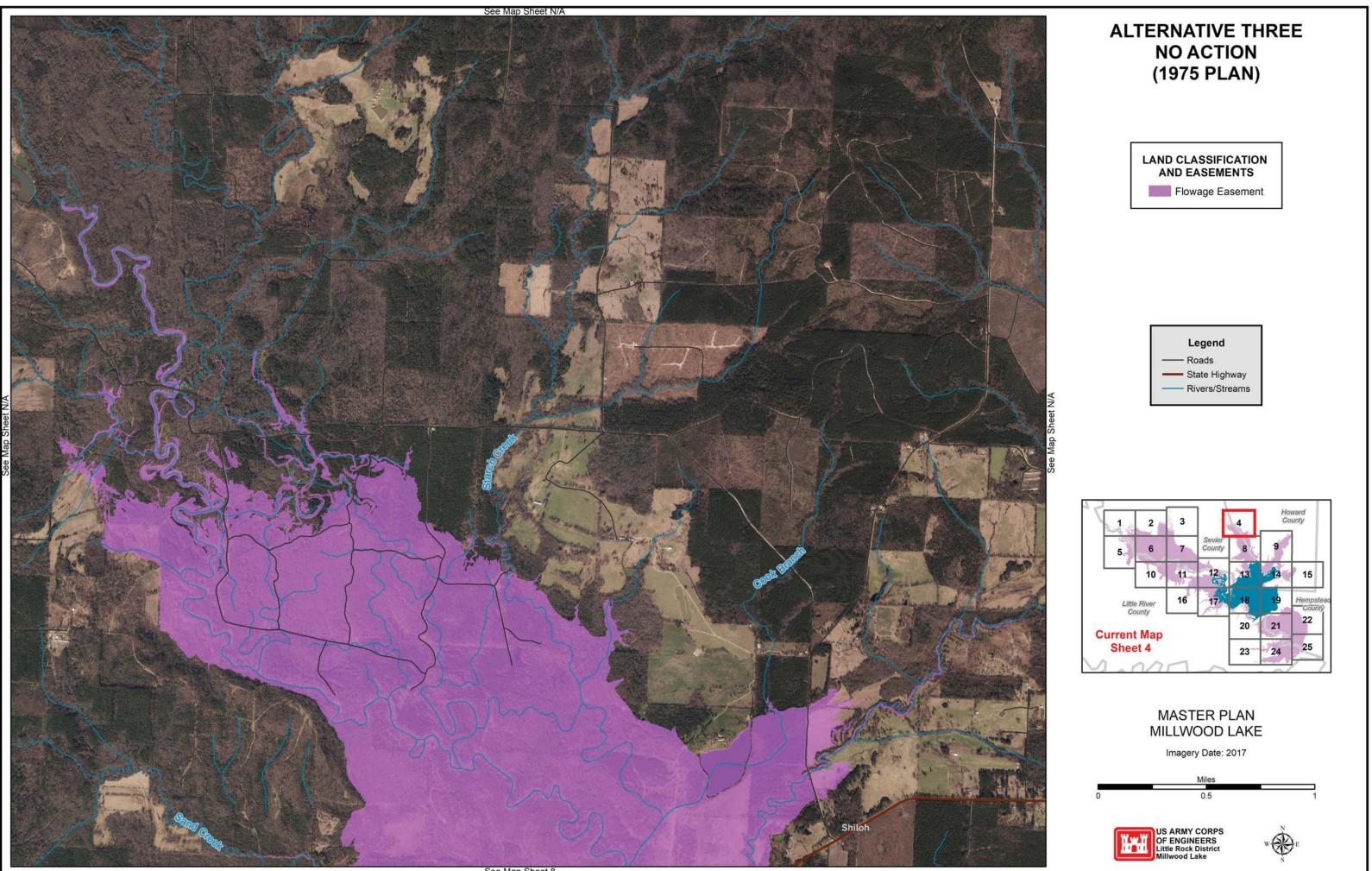


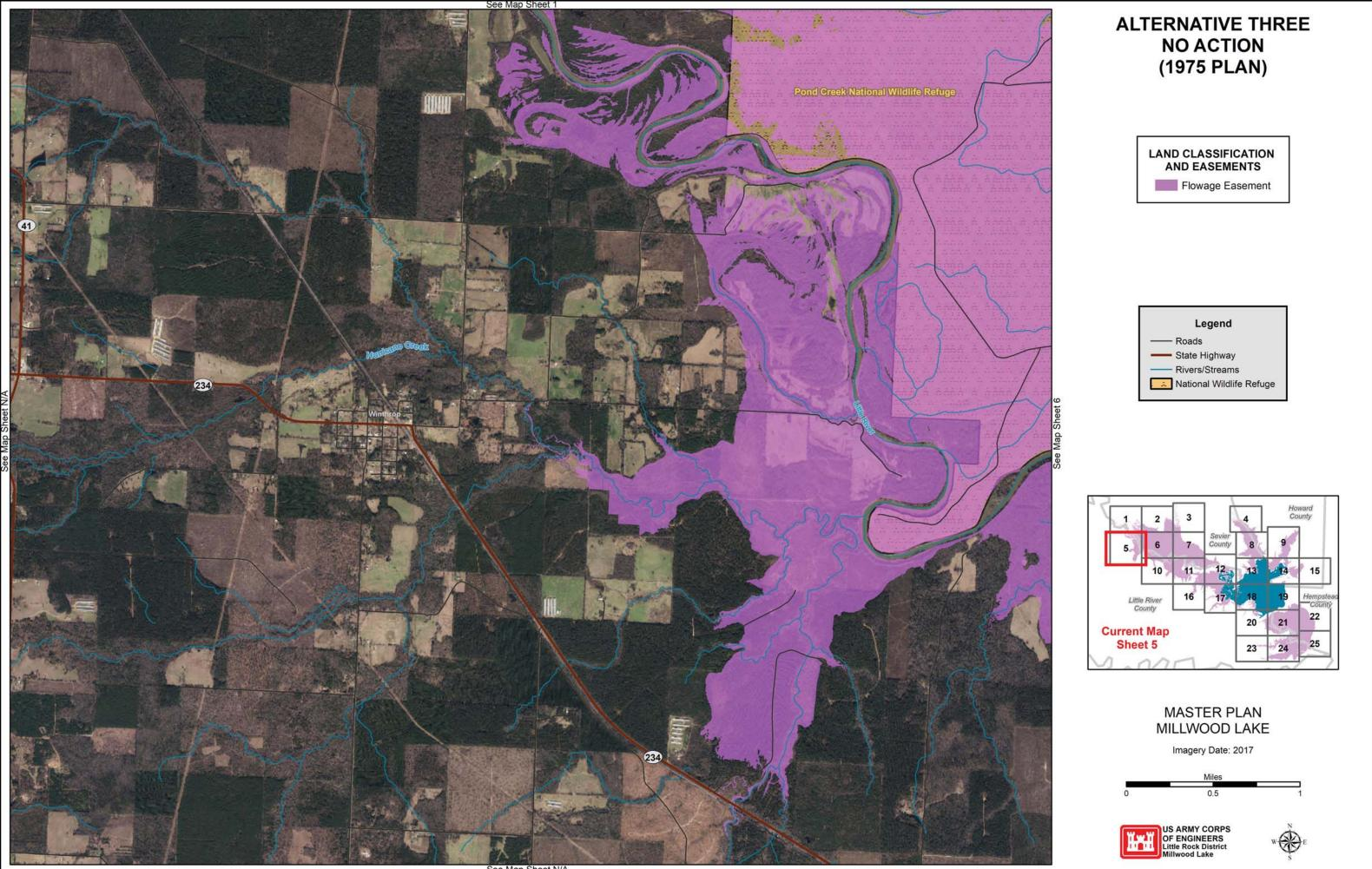
MASTER PLAN MILLWOOD LAKE

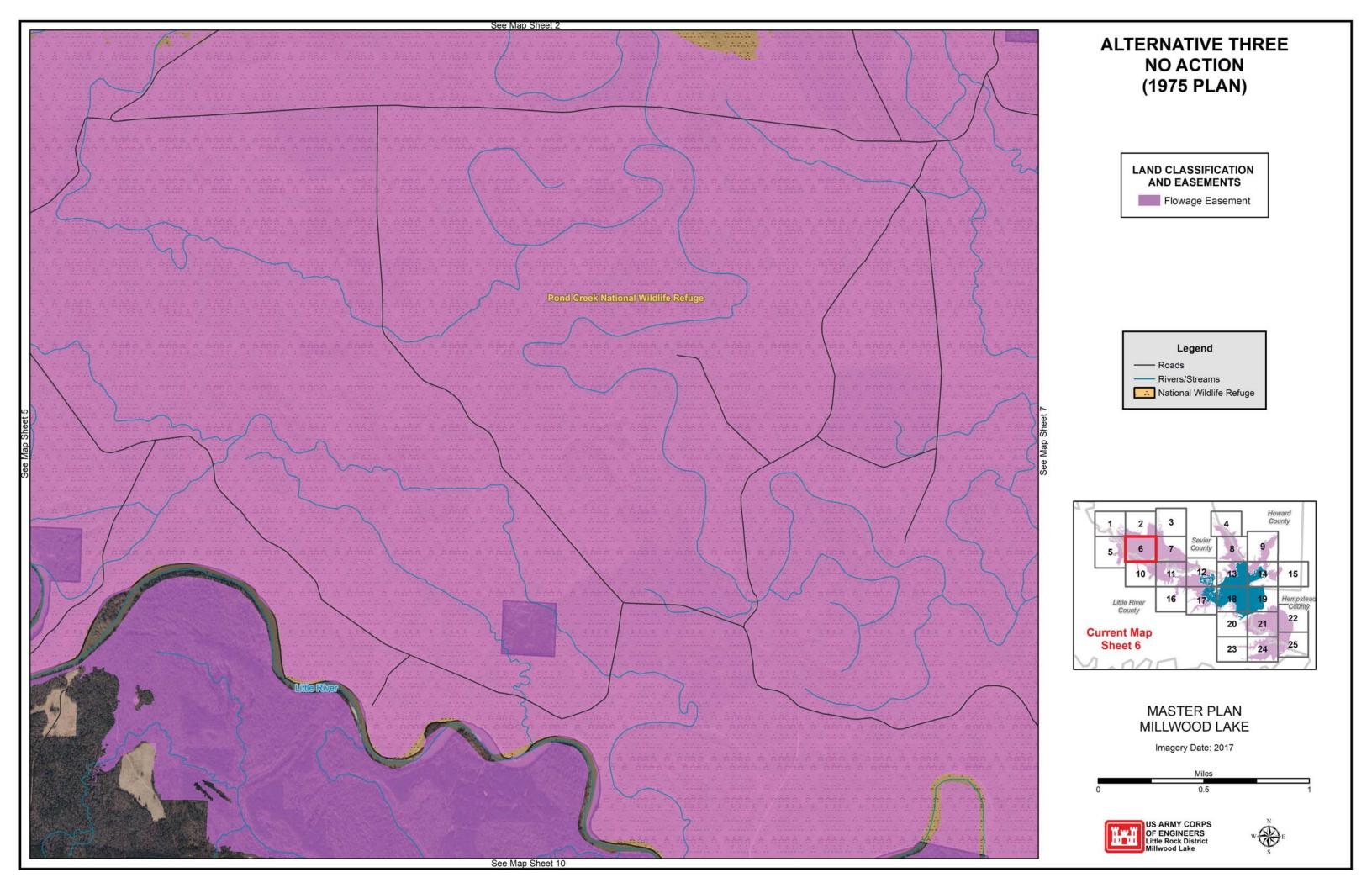
Imagery Date: 2017

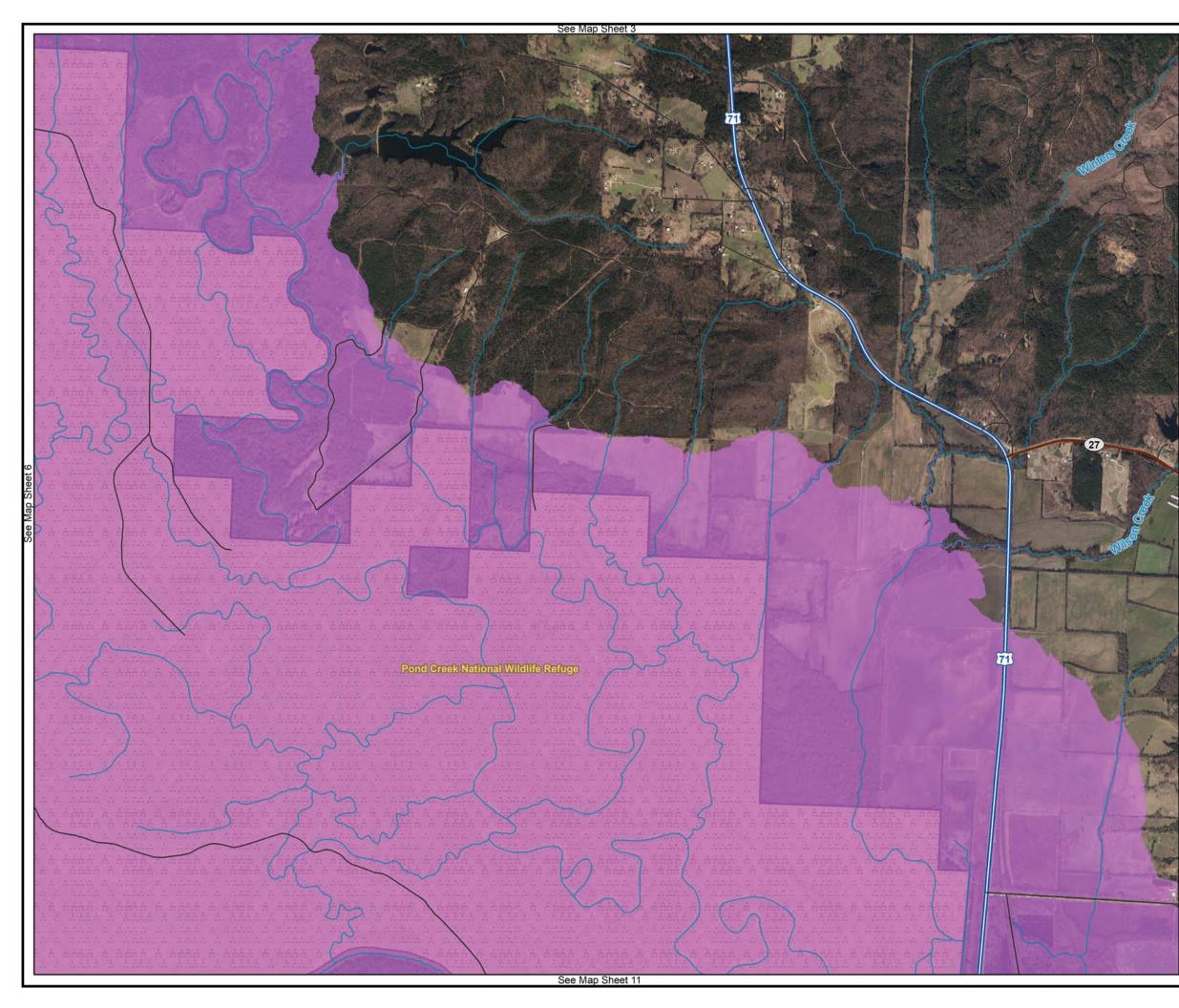


See Map Sheet N/A





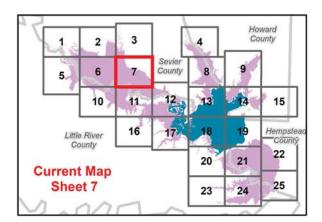




LAND CLASSIFICATION AND EASEMENTS


Flowage Easement



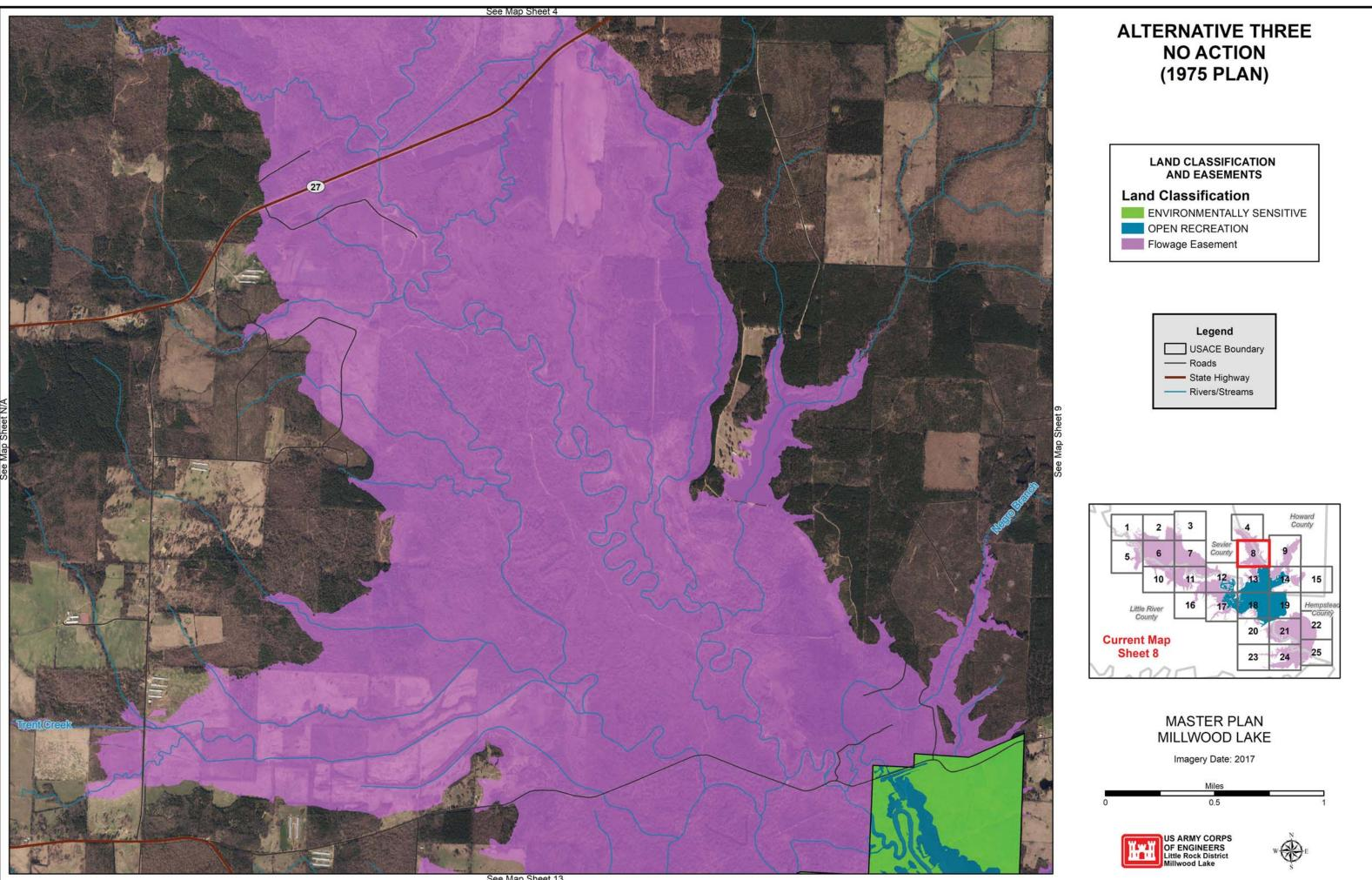


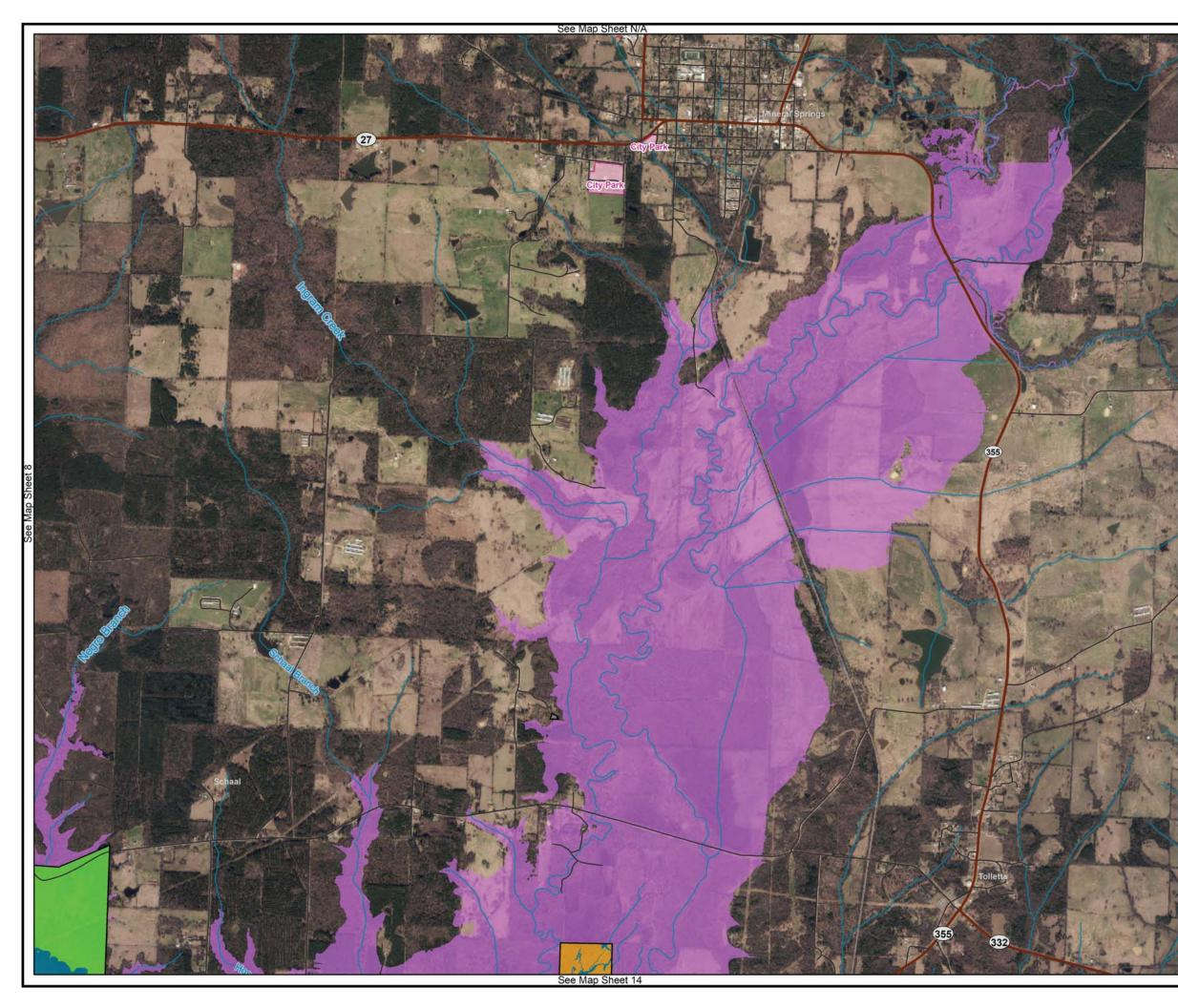
MASTER PLAN MILLWOOD LAKE

Imagery Date: 2017



ee Map Sheet N/A







LAND CLASSIFICATION AND EASEMENTS

Land Classification

WILDLIFE MANAGEMENT

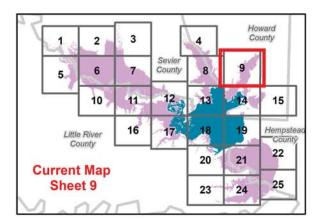
ENVIRONMENTALLY SENSITIVE

NO ALLOCATION

OPEN RECREATION


Flowage Easement



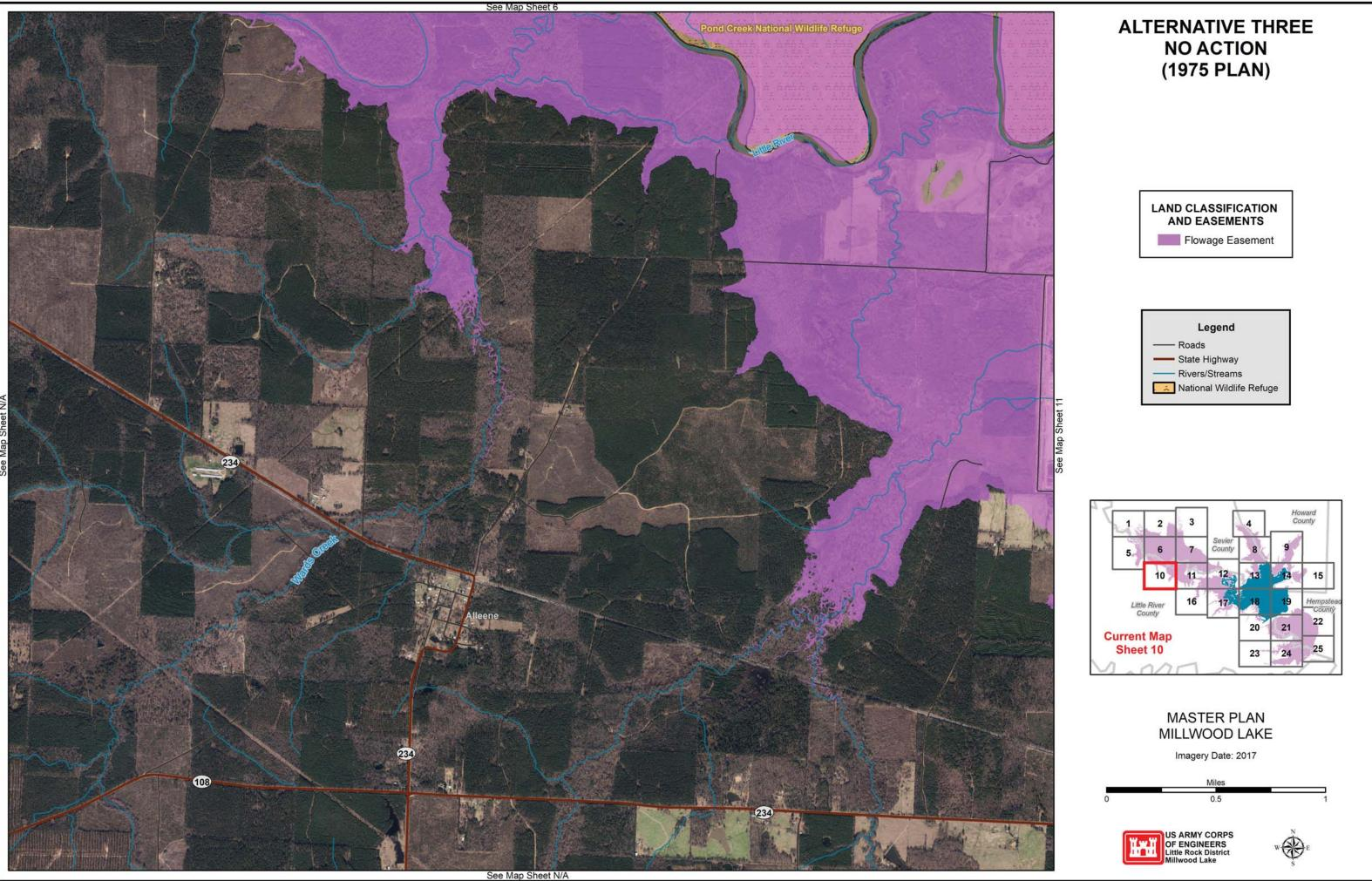


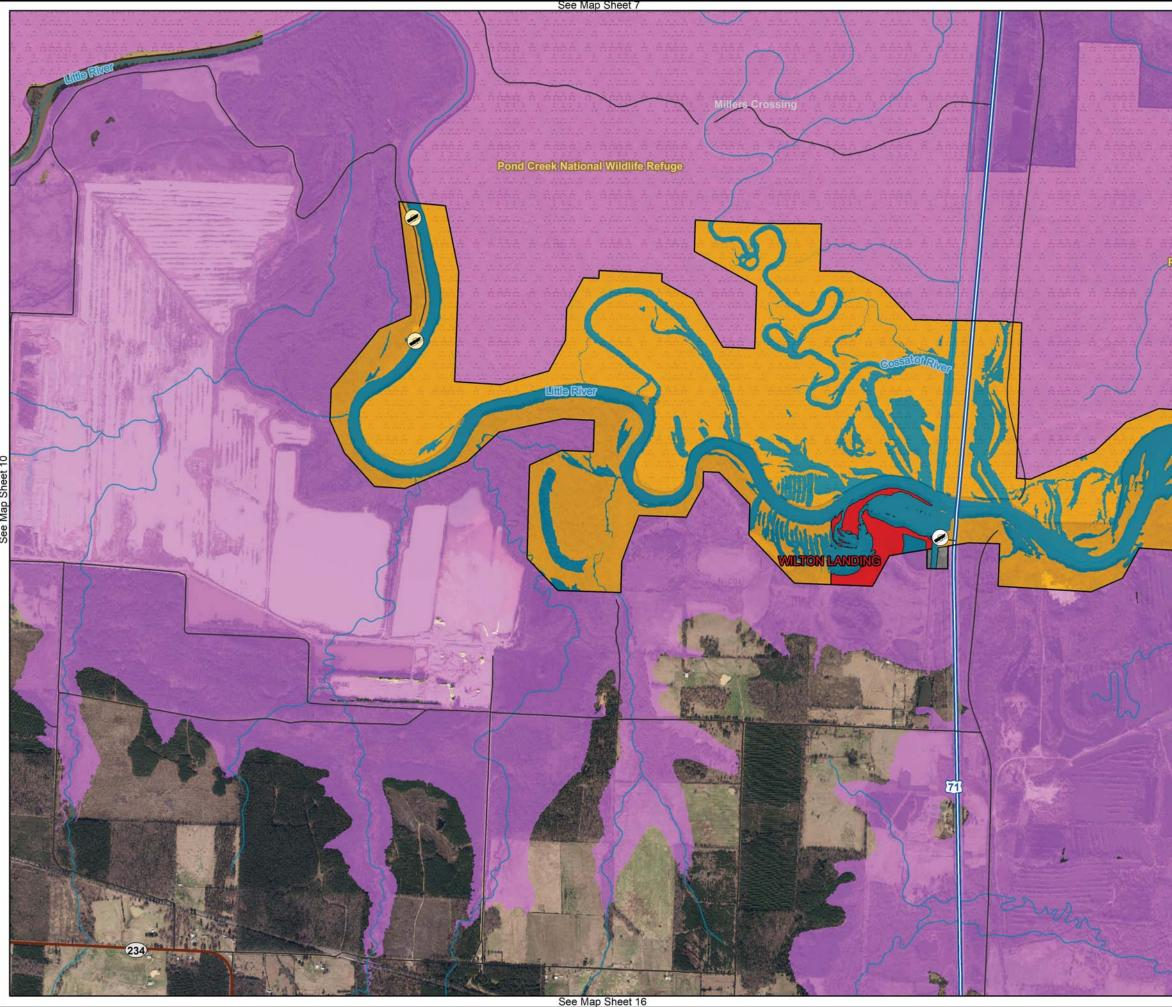
MASTER PLAN MILLWOOD LAKE

Imagery Date: 2017



ee Map Sheet N/A



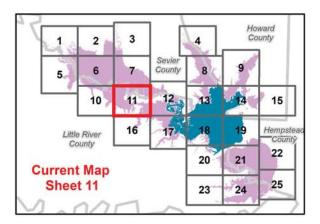


LAND CLASSIFICATION AND EASEMENTS


Land Classification

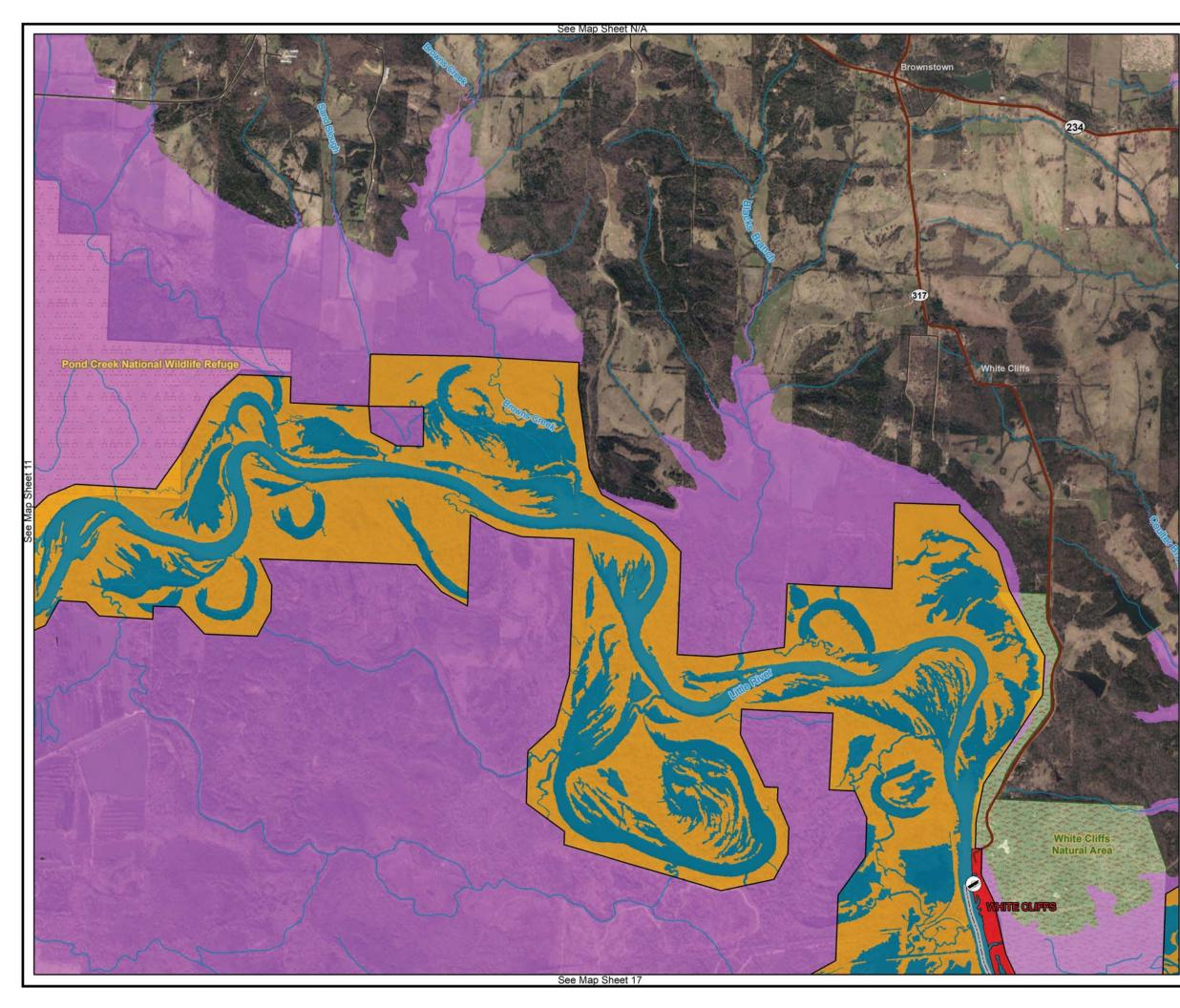
HIGH DENSITY WILDLIFE MANAGEMENT NO ALLOCATION OPEN RECREATION Flowage Easement





MASTER PLAN MILLWOOD LAKE



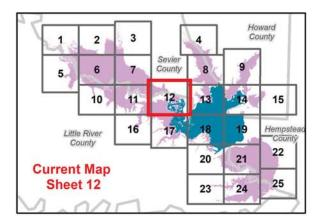


LAND CLASSIFICATION AND EASEMENTS

Land Classification


HIGH DENSITY WILDLIFE MANAGEMENT OPEN RECREATION Flowage Easement



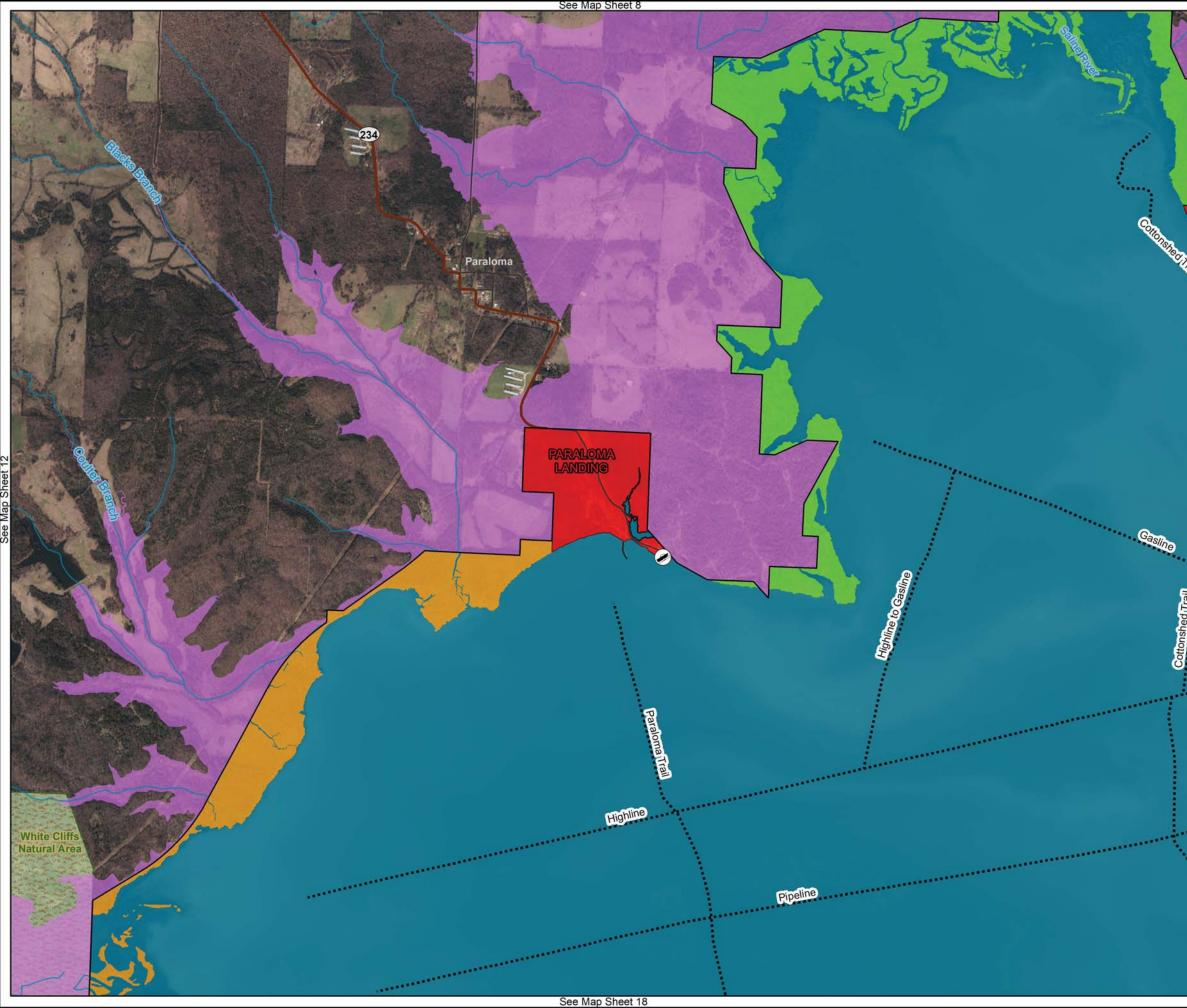


MASTER PLAN MILLWOOD LAKE

Imagery Date: 2017



e Map Sheet 13



LAND CLASSIFICATION AND EASEMENTS

Land Classification

HIGH DENSITY

WILDLIFE MANAGEMENT

ENVIRONMENTALLY SENSITIVE

NO ALLOCATION

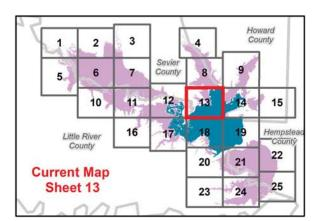
OPEN RECREATION

Flowage Easement


Legend

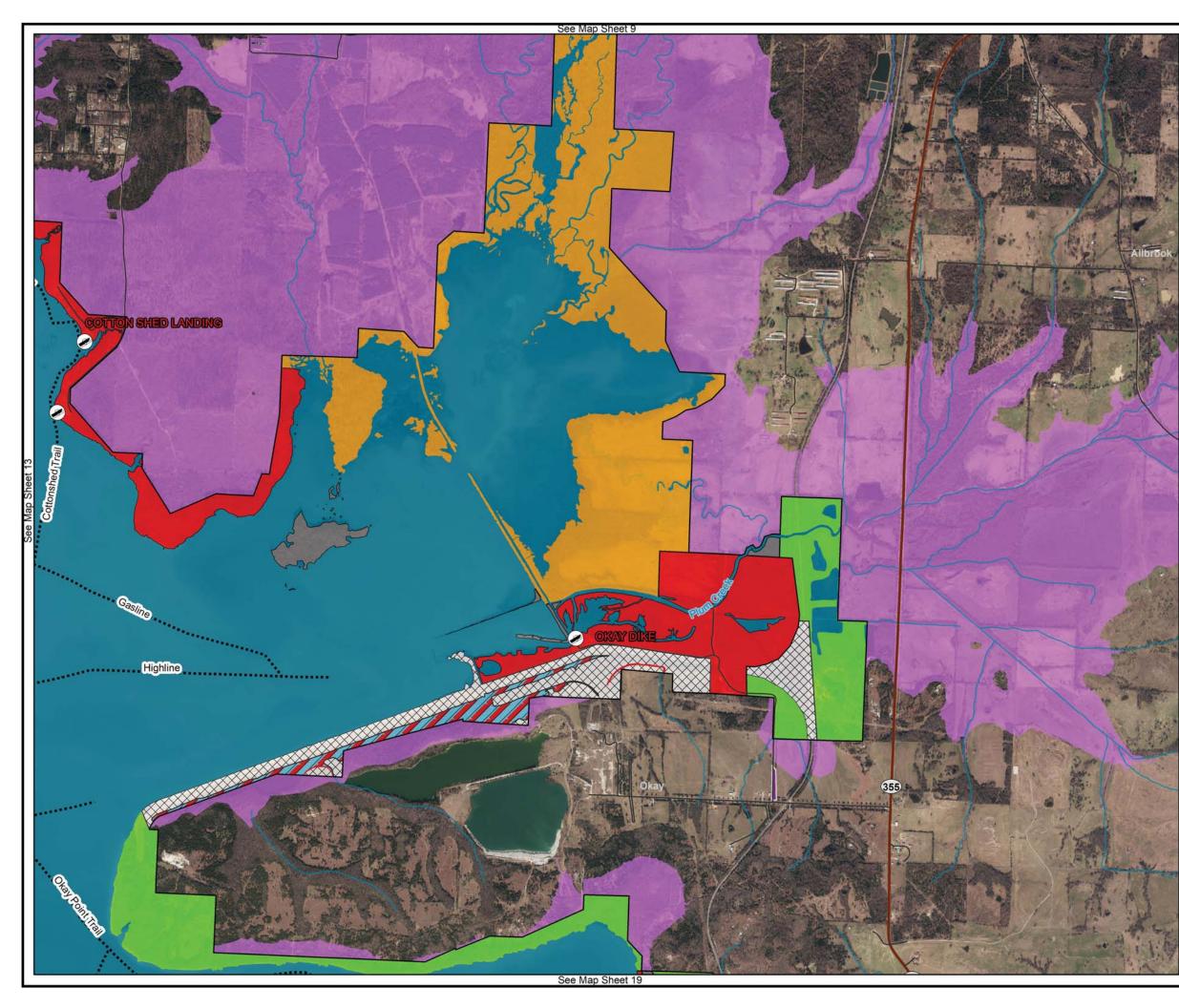
Corps Operated Ramp

- ••••• Boat Lane USACE Boundary ----- Roads State Highway - Rivers/Streams
- Natural Area



MASTER PLAN MILLWOOD LAKE





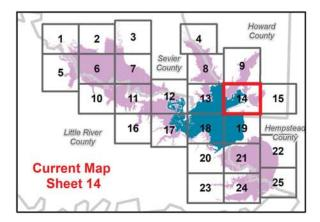
LAND CLASSIFICATION AND EASEMENTS

Land Classification




Legend

Corps Operated Ramp Boat Lane USACE Boundary Roads State Highway Rivers/Streams

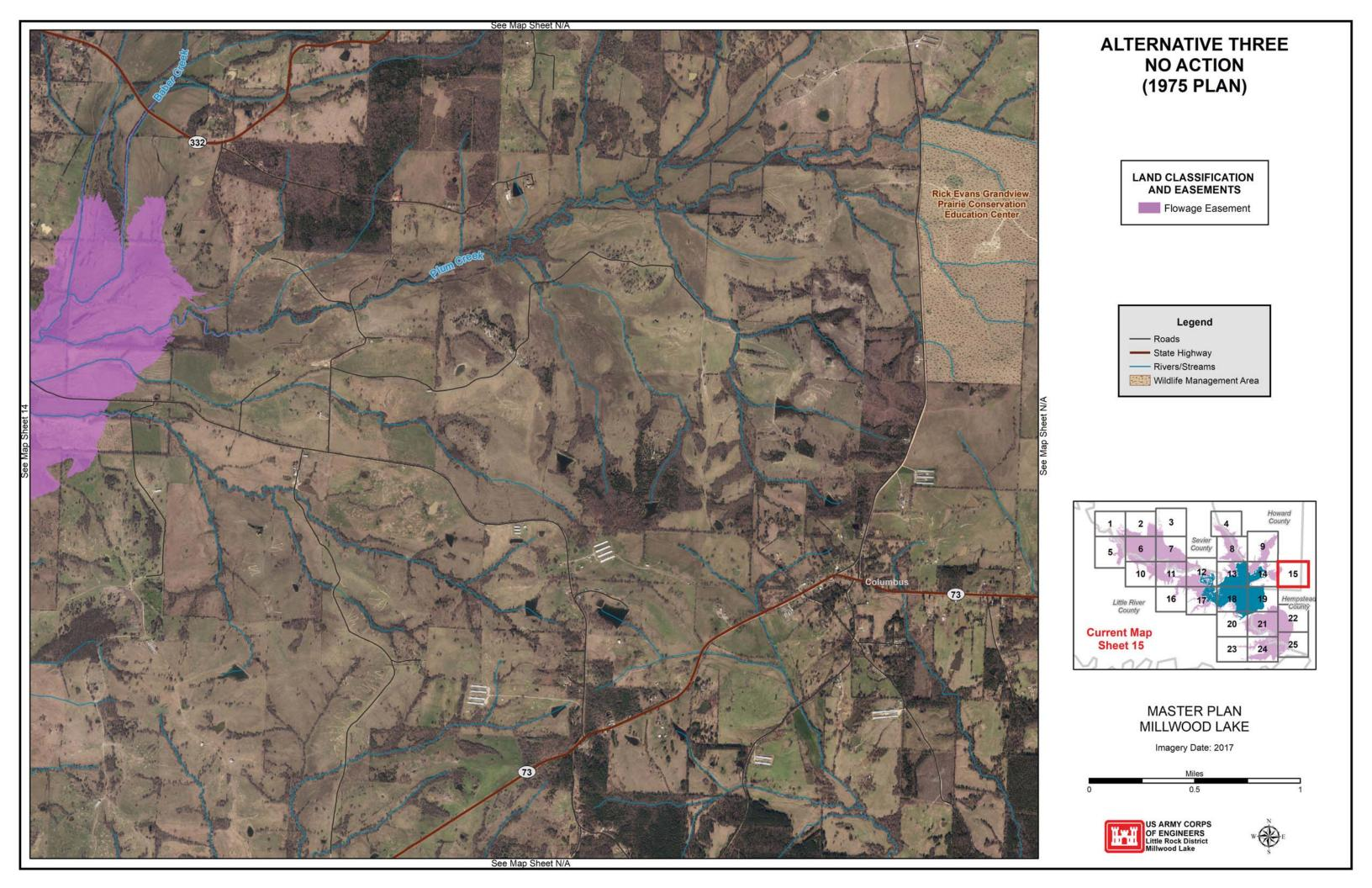


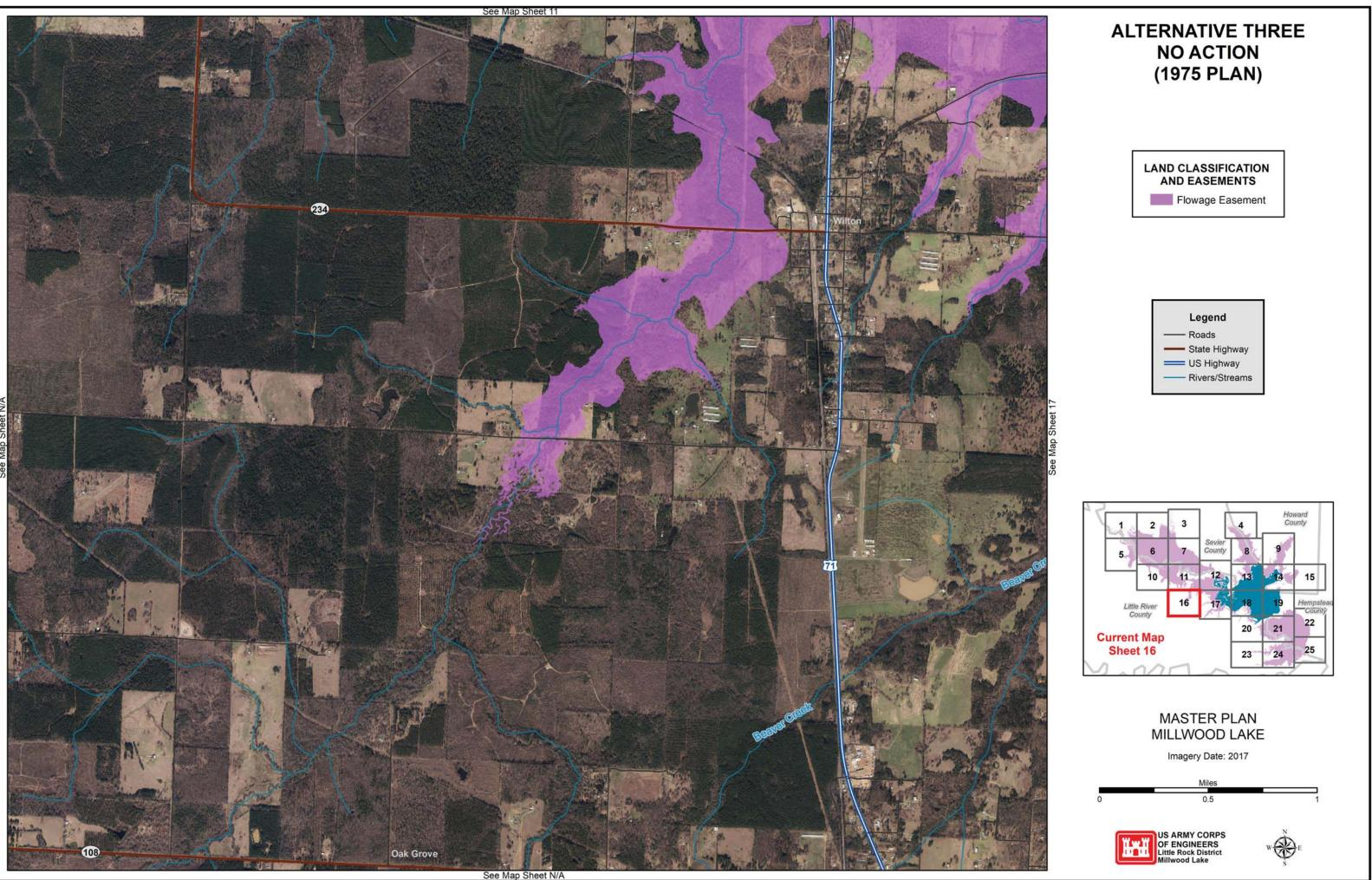
MASTER PLAN MILLWOOD LAKE

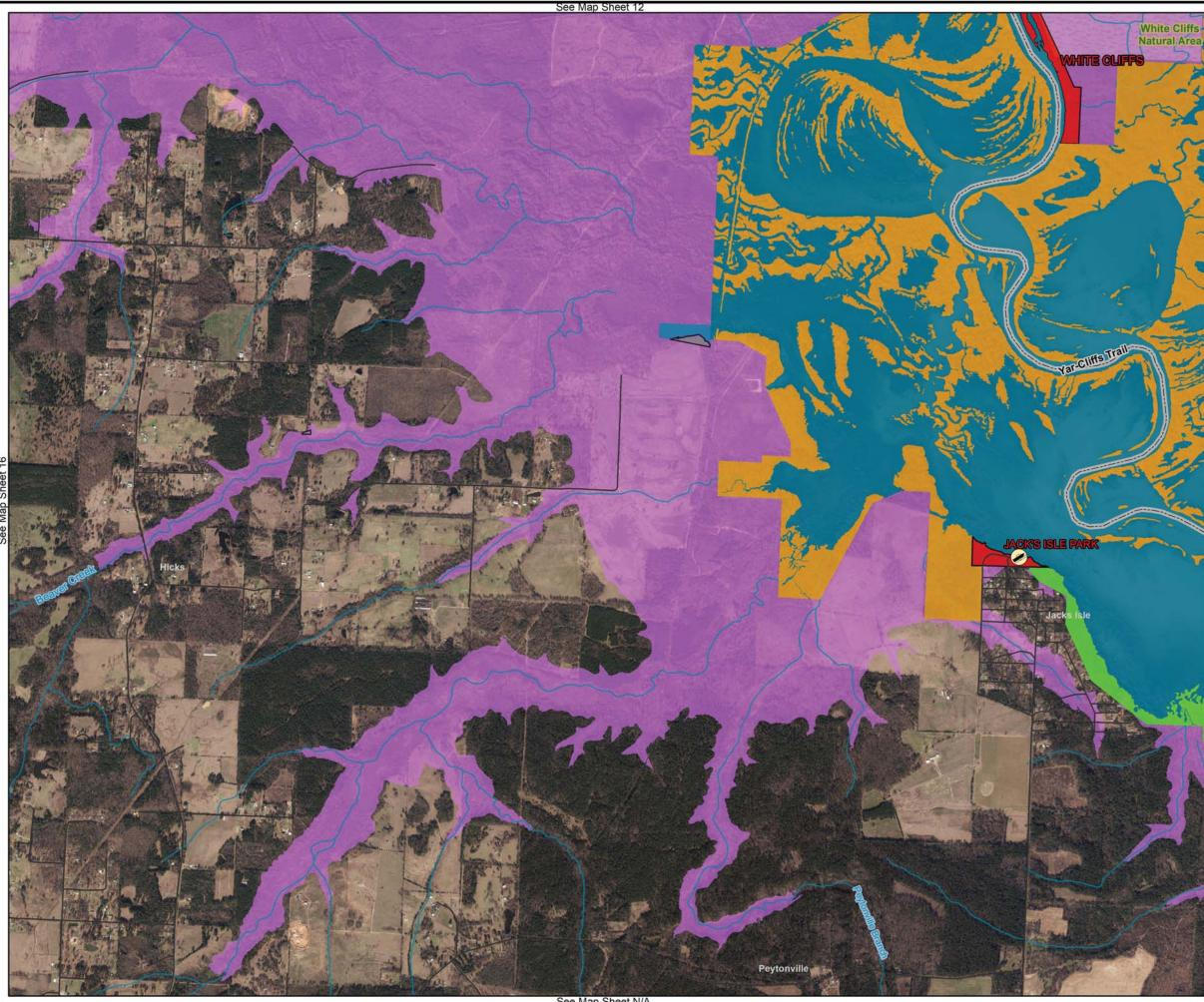
Imagery Date: 2017



tee Map Sheet 15







See Map Sheet N/A

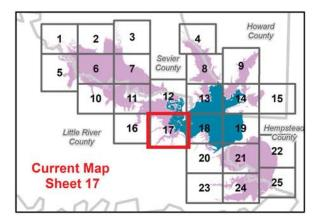
ALTERNATIVE THREE NO ACTION (1975 PLAN)

LAND CLASSIFICATION AND EASEMENTS


Land Classification

HIGH DENSITY WILDLIFE MANAGEMENT ENVIRONMENTALLY SENSITIVE NO ALLOCATION OPEN RECREATION Flowage Easement





MASTER PLAN MILLWOOD LAKE







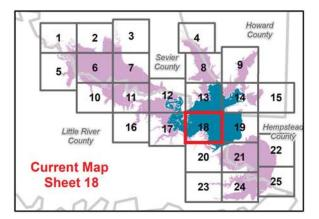
LAND CLASSIFICATION AND EASEMENTS

Land Classification

- HIGH DENSITY
- ENVIRONMENTALLY SENSITIVE
- **ZZZ** RESTRICTED
- OPEN RECREATION
- Flowage Easement


Legend

| Ø | County Operated Ramp |
|----|----------------------|
| | Boat Lane |
| | Proposed Boat Lane |
| | Roads |
| | State Highway |
| | Rivers/Streams |
| 35 | Natural Area |
| | |

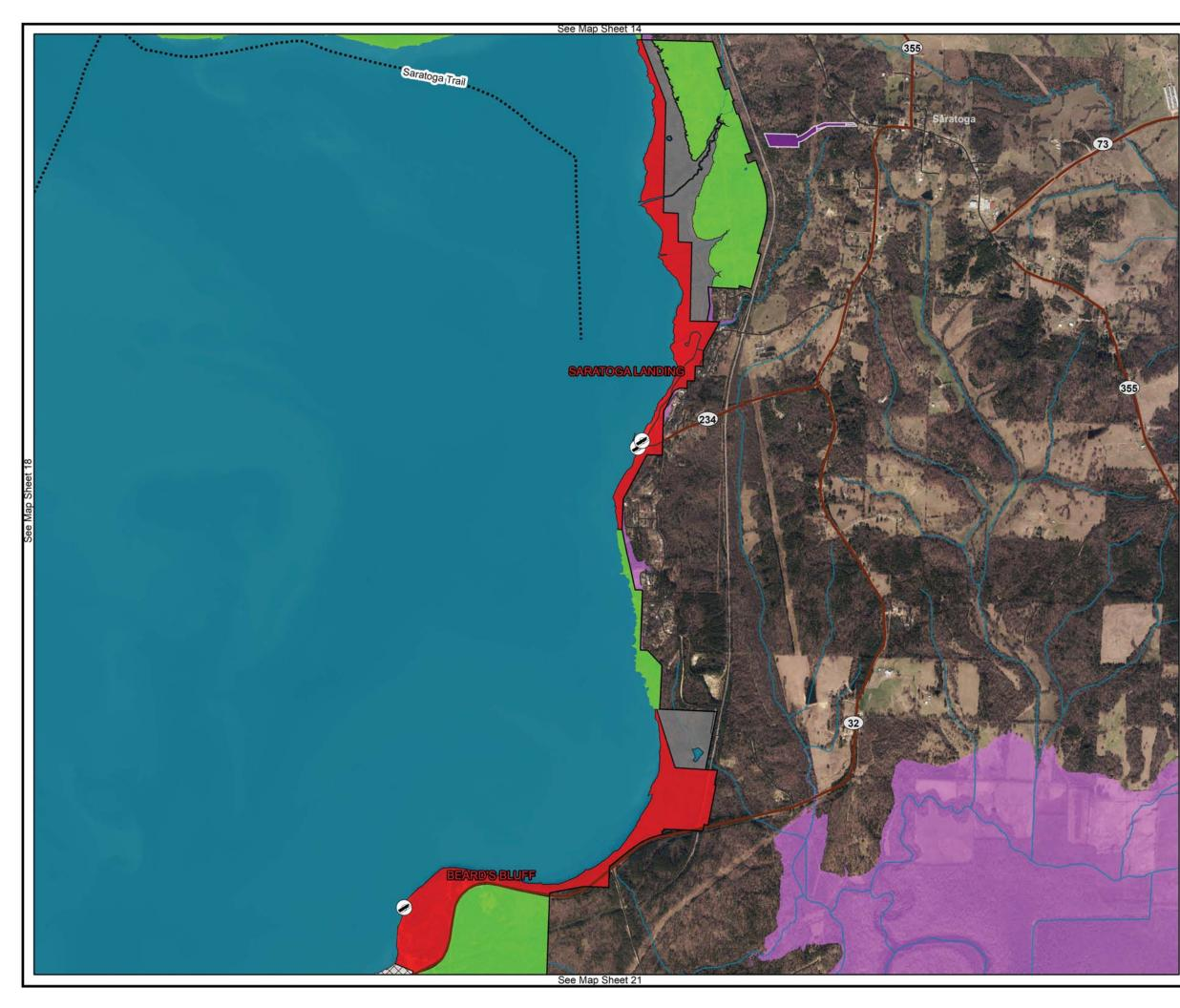


MASTER PLAN MILLWOOD LAKE

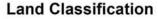
Imagery Date: 2017



See Map Sheet 19



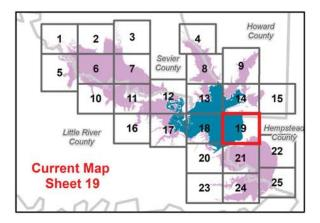
LAND CLASSIFICATION AND EASEMENTS



- HIGH DENSITY
- ENVIRONMENTALLY SENSITIVE
- NO ALLOCATION
- ROJECT OPERATIONS
- OPEN RECREATION
- Operation Easement
- Flowage Easement

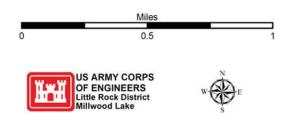
Legend



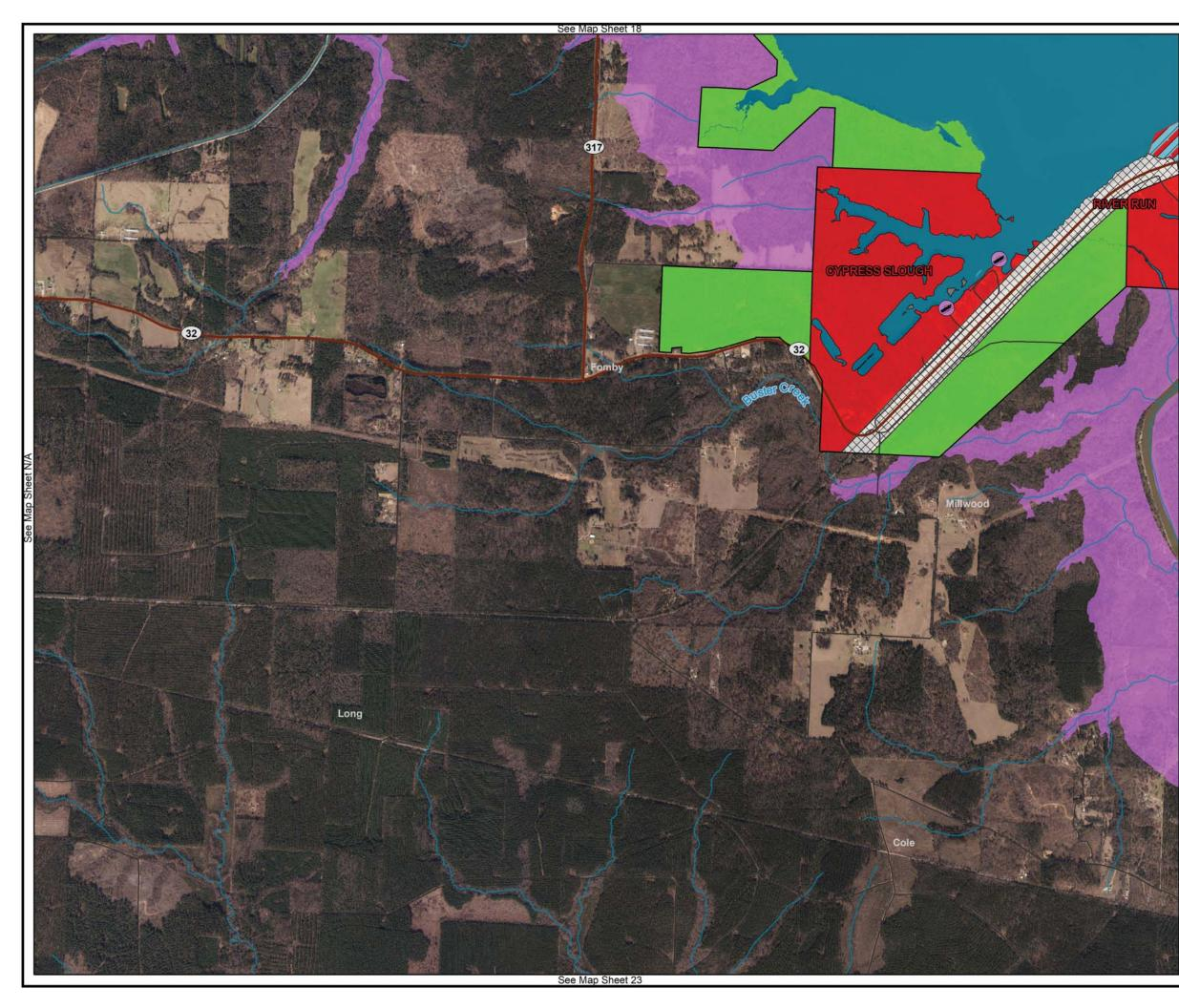


MASTER PLAN MILLWOOD LAKE

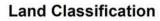
Imagery Date: 2017



See Map Sheet N/A

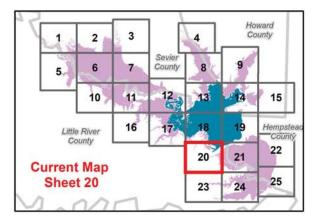


LAND CLASSIFICATION AND EASEMENTS




- HIGH DENSITY
- ENVIRONMENTALLY SENSITIVE
- NO ALLOCATION
- PROJECT OPERATIONS
- **RESTRICTED**
- OPEN RECREATION
- Flowage Easement

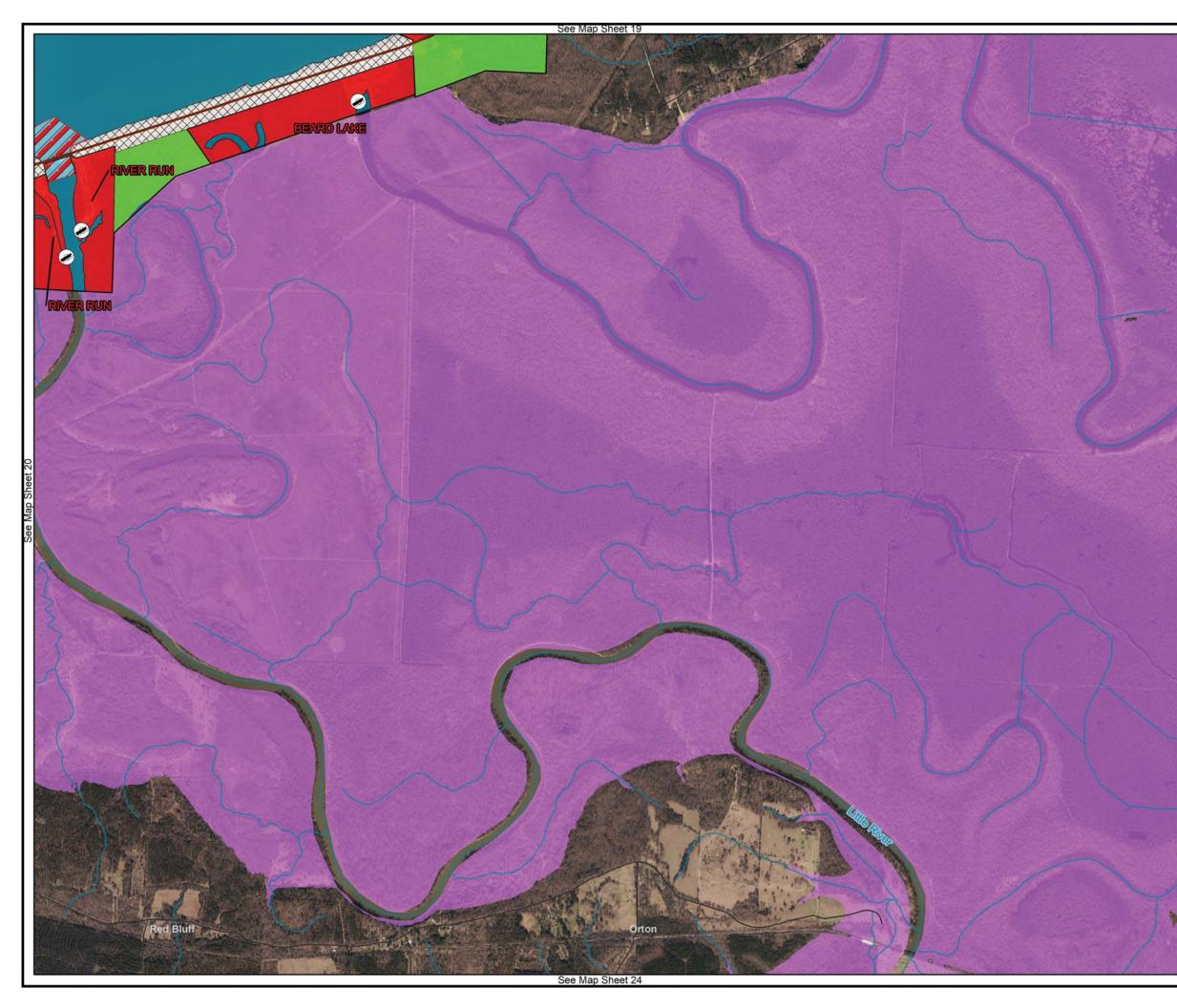





MASTER PLAN MILLWOOD LAKE

Imagery Date: 2017





LAND CLASSIFICATION AND EASEMENTS



HIGH DENSITY

ENVIRONMENTALLY SENSITIVE

NO ALLOCATION

PROJECT OPERATIONS

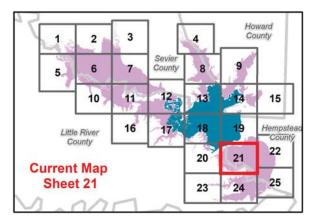
W RESTRICTED

OPEN RECREATION

Flowage Easement

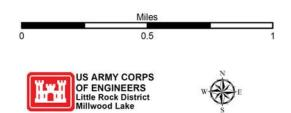


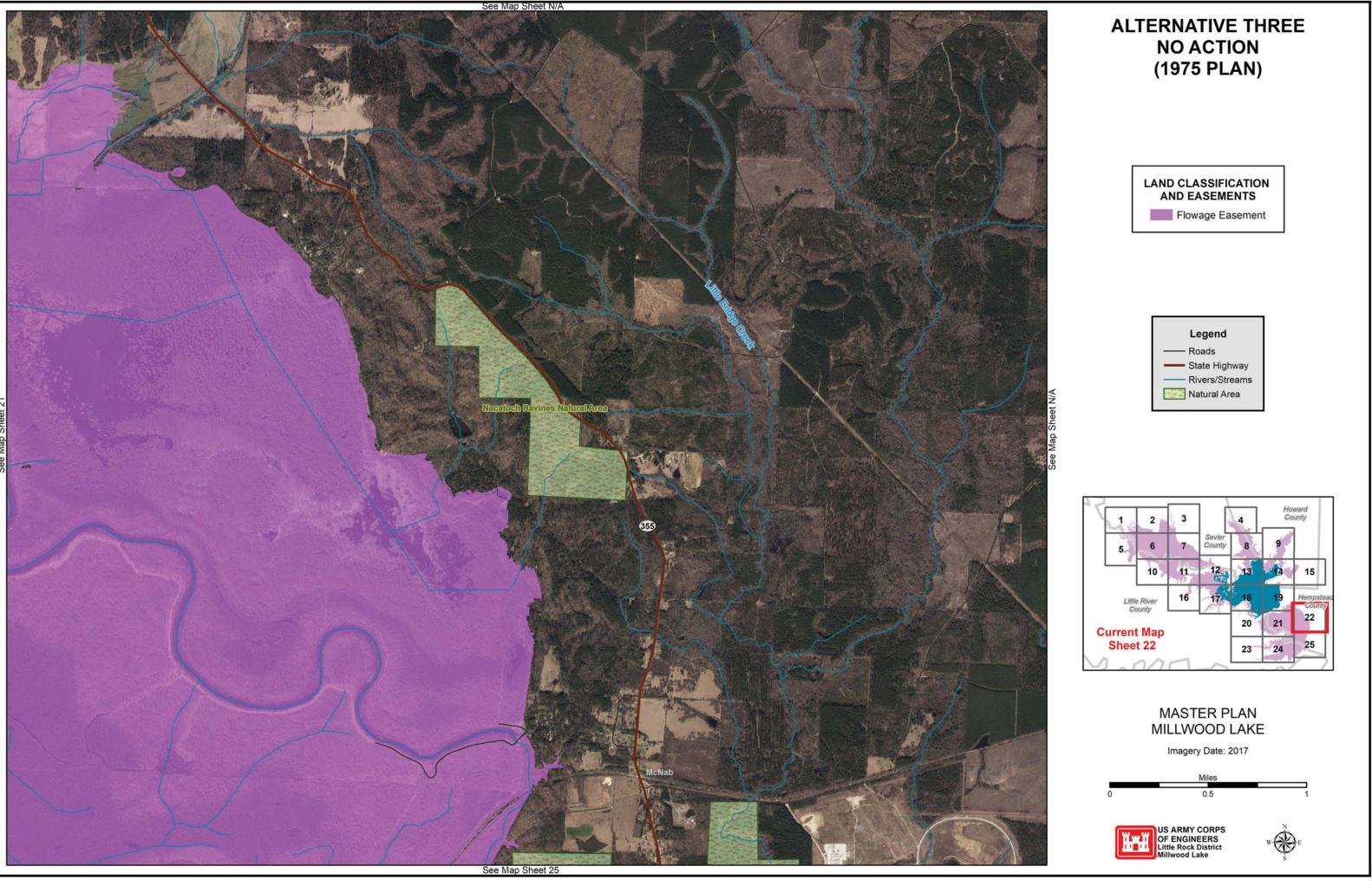


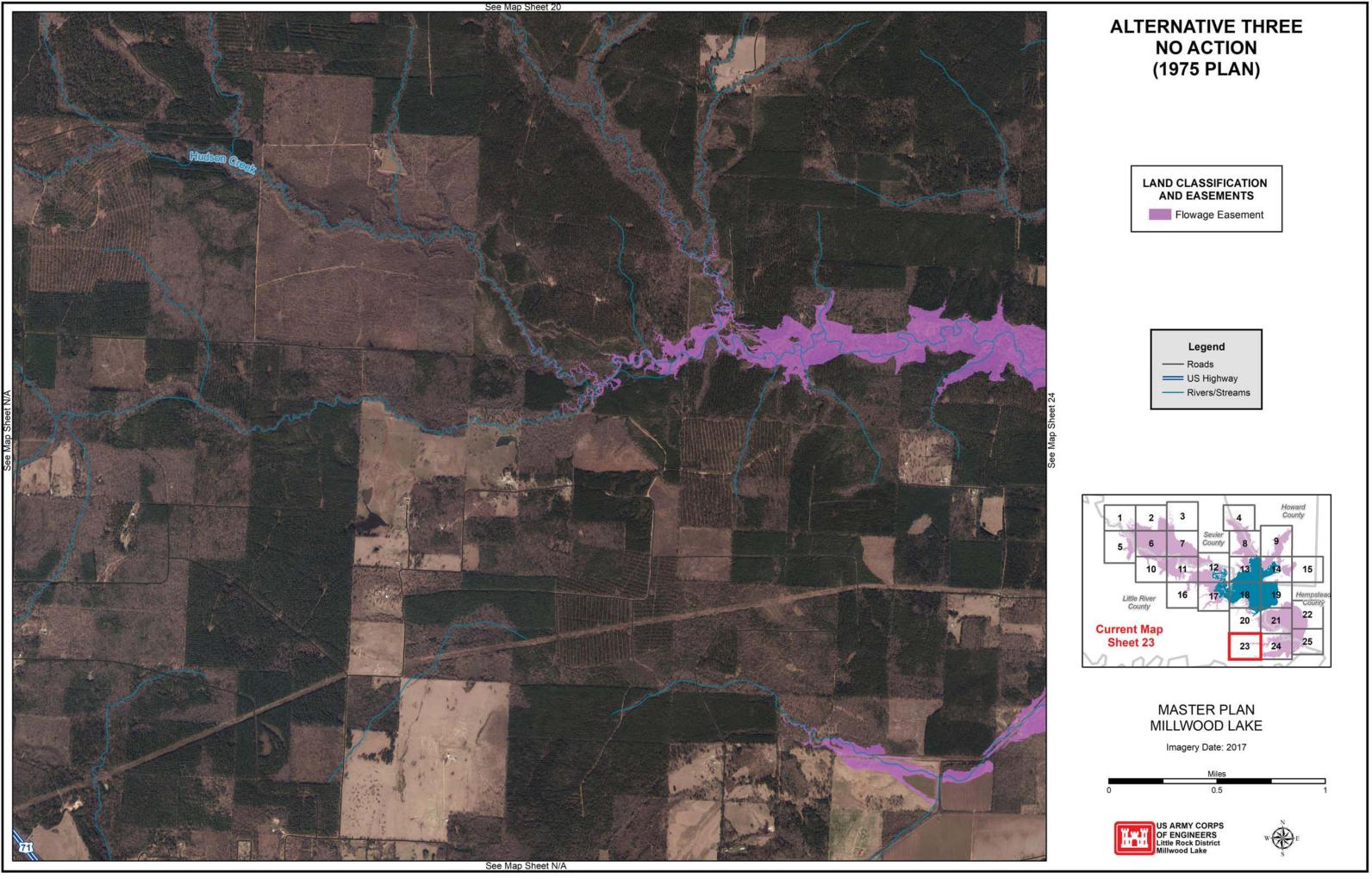


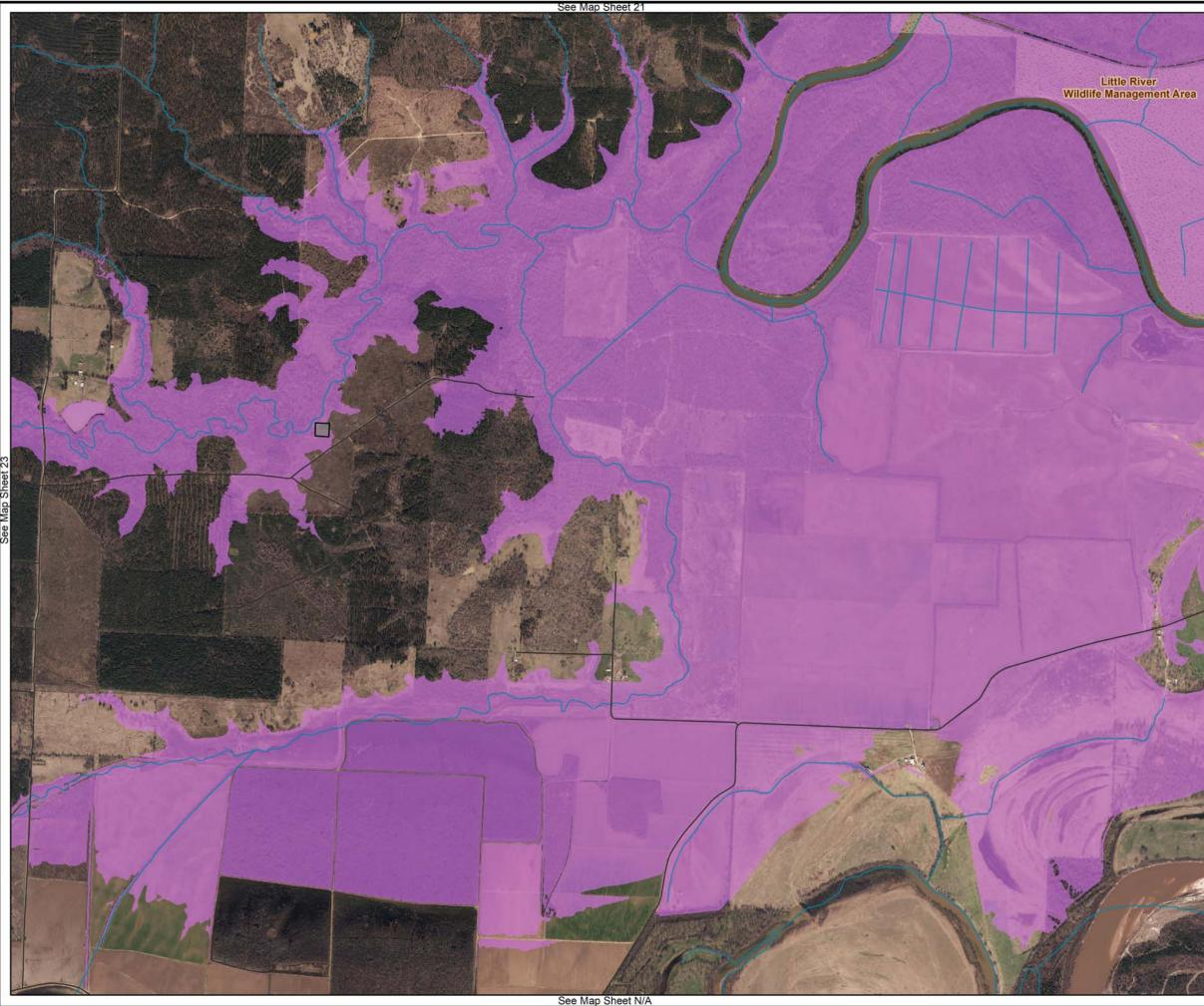
MASTER PLAN MILLWOOD LAKE

Imagery Date: 2017









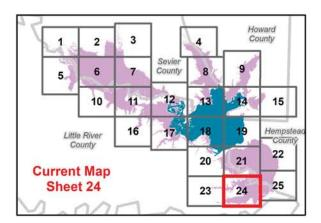
LAND CLASSIFICATION AND EASEMENTS

Land Classification


NO ALLOCATION

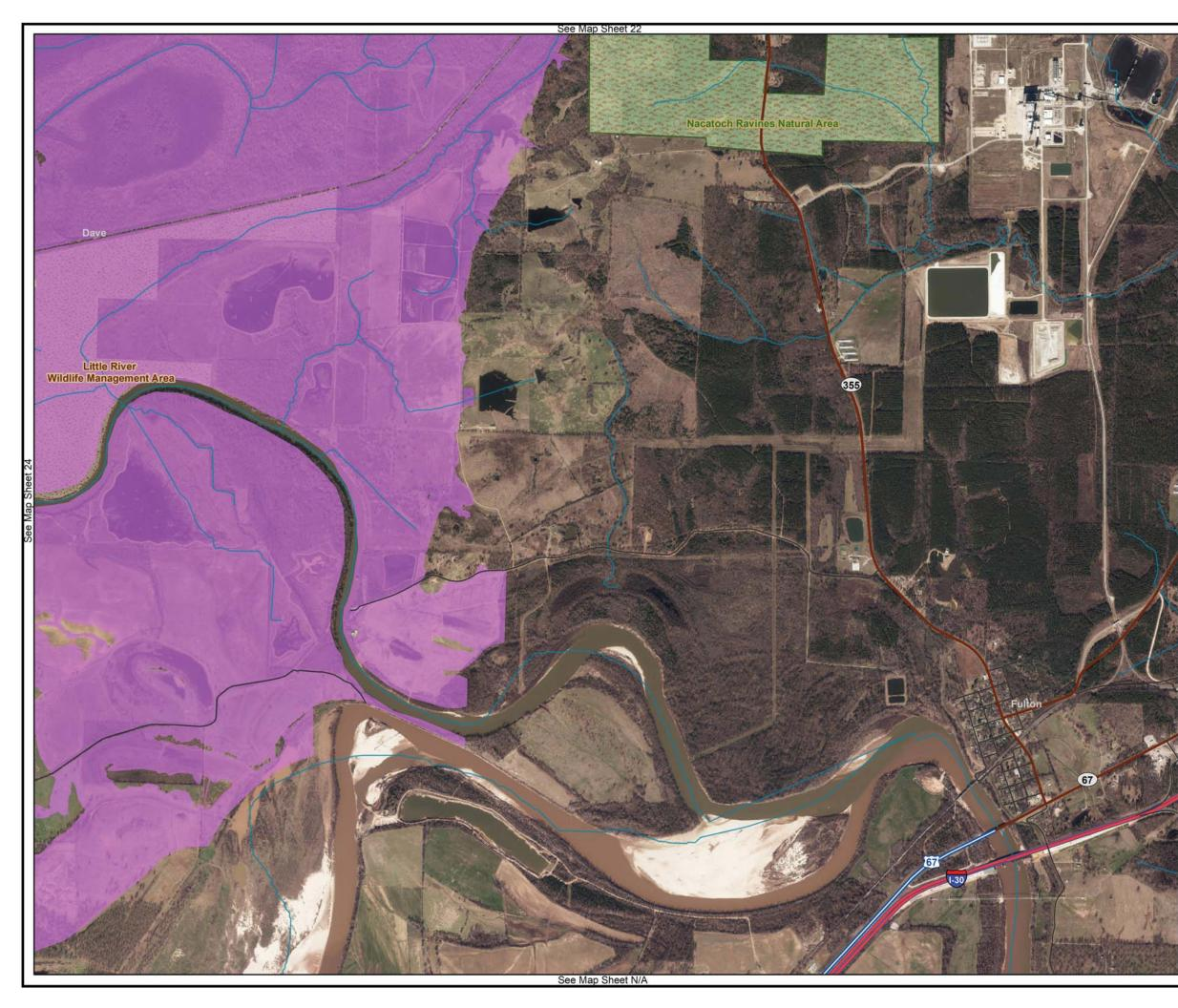
Flowage Easement





MASTER PLAN MILLWOOD LAKE

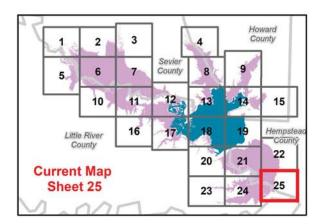




LAND CLASSIFICATION AND EASEMENTS


Flowage Easement



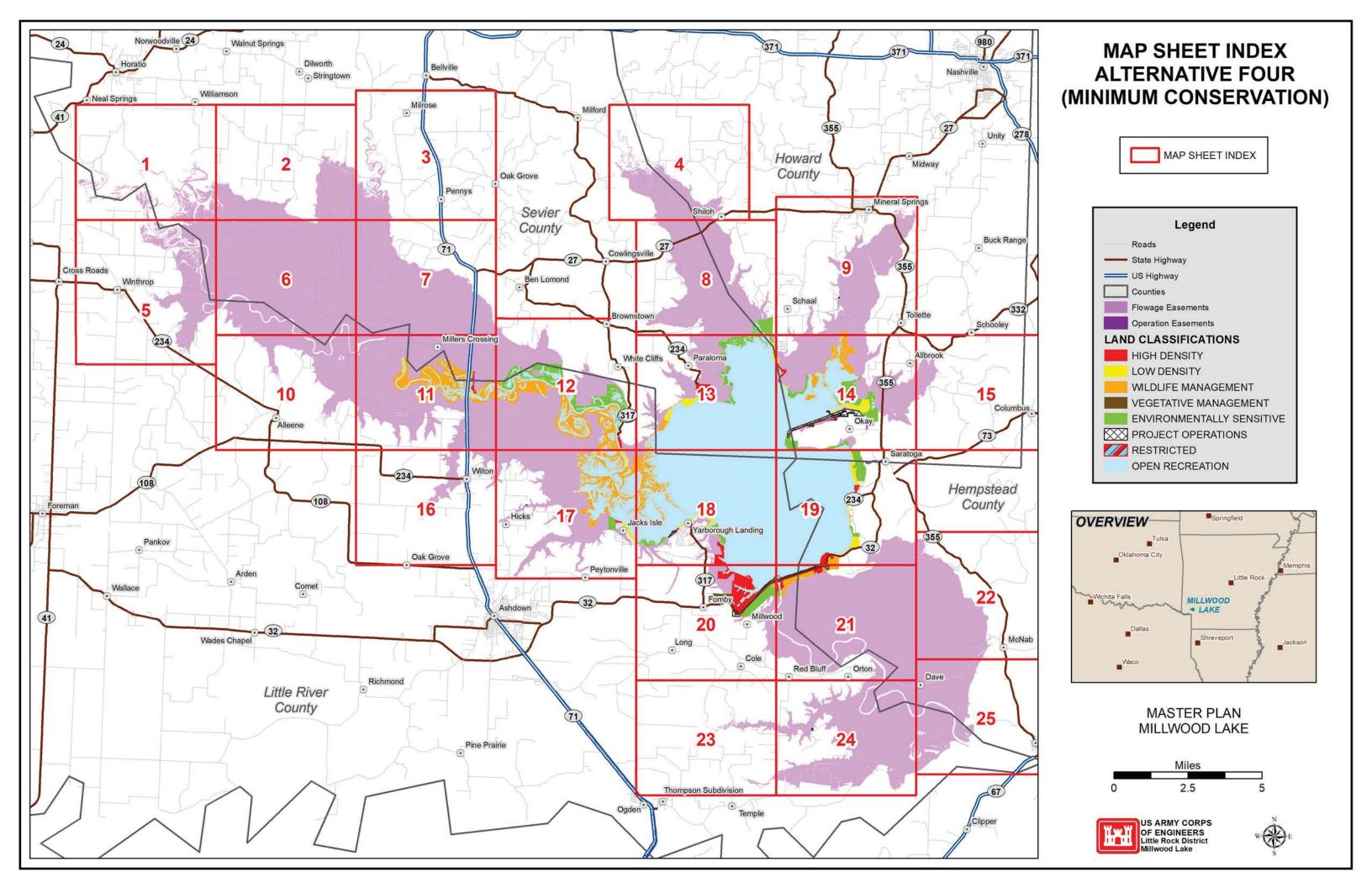


MASTER PLAN MILLWOOD LAKE

Imagery Date: 2017



ee Map Sheet N//

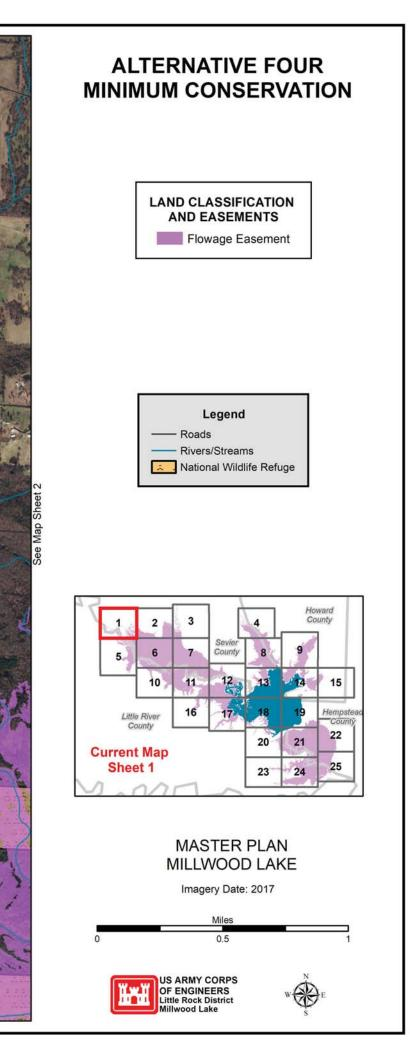


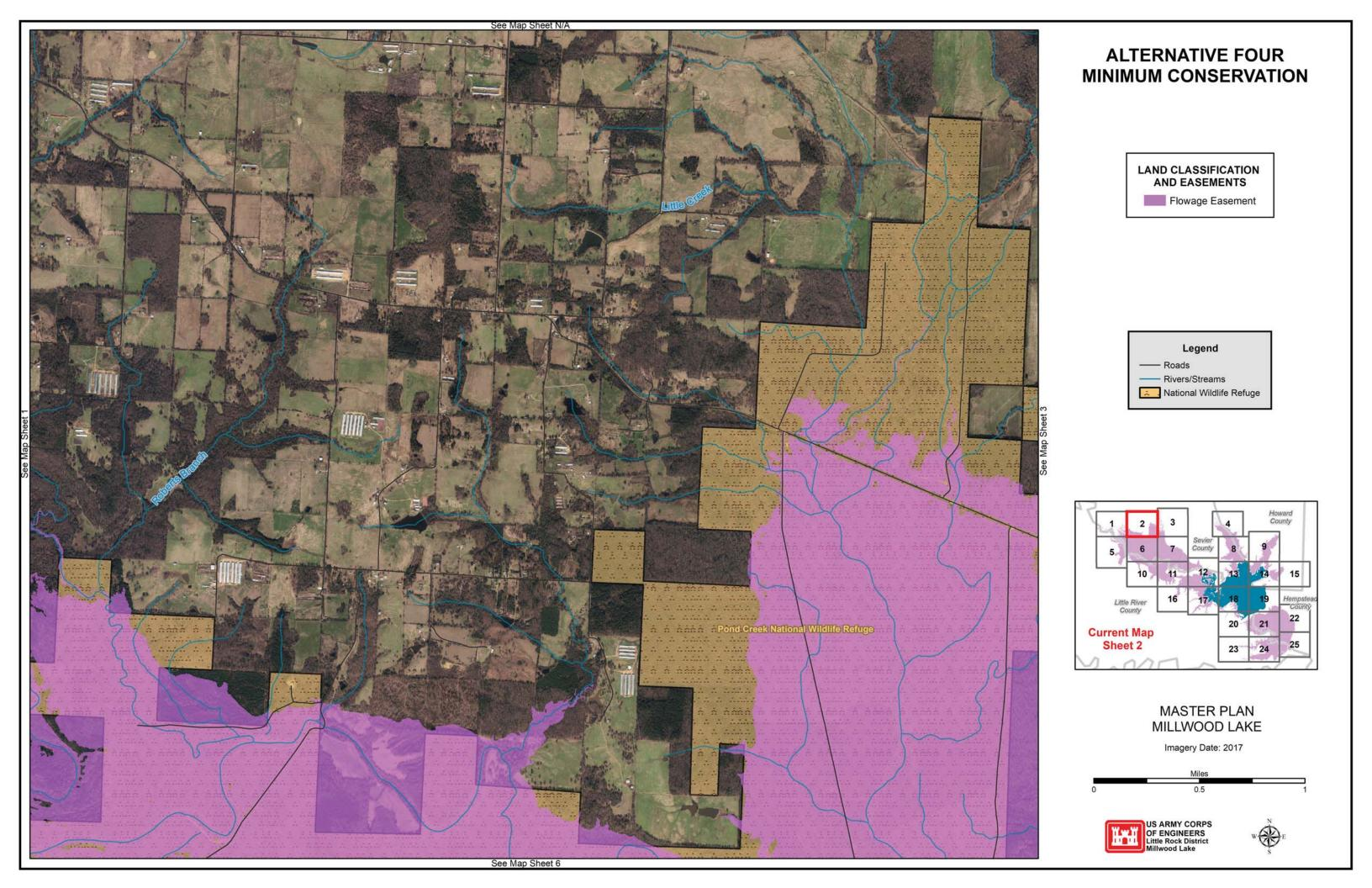
ee Map Sheet N/

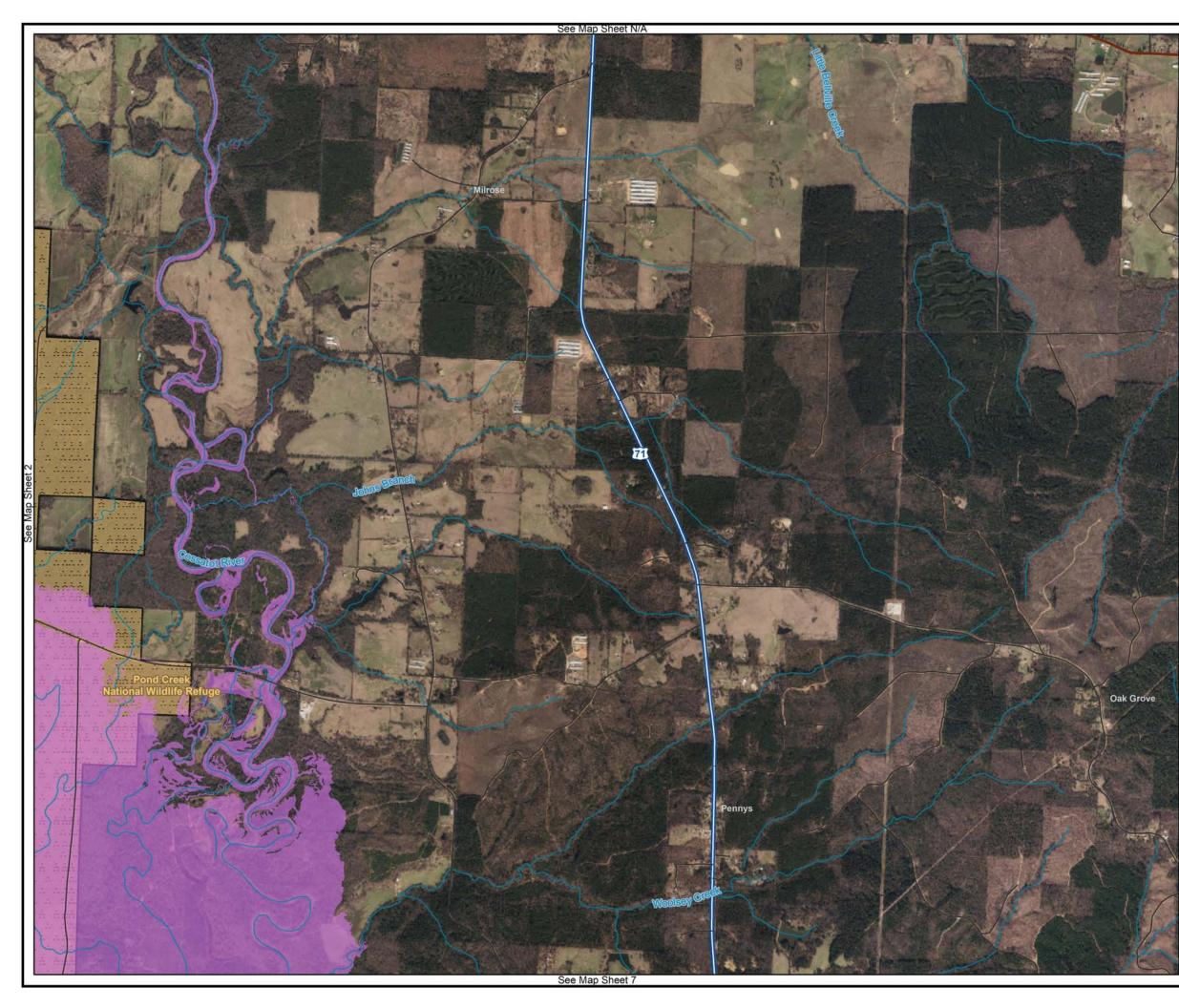
vildlife Refuge

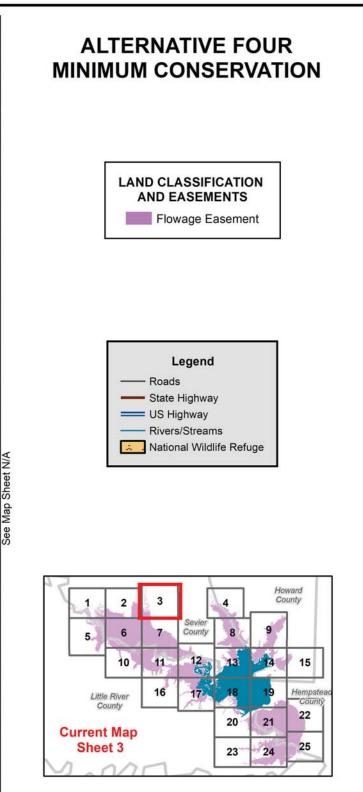







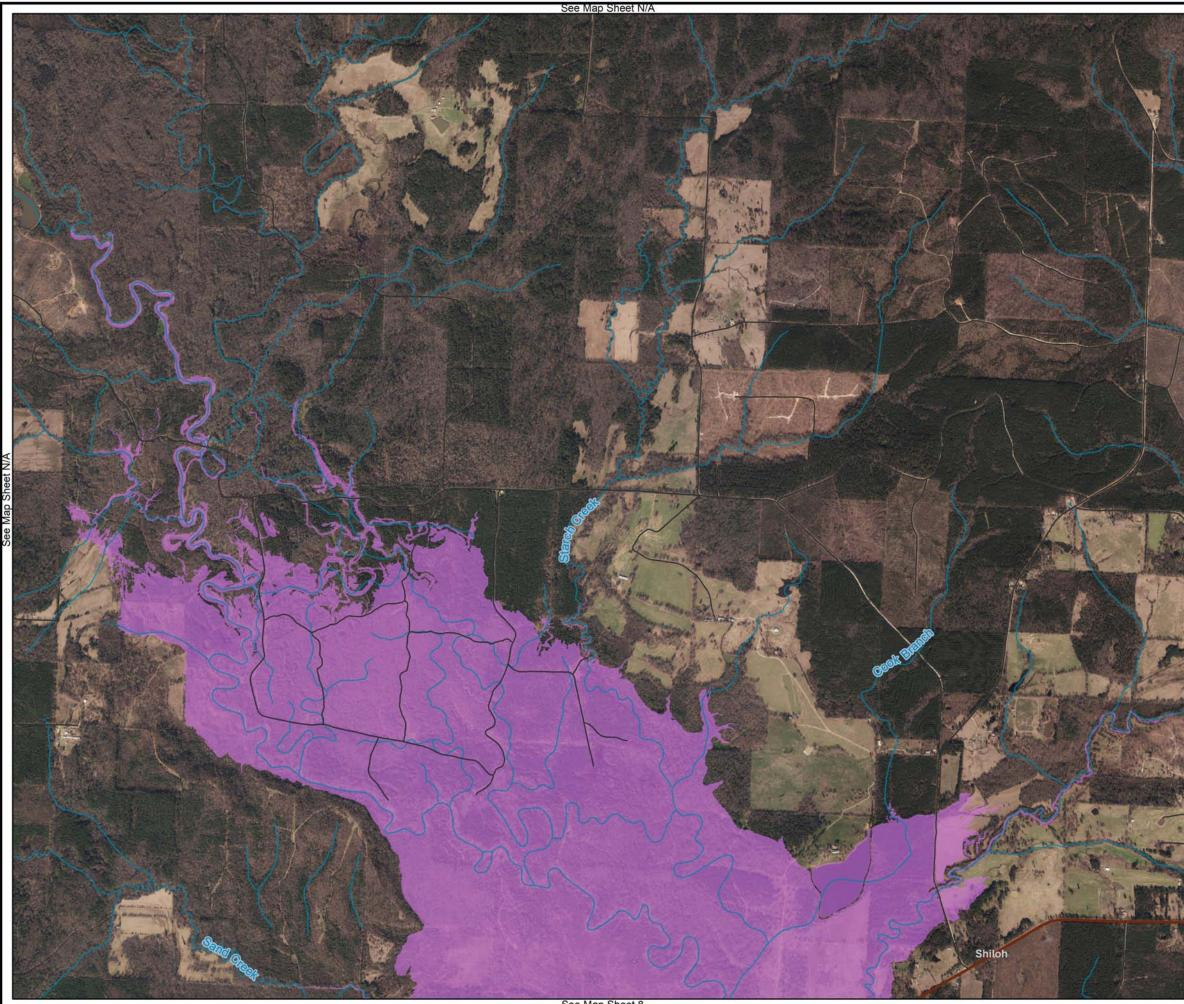


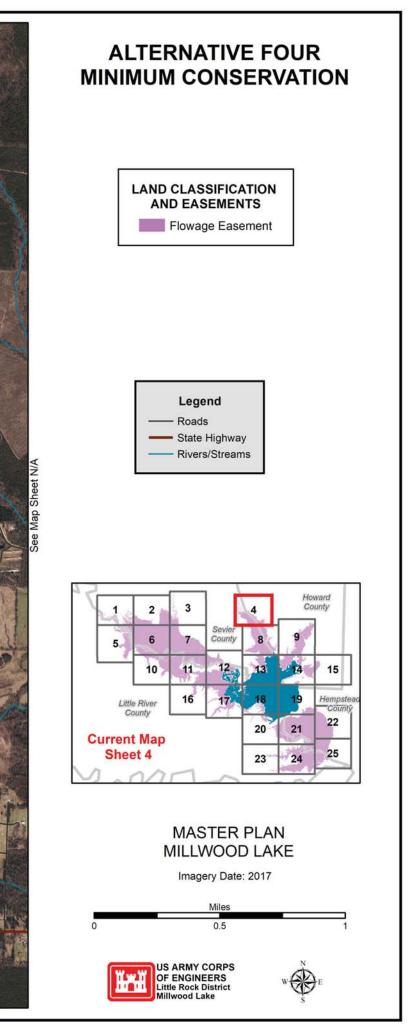


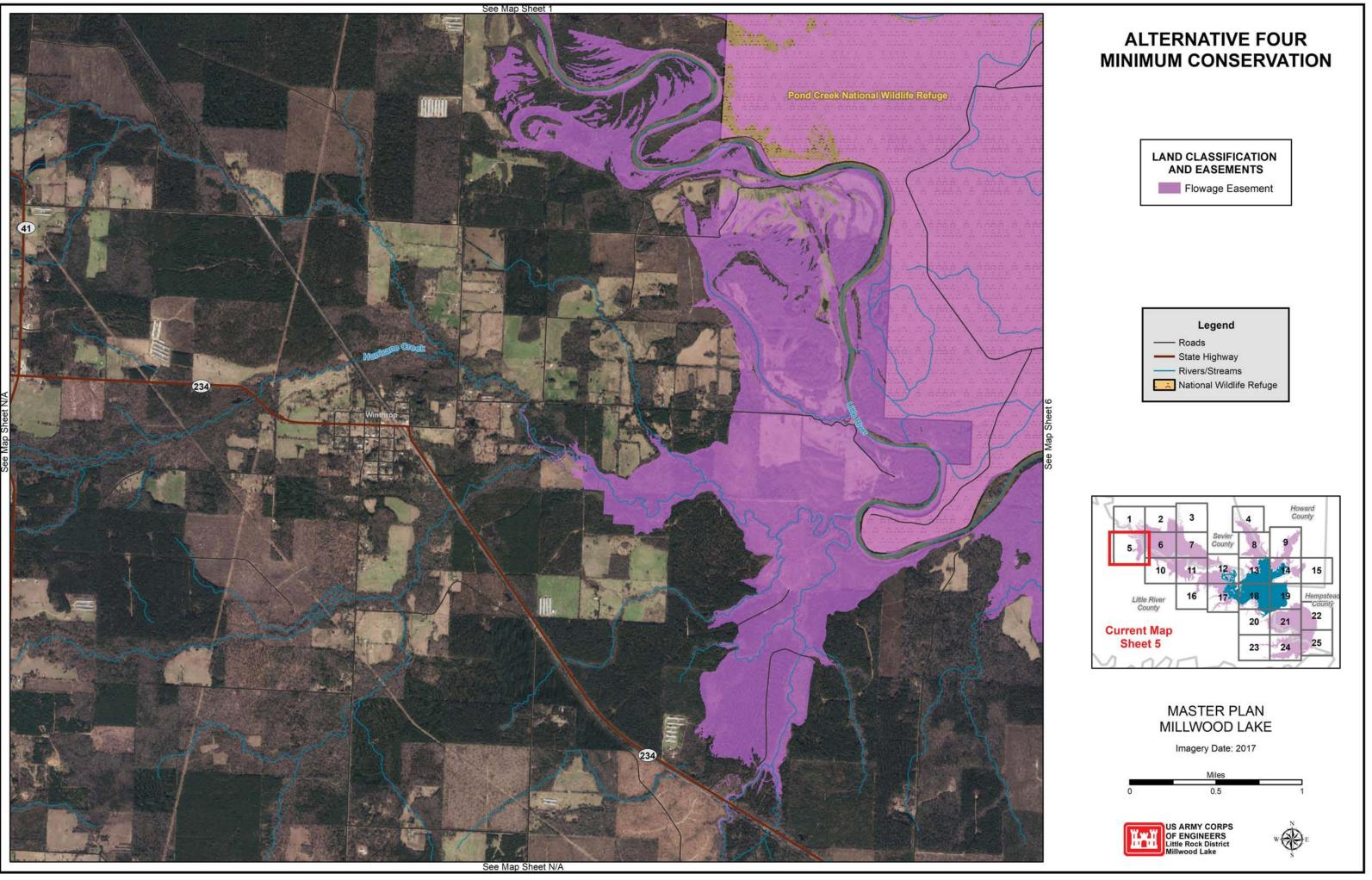


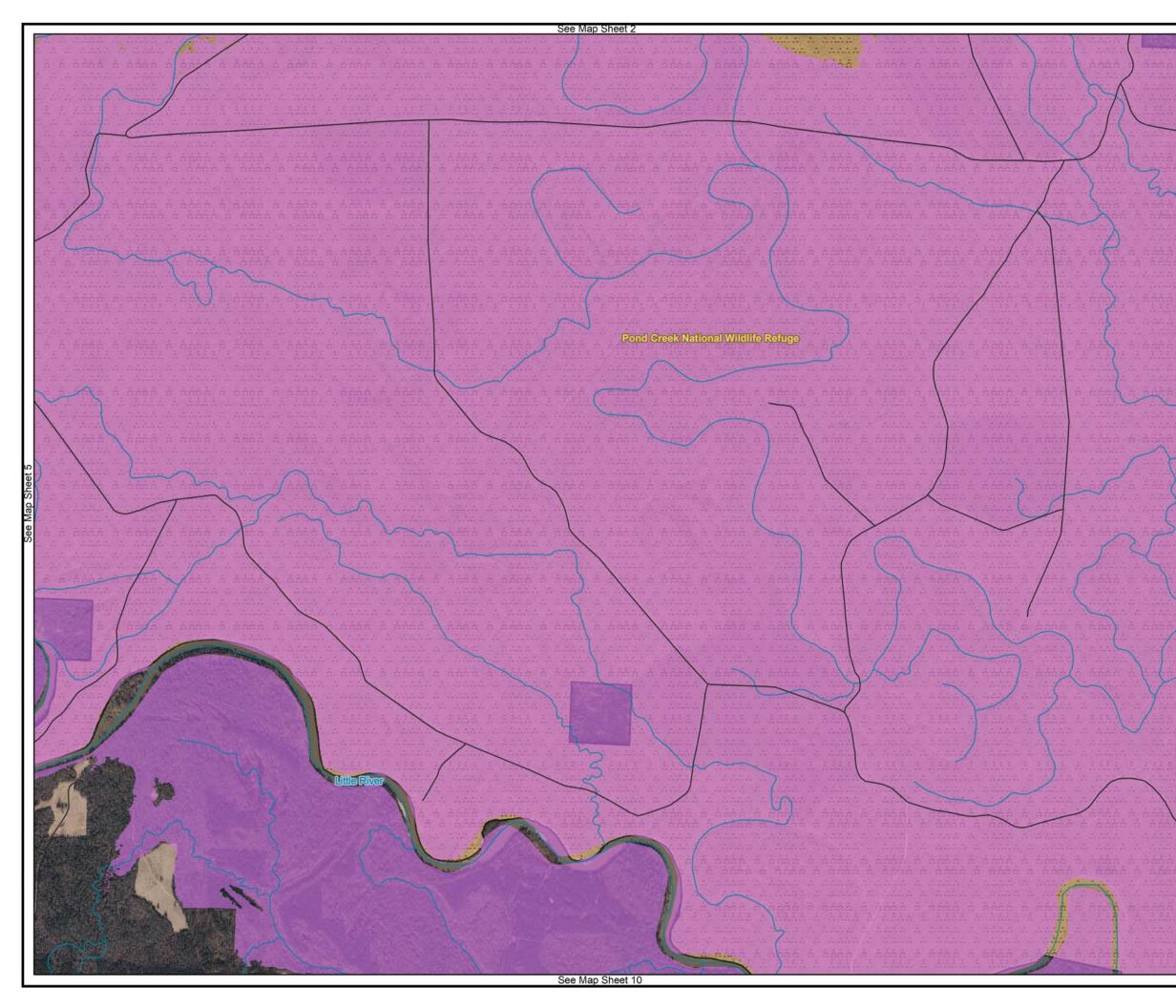
MASTER PLAN MILLWOOD LAKE

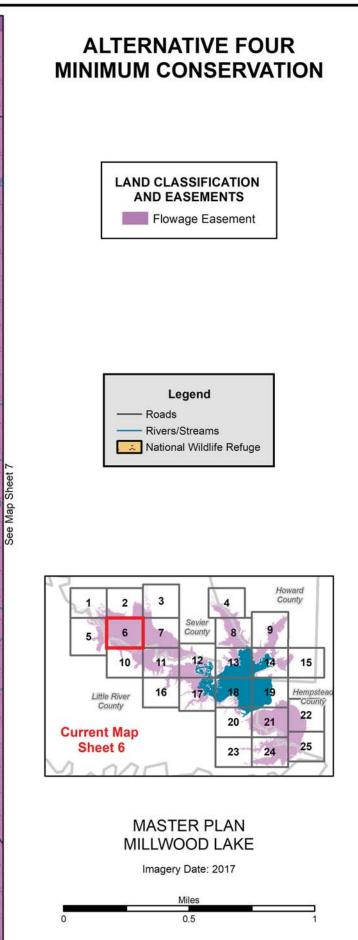








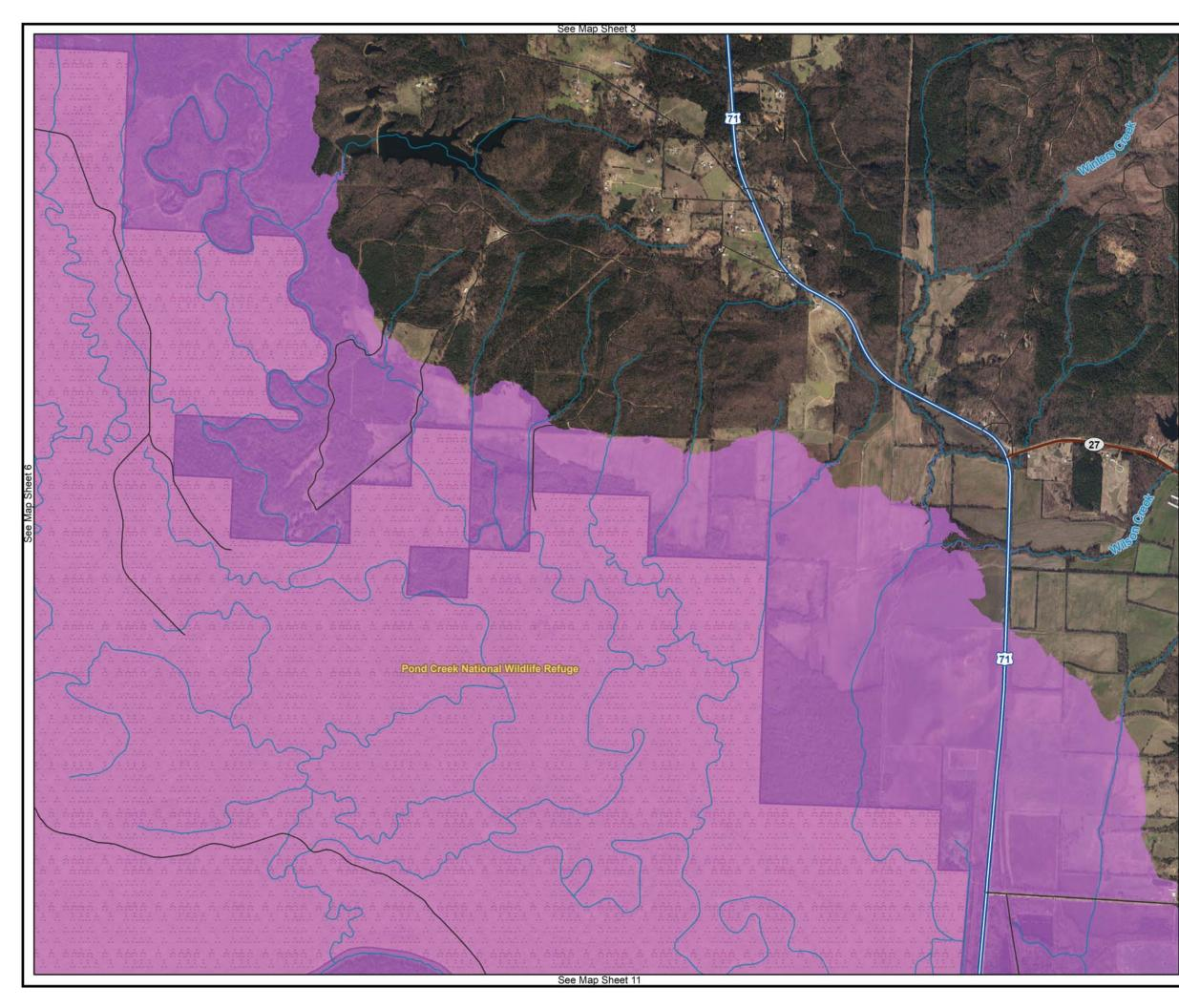




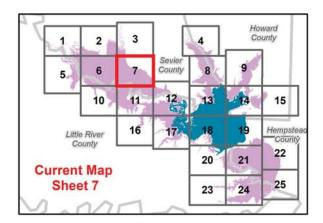
US ARMY CORPS OF ENGINEERS Little Rock District Millwood Lake

w 🏵

H.




<section-header> ALTERNATIVE FOUR JUNICOUSCIENCIALISA LAND CLASSIFICATION AND EASEMENTS Image Fasement




MASTER PLAN MILLWOOD LAKE

Imagery Date: 2017



see Map Sheet N



LAND CLASSIFICATION AND EASEMENTS

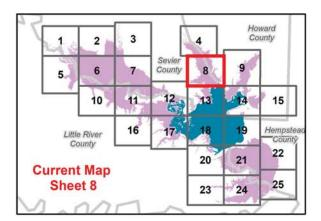
Flowage Easement

Land Classification


ENVIRONMENTALLY SENSITIVE

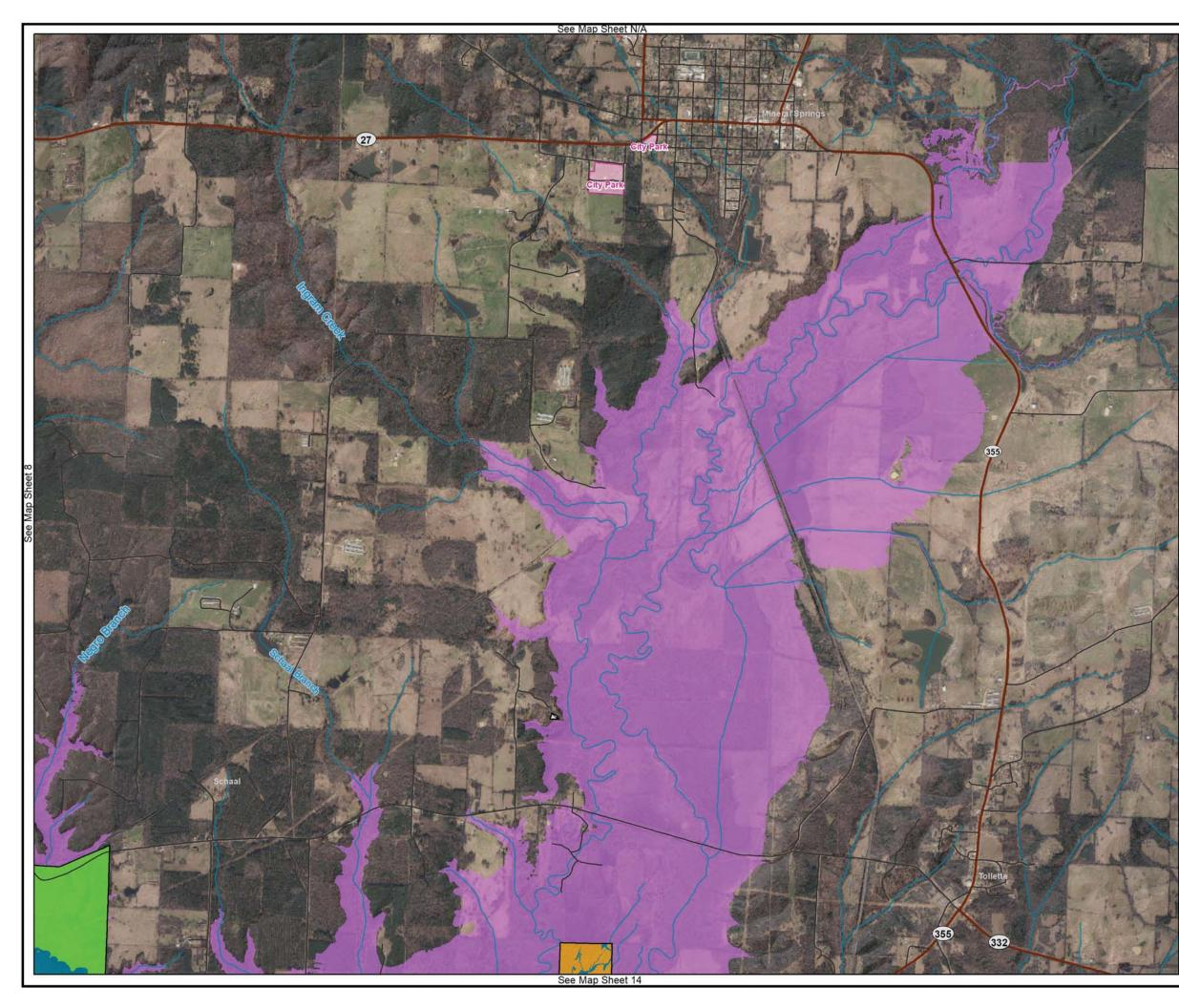
OPEN RECREATION





MASTER PLAN MILLWOOD LAKE





LAND CLASSIFICATION AND EASEMENTS

Flowage Easement

Land Classification

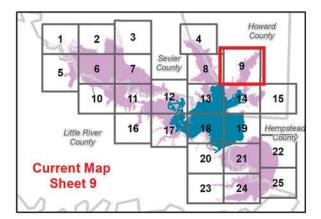
WILDLIFE MANAGEMENT

ENVIRONMENTALLY SENSITIVE

PROJECT OPERATIONS


OPEN RECREATION



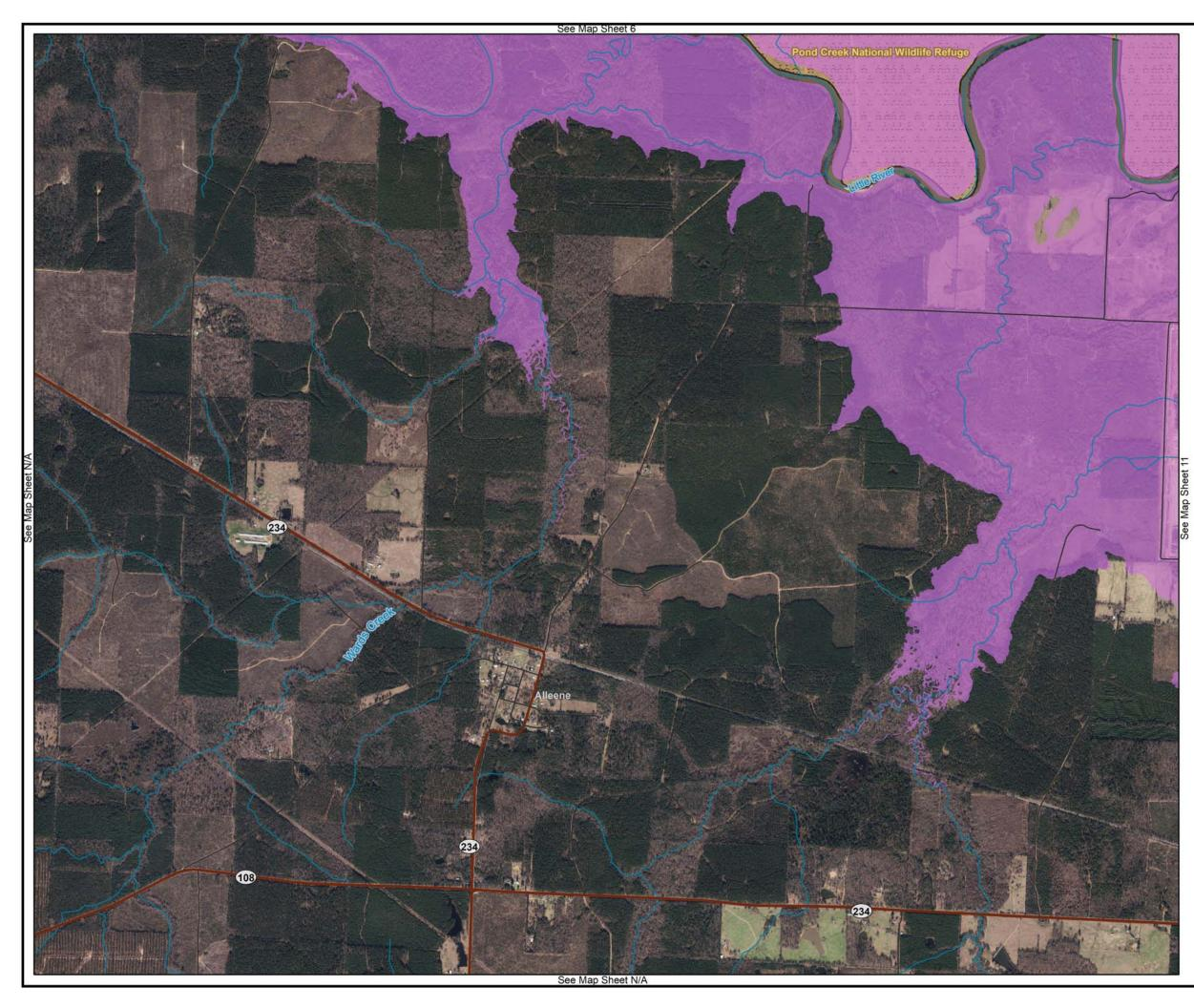


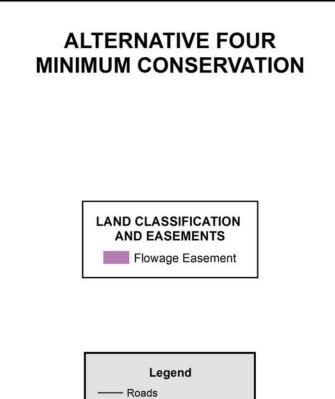
MASTER PLAN MILLWOOD LAKE

Imagery Date: 2017

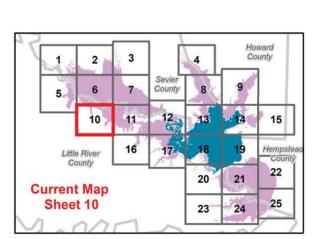


ee Map Sheet N/A




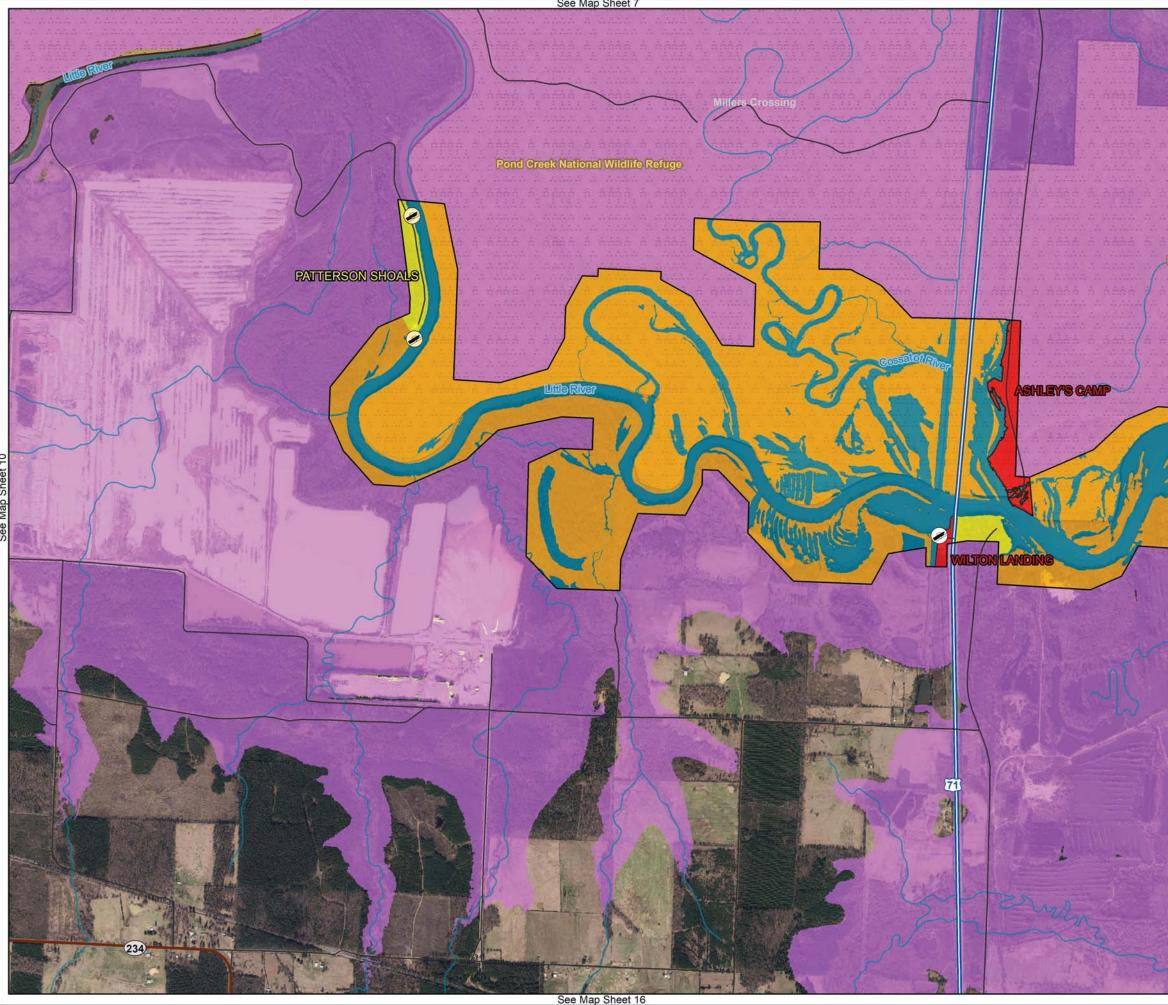


State Highway
 Rivers/Streams
 National Wildlife Refuge



MASTER PLAN MILLWOOD LAKE





LAND CLASSIFICATION AND EASEMENTS

Flowage Easement

Land Classification

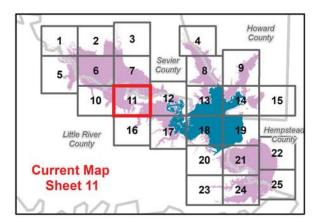
HIGH DENSITY

LOW DENSITY


WILDLIFE MANAGEMENT

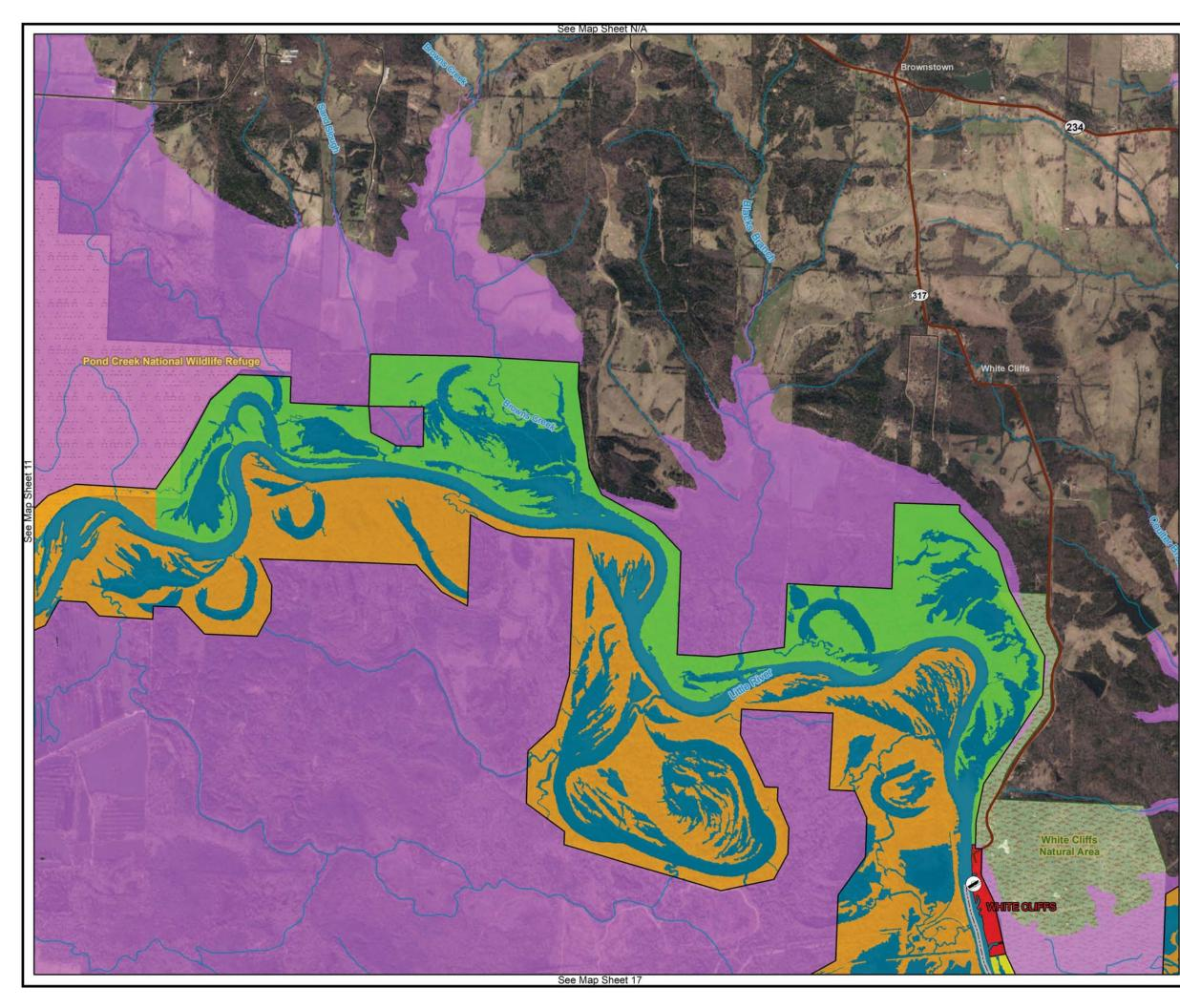
OPEN RECREATION





MASTER PLAN MILLWOOD LAKE





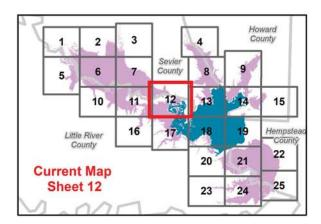
LAND CLASSIFICATION AND EASEMENTS

Flowage Easement

Land Classification


- HIGH DENSITY
- LOW DENSITY
 - WILDLIFE MANAGEMENT
- ENVIRONMENTALLY SENSITIVE
- OPEN RECREATION



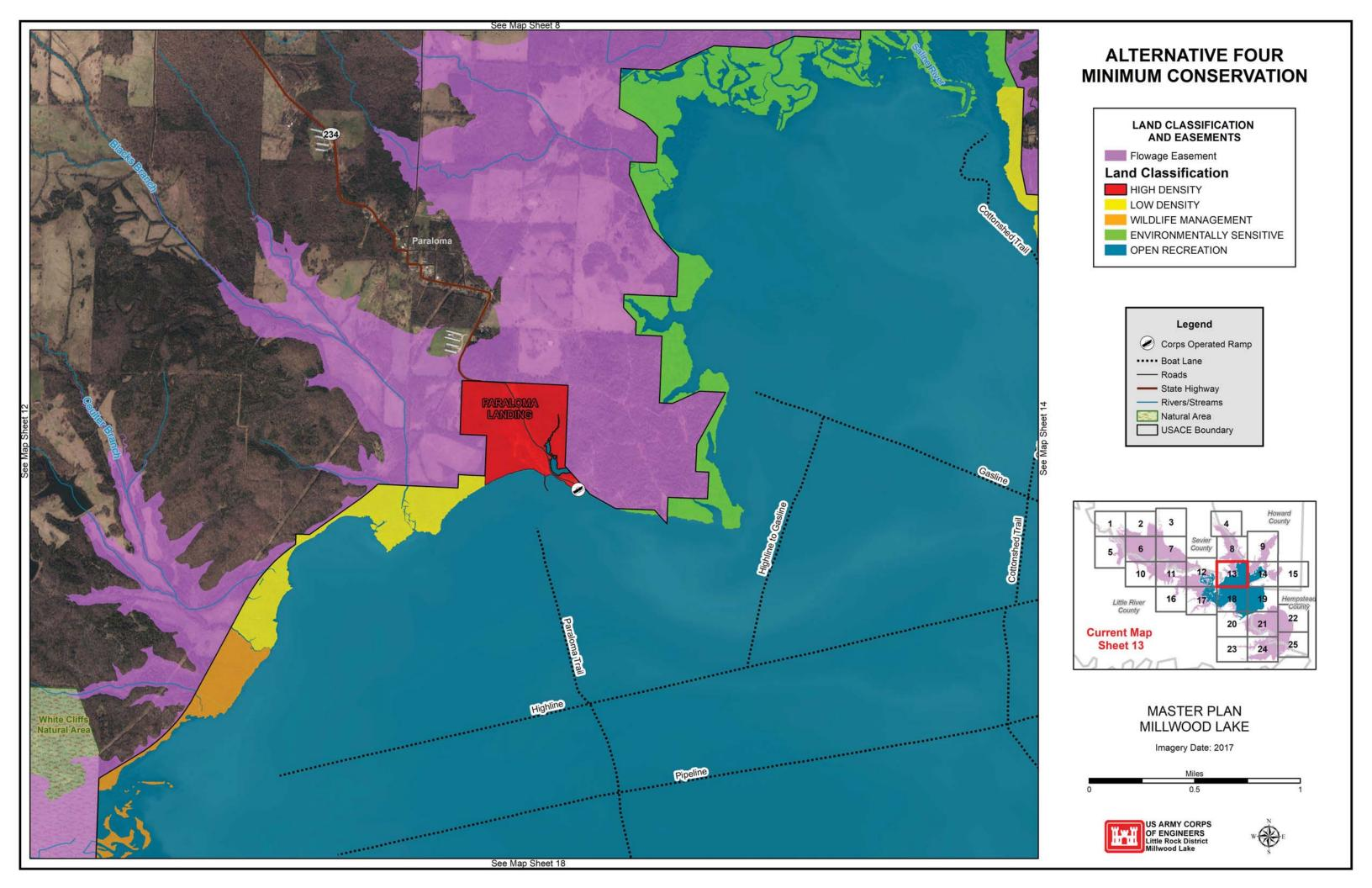


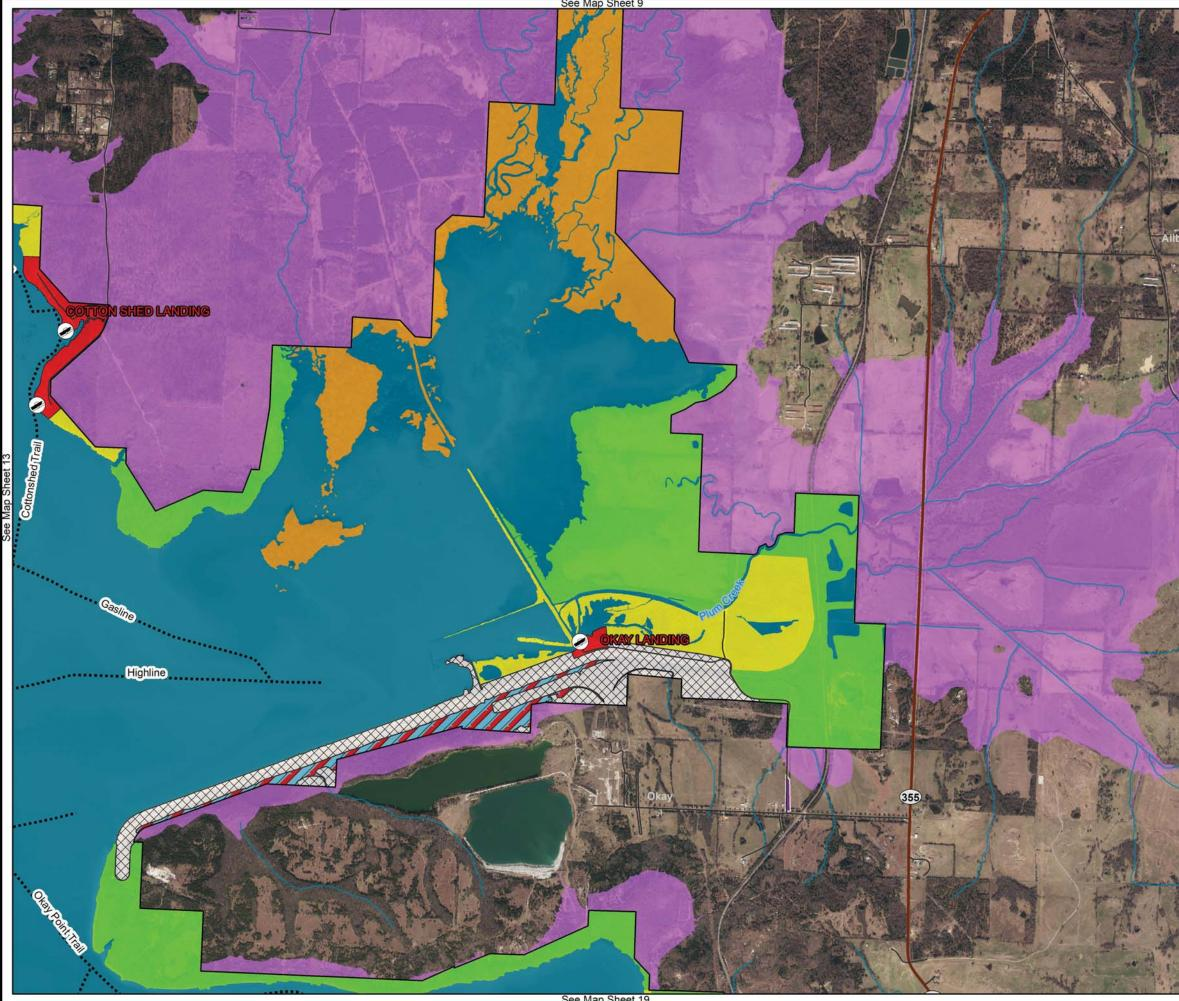
MASTER PLAN MILLWOOD LAKE

Imagery Date: 2017



te Map Sheet 13







Operation Easement

Flowage Easement

Land Classification


HIGH DENSITY

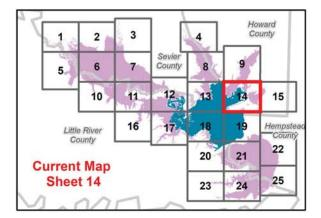
LOW DENSITY

WILDLIFE MANAGEMENT


- ENVIRONMENTALLY SENSITIVE
- PROJECT OPERATIONS
- RESTRICTED
- OPEN RECREATION

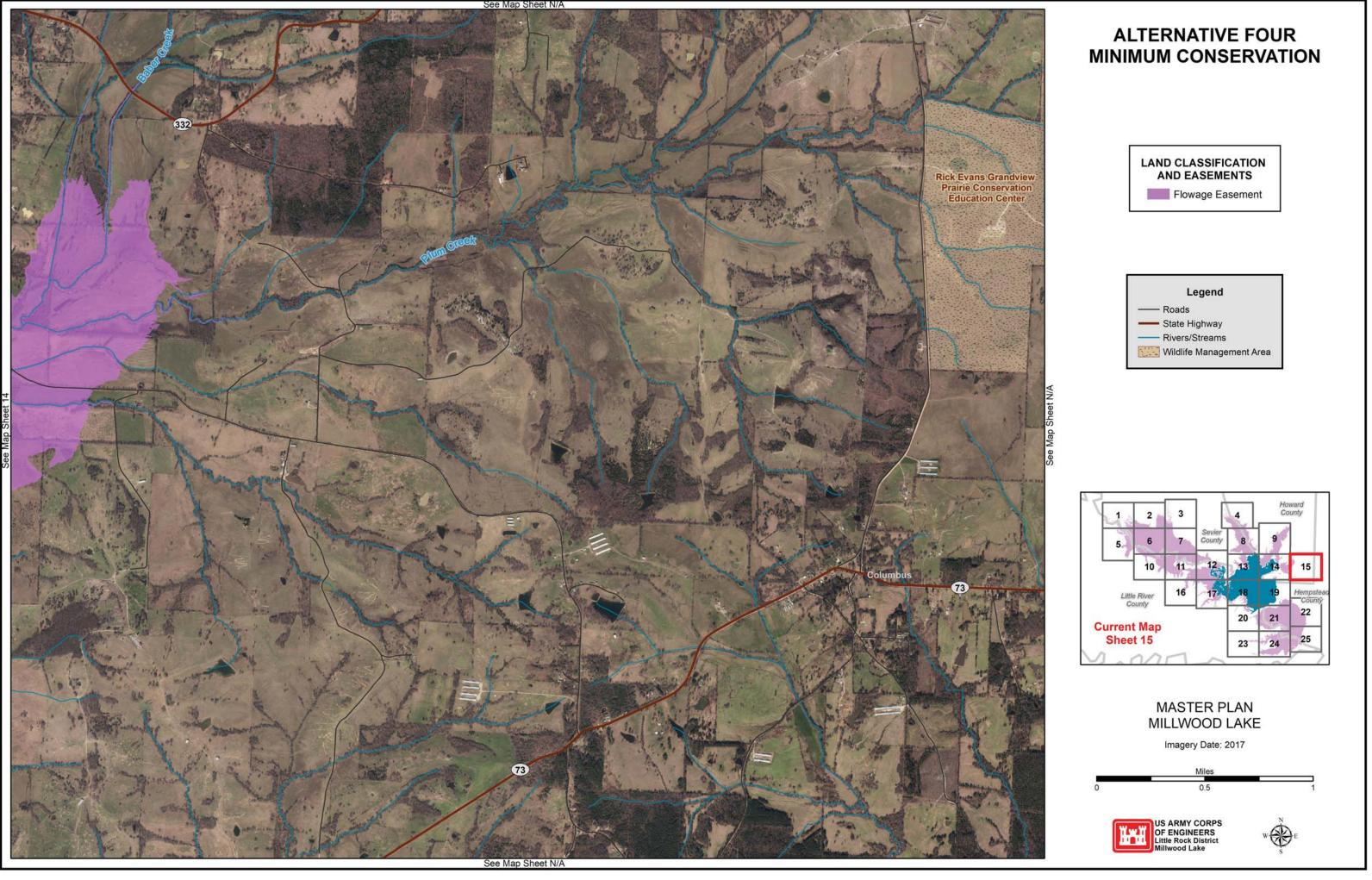
Legend




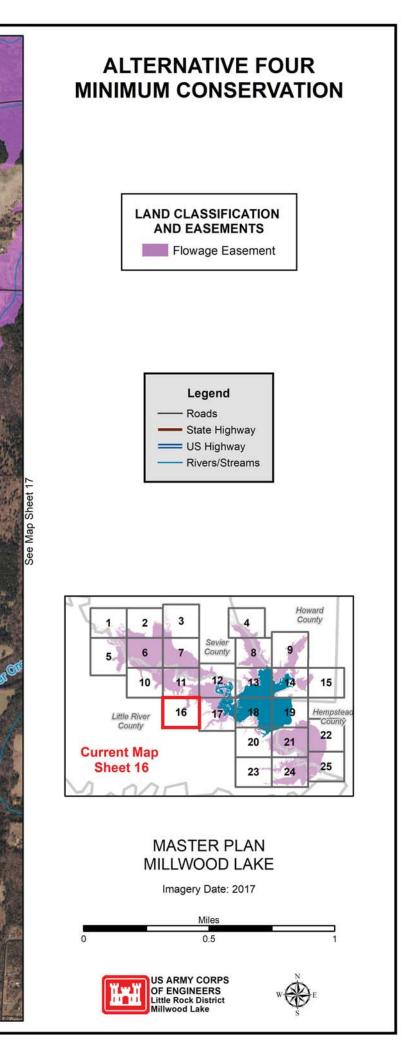


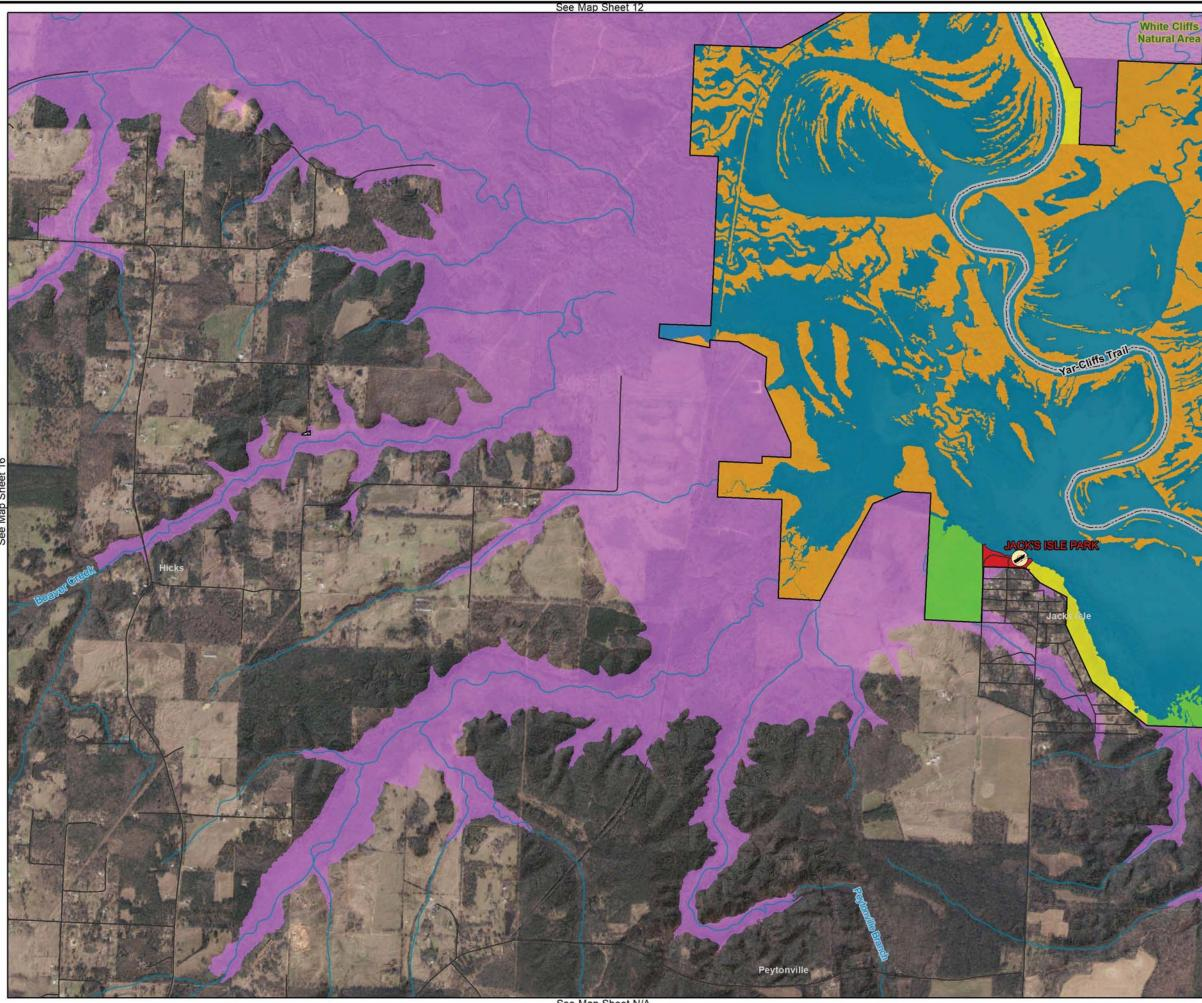
MASTER PLAN MILLWOOD LAKE











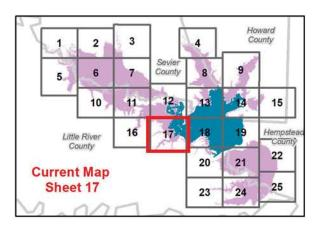
LAND CLASSIFICATION AND EASEMENTS

Flowage Easement

Land Classification


- HIGH DENSITY
- LOW DENSITY
- WILDLIFE MANAGEMENT
- ENVIRONMENTALLY SENSITIVE
- PROJECT OPERATIONS
- OPEN RECREATION

Legend County Operated Ramp Proposed Boat Lane Roads Rivers/Streams Natural Area USACE Boundary



MASTER PLAN MILLWOOD LAKE

Imagery Date: 2017



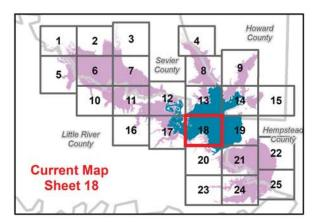


LAND CLASSIFICATION AND EASEMENTS

- Flowage Easement
- Land Classification
- HIGH DENSITY
 - LOW DENSITY
- WILDLIFE MANAGEMENT
- ENVIRONMENTALLY SENSITIVE
- PROJECT OPERATIONS
- **KESTRICTED**
- OPEN RECREATION


Legend

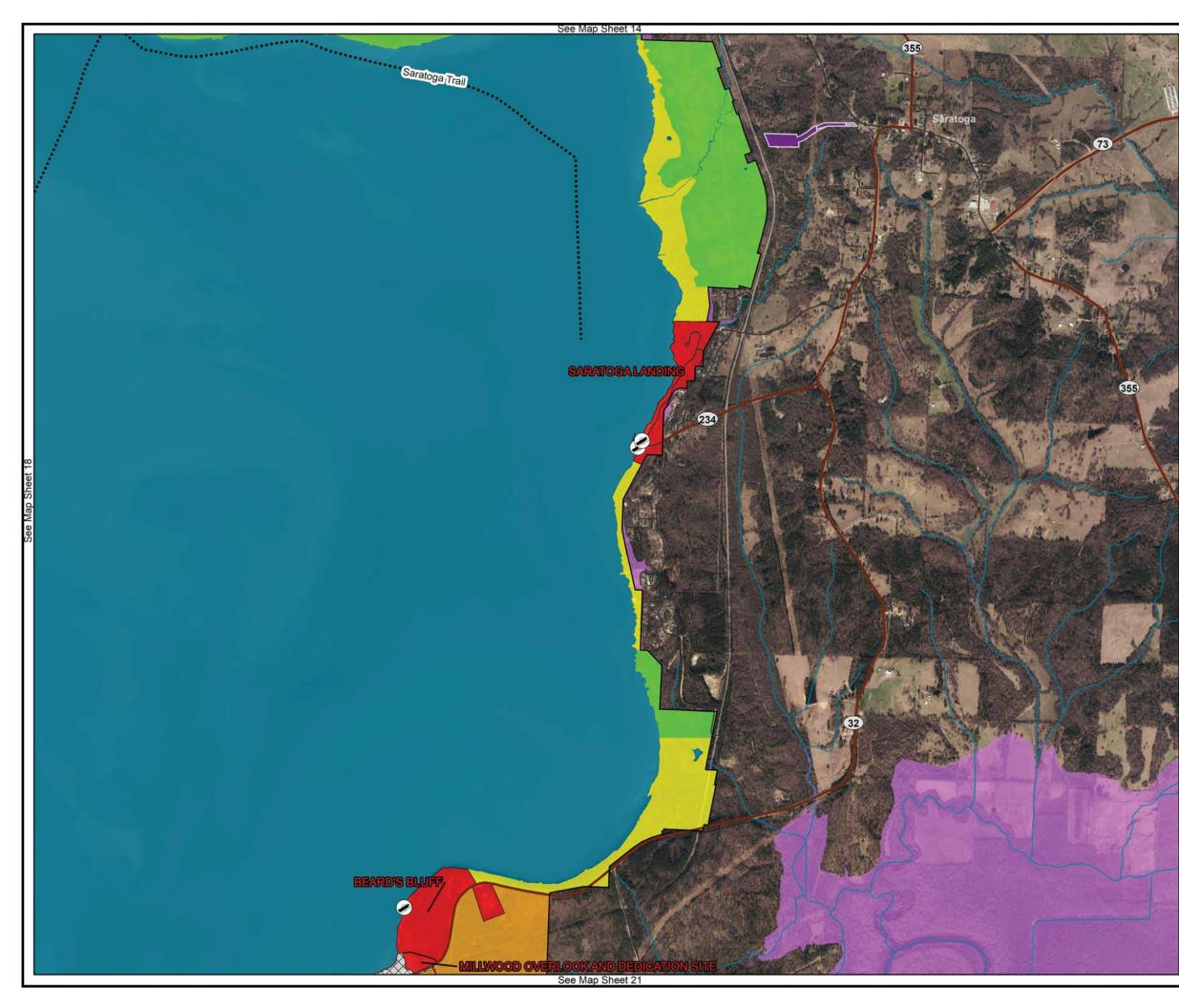
County Operated Ramp Boat Lane Proposed Boat Lane Roads State Highway Rivers/Streams Natural Area USACE Boundary



MASTER PLAN MILLWOOD LAKE

Imagery Date: 2017



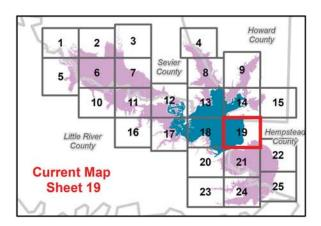


ALTERNATIVE FOUR MINIMUM CONSERVATION LAND CLASSIFICATION AND EASEMENTS


- Operation Easement Flowage Easement
- Land Classification
- HIGH DENSITY
- LOW DENSITY
- WILDLIFE MANAGEMENT
- ENVIRONMENTALLY SENSITIVE
- PROJECT OPERATIONS
- OPEN RECREATION

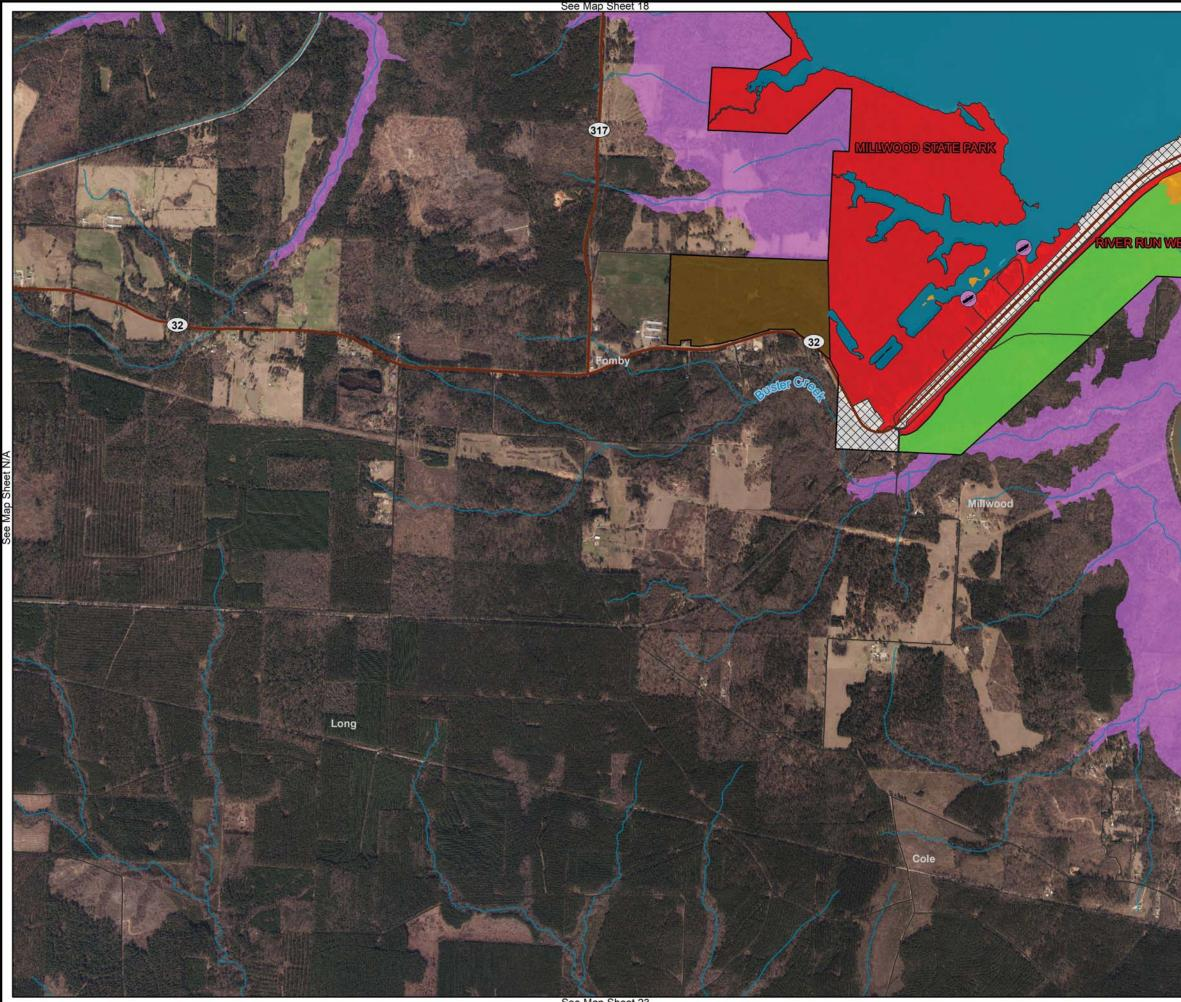
Legend

- Corps Operated Ramp
- ····· Boat Lane
- ----- Roads
- ----- State Highway - Rivers/Streams
- USACE Boundary



MASTER PLAN MILLWOOD LAKE

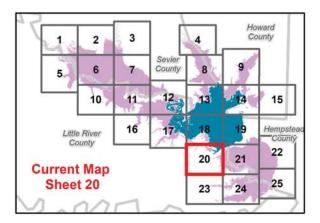





LAND CLASSIFICATION AND EASEMENTS

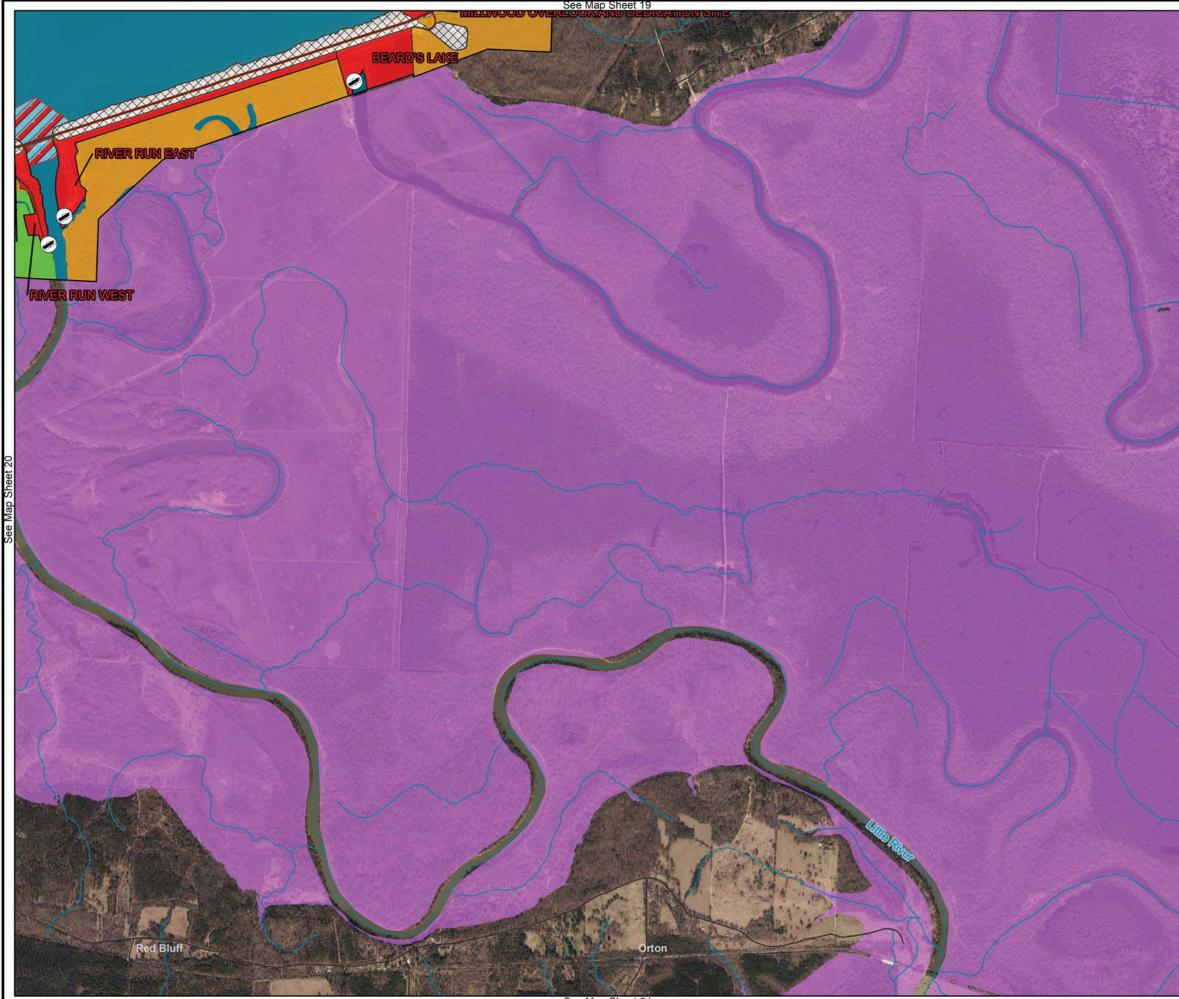
- Flowage Easement
- Land Classification HIGH DENSITY WILDLIFE MANAGEMENT VEGETATIVE MANAGEMENT ENVIRONMENTALLY SENSITIVE **PROJECT OPERATIONS KESTRICTED**
- OPEN RECREATION





MASTER PLAN MILLWOOD LAKE



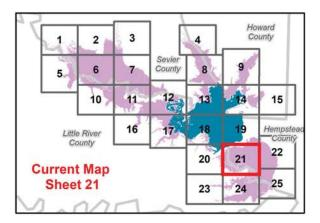


LAND CLASSIFICATION AND EASEMENTS




Legend


| Corps Operated Ramp |
|--------------------------|
| Roads |
| State Highway |
| Rivers/Streams |
| Wildlife Management Area |
| USACE Boundary |
| |

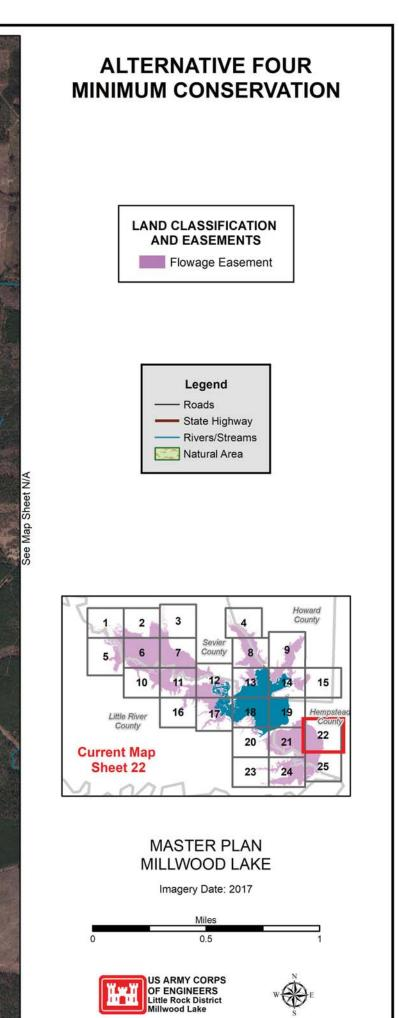



MASTER PLAN MILLWOOD LAKE

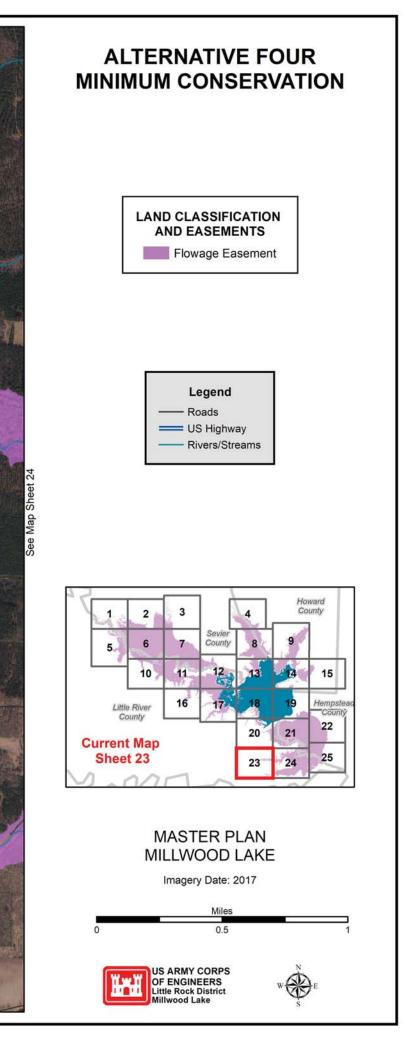
Imagery Date: 2017

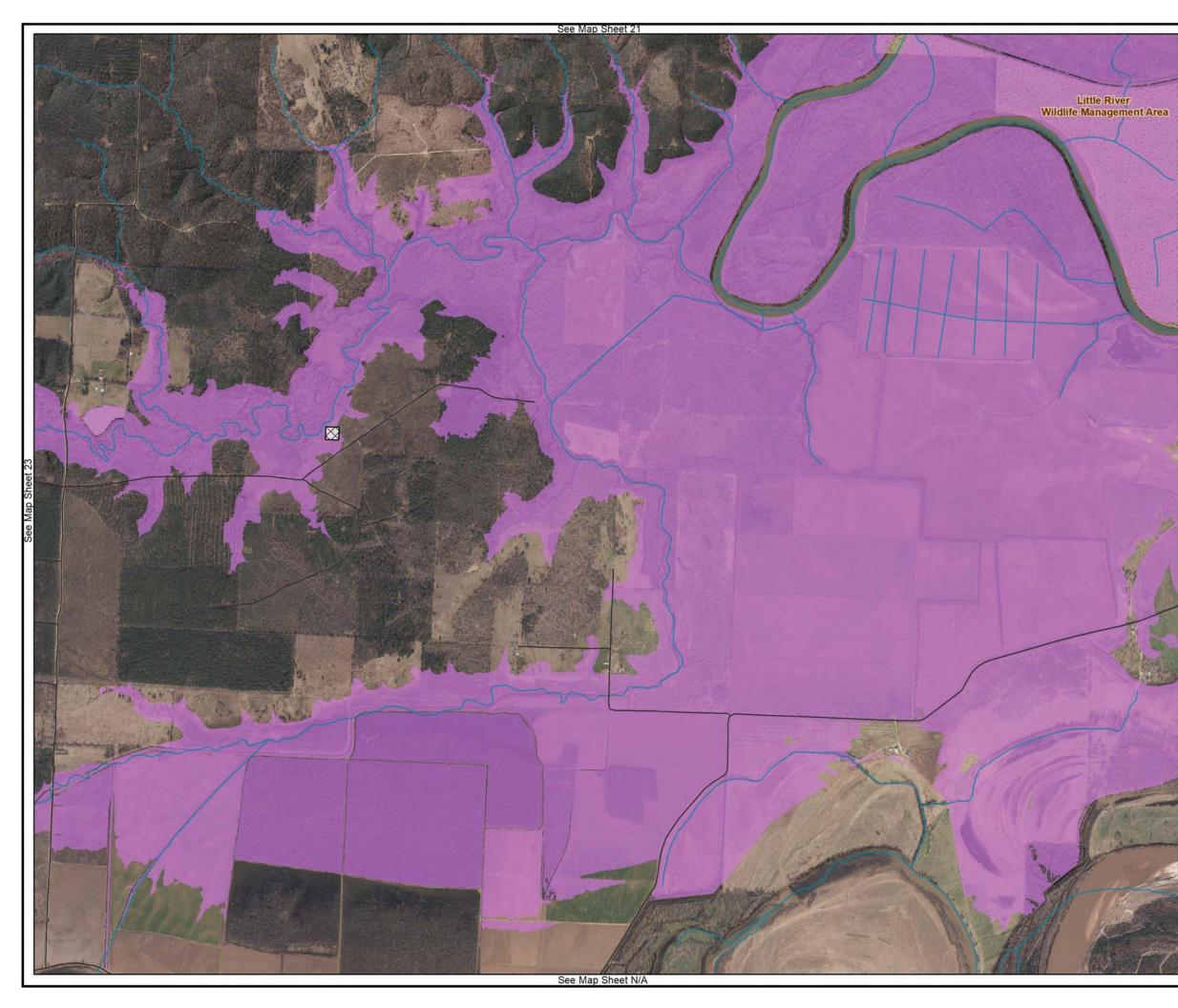












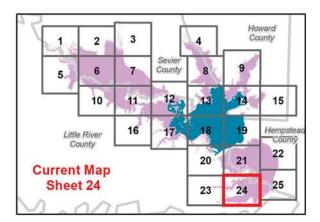
LAND CLASSIFICATION AND EASEMENTS

Flowage Easement

Land Classification


PROJECT OPERATIONS

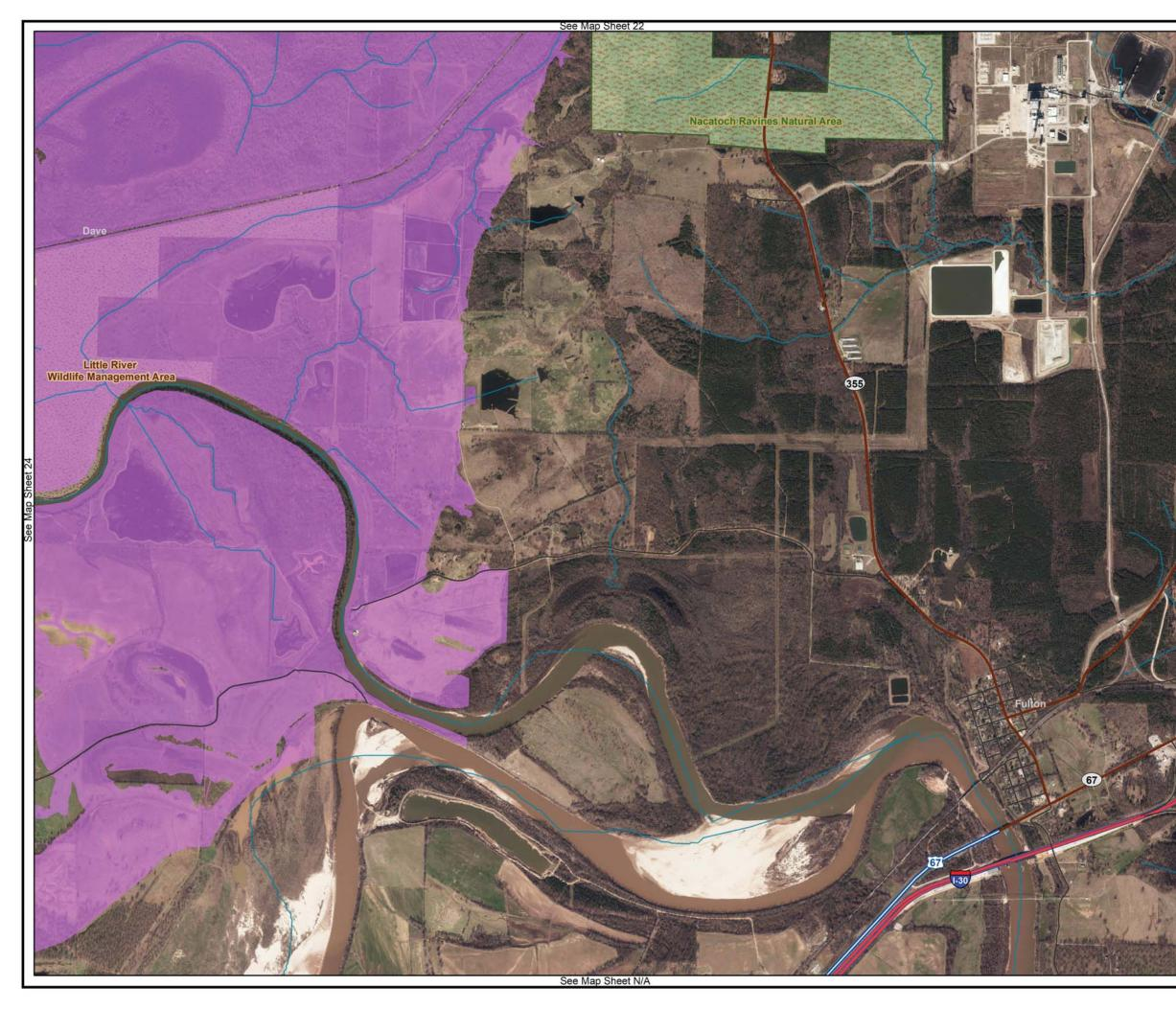





MASTER PLAN MILLWOOD LAKE

Imagery Date: 2017







MASTER PLAN MILLWOOD LAKE

